Deadhorse-North Perkins Deer Wintering Complex (DWC) Management Plan

Upper Peninsula of Michigan Habitat Workgroup - Executive Summary

September 2015

In the northern portions of the Upper Peninsula (UP) of Michigan, deer encounter deep snow which limits access to food. Deer have adapted to deep snow conditions by migrating to find suitable food and shelter to survive the winter. These migratory destinations are called deer wintering complexes (DWC's) and are sometimes referred to as "deeryards."

Severe winters in 2012-13 and 2013-14 raised concern regarding the condition of these DWC's and the Upper Peninsula (UP) Habitat Workgroup was reformed with the mission of improving and conserving UP winter deer habitat. This document is a result of that effort and is intended to provide information and strategies for managing lands to benefit deer wintering within the Deadhorse-North Perkins DWC.

Plan Content - This plan contains 6 major sections plus a reference section.

<u>Section 1 - Components of Deer Wintering Complexes</u>

This section provides an overview of the description of and importance of food and shelter for deer in DWC's.

Section 2 - Goals and Objectives for Managing Deer Wintering Complexes

This section provides description of the workgroup's overall goals and objectives for DWC's.

Section 3 - The Deadhorse-North Perkins Deer Wintering Complex

This section highlights the current conditions of the Deadhorse-North Perkins DWC including information about the ownership patterns plus the key major habitat types and composition.

Section 4 - Summary of Management Objectives and Recommendations for the Deadhorse-North Perkins DWC

This section applies the overall goals and objectives from section 1 to the habitats identified in section 3. The recommendation summary is located on page 12.

Section 5 - Strategies for Managing the Key Lake Deadhorse-North Perkins Habitats

This section describes each of the key habitats identified for the DWC and makes specific management recommendations for each habitat.

Section 6 - Summary

This section includes the list of workgroups actions to achieve the goals and objectives for this DWC.

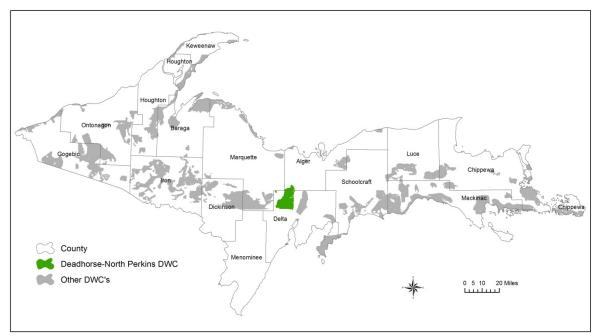
References

The references provide a list of programs and grants that can assist a landowner in implementing recommendations identified in this plan.

Deadhorse-North Perkins Deer Wintering Complex (DWC) Management Plan

Upper Peninsula of Michigan Habitat Workgroup

September 2015





Deadhorse-North Perkins Management Plan Table of Contents Section 1 - Components of Deer Wintering Complexes (Food and shelter)3-	.4
Section 2 - Goals and Objectives for Managing Deer Wintering Complexes	4
Section 3 - The Deadhorse-North Perkins Deer Wintering Complex5-1	L O
Figure 1 – Overview Map of the Deadhorse-North Perkins DWC	-5
Figure 2 – Summer Range Map of the Deadhorse-North Perkins DWC	6
Figure 3 – Ownership Map of the Deadhorse-North Perkins DWC	.7
Food and Shelter Conditions in the Deadhorse-North Perkins DWC	8
Figure 4 – Map of the Key Habitat Types	9
Figure 5– Map of the Hemlock Shelter Areas1	0
Figure 6 – Map of the Cedar Shelter Areas1	1
Section 4 - Summary of Management Objectives and Recommendations for the Deadhorse-No Perkins DWC	<u>orth</u>
Management Recommendation Summary1	2
Figure 6 – Shelterwood with Reserves1	.3
Figure 7 – Shelterwood with Reserves Post Harvest Cedar Stand	13
Section 5 - Strategies for Managing the Key Deadhorse-North Perkins DWC Habitats	
Hemlock1	4
Cedar1	.5
Lowland Conifer1	6
Northern Hardwood1	.7
Aspen1	L 8
Red Maple	۱9
Forest Openings2	:O
<u>Section 6 - Summary</u> 2	!1
References (Key document and webpage links)	22

Components of a Deer Wintering Complex:

In most of Upper Michigan, deer begin migrating to wintering complexes when snow accumulates between 12-18 inches, typically in mid-late December. Deer remain on their winter ranges until snow melts in spring and their mobility is restored. This confinement period on winter range can vary from 60 days to well over 100 days during an especially long winter. Significant winter-related deer deaths plus reduced physical condition and high newborn fawn mortality occur with durations of 90-100 days with greater than 12 inches of snow covering the ground. The UP winters of 1996 and 2014 had winter durations greater than 100 days and are remembered as especially severe for deer. To survive these long confinement periods on winter range, deer seek locations that provide both shelter and food suitably interspersed across the landscape.

Conifer stands with high canopy closure provide deer with shelter by reducing snow depths beneath the canopy and facilitating movement via extensive connected packed trails. Trail systems provide easier access to food and also assist deer in evading predators. These shelter stands also reduce wind chill and perhaps radiant heat loss. Shelter is defined by several categories:

- <u>Functional Shelter</u> –Conifer stands with at least 70% canopy closure and tree heights greater than 30 feet. These thresholds for canopy closure and height ensure the stand is effective at intercepting snow, resulting in decreased snow depths and increased mobility for deer to access food and avoid predators.
- <u>Primary Shelter Species</u>: Cedar and hemlock trees provide the best functional shelter as they
 intercept larger amounts of snow than other conifers. These species also are a favored winter
 food source which makes them difficult to regenerate and recruit back into the stand canopy.
 These species are long lived, however, and on some sites may survive 400 years or more. Most
 stands in the UP are 100-200 years old.
- <u>Secondary Shelter Species</u>: White spruce, balsam fir and white pine intercept less snow than
 cedar and hemlock but contribute to functional shelter especially when mixed with cedar and
 hemlock trees. These trees also provide feeding corridors through hardwood stands and shelter
 during periods of lower snow depth. Often these species occur as a component of mixed stands
 in the transitions between upland and lowland, such as in red maple stands.

Food is an integral habitat component for deer in winter. While adult deer can enter winter with sizeable fat reserves, fawns have not yet completed skeletal growth and therefore carry smaller percentages of fat. Thus, fawns must have dependable access to food to survive the winter. Some key sources of winter food are:

- Cedar and hemlock fronds where accessible.
- Litter fall cedar and hemlock fronds, hardwood stems, and lichens dropped due to wind and snow action.
- Hardwood browse most of the browse is available in aspen, red maple and northern hardwood stands, either as felled tops from winter timber harvest activity or as regenerating stems of trees and shrubs in years following timber harvests or natural disturbances such as windfall.

- Oak acorns during especially good acorn year's deer are able to access acorns early and late in the winter as snow depths allow.
- Spring herbaceous foods forest openings inside and adjacent to DWC's often provide proteinrich food for several weeks in spring and fall before deer enter or vacate the complexes.

Management of Deer Wintering Complexes:

The deer wintering complexes in the UP have been inventoried and mapped by the Department of Natural Resources (DNR) since 1927. Currently, there are 57 named complexes in the UP. The extent of summer range used by deer in these complexes has been the subject of extensive deer tagging studies over the years. In 2014, the department implemented deer winter range guidelines for managing Michigan state forest lands, which represent about 20% of all DWC acreage in the UP. The UP Habitat Workgroup builds on these previous efforts by identifying goals, objectives and specific habitat management strategies for managing deer winter range across all land ownerships. Below are the goals and objectives defined by the workgroup.

Deer Winter Range Goal:

Sustainably manage shelter and food resources on deer winter range to reduce overwinter deer population fluctuations by:

- Maintaining or enhancing conifer shelter thereby facilitating deer movement to obtain food and avoid predation
- Providing high quality food adjacent to shelter

DWC objectives:

- 1. Move toward 50% of the complex in shelter species
 - Maintain primary shelter (cedar and hemlock)
 - Increase secondary shelter (white spruce, balsam fir and white pine) when below 50%
- 2. Move toward 50% of complex in sustainable food stands (primarily aspen and hardwoods) to enhance available browse

These objectives provide the initial direction for habitat management strategies in each DWC management plan to achieve stated goals. Each DWC, however, may have unique characteristics such as percent shelter and deer browse pressure that may result in different recommendations for achieving the goals. The first requirement for planning in the Deadhorse-North Perkins DWC is an analysis of the current characteristics.

The Deadhorse-North Perkins Deer Wintering Complex:

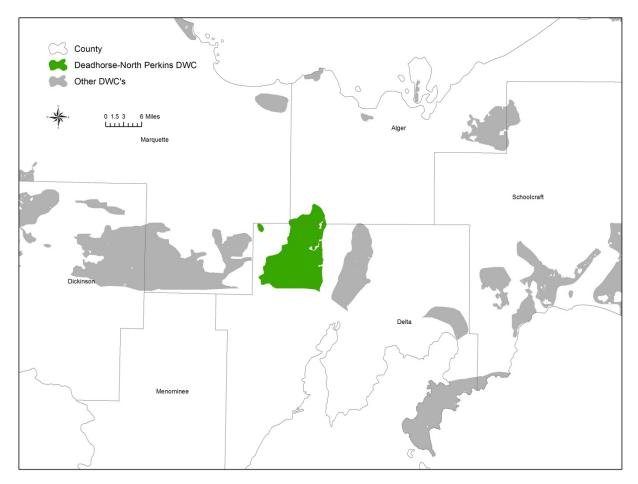


Figure 1 – Central UP DWC map with the Deadhorse-North Perkins Deer Wintering Complex in green.

The Deadhorse-North Perkins DWC is located in the central UP north of Escanaba spanning Delta and Alger Counties. This complex encompasses 61,935 acres (Figure 1). Deer use has been documented in parts of this complex by the DNR since 1937. The Deadhorse-North Perkins DWC is located in the moderate snow belt of the UP and averages 83 days of more than 12 inches of snow on the ground. The deer wintering in this complex are spread relatively evenly across the landscape, and forest browse pressure is high as evidenced by hardwood browse damage in many locations. The summer range extent of the deer using this complex was determined using observations of deer trapped and ear tagged in the winter of 1995 and 1997 by personnel from the Michigan DNR and U.P. Whitetails of Delta County. The observations of those deer indicate a summer range extent of 504,807 acres (Figure 2). The land ownership of the DWC is comprised of 31% Michigan State Forest, 9% Plum Creek Timberlands commercial forest act (CFA) lands, 6% other CFA lands with the balance (54%) comprised of private non-corporate landowners (Figure 3).

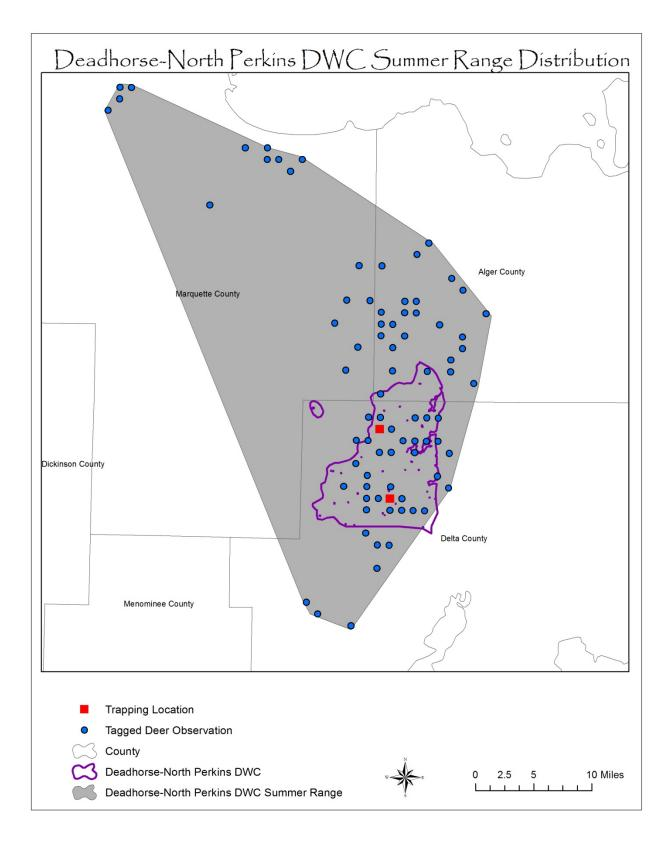


Figure 2 - Deadhorse-North Perkins DWC Deer Summer Range Distribution. Summer range is inclusive of spring-fall seasons

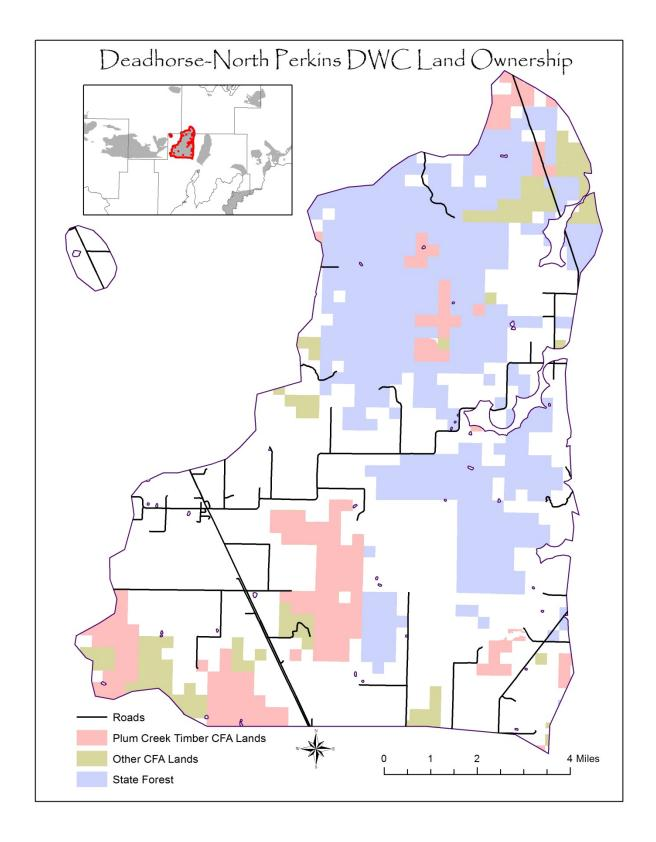


Figure 3 - Deadhorse-North Perkins DWC ownership map.

Current Food and shelter conditions in Deadhorse-North Perkins DWC:

The U.S. Forest Service (USFS) dominant vegetation layer was used to estimate the current food and shelter conditions of the Deadhorse-North Perkins DWC by key habitats and land covers which are important for wintering deer (Figure 4). These analyses have accuracy limitations and are not intended to provide exact habitat contribution percentages. They can be used however to portray the general condition of the food and shelter resources and the relative makeup of the land cover in order to highlight potential strengths and weaknesses in the habitats and also to identify opportunities for improvement.

Deadhorse-North Perkins DWC Land Cover Summary (% of the complex)

- Shelter 31%
 - hemlock 1%
 - cedar 25%
 - white spruce, balsam fir, white pine 5%
- Food 52%
- aspen 7%
- northern hardwood 17%
- red maple transitional stands 28%
- forest openings about 1%
- Other Cover Types 17%
 - Tamarack, black spruce. jack pine

For cedar and hemlock, an additional analysis was conducted to determine the relative occurrence and abundance of these important primary shelter species. The output provides a prediction of locations that have higher amounts of cedar and hemlock and reasonably predicts broader functional primary shelter areas. See hemlock analysis map (Figure 5) and cedar (Figure 6).

Habitat summary: This complex is composed of 31% shelter species with hemlock and cedar making up 1% and 25% respectively. Secondary shelter species including white spruce, balsam fir and white pine make up another 5%. Based on the hemlock and cedar analysis, cedar appears to be providing the largest areas of high density shelter (Figures 5 and 6). From a food standpoint, the red maple stands provide the majority of the food opportunities in this complex at 28% and has total food resources representing 52% of the DWC. Ideally, based on our DWC objectives, food and shelter resources should be arrayed at a 50/50 ratio to facilitate deer movement between food sources and functional shelter. Shelter represents only 31% of this complex. There appear to be opportunities to increase the shelter especially in the 28% of the complex identified red maple stands. These stands often form the transition between shelter and food areas and can both increase the shelter composition and the access to adjacent food resources. As previously mentioned, these analysis percentages have limitations and as such the red maple stands should be viewed as opportunity areas for improvement in the shelter/food composition not as literal percentage change goals.

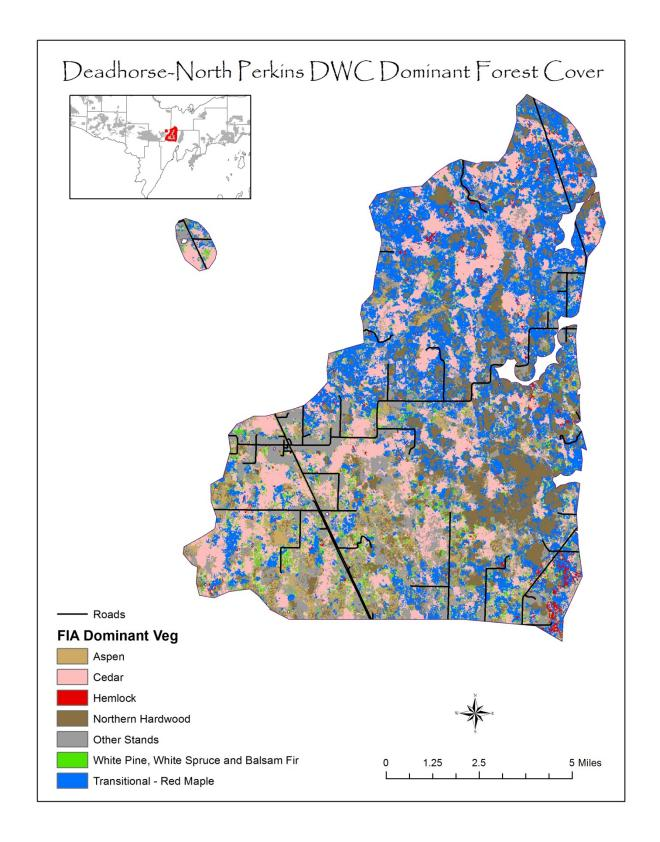


Figure 4 – The Deadhorse-North Perkins dominant forest cover

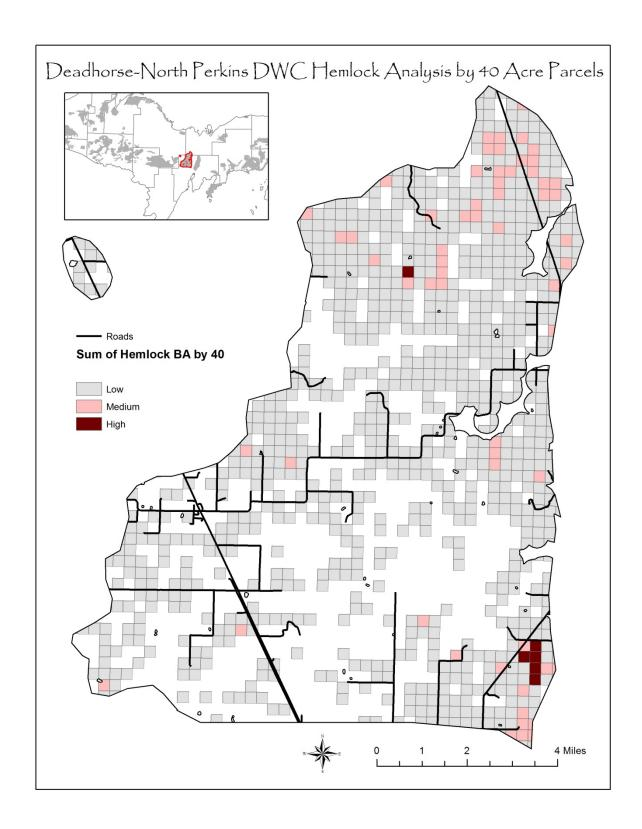


Figure 5 - Deadhorse-North Perkins DWC hemlock analysis depicting hemlock basal area by 40-acre parcels. The darker colored squares likely provide the best deer shelter potential. This analysis is based on data obtained from the USFS Forest Inventory Analysis.

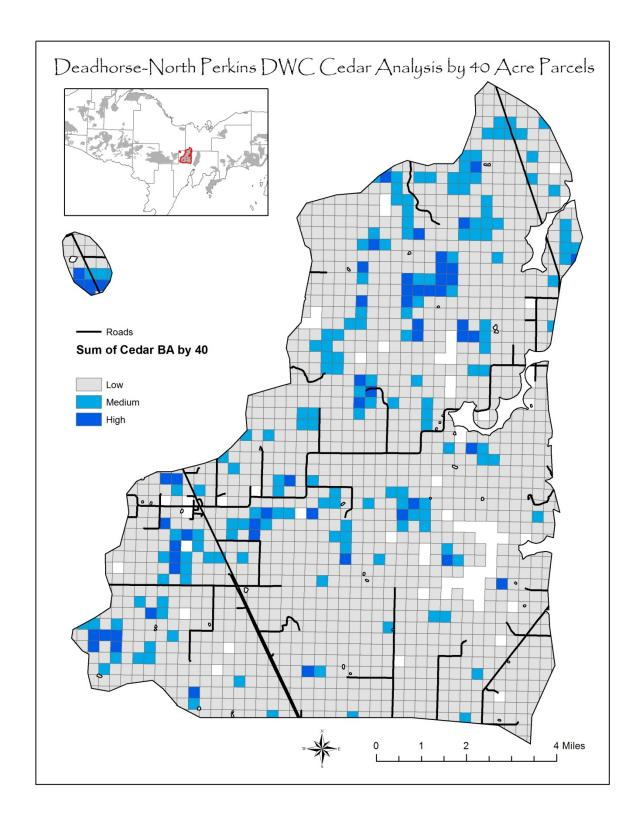


Figure 6 - Deadhorse-North Perkins DWC cedar analysis depicting cedar basal area by 40-acre parcels. The darker colored squares likely provide the best deer shelter potential. This analysis is based on data obtained from the USFS Forest Inventory Analysis.

Management Recommendations for the Deadhorse-North Perkins DWC:

Application of the DWC objectives to the Deadhorse-North Perkins DWC

- 1. Maintain primary shelter (cedar and hemlock)
 - Deer numbers in winter most likely preclude regeneration of these species
 - If timber harvest is necessary, consider retaining these species or implementing shelterwood with reserves systems (Figure 6) that retains higher canopy closures of these species to preserve shelter value for wintering deer while allowing timber harvest
 - Key habitat types cedar, hemlock
- 2. Increase secondary shelter (white spruce, balsam fir and white pine)
 - Use silvicultural methods to increase the conifer component in stands exhibiting mixed conifer – hardwood conditions especially in areas adjacent to existing shelter.
 - The red maple stands appear to offer the best management opportunity for increasing conifer in this complex.
 - Consider conifer planting. given high deer browse white pine planting will probably require fencing or other browse protection.
 - Key habitat types northern hardwood, lowland conifer, aspen, red maple
- 3. Enhance food resources
 - Harvest aspen and northern hardwood stands during winter and leave the felled tops for deer to consume
 - Maintain oak in timber harvests to provide acorns during years of abundance
 - While limited in the Deadhorse-North Perkins DWC, manage forest openings to provide spring forage
 - Key habitat types northern hardwood, aspen, red maple, forest openings

Habitat Strategies Overview

Most of the forest land in the Deadhorse-North Perkins DWC is actively managed. Meeting the objectives for food and shelter requires the application of appropriate timber harvest methods for each of the key habitats. Recommended habitat management strategies were determined through reference to the silvicultural literature, examination of existing deer winter range management guidelines, and consultation with state, federal and private foresters and biologists.

Hemlock and cedar are the most critical deer habitat components due to their sheltering value. Deferring harvest of these species is the preferred management recommendation to ensure sustainability for providing shelter. If harvest of these species is necessary due to land owner objectives or due to requirements of applicable laws such as the Commercial Forest Act (CFA), a "shelterwood with reserves" harvest system is suggested as an alternative (Fig. 6 and 7) to maximize shelter retention for wintering deer.

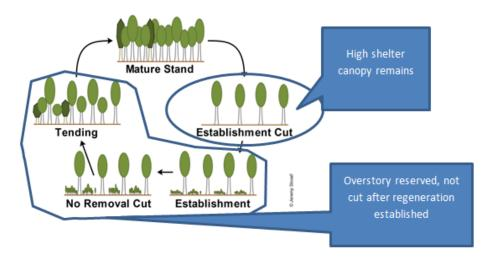


Figure 7- Shelterwood with Reserves Cycle



Figure 8 - Shelterwood with Reserves post harvest cedar stand

Habitat strategies by Key Habitat Type:

Hemlock (Hemlock and Northern Hardwood with Hemlock dominant)





Hemlock provides the best snow intercept. Hemlock stands, based on the USFS FIA data, represent only 1% of the landscape (Figure 3). Hemlock stands that provide functional shelter usually have basal areas greater than 100 sq. ft. /acre. These stand conditions reduce snow depths under the canopy and result in increased mobility for deer in the form of trails systems to access food and avoid predators. These stands also reduce the effects of wind and low temperatures and provide a surprisingly large amount of food from litterfall, including hemlock fronds, hardwood stems and lichen.

Hemlock strategies center on retention of this species in the stand as deer browsing makes it difficult to regenerate, and removing the trees can permanently eliminate the shelter value. These stands are relatively young and should be able to sustain periods of deferred harvest until regeneration and recruitment conditions improve. Beyond the deer benefits, retaining these trees has the added value of preserving seed trees for future reforestation and maintaining stand diversity to enhance biological diversity.

Recommended Strategy 1: Defer timber harvest in these stands. This is the simplest method to maintain the current shelter value.

Alternative Strategy 2: Harvest other species but retain the hemlock. Maintain sufficient basal area in the residual stand to minimize windfall of remaining hemlock.

Alternative Strategy 3: Harvest using shelterwood with reserves leaving 70% canopy closure with retention heavy to hemlock (Figure 6). Without future regeneration and recruitment of hemlock this method may have limited repeatability.

Cedar (Lowland conifer with cedar dominant)





Cedar is a preferred winter food for deer. While not as efficient as hemlock, cedar also intercepts snow and provides the majority of the primary shelter in the Deadhorse-North Perkins complex. Cedar stands, based on the USFS FIA data, represent 25% of the landscape (Figure 4) and the basal area analysis (Figure 6) demonstrates that much of the cedar is in higher basal area densities that likely are serving as functional shelter. Cedar stands that provide functional shelter usually have a cedar basal area greater than 150 sq. ft/acre. These stand conditions function to reduce snow depths under the canopy and result in increased mobility in the form of trail systems to access food and avoid predators. These stands also reduce the effects of wind and low temperatures and provide a surprising amount of food from litterfall, including cedar fronds, hardwood stems and lichen.


Cedar strategies center on retention of this species in the stand as deer browse make it difficult to regenerate and removing the trees can permanently eliminate the shelter value. Cedar stands are relatively young at 100-200 years and should be able to sustain several periods of deferred harvest until regeneration and recruitment conditions improve. Beyond deer benefits, retaining these trees has the added value of preserving seed trees for future regeneration efforts and maintaining stand diversity.

Recommended Strategy 1: Defer timber harvest in these stands. This is the simplest method to maintain the current shelter value.

Alternative Strategy 2: Harvest using shelterwood with reserves leaving 50% canopy closure with retention heavy to cedar (Figure 6). Without regeneration and recruitment of cedar this method may have limited repeatability.

Alternative Strategy 3: Harvest other species but retain the cedar. Other conifer species may be contributing to functional shelter and their removal may significantly reduce the shelter value depending on the arrangement and extent of the cedar retention.

Lowland conifer - (cedar minority but <u>not</u> majority black spruce, tamarack)





Lowland conifer stands used by deer that are not a majority of cedar are typically comprised of combinations of white spruce, black spruce, balsam fir, cedar, hemlock and deciduous trees including balsam poplar and red maple. These stands often provide patches of functional winter shelter in mature, heavy cedar/hemlock stocked patches within the mixed species stand. Even subfunctional stands (short tree heights and poor canopy closure) can provide valuable travel corridors between functional shelter and food stands. Similar to hemlock and cedar stands, they provide food in the form of litterfall including hemlock and cedar fronds, hardwood stems and lichens. In addition, the scattered canopy gaps can provide valuable browse such as red maple and red osier dogwood. One concern in these stands is that some timber harvest methods result in conversion from mixed lowland conifer to balsam poplar which provides little shelter or food value for wintering deer. The recommended strategies reflect that concern.

Recommended Strategy 1: Harvest using shelterwood with reserves leaving 50% canopy closure with retention heavy to cedar (Figure 6).

Alternative Strategy 2: Harvest short-lived species but retain cedar if available using other silvicultural methods. The drawback to this alternative is large areas may convert to balsam poplar depending on the stand conditions unless sufficient overstory canopy is retained to discriminate against balsam popular. Without adequate overstory stocking, this could result in a short-term and long-term reduction in shelter.

Alternative Strategy 3: Mark out heavy patches of cedar or functional shelter patches for stand retention and then harvest using other silvicultural methods. Similar to alternate strategy 2, the drawback to this alternative is that large areas may convert to balsam poplar depending on the stand conditions, extent of retention and harvest method. This could result in a short term and long term reduction in shelter.

Northern Hardwood (Hemlock a minority)





Northern hardwood stands where hemlock is a minority component, serve primarily as a food source for wintering deer although patches in the stand heavier to conifers may provide shelter during mild winters. Sugar maple typically makes up a majority of these stands but can be mixed with white ash, basswood, red oak, black cherry and shelter species including hemlock, white spruce, balsam fir and white pine. Often these stands become more mixed with shelter species as the stand transitions from the upland to the lowland. The mixed portions become important travel corridors for foraging on regenerating hardwood stems and moving between functional shelter areas. The recommended strategies center on providing food for deer the year of harvest and in subsequent years from regenerating stems. These strategies may increase the conifer component, especially in transition areas.

- Harvest in winter using single tree or group selection leaving felled tops to provide easily accessible winter food.
- Retain all cedar and hemlock trees to facilitate deer movement and feeding opportunities and provide diversity in stand.
- Retain oak trees to provide access to acorns during early and late winter as snow depths allow.
- Increase secondary shelter by one or more of the following:
 - Use seed tree silviculture in areas dominated by other conifers
 - O Plant combinations of white spruce, balsam fir, white pine and possibly hemlock depending on local site conditions.
 - White pine under plantings are preferred given the moderate deer numbers in this complex
 - White pine planting may require timber harvest planning to keep deer away from the plantings sites until they are out of reach of deer.
 - In red maple areas of stand refer to the red maple recommendations.

Aspen (pure aspen or mixed conifer component)





Aspen stands serve primarily as a food source for wintering deer although patches of conifers may provide shelter. Big tooth aspen, quaking aspen and birch typically makes up a majority of these stands but they can be mixed with shelter species including hemlock, white spruce, balsam fir and white pine. Often, these stands become more mixed with shelter species as the stand transitions from the upland to the lowland. These heavily mixed stands become important travel corridors for deer to forage on regenerating hardwood stems and to move between shelter areas. The recommended strategies center on providing food for deer in the year of timber harvest and in subsequent years from regenerating stems. The strategies also include increasing the conifer component, especially in transition areas.

- Encourage a mixed conifer hardwood (aspen) stand condition.
- Retain all conifer less the 4 inch diameter at breast height (DBH)
- Harvest in winter leaving felled tops to provide accessible winter food.
- Consider small cut units (e.g. 20 acres) in order to spread the harvest over multiple winters.
- Avoid cutting near areas recently planted with white pine or hemlock until those plantings have grown out of the reach of deer browsing.
- Retain cedar and hemlock trees to facilitate deer movement and feeding opportunities and provide diversity in the stand.
- Retain oak trees to provide access to acorns during early and late winter as snow depths allow.
- Increase secondary shelter presence where possible using one or more of the following:
 - Retain patches that are heavier to conifer as retention especially those with cedar and hemlock present
 - o Protect existing conifer regeneration
 - o Plant white spruce and balsam fir post-harvest.
 - o In red maple areas of stand refer to the red maple recommendations.

Red Maple (transitional stands between uplands and lowlands)





Red maple stands tend to occupy the transitions between upland and lowland and serve as a food source for wintering deer. Red maple typically makes up the majority of these stands but can be mixed with white ash, basswood, black cherry and shelter species including hemlock, white spruce, balsam fir and white pine. Often these stands become more mixed with shelter species as the stand transitions from the upland to the lowland. These areas become important travel corridors for deer and serve to disperse deer thereby reducing browse pressure. The recommended strategies center on providing food for deer the year of harvest and in subsequent years from regenerating stems. The strategies also may increase the conifer component, especially in transition areas.

- Harvest in winter leaving tops to provide accessible winter food
 - o Summer harvest may occur if scarifying for conifer regeneration is the goal
- Retain cedar and hemlock trees to facilitate deer dispersal and provide diversity in stand.
- Retain oak trees to provide access to acorns during early and late winter as snow depths allow.
- Increase secondary shelter presence using one or more of the following:
 - Reduce overstory to 30-50% and leave conifer patches and mature trees to enhance the conifer component in future stands (leaving 20 ft^ basal area or more conifer recommended).
 - Plant combinations of white spruce, balsam fir, white pine and possibly hemlock depending on local site/soil conditions.
 - White pine and hemlock planting may require fencing or other protections to keep deer away from the plantings until they are out of reach of deer.

Forest Openings



Forest openings within and adjacent to deer wintering complexes may provide a key early spring food source. Deer leave complexes in the spring and move toward their summer ranges as soon as snow depths moderate. In the Deadhorse-North Perkins DWC, existing openings are limited and represent less than 1 percent of the complex. Examples of openings include utility corridors, timber harvest landings, old logging roads and remnant forest openings. Snow melts early on south facing slopes and these sites often provide the first available green vegetation for deer. These south facing slopes represent especially good locations for managing for forest openings. Strategies center on maintaining these openings in cool season plants species that provide early spring nutrition.

- Maintain existing openings by cutting, mowing or burning to control tree encroachment
- Emphasize cool season grasses and forbs.
- For maximum spring deer food benefit, consider maintaining forest openings in wildlife clover mixes with annual late summer mowing and regular 3-5 year maintenance and, if necessary, reseedings.

Summary:

While the Deadhorse-North Perkins DWC is located primarily in Delta County the deer depending on this complex for winter survival inhabit large areas of Marquette, Alger and Delta counties during the spring-fall period based on tagged deer observations. Most of the land located inside this complex is actively managed forestland. To effectively manage the food and shelter resources for deer use during the winter, it requires application of timber harvest strategies to manage those key habitats. This document provides habitat recommendations including timber harvest guidance for each of these key habitats. This complex has been used by wintering deer since at least 1937 and application of these strategies should contribute to the overall winter range goal to "sustainably manage shelter and food resources" and result in the continued use of this complex by wintering deer into the future.

If you are a landowner within this complex and interested in deer winter habitat by implementing some of the strategies identified in this document, be sure to review the reference section on the next page. The references include resource links that can guide and potentially even help fund your forest management plans. A good starting point is contacting your local county conservation district forester (for Delta County: ((906) 553-7700). They can provide guidance identifying and implementing these strategies based on your interest in timber harvest, or non-timber harvest activities such as tree planting or forest opening creation or maintenance.

UP Habitat Workgroup Strategies to Achieve Habitat Objectives in the Deadhorse-North Perkins DWC

- Engage with the DNR to provide input on opportunity areas that fall within the Deadhorse-North Perkins DWC.
- Work cooperatively with Plum Creek Timberlands to identify, protect and manage for functional shelter where feasible within the constraints of corporate policy and applicable laws such as the Commercial Forest Act (CFA).
- Contact forestry consultants in the area, share the habitat goals and summary of this complex and encourage them to consider these recommendations when working with landowners located in this complex.

References:

Deer Winter Range Information

UP Habitat workgroup information and online maps http://bit.ly/uphabitatworkgroup

Michigan State Forest Deer Winter Range Guidelines

https://www.michigan.gov/documents/dnr/DeerWinterRangeGuidelines_469021_7.pdf

Forestry Links

List of Conservation District Foresters by County http://michigan.gov/MIFAP

Summary of forestry programs for landowners in Michigan

http://michigan.gov/documents/dnr/GeneralForestryInfo_474276_7.pdf

<u>Forest Stewardship Program</u> – provides management plan assistance http://michigan.gov/foreststewardship

<u>Natural Resource Conservation Service (NRCS)</u> - provides management plan assistance http://www.nrcs.usda.gov/wps/portal/nrcs/main/mi/technical/landuse/forestry/

<u>Grant Programs</u> – these programs are competitive and may help fund some of the recommendations identified in this document beyond timber harvest, including conifer tree planting and opening maintenance.

<u>Wildlife Habitat Grant Program</u> -The Wildlife Habitat Grant Program (WHGP) purpose is to provide funding to local, state, federal and tribal units of government, profit or non-profit groups, and individuals to assist the Wildlife Division with developing or improving wildlife habitat for game species.

http://www.michigan.gov/dnr/0,4570,7-153-58225_67395-324696--,00.html

<u>Upper Peninsula Deer Habitat Improvement Grant</u> - The Deer Habitat Improvement Partnership Initiative is a grant program designed to foster productive relationships between the DNR, sportsmen's organizations, concerned citizens and other partners that produce tangible deer habitat improvement benefits and educate the public about the importance of the work and the scientific principles involved in it.

http://www.michigan.gov/dnr/0,4570,7-153-58225 67395-271849--,00.html

NRCS Environmental Quality Incentives Program (EQIP) - Provides financial and technical assistance to landowners through contracts that provide financial assistance to help plan and implement conservation practices that address natural resource concerns and for opportunities to improve soil, water, plant, animal, air and related resources on agricultural land and non-industrial private forestland.

http://www.nrcs.usda.gov/wps/portal/nrcs/main/national/programs/financial/eqip/

<u>Tree sales</u> –Most county conservation districts have spring tree sales including white pine, white spruce, hemlock and balsam fir.

List of local districts http://macd.org/local-districts.html