

Michigan Department of Environmental Quality
Oil, Gas and Minerals Division

PERMIT APPLICATIONS

11/26/2018 THRU 11/30/2018



Application Number

Date Received

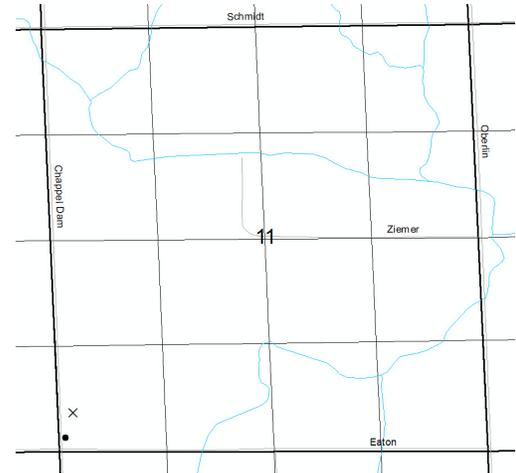
Permittee
Number

Permittee
Name

Page 1

296 11/30/2018 5280 JORDAN DEVELOPMENT
COMPANY LLC

1503 GARFIELD RD NORTH
TRAVERSE CITY, MI 49696



Prev Permit: 61111

Well Name: GROVE 13-11 SWD

Well Type: BDW

Permit Type: Reentry

H2S Present? Yes

Surface Owner: BEVERLY GROVE

True Vertical Depth: 3866

Target Formation: DUNDEE

Deepest Formation: DUNDEE

Class II disposal well. No drilling unit

Location:	QT QT QT	Sec	Township	Range	Township Name	County	Feet From Section Line	Feet From DRLG Unit Line
SL:	SWSWSW	11	19N	2W	SAGE	GLADWIN	489 S 199 W	
BHL:	SWSWSW	11	19N	2W	SAGE	GLADWIN	190 S 70 W	

Michigan Department of Environmental Quality
Oil, Gas and Minerals Division

PERMIT LIST

11/26/2018 THRU 11/30/2018



Permit Number Issue Date Permittee Number Permittee Name Page 1

61385 11/29/2018 6498 WOLVERINE GAS AND OIL COMPANY OF MICHIGAN LLC
ONE RIVERFRONT PLAZA
55 CAMPAU, NW
GRAND RAPIDS, MI 49503

API Well No: 21-077-62020-00-00

Prev Permit:

Well Name: SWINEHART 25-1

Well Type: Oil Well

Permit Type: Drill

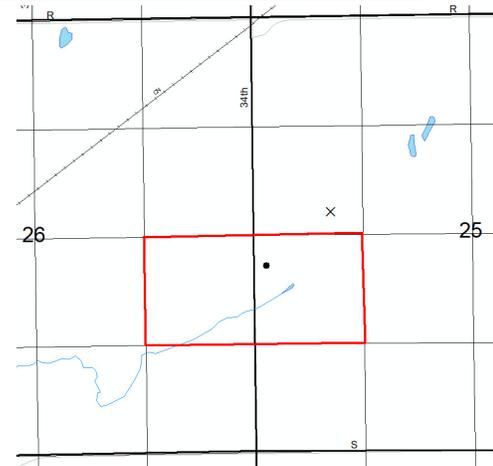
H2S Present? Yes

Surface Owner: Edgewood Dairy LLC

True Vertical Depth: 3784FT

Target Formation: TRENTON

Deepest Formation: GLENWOOD



Drilling unit: 80A R 303 voluntary pooling. NE/4 SE/4 Sec. 26 and NW/4 SW/4 Sec. 25.

Location:	QT QT QT	Sec	Township	Range	Township Name	County	Feet From Section Line	Feet From DRLG Unit Line
SL:	SESWNW	25	3S	10W	PAVILION	KALAMAZOO	2494 N 899 W	
BHL:	NWNWSW	25	3S	10W	PAVILION	KALAMAZOO	2191 S 159 W	450 N 1173 E

61386 11/29/2018 100 APOLLO EXPLORATION AND DEVELOPMENT INC
1710 E REMUS ROAD
PO BOX 190
MOUNT PLEASANT, MI 48804-0190

API Well No: 21-133-62016-00-00

Prev Permit:

Well Name: VAN WIEREN 2-1

Well Type: Oil Well

Permit Type: Drill

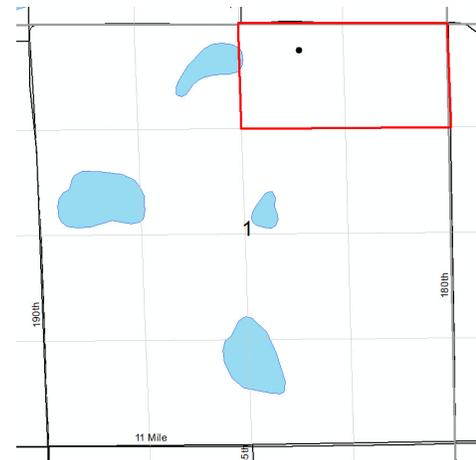
H2S Present? No

Surface Owner: Jeff and Lynn VanWieren

True Vertical Depth: 3800FT

Target Formation: DUNDEE

Deepest Formation: DUNDEE



Drilling unit: 80A N/2 NE/4 Sec. 1. R 303 voluntary pooling second well with PN61112.

Location:	QT QT QT	Sec	Township	Range	Township Name	County	Feet From Section Line	Feet From DRLG Unit Line
SL:	NENWNE	1	18N	10W	LINCOLN	OSCEOLA	340 N 1909 E	
BHL:	NENWNE	1	18N	10W	LINCOLN	OSCEOLA	340 N 1909 E	340 N 701 W

Michigan Department of Environmental Quality
Oil, Gas and Minerals Division

Updated Permits

11/26/2018 THRU 11/30/2018



Permit Number Permittee Number Permittee Name

Page 1

PLUGGING INSTRUCTIONS ISSUED:

48661 6361 RIVERSIDE ENERGY MICHIGAN LLC
10691 EAST CARTER ROAD
SUITE 201
TRAVERSE CITY, MI49684

API Well Number: 21-009-48661-00-00

Well Name: MALPAS A1-34

Plug Inst. Issue Date: 11/20/2018

Location	QT QT QT	Sec	Township	Range	Township Name	County	Feet From Section Line	Feet From DRLG Unit
SL:	SENWNW	34	31N	6W	JORDAN	ANTRIM	940 N 720 W	380 S 570 E

Comment: App. to P&A expires 11/20/19.

11549 40 MUSKEGON DEVELOPMENT
COMPANY

1425 S MISSION RD
MOUNT PLEASANT, MI 48858

API Well Number: 21-035-11549-00-00

Well Name: WALLACE, EVERETT L 1

Plug Inst. Issue Date: 11/27/2018

Location	QT QT QT	Sec	Township	Range	Township Name	County	Feet From Section Line	Feet From DRLG Unit
SL:	N2NESW	36	20N	3W	FRANKLIN	CLARE	330 N 660 E	330 N 660 E

Comment: App. to P&A expires 11/27/19.

Michigan Department of Environmental Quality
Oil, Gas and Minerals Division

Updated Permits

11/26/2018 THRU 11/30/2018



Permit Number Permittee Number Permittee Name

Page 2

61305 6418 W B OSBORN OIL AND GAS
OPERATIONS LTD
1250 NORTH EAST LOOP 410
SUITE 600
SAN ANTONIO, TX 78209

API Well Number: 21-133-62003-00-00

Well Name: ROSNECK 1-36

Plug Inst. Issue Date: 8/21/2018

Location	QT QT QT	Sec	Township	Range	Township Name	County	Feet From Section Line	Feet From DRLG Unit
SL:	NENWSW	36	18N	8W	OSCEOLA	OSCEOLA	2286 S 790 W	
BHL:	NENWSW	36	18N	8W	OSCEOLA	OSCEOLA	2286 S 790 W	330 N 517 E

Comment: App. to P&A expires 9/1/18.

Michigan Department of Environmental Quality
Oil, Gas and Minerals Division

Updated Permits

11/26/2018 THRU 11/30/2018



Permit Number Permittee Number Permittee Name

RECORD OF WELL PLUGGING:

59956 104 WEST BAY EXPLORATION COMPANY
13685 S WEST BAYSHORE DR
TRAVERSE CITY, MI49684

API Well Number: 21-025-58280-01-00

Well Name: HOFFMAN 1-1 HD1

True Vertical Depth: 4437

Plugging Date: 8/15/2018

Location	QT QT QT	Sec	Township	Range	Township Name	County	Feet From Section Line	Feet From DRLG Unit
SL:	SWSWSW	1	2S	5W	MARENGO	CALHOUN	487 S 330 W	
BHL:	SESWSW	1	2S	5W	MARENGO	CALHOUN	487 S 830 W	487 S 491 E

8051 491 CONSUMERS ENERGY CO
1945 W PARNALL RD
JACKSON, MI 49201

API Well Number: 21-035-08051-00-00

Well Name: MICH GAS STORAGE 541

Plugging Date: 9/6/2018

Location	QT QT QT	Sec	Township	Range	Township Name	County	Feet From Section Line	Feet From DRLG Unit
SL:	CNNW	32	20N	6W	WINTERFIELD	CLARE	1320 N 1320 W	

Michigan Department of Environmental Quality
Oil, Gas and Minerals Division

Updated Permits

11/26/2018 THRU 11/30/2018



Permit Number Permittee Number Permittee Name

Page 4

9212 491 CONSUMERS ENERGY CO

1945 W PARNALL RD
JACKSON, MI 49201

API Well Number: 21-035-09212-00-00

Well Name: M G S C 627

Plugging Date: 9/6/2018

Location	QT QT QT	Sec	Township	Range	Township Name	County	Feet From Section Line	Feet From DRLG Unit
SL:	CNSE	30	20N	6W	WINTERFIELD	CLARE	1320 S 1320 W	1320 N 1320 E

10138 491 CONSUMERS ENERGY CO

1945 W PARNALL RD
JACKSON, MI 49201

API Well Number: 21-035-10138-00-00

Well Name: MICH GAS STORAGE 704

Plugging Date: 9/11/2018

Location	QT QT QT	Sec	Township	Range	Township Name	County	Feet From Section Line	Feet From DRLG Unit
SL:	CNNE	7	20N	5W	SUMMERFIELD	CLARE	1320 N 1320 E	1320 S 1320 W

Michigan Department of Environmental Quality
Oil, Gas and Minerals Division

Updated Permits

11/26/2018 THRU 11/30/2018



Permit Number Permittee Number Permittee Name

Page 5

10167 491 CONSUMERS ENERGY CO
1945 W PARNALL RD
JACKSON, MI 49201

API Well Number: 21-035-10167-00-00

Well Name: MICH GAS STORAGE 707

Plugging Date: 9/18/2018

Location	QT QT QT	Sec	Township	Range	Township Name	County	Feet From Section Line	Feet From DRLG Unit
SL:	CNSE	8	20N	5W	SUMMERFIELD	CLARE	1320 S 1320 W	1320 N 1320 E

13089 491 CONSUMERS ENERGY CO
1945 W PARNALL RD
JACKSON, MI 49201

API Well Number: 21-035-13089-00-00

Well Name: MICHIGAN GAS STORAGE CO
259

Plugging Date: 9/7/2018

Location	QT QT QT	Sec	Township	Range	Township Name	County	Feet From Section Line	Feet From DRLG Unit
SL:	CNNWSE	2	20N	6W	WINTERFIELD	CLARE	660 N 660 W	660 N 660 W

Michigan Department of Environmental Quality
Oil, Gas and Minerals Division

Updated Permits

11/26/2018 THRU 11/30/2018



Permit Number Permittee Number Permittee Name

Page 6

13098 491 CONSUMERS ENERGY CO
1945 W PARNALL RD
JACKSON, MI 49201

API Well Number: 21-035-13098-00-00

Well Name: MICHIGAN GAS STORAGE
CO 261

Plugging Date: 9/10/2018

Location	QT QT QT	Sec	Township	Range	Township Name	County	Feet From Section Line	Feet From DRLG Unit
SL:	SWNE	2	20N	6W	WINTERFIELD	CLARE	920 N 660 E	400 S 660 E

13970 491 CONSUMERS ENERGY CO
1945 W PARNALL RD
JACKSON, MI 49201

API Well Number: 21-035-13970-00-00

Well Name: MICHIGAN GAS STORAGE
CO 345

Plugging Date: 9/12/2018

Location	QT QT QT	Sec	Township	Range	Township Name	County	Feet From Section Line	Feet From DRLG Unit
SL:	CSENE	17	20N	5W	SUMMERFIELD	CLARE	660 S 660 E	660 S 660 E

Michigan Department of Environmental Quality
Oil, Gas and Minerals Division

Updated Permits

11/26/2018 THRU 11/30/2018



Permit Number Permittee Number Permittee Name

Page 7

15896 491 CONSUMERS ENERGY CO
1945 W PARNALL RD
JACKSON, MI 49201

API Well Number: 21-035-15896-00-00

Well Name: MICHIGAN GAS STORAGE
COMPANY 461

Plugging Date: 8/10/2018

Location	QT QT QT	Sec	Township	Range	Township Name	County	Feet From Section Line	Feet From DRLG Unit
SL:	CNSE	4	19N	6W	REDDING	CLARE	1170 S 1170 W	1170 S 1170 W

16912 491 CONSUMERS ENERGY CO
1945 W PARNALL RD
JACKSON, MI 49201

API Well Number: 21-035-16912-00-00

Well Name: M G S C 473

Plugging Date: 9/12/2018

Location	QT QT QT	Sec	Township	Range	Township Name	County	Feet From Section Line	Feet From DRLG Unit
SL:	CNSES	3	20N	6W	WINTERFIELD	CLARE	710 S 660 E	710 S 660 E

Michigan Department of Environmental Quality
Oil, Gas and Minerals Division

Updated Permits

11/26/2018 THRU 11/30/2018



Permit Number Permittee Number Permittee Name

Page 8

20652 491 CONSUMERS ENERGY CO
1945 W PARNALL RD
JACKSON, MI 49201

API Well Number: 21-035-20652-00-00

Well Name: M G S C 914

Plugging Date: 9/20/2018

Location	QT QT QT	Sec	Township	Range	Township Name	County	Feet From Section Line	Feet From DRLG Unit
SL:	CNNWNE	20	20N	6W	WINTERFIELD	CLARE	660 N 695 W	660 N 625 E

20037 103 A N R PIPELINE CO
11039 150TH AVE
BIG RAPIDS, MI 49307

API Well Number: 21-117-20037-00-00

Well Name: CRIMMINS, CATHERINE L 1

Plugging Date: 11/2/2018

Location	QT QT QT	Sec	Township	Range	Township Name	County	Feet From Section Line	Feet From DRLG Unit
SL:	SENWNW	18	12N	9W	WINFIELD	MONTCALM	790 N 990 W	530 S 330 E

Michigan Department of Environmental Quality
Oil, Gas and Minerals Division

Updated Permits

11/26/2018 THRU 11/30/2018



Permit Number Permittee Number Permittee Name

Page 9

20277 103 A N R PIPELINE CO
11039 150TH AVE
BIG RAPIDS, MI 49307

API Well Number: 21-117-20277-00-00

Well Name: NICHOLSON, JOHN & FLORENCE
1

Plugging Date: 11/2/2018

Location	QT QT QT	Sec	Township	Range	Township Name	County	Feet From Section Line	Feet From DRLG Unit
SL:	SESESE	6	12N	9W	WINFIELD	MONTCALM	330 S 330 E	330 S 330 E

20592 103 A N R PIPELINE CO
11039 150TH AVE
BIG RAPIDS, MI 49307

API Well Number: 21-117-20592-00-00

Well Name: SCHNICK A-2

Plugging Date: 11/2/2018

Location	QT QT QT	Sec	Township	Range	Township Name	County	Feet From Section Line	Feet From DRLG Unit
SL:	SENESE	7	12N	9W	WINFIELD	MONTCALM	990 N 330 E	990 N 330 E

Michigan Department of Environmental Quality
Oil, Gas and Minerals Division

Updated Permits

11/26/2018 THRU 11/30/2018



Permit Number Permittee Number Permittee Name

61305 6418 W B OSBORN OIL AND GAS
OPERATIONS LTD
1250 NORTH EAST LOOP 410
SUITE 600
SAN ANTONIO, TX 78209

API Well Number: 21-133-62003-00-00

Well Name: ROSNECK 1-36

Plugging Date: 8/22/2018

Location	QT QT QT	Sec	Township	Range	Township Name	County	Feet From Section Line	Feet From DRLG Unit
SL:	NENWSW	36	18N	8W	OSCEOLA	OSCEOLA	2286 S 790 W	
BHL:	NENWSW	36	18N	8W	OSCEOLA	OSCEOLA	2286 S 790 W	330 N 517 E

Michigan Department of Environmental Quality
Oil, Gas and Minerals Division

Updated Permits

11/26/2018 THRU 11/30/2018



Permit Number Permittee Number Permittee Name

APPLICATIONS TO CHANGE WELL STATUS:

59265 7739 LAYLINE OIL AND GAS LLC
820 GESSNER ROAD, SUITE 1145

HOUSTON, TX 77024 USA

API Well Number: 21-035-17919-01-00

Well Name: STATE WINTERFIELD 13-12A True Vertical Depth: 5260

Approval Date: 11/26/2018

Location	QT QT QT	Sec	Township	Range	Township Name	County	Feet From Section Line	Feet From DRLG Unit
SL:	NWSENE	12	20N	6W	WINTERFIELD	CLARE	1655 N 987 E	
BHL:	NWSENE	12	20N	6W	WINTERFIELD	CLARE	1661 N 987 E	330 N 330 W

Proposed Rework: ACOWS to Perforate and Test Current Formation

Comment: ACOWS to recompleted well in the Detroit River Fmn, expires 11/26/19.

32372 7739 LAYLINE OIL AND GAS LLC
820 GESSNER ROAD, SUITE 1145

HOUSTON, TX 77024 USA

API Well Number: 21-035-32372-00-00

Well Name: BLACKLEDGE, RICHARD 4-30

Approval Date: 11/26/2018

Location	QT QT QT	Sec	Township	Range	Township Name	County	Feet From Section Line	Feet From DRLG Unit
SL:	NENWNE	30	20N	6W	WINTERFIELD	CLARE	585 N 982 W	585 N 330 E

Proposed Rework: ACOWS to Perforate and Test Current Formation

Comment: ACOWS to recomplete well in the Detroit River Fmn., expires 11/26/19.

Michigan Department of Environmental Quality
Oil, Gas and Minerals Division

Updated Permits

11/26/2018 THRU 11/30/2018



Permit Number Permittee Number Permittee Name

BOTTOM HOLE LOCATION CORRECTIONS:

61353 6498 WOLVERINE GAS AND OIL COMPANY
OF MICHIGAN LLC
ONE RIVERFRONT PLAZA
55 CAMPAU, NW
GRAND RAPIDS, MI 49503

API Well Number: 21-077-62006-01-00

Well Name: CLOUGH 29-1A

Correction Date: 11/28/2018

Location	QT QT QT	Sec	Township	Range	Township Name	County	Feet From Section Line	Feet From DRLG Unit
SL:	NENESE	29	3S	9W	CLIMAX	KALAMAZOO	2431 S 100 E	
BHL:	NENESE	29	3S	9W	CLIMAX	KALAMAZOO	2622 S 122 E	1294 S 1211 W

Michigan Department of Environmental Quality
Oil, Gas and Minerals Division

Updated Permits

11/26/2018 THRU 11/30/2018



Permit
Number

Permittee
Number

Permittee
Name

Page 13

TRANSFER OF OWNERSHIP:

PLEASE SEE THE ATTACHED LIST

