

Project Area Contamination Survey (PACS) - FINAL

Blue Water Bridge Plaza Project 1410 Elmwood Street Port Huron, Michigan 48060

Prepared for:



September 1, 2022

WSP Michigan, Inc. 500 Griswold Street Guardian Bldg., Suite 2600 Detroit, Michigan 48226 313-963-5760 / fax 313-963-6910 www.wsp.com

Table of Contents

1.0	EXECUTIVE SUMMARY1			
2.0	INTRO	DUCTION	6	
2.1	Purpo	ose of PACS	6	
2.2		ct Location		
2.3		ral Project Background and Description		
2.4		Scope-of-Work		
2.5	Devia	tions	8	
2.6		ficant Assumptions		
2.7		al Terms and Conditions		
2.8	Relia	nce	9	
3.0	RECO	RDS REVIEW	10	
3.1	Feder	al and State Environmental Database Record Sources	10	
•	3.1.1	NPL: National Priorities List		
	3.1.2	Proposed NPL: Proposed National Priorities List		
	3.1.3	Delisted NPL: Delisted National Priorities List Sites		
	3.1.4	SEMS: Superfund Enterprise Management System	.11	
	3.1.5	SEMS-ARCHIVE: Superfund Enterprise Management System Archive	.12	
	3.1.6	CORRACTS: Corrective Action Report		
	3.1.7	RCRA-TSDF: Resource Conservation and Recovery Act - Treatment, Storage, or		
		Disposal Facilities		
	3.1.8	RCRA Generators:		
	3.1.9	RCRA-NonGen: RCRA Non Generators		
		US ENG CONTROLS: Engineering Controls Sites List		
		US INST CONTROL: Sites with Institutional Controls		
	3.1.12	ERNS Spills: Emergency Response Notification System	.14	
		US Brownfields		
		INVENTORY: Listing of Contaminated Sites PART 201: Part 201 Site List		
		DEL PART 201: Delisted List of Contaminated Sites		
		State Landfill (SWL/LF) Facilities		
		HISTORIC LF: Inactive Solid Waste Facilities		
		LUSTs: Leaking Underground Storage Tanks		
		UST: Underground Storage Tanks		
		ASTs: Aboveground Storage Tanks		
		AUL: Engineering and Institutional Controls		
		Brownfields		
	3.1.24	BEA: Baseline Environmental Assessment	.17	
	3.1.25	FINDS: Facility Index System	.17	
		ECHO: Enforcement and Compliance History Online Database		
		AIRS: Permit and Emissions Inventory Data		
	3.1.28	DRYCLEANERS: Drycleaner Establishments	.18	
		WDS: Waste Data System		
		SPILLS: List of Spills		
		EDR MGP: EDR Proprietary Manufactured Gas Plants		
		EDR Historic Auto: EDR Exclusive Historic Gas Stations		
	3.1.33	EDR Historic Cleaners: EDR Exclusive Historic Dry Cleaners	.19	

		RGA LUST: Recovered Government Archive Leaking Underground Storage Tan	
	3.1.35	RGA Part 201: Recovered Government Archive State Hazardous Waste Facilities	
	2 4 20	List RGA LF: Recovered Government Archive Solid Waste Facilities List	
3.2		nary Table	
3.3		nal Pipeline Mapping System	
3.4		atory Agency File and Records Review	
3.5	Physi	cal Setting Sources	24
0.0	3.5.1		24
	3.5.2	Soils Overlying the Bedrock Formation	
	3.5.3	Bedrock Geology	
	3.5.4	Hydrology and Hydrogeology	
3.6		rical Use Information	
	3.6.1	Sanborn Maps	
	3.6.2	Aerial Photographs	
	3.6.3	Historic Topographic Maps	
	3.6.4	Street Directories	
3.7	Prior	Reports	36
3.8	Histor	ric Use Information Summary	37
4.0	RECO	NNAISSANCE	37
-			
4.1		odology and Limiting Conditions	
4.2		ral Project Observations	
4.3	4.2.1	Solid Waste iew	
5.0	EVAL	JATION	.41
5.0 5.1	EVALU Evalu	JATIONation Purpose and Criteria	. 41 41
5.0	EVALU Evalu Findir	JATION ation Purpose and Criteria ngs and Opinions	. 41 41 41
5.0 5.1	EVALU Evalu Findir 5.2.1	JATION ation Purpose and Criteria ngs and Opinions Wilton's TV & Appliance Inc. (Site #1)	.41 41 41 42
5.0 5.1	EVALU Evalu Findir 5.2.1 5.2.2	JATION ation Purpose and Criteria ngs and Opinions Wilton's TV & Appliance Inc. (Site #1) North Port Pennzoil (Site #2)	.41 41 41 42 42
5.0 5.1	EVALU Evalu Findir 5.2.1 5.2.2 5.2.3	JATION ation Purpose and Criteria ngs and Opinions Wilton's TV & Appliance Inc. (Site #1) North Port Pennzoil (Site #2) Koehn's Texaco Service (Site #3)	.41 41 42 42 42
5.0 5.1	EVALU Evalu Findir 5.2.1 5.2.2 5.2.3 5.2.3 5.2.4	JATION ation Purpose and Criteria ngs and Opinions Wilton's TV & Appliance Inc. (Site #1) North Port Pennzoil (Site #2) Koehn's Texaco Service (Site #3) Star Location 1268 (Site #4)	.41 41 42 42 42 42 42
5.0 5.1	EVALU Evalu Findir 5.2.1 5.2.2 5.2.3 5.2.4 5.2.5	JATION ation Purpose and Criteria	.41 41 42 42 42 42 42 43
5.0 5.1	EVALU Evalu Findir 5.2.1 5.2.2 5.2.3 5.2.4 5.2.5 5.2.6	JATION ation Purpose and Criteria	.41 41 42 42 42 42 43 43
5.0 5.1	EVALU Evalu Findir 5.2.1 5.2.2 5.2.3 5.2.4 5.2.5 5.2.6 5.2.6 5.2.7	JATION ation Purpose and Criteria mgs and Opinions Wilton's TV & Appliance Inc. (Site #1) North Port Pennzoil (Site #2) Koehn's Texaco Service (Site #3) Star Location 1268 (Site #4) Speedway #8825 (Site #5) Speedway #7721 (Site #6) Amoco Oil Co. (Site #7)	.41 41 42 42 42 42 42 43 43 44
5.0 5.1	EVALU Evalu Findir 5.2.1 5.2.2 5.2.3 5.2.4 5.2.5 5.2.6 5.2.7 5.2.8	JATION ation Purpose and Criteria	.41 41 42 42 42 42 43 43 43 43
5.0 5.1	EVALU Evalu Findir 5.2.1 5.2.2 5.2.3 5.2.4 5.2.5 5.2.6 5.2.7 5.2.8 5.2.9	JATION ation Purpose and Criteria	.41 41 42 42 42 42 42 43 43 43
5.0 5.1	EVALU Evalu Findir 5.2.1 5.2.2 5.2.3 5.2.4 5.2.5 5.2.6 5.2.7 5.2.8 5.2.9 5.2.10	JATION ation Purpose and Criteria	.41 41 42 42 42 42 43 43 43 45 45 45
5.0 5.1	EVALU Evalu Findir 5.2.1 5.2.2 5.2.3 5.2.4 5.2.5 5.2.6 5.2.7 5.2.8 5.2.9 5.2.10 5.2.10 5.2.10	JATION ation Purpose and Criteria mgs and Opinions. Wilton's TV & Appliance Inc. (Site #1) North Port Pennzoil (Site #2) Koehn's Texaco Service (Site #3) Star Location 1268 (Site #4) Speedway #8825 (Site #4) Speedway #7721 (Site #6) Amoco Oil Co. (Site #7) Port Huron Towing (Site #8) Duty Free Americas (Site #9) United 4006 Tulsa Oil Corp. (Site #10) USA Station #315 (Site #11)	.41 41 42 42 42 42 43 43 43 43
5.0 5.1	EVALU Evalu Findir 5.2.1 5.2.2 5.2.3 5.2.4 5.2.5 5.2.6 5.2.7 5.2.8 5.2.7 5.2.8 5.2.9 5.2.10 5.2.10 5.2.11 5.2.2	JATION ation Purpose and Criteria	.41 41 42 42 42 42 43 43 43 43
5.0 5.1	EVALU Evalu Findir 5.2.1 5.2.2 5.2.3 5.2.4 5.2.5 5.2.6 5.2.7 5.2.8 5.2.9 5.2.10 5.2.11 5.2.12 5.2.12 5.2.13	JATION ation Purpose and Criteria	.41 42 42 42 42 42 43 43 43
5.0 5.1	EVALU Evalu Findir 5.2.1 5.2.2 5.2.3 5.2.4 5.2.5 5.2.6 5.2.7 5.2.8 5.2.9 5.2.10 5.2.11 5.2.12 5.2.13 5.2.14	JATION ation Purpose and Criteria	.41 41 42 42 42 42 42 43 43 43
5.0 5.1	EVALU Findir 5.2.1 5.2.2 5.2.3 5.2.4 5.2.5 5.2.6 5.2.7 5.2.8 5.2.9 5.2.10 5.2.10 5.2.11 5.2.12 5.2.13 5.2.13 5.2.14 5.2.15	JATION ation Purpose and Criteria mgs and Opinions Wilton's TV & Appliance Inc. (Site #1) North Port Pennzoil (Site #2) Koehn's Texaco Service (Site #3) Star Location 1268 (Site #4) Speedway #8825 (Site #4) Speedway #8825 (Site #5) Speedway #7721 (Site #6) Amoco Oil Co. (Site #7) Port Huron Towing (Site #8) Duty Free Americas (Site #9) United 4006 Tulsa Oil Corp. (Site #10) USA Station #315 (Site #11) Pete's Car Care (Site #12) Detroit Edison Pine Grove Substation (Site #13) MI Dept. of Transportation Blue Water Bridge (Site #14). Koppel's Shell (Site #15)	.41 42 42 42 42 42 43 43 43
5.0 5.1	EVALU Findir 5.2.1 5.2.2 5.2.3 5.2.4 5.2.5 5.2.6 5.2.7 5.2.8 5.2.9 5.2.10 5.2.10 5.2.11 5.2.12 5.2.13 5.2.14 5.2.13 5.2.14 5.2.15 5.2.15 5.2.16	JATION ation Purpose and Criteria. mgs and Opinions. Wilton's TV & Appliance Inc. (Site #1) North Port Pennzoil (Site #2) Koehn's Texaco Service (Site #3) Star Location 1268 (Site #4) Speedway #8825 (Site #4) Speedway #8825 (Site #5) Speedway #7721 (Site #6) Amoco Oil Co. (Site #7) Port Huron Towing (Site #8) Duty Free Americas (Site #9) United 4006 Tulsa Oil Corp. (Site #10) USA Station #315 (Site #11) Pete's Car Care (Site #12) Detroit Edison Pine Grove Substation (Site #13) MI Dept. of Transportation Blue Water Bridge (Site #14). Koppel's Shell (Site #15) Moser Coal (Site #16).	.41 42 42 42 42 42 43 43 43
5.0 5.1	EVALU Findir 5.2.1 5.2.2 5.2.3 5.2.4 5.2.5 5.2.6 5.2.7 5.2.8 5.2.9 5.2.10 5.2.11 5.2.12 5.2.13 5.2.14 5.2.15 5.2.16 5.2.17	JATION	.41 41 42 42 42 42 42 43 43 43
5.0 5.1	EVALU Findir 5.2.1 5.2.2 5.2.3 5.2.4 5.2.5 5.2.6 5.2.7 5.2.8 5.2.9 5.2.10 5.2.11 5.2.12 5.2.13 5.2.14 5.2.15 5.2.16 5.2.17 5.2.18	JATION	.41 42 42 42 42 42 43 43 43
5.0 5.1	EVALU Findir 5.2.1 5.2.2 5.2.3 5.2.4 5.2.5 5.2.6 5.2.7 5.2.8 5.2.9 5.2.10 5.2.11 5.2.12 5.2.13 5.2.14 5.2.12 5.2.13 5.2.14 5.2.15 5.2.16 5.2.15 5.2.16 5.2.15 5.2.16 5.2.15 5.2.16 5.2.13 5.2.14 5.2.21 5.2.21 5.2.2 5.2.3 5.2.4 5.2.5 5.2.6 5.2.7 5.2.8 5.2.10 5.2.11 5.2.12 5.2.13 5.2.13 5.2.14 5.2.12 5.2.13 5.2.14 5.2.12 5.2.13 5.2.14 5.2.12 5.2.13 5.2.14 5.2.12 5.2.13 5.2.14 5.2.12 5.2.13 5.2.14 5.2.15 5.2.10 5.2.12 5.2.13 5.2.10 5.2.11 5.2.12 5.2.13 5.2.14 5.2.15 5.2.16 5.2.17 5.2.13 5.2.10 5.2.11 5.2.12 5.2.13 5.2.10 5.2.12 5.2.13 5.2.12 5.2.13 5.2.10 5.2.12 5.2.13 5.2.12 5.2.13 5.2.12 5.2.13 5.2.12 5.2.13 5.2.12 5.2.13 5.2.12 5.2.13 5.2.12 5.2.13 5.2.12 5.2.13 5.2.14 5.2.12 5.2.13 5.2.14 5.2.12	JATION	.41 42 42 42 42 42 42 43 43
5.0 5.1	EVALU Findir 5.2.1 5.2.2 5.2.3 5.2.4 5.2.5 5.2.6 5.2.7 5.2.8 5.2.9 5.2.10 5.2.11 5.2.12 5.2.10 5.2.11 5.2.12 5.2.13 5.2.14 5.2.15 5.2.15 5.2.16 5.2.15 5.2.16 5.2.17 5.2.18 5.2.19 5.2.20	JATION	.41 42 42 42 42 42 42 43 43

5.2.22	One Hour Cleaners (Site #22)	.49
	Shell Port Huron #3 (Site #23)	
	Former Gasoline Station (Site #24)	
5.2.25	Former Auto Repair and Oil Storage (Site #25)	51
5.2.26	Clark Oil #635 (Site #26)	51
5.2.27	Former Gas Station (Site #27)	52
5.2.28	Ecolab	52
5.2.29	Blue Water Transit	52
	Shell Port Huron #2	
5.2.31	2830-2866 Pine Grove Ave. & 1631-1641 Garfield	53
5.2.32	Begin Transport	53
5.2.33	3846113 Canada Inc.	53
5.2.34	Family Dollar Stores	53
	CA Wood Auto Co.	
5.2.36	MDOT	54
5.2.37	Michigan Department of State Police	55
	Former City Bottling Works	
5.2.39	Amoco Oil Co	.55
	Marina	
	Star Location #1325	
	Joe's Sinclair Service	
	Pine Grove Corp.	
	Troy Dry Cleaners, Inc	
	Kemp Printing	
	MDOT Right-of-Way Former Davis	
	City of Port Huron WTP	
	Metalor Technologies USA Corporation	
	Thomas Edison Inn/Blue Water Convention Center	
	Speedway #8822	
	Blue Water Fuel	
	Port Huron Hotels	
	Speedy Q Market #206	
	E B Eddy Paper Inc.	
	Henkel Corporation	
5.2.56	Barbru Grocery	.59
CONC	LUSIONS	59
REFE	RENCES	64
SIGN/	TURES OF ENVIRONMENTAL PROFESSIONALS	67
		-
GLOS	SARY	68

6.0

7.0

8.0

9.0

Appendices

APPENDIX A : FIGURES

APPENDIX B : ENVIRONMENTAL DATABASE SEARCH REPORT

APPENDIX C : AERIAL PHOTOGRAPHS

APPENDIX D : SANBORN™ FIRE INSURANCE MAPS

APPENDIX E : HISTORIC TOPOGRAPHIC MAPS

APPENDIX F : CITY DIRECTORY INFORMATION

APPENDIX G : PROJECT AREA PHOTOGRAPHS

1150

1.0 EXECUTIVE SUMMARY

This report documents a Project Area Contamination Survey (PACS) performed for the Blue Water Bridge (BWB) Plaza (the Project Area) for the Michigan Department of Transportation (MDOT). A PACS was previously conducted in 2002 to inform the National Environmental Policy Act (NEPA) decision. The purpose of this PACs is to reevaluate and inform a decision for the NEPA reevaluation. The Project Area covers approximately 99 acres and is roughly bounded by I-94/I-69, Riverside Drive, Scott Avenue, and the Black River on the west, Riverview Street on the north, Pine Grove Avenue to Church Street to 10th Avenue on the east, and Scott Avenue and Lyon Street on the south. The Project Area is situated in Port Huron, St. Clair County, Michigan as shown on Figure 1 in Appendix A.

The purpose of the PACS is to investigate parcels of property for known or potential environmental contamination that could affect the Project's design, cost, or schedule. The primary objectives in conducting the PACS are to determine: 1) whether any recognized environmental conditions (RECs) exist in connection with the Project Area; 2) if a Preliminary Site Investigation (PSI) is necessary to evaluate the RECs; and 3) to provide suggested mitigation for any issues.

The PACs evaluation included the following activities: 1) governmental database records search, with a review of supplemental state or local agency records to help clarify key information in the database search report, as appropriate; 2) site reconnaissance to help identify properties or uses that could potentially impact the Project Area as well as to verify the database findings; and 3) historical sources review (aerial photographs, Sanborn fire insurance maps, street directories, and topographic maps) to obtain information regarding the historical use of properties near or within the Project Area.

The current PACS identified 27 RECs both within and immediately adjacent to the Project Area as shown on Figure 2 in Appendix A. The list number of the RECs below correspond to the REC numbers illustrated on Figure 2. The following table summarizes the RECs:

- The Wilton's TV Appliance Repair facility at 2703 Pine Grove Avenue, immediately north
 of the Project Area is a UST facility. The UST was reportedly removed, but no information
 was available regarding whether any contamination existed on the property. Because this
 property is immediately adjacent to the Project Area, and groundwater flow in the area
 generally flows south, contaminants could have migrated and impacted the Project Area.
- 2. An instant oil change facility has been present at 2624 14th Avenue, immediately west of the north part of the Project Area since the late 1980s. Before that, the property was occupied by an auto body repair facility and a battery sales facility. No information is available regarding whether contamination exists on the property. Because this property

115D

is immediately adjacent to the Project Area, contaminants could extend onto or have migrated and impacted the Project Area.

- 3. The former Koehn's Texaco service station at 1719 Hancock Street was a former gas station during at least the 1970s and was situated immediately north and west of the Project Area. No information is available regarding whether the USTs associated with the former gas station were removed, or whether soil and/or groundwater contamination exists in connection with the facility. Groundwater on several nearby properties has been shown to flow to the south, which would allow contaminants to migrate and impact the Project Area.
- 4. The former Star Location 1268 facility at 2601 13th Avenue is situated within the northern part of the Project Area. This is a LUST facility with an open investigation, and soil and groundwater contamination exists on the property.
- 5. The Speedway #8825 facility at 2619 and 2621 Pine Grove Avenue is immediately east of the Project Area. Contamination exists in connection with this facility that extends under Hancock Street, and groundwater flow at the facility has been shown to flow to the south toward the Project Area.
- 6. The Speedway #7721 facility at 2610 Pine Grove Avenue is northeast of the Project Area. Soil and groundwater contamination associated with this facility exists and has migrated to the southwest toward the Project Area.
- The BP gas station (former Amoco Oil) at 2539 Pine Grove Avenue is within the excluded area and in close proximity to the Project Area. Contamination exists on the property at concentrations exceeding unrestrictive regulatory criteria and may have migrated and impacted the Project Area.
- 8. The former Port Huron Towing business occupied 1700 Hancock Street, mostly within the excluded area between the northern part of the Project Area and the north-central part of the Project Area, from at least the mid-1950s through the mid-1970s. Aerial photographs show what appears to be an impound yard or a junkyard with many vehicles parked in it. The vehicles appear to have leaked fluids, contaminating the soil and groundwater. Construction of a sewer line through the area occupied by the former towing company encountered contaminated soil. The contamination may extend onto or have migrated and impacted the Project Area.
- 9. The Duty Free Americas facility at 2425 Pine Grove Avenue on the northern portion of the Project Area was formerly the location of an automobile manufacturing facility and machine shops with both aboveground and underground petroleum storage and probable solvent

use. Soil and groundwater contamination likely exists in connection with the former manufacturing operation.

- 10. The former United 4006 Tulsa Oil facility at 2401 Pine Grove Avenue is situated on the northern part of the Project Area. It was a gas station from the early 1950s through the 1980s. Although the USTs were removed, no information is available regarding whether contamination is present in connection with the former gas station operation.
- 11. The former USA Station #315 facility at 2432 Pine Grove Avenue is on the northern part of the Project Area and is an open LUST facility. The property is contaminated with petroleum compounds, the extent of which has not been defined.
- 12. The former Pete's Car Care facility at 2402 Pine Grove Avenue is an excluded property at the northeast corner of Pine Grove Avenue and Elmwood Street and is surrounded by the Project Area. The property is contaminated with petroleum compounds, the extent of which has not been defined, and could have migrated and impacted the Project Area.
- 13. The Detroit Edison Pine Grove Substation at 1508 Elmwood Street has been present on the Project Area since 1926. The electrical equipment within the substation may have leaked during the last 95 years, contaminating the soil and/or groundwater with transformer oil and other substances, including polychlorinated biphenyls (PCBs).
- 14. The ""MI Dept. of Transportation Blue Water Bridge" facility at 1410 Elmwood Street within the Project Area is listed in the LUST database and has had multiple releases reported. At least one of the release investigations is still listed as open, indicating that contamination exists on the Project Area.
- 15. The former Koppels Shell at 2327 Pine Grove Avenue was a gas station in the 1950s and early 1960s and was situated on the central portion of the Project Area under the existing bridge plaza. No information is available regarding whether the USTs were removed or whether soil or groundwater contamination exists. This area is currently under about 25 feet of fill.
- 16. The former Moser Coal Yard at 2201 Pine Grove Avenue was on the central portion of the Project Area during the 1950s and 1960s. Residual coal apparently remained on the property after this operation ceased. Coal residue contains heavy metals, and can contaminate soil underlying coal storage areas, particularly when stored on the ground. This area is currently under about 25 feet of fill.
- 17. The former Bradley's Citgo facility at 2307 Pine Grove Avenue was a gas station during the 1950s and 1960s and was situated on the central portion of the Project Area under the

existing bridge plaza. No information is available regarding whether the USTs were removed or whether soil or groundwater contamination exists. This area is currently under about 25 feet of fill.

- 18. The former Pete's Marathon Car Care facility at 2308 Pine Grove Avenue was a gas station from the 1940s through the late 1970s and was situated on the central portion of the Project Area under the existing bridge plaza. The USTs were removed and some of the contaminated soil was excavated and disposed; however, residual contamination remains. The release investigation is currently listed as open. This area is currently under about 25 feet of fill.
- 19. The former London Farm Dairy facility at 2119 12th Avenue occupied the south-central part of the Project Area and is a LUST facility with an open investigation. Soil and groundwater contamination exists on the property. In addition, WSP observed a hydraulic hoist remaining in the ground at the location of the former garage building on the east part of the property.
- 20. The former Guizar's Auto Company at 2107-2111 Pine Grove Avenue was a gas station and auto repair facility situated on the southeast part of the Project Area from the 1940s through the 1960s. There is no information available regarding whether the USTs associated with the former gas station were removed or whether soil and/or groundwater contamination exists.
- 21. The former Ayotte Dugal B facility at 2108 Pine Grove Avenue was a gas station that operated immediately east of Pine Grove Avenue and north of (abandoned) Mansfield Street within the Project Area from the 1960s through the 1980s. No information is available regarding whether the USTs were removed or whether soil or groundwater contamination exists.
- 22. The former One Hour Cleaners facility at 2037 Pine Grove Avenue was situated on the southeast part of the Project Area. This facility was a gas station from about 1940 through the 1960s, and a dry cleaner from the late 1960s through 2001. Soil and groundwater contamination associated with either or both former businesses likely is present on the property.
- 23. The former Shell Port Huron #3 facility at 2014 Pine Grove Avenue was situated between Pine Grove Avenue and 10th Avenue on the southeast part of the Project Area was a gas station from the early 1970s through the late 1990s and is a LUST facility. The investigation is listed as open, and contamination exists on the property.

- 24. A former gas station was present at 2004 10th Avenue, immediately northeast of the southeast portion of the Project Area from the 1930s through 1950s. No information is available regarding whether the USTs were removed, or whether soil and/or groundwater contamination exists in connection with the former operation. Groundwater at a nearby facility was shown to flow to the west, which could allow contamination to migrate and impact the Project Area.
- 25. The property at 1413 Lyon Street and 1915 10th Avenue, situated within the southeast portion of the Project Area, were occupied by auto repair facilities and oil storage beginning in the late 1940s and lasting until the 1970s. Auto repair facilities often have contamination associated with them as a result of leaks, spills, drips, poor housekeeping, and/or improper waste disposal practices.
- 26. A gas station immediately southeast of the southeast corner of the Project Area has been at 1912-18 Pine Grove Avenue from 1959 through 2014, and a release was reported in 1991. High concentrations of soil and groundwater contaminants are present on the property, and contamination has migrated off the property onto the Project Area. An activity and use limitation (AUL) is filed with MDOT for contamination that remains in the Pine Grove Avenue right-of-way.
- 27. The property at 1310 Lyon Road is immediately south of the southeast part of the Project Area and operated as a gas station from the late 1940s through the early 1970s. Contamination may have migrated from this facility onto the adjacent Project Area.

Based on the information gathered as part of this PACS evaluation, review of the relevant data, and understanding of the planned activities, WSP recommends the following activities be completed:

- 1) Conduct Preliminary Site Investigation (PSI) testing activities to evaluate the above RECs for the presence or absence of contamination to serve as a basis for worker protection and contaminant material handling, management, and disposal.
- 2) The open LUST investigations for incidents within the Project Area should be brought to closure in accordance with Part 213 of Michigan's Natural Resources and Protection Act of 1994 (1994 PA 451 Part 213) so that proposed construction activities do not exacerbate contamination or impede investigatory or cleanup activities that need to be conducted.
- The construction contract should include provisions to handle, manage, and dispose of contaminated waste in case unanticipated contamination is encountered during project construction activities.

vsp

This executive summary briefly discusses the conclusions of this assessment. Reading it should not be considered a substitute for reading the entire report. Only the report in its entirety should be relied upon to provide complete information regarding the observations when reviewing the environmental conditions for the Project.

2.0 INTRODUCTION

The work for this PACS was completed by Adam Heft and reviewed by David VanGoethem. All activities were completed by an Environmental Professional, as defined in §312.10 of 40 CFR Part 312. Both individuals have the specific qualifications based on education, training, and experience to assess a corridor of the nature, history, and setting of the Project.

This PACS follows the guidance set forth in Section 14.13 of the MDOT Road Design Manual and detailed in Task 2810: Project Area Contamination Survey of the MDOT Program/Project Management System Task Manual and was conducted in general accordance with American Society of Testing Materials (ASTM) E1527-13: Standard Practice for Environmental Site Assessments: Phase I Environmental Site Assessment Process. Although this evaluation incorporates several elements of a Phase I Environmental Site Assessment (ESA), this assessment does not constitute an "all appropriate inquiry" (AAI) in accordance with U.S. EPA's "Standards and Practices for All Appropriate Inquires" (40 CFR Part 312), nor a complete Phase I ESA in accordance with ASTM E1527-13.

2.1 Purpose of PACS

The purpose of the PACS is to investigate parcels of property or areas of known or potential environmental contamination that could affect the Project Area's design, cost, or schedule. The primary objectives in conducting the PACS are to determine: 1) whether any RECs exist in connection with the Project Area; 2) if PSI testing is necessary to evaluate the RECs; and 3) to provide suggested mitigation for any issues.

2.2 Project Location

The Project Area is bounded by roads as follows: from the I-94/I-69/Hancock Street intersection, south along I-94/I-69 to Riverside Drive, northwest to Scott Avenue, then southeast along Scott Avenue to the Black River, then across I-94/I-69 along Scott Avenue, east to the a point east of 11th Avenue, then generally southeast to Lyon Street, east to Poplar Street, north to Scott Avenue and 10th Avenue, north along 10th Avenue to Elmwood Street, west half a block then north to Church Street, west to Pine Grove Avenue, northwest along Pine Grove Avenue to Riverview Street, then west to I-94/I-69. Several properties within the northern part of this area are excluded from this portion of the Project Area (collectively referred to as the "Excluded Area"): property

occupied by McDonalds Restaurant, the BP gasoline station, the Wendy's Restaurant, The Speedway gas station at the northwest corner of Hancock Street and Pine Grove Avenue, the Penzoil facility and a florist shop at the northeast corner of Hancock Street and 14th Avenue, and a vacant parcel at the northeast corner of Pine Grove Avenue and Elmwood Street. The Project Area is located within the city of Port Huron, St. Clair County, Michigan as shown on Figures 1 and 2 in Appendix A.

2.3 General Project Background and Description

The Blue Water Bridge (BWB) is the third-busiest crossing between the United States and Canada, and the second busiest truck crossing between the two countries. MDOT began studying the BWB plaza for expansion in 2002. The study was driven by the small size of the existing plaza (18 acres), along with the need for increased border security, new inspection technologies, procedures, and policies, traffic growth, safety concerns, and aging and functionally obsolete infrastructure leading to the plaza.

MDOT successfully completed an Environmental Impact Statement (EIS) and obtained a Record of Decision (ROD) through the Federal Highway Administration in 2009, completing environmental clearance for a recommended alternative to move forward into detailed design and construction of a 38-acre plaza expansion for a total plaza size of 56 acres. At that time, the project was divided into four separate construction contracts. Additionally, significant real estate acquisition occurred resulting in the purchase of 125 residences and 16 businesses by MDOT for the plaza and corridor expansion.

In May 2010, Customs and Border Protection (CBP) announced it could not fund their portion of the plaza expansion. In response MDOT and CBP created a more affordable plaza expansion proposal consisting of a 16-acre expansion that would only process commercial inspections. This revised alternative was defined in the Blue Water Bridge Land Port of Entry Feasibility Study Revision on behalf of the General Services Administration (GSA) in December 2011.

A \$30 million Transportation Investment Generating Economic Recovery (TIGER) grant and other sources provided funding to complete the first construction contract in 2012 which involved the reconstruction of 2.2 miles of the I-94/I-69 corridor approaching the BWB plaza, and the replacement and widening of the I-94/I-69 bridge over the Black River.

In 2013, MDOT investigated a more comprehensive solution to replace the reduced proposal announced in 2010, which did not address many of the operational and circulation issues that exist at the current plaza. MDOT updated the BWB master plan, which included the concept of a revised 33.5-acre expansion that provides a better solution for future plaza needs. This option remains within the approved footprint of the ROD.

The current project primarily consists of refining the master plan alternative, completing an environmental re-evaluation and feasibility study with GSA, CBP, and other federal partners including the United States Department of Agriculture (USDA), and United States Food and Drug Administration (FDA) within the plaza.

The plaza alternative would be constructed on the west side of Pine Grove Avenue and to the north and south of the existing plaza. The proposed expansion includes new customs processing and inspection for commercial vehicles, relocation of Duty Free to the south side of the plaza, new passenger vehicle secondary inspection on existing plaza, replacement of toll facilities, new MDOT administration building, new satellite maintenance facilities, reconfiguration of the plaza, new exit control to deter port runners, new exit ramp to Pine Grove Avenue and provides three outbound lanes through the plaza.

An environmental re-evaluation is occurring to review environmental impacts due to changes in the project design, scope, affected environment or proposed mitigation, and provide updated analysis required by any new laws, regulations, or guidance established since the 2009 ROD.

2.4 PACS Scope-of-Work

This PACs evaluation included the following activities: 1) governmental database search by Environmental Data Resources (EDR), with review of supplemental state or local agency records to help clarify key information in the EDR report, as appropriate; 2) site reconnaissance to help identify properties that could potentially impact the Project Area as well as verify the EDR database findings; 3) historical sources review (aerial photographs, Sanborn fire insurance maps, street directories, and topographic maps) to obtain information regarding the historical use of properties in the Project Area; and 4) an interview with an MDOT representative about historical activities within the Project Area. This PACS report was prepared to discuss the information gathered through the above activities.

2.5 Deviations

No deviations from the above scope of work occurred.

2.6 Significant Assumptions

Certain information contained in this report was obtained from agencies and various other sources. In preparing this report, WSP relied on the information provided by these sources unless WSP had actual knowledge the information was incorrect or believed that certain information was incorrect based on other information obtained while performing the study. Except as discussed in the report, WSP did not verify the accuracy of the information provided to it.

2.7 Special Terms and Conditions

In the professional judgment of WSP, the scope of this investigation was sufficient to determine whether further investigation is needed, given the nature and specific circumstances of the Project. WSP performed this evaluation in conformance with the care and skill currently exercised by reputable environmental consulting firms practicing under similar conditions. No other warranty or representation of any kind, expressed or implied, at common law or created by statute, is extended, made or intended by WSP's rendering of consulting services or furnishing oral and/or written reports of its findings.

Contaminants may be hidden in subsurface materials, having been intentionally covered, or because they were covered by foliage, water, snow, concrete, asphalt, or other materials. This contamination may not be present in predictable locations. The most that WSP could do is formulate a logical assessment program with reasonable time and cost limits to reduce, but not eliminate, the client's risk of later discovering previously unknown contamination. More extensive exploration could reduce the probability of finding contamination, if present; however, even after extensive exploration, WSP would be unable to say with total certainty that no environmental issues are present in connection with the Project Area.

WSP conducted what it believes was an appropriate inquiry for a PACS. This inquiry was not an exhaustive assessment. A point exists at which the cost of the information obtained, or the time required to gather it outweighs the usefulness of the information and, in fact may be a material detriment to the orderly completion of the report. WSP attempted to balance the cost and time to perform this evaluation with the need to reduce uncertainty about unknown conditions by obtaining additional information.

No warranty can be made that conditions observed were representative of areas not observed. Tests or data collected for this report were obtained only for the purposes stated in this report and should not be used for reasons other than those intended.

This report does not constitute legal advice, nor does it purport to give legal advice. Environmental conditions and regulations are subject to constant change and reinterpretation. It should not be assumed that current conditions and/or regulatory positions will remain constant. Furthermore, because the facts stated in this report are subject to professional interpretation, differing conclusions could be reached by other Environmental Professionals.

2.8 Reliance

WSP has no obligation to any third party who intends to or will rely on this report and specifically disclaims such responsibility. WSP assumes no obligation for reporting any facts revealed by the

PACS or contained in the report to any entity other than MDOT. MDOT may rely on the conclusions in this report.

3.0 RECORDS REVIEW

Reasonably ascertainable documents and photographs were searched to assist in compiling information about the historic use of the Project Area. These reasonably ascertainable items included local governmental records, regulatory agency records, aerial photographs, historical topographic maps and street directories. An EDR report was obtained, which identified facilities included in governmental databases that are known to be contaminated or that use contaminating substances.

3.1 Federal and State Environmental Database Record Sources

Databases maintained by various state and federal agencies were reviewed for information regarding the Project and nearby properties. The compilation of data was performed by EDR. EDR searches governmental agency databases for information about contaminated properties and potentially contaminated properties within a specified search range buffer from the alignment. EDR searched standard distances ranging from "target property" to one mile from the approximate Project Area limits for all databases. Information regarding the listed facilities, relevant to this Project, is included in the EDR report in Appendix B.

The "Target Property" boundary depicted in the EDR report is not an exact representation of the Project Area, the boundaries of which have changed somewhat since the EDR search report and historical information sources were ordered. The boundary depicted on the EDR documents is a reasonable approximation of most of the Project Area and was sufficient to conduct an adequate evaluation.

The facilities within certain relevant databases were reviewed to ascertain the potential impact of these facilities on the Project Area. The evaluation considered (a) the likely contaminating substances that were or could have been released, (b) the pathways these contaminants would likely follow to reach surface water or underlying groundwater, (c) the potential that groundwater or surface water would migrate from these facilities onto or beneath the Project Area, and (d) the potential that pumping from water wells in the area might influence the movement of groundwater and contaminants.

When facilities were identified as being within the search distance, they were included and mapped in the EDR report. Several facilities in the EDR report are unmapped (referred to as "orphan" sites) due to an incomplete address, an inaccurate address, or a street address that could not be accurately identified. Where possible, the locations of the unmapped sites were

J:\env\31000318.001\BWB PACS report.docx

ascertained, and the potential impact of these sites was evaluated for this assessment. A brief summary of each of the relevant databases and the facility listings is presented below. The databases deemed relevant by WSP generally included those that either indicate contamination is known or likely present, was once present and has been remediated, or where chemicals or waste are currently or formerly used, stored, generated, or disposed.

3.1.1 NPL: National Priorities List

The National Priorities List (NPL) identifies the most serious hazardous waste sites regulated under the Comprehensive Environmental Response, Compensation and Liability Act (CERCLA). Sites on the NPL have been targeted by the U.S. EPA for priority cleanup. This database was last updated in January 2022.

No NPL facilities were identified as being within the applicable search distance of the Project Area.

3.1.2 Proposed NPL: Proposed National Priorities List

This database includes sites that have been proposed for listing on the National Priorities List through the issuance of a proposed rule in the Federal Register. EPA then accepts public comments on the site, responds to the comments, and places on the NPL those sites that continue to meet the requirements for listing. This database was last updated in January 2022.

No Proposed NPL facilities were identified as being within the applicable search distance of the Project Area.

3.1.3 Delisted NPL: Delisted National Priorities List Sites

The NPL identifies the most serious hazardous waste sites as defined by CERCLA regulations. The National Oil and Hazardous Substances Pollution Contingency Plan (NCP) allows the U.S. EPA to remove sites from the NPL when no further response is appropriate. This database was last updated in January 2022.

No Delisted NPL facilities were identified as being within the applicable search distance of the Project Area.

3.1.4 SEMS: Superfund Enterprise Management System

SEMS (Superfund Enterprise Management System) tracks hazardous waste sites, potentially hazardous waste sites, and remedial activities performed in support of EPA's Superfund Program across the United States. The list was formerly known as CERCLIS, renamed to SEMS by the EPA in 2015. The list contains data on potentially hazardous waste sites that have been reported to the U.S. EPA by states, municipalities, private companies and private persons, pursuant to Section 103 of the Comprehensive Environmental Response, Compensation, and Liability Act

vsp

(CERCLA). This dataset also contains sites which are either proposed to or on the NPL and the sites which are in the screening and assessment phase for possible inclusion on the NPL. This database was last updated in January 2022.

No SEMS facilities were identified as being within the applicable search distance of the Project Area.

3.1.5 SEMS-ARCHIVE: Superfund Enterprise Management System Archive

SEMS-ARCHIVE (Superfund Enterprise Management System Archive) tracks sites that have no further interest under the Federal Superfund Program based on available information. Archived sites have been removed and archived from the inventory of SEMS sites. Archived status indicates that, to the best of EPA's knowledge, assessment at a site has been completed and that EPA has determined no further steps will be taken to list the site on the NPL, unless information indicates this decision was not appropriate or other considerations require a recommendation for listing at a later time. The decision does not necessarily mean that there is no hazard associated with a given site; it only means that based upon available information, the location is not judged to be potential NPL site. This database was last updated in January 2022.

No SEMS-ARCHIVE facilities were identified as being within the applicable search distance of the Project Area.

3.1.6 CORRACTS: Corrective Action Report

The CORRACTS database includes facilities that handle hazardous wastes and at which RCRA corrective action has occurred. This database was last updated in February 2022.

No CORRACTS facilities were identified as being within the applicable search distance of the Project Area.

3.1.7 RCRA-TSDF: Resource Conservation and Recovery Act - Treatment, Storage, or Disposal Facilities

The Resource Conservation and Recovery Act - Treatment, Storage, or Disposal Facility (RCRA-TSDF) database is obtained from the U.S. EPA's RCRA Information System (RCRIS). RCRIS contains data compiled for RCRA and the Hazardous and Solid Waste Amendments (HSWA) of 1984. TSDF sites are defined in 40 CFR 260.10 as facilities which treat, store, or dispose of RCRA hazardous waste. This database was last updated in February 2022.

No RCRA-TSDF facilities were identified as being within the applicable search distance of the Project Area.

3.1.8 RCRA Generators:

The Resource Conservation and Recovery Act – Generators Database contains data compiled in accordance with the 1984 Hazardous and Solid Waste Amendments (HSWA) to RCRA. RCRA Generator Facilities are divided into three categories: Fully Regulated Generators (FRGs) producing more than 1,000 kilograms of hazardous and/or one kilogram of acutely hazardous waste per month, Small Quantity Generators (SQGs) producing between 100 and 1,000 kilograms of hazardous and/or less than one kilogram of acutely hazardous waste per month, and Conditionally Exempt SQGs (CESQGs) producing less than 100 kilograms of hazardous waste and less than one kilogram of acutely hazardous waste. This database was last updated in February 2022.

The database search identified nine facilities that warranted further consideration; an opinion of the potential impact of each facility to the Project Area is discussed in Section 5.2. Additional information regarding the facilities is in the EDR report in Appendix B.

3.1.9 RCRA-NonGen: RCRA Non Generators

RCRAInfo is EPA's comprehensive information system, providing access to data supporting the Resource Conservation and Recovery Act (RCRA) of 1976 and the Hazardous and Solid Waste Amendments (HSWA) of 1984. The database includes selective information on sites which generate, transport, store, treat and/or dispose of hazardous waste as defined by RCRA. Non-Generators do not presently generate hazardous waste. This database was last updated in February 2022.

The database search identified nine facilities that warranted further consideration; an opinion of the potential impact of each facility to the Project Area is discussed in Section 5.2. Additional information regarding the facilities is in the EDR report in Appendix B.

3.1.10 US ENG CONTROLS: Engineering Controls Sites List

The U.S. EPA created this database, which lists facilities with engineering controls in place. Engineering controls include various forms of caps, building foundations, liners, and treatment methods to create pathway elimination for regulated substances to enter environmental media or affect human health. This database was last updated in November 2021.

No US Engineering Controls facilities were identified as being within the applicable search distance of the Project Area.

3.1.11 US INST CONTROL: Sites with Institutional Controls

The U.S. EPA developed a listing of properties with institutional controls in place. The institutional controls include administrative measures, such as groundwater use restrictions, construction restrictions, property use restrictions, and post remediation care requirements intended to prevent



exposure to contaminants remaining on the property. Deed restrictions are generally required as part of the institutional controls. This database was last updated in November 2021.

No US Institutional Controls facilities were identified as being within the applicable search distance of the Project Area.

3.1.12 ERNS Spills: Emergency Response Notification System

The Emergency Response Notification System (ERNS) is a national database with information regarding releases of oil and hazardous substances. This database was last updated in December 2021.

No ERNS facilities were identified within the Project Area.

3.1.13 US Brownfields

Brownfields are real property, the expansion, redevelopment, or reuse of which may be complicated by the presence or potential presence of a hazardous substance, pollutant, or contaminant. Included in this listing are Brownfields properties that receive federal support through the U.S. EPA's Targeted Brownfields Assessment (TBA) program, and Cooperative Agreement Recipients and Brownfields properties addressed by Targeted Brownfields Assessments. This database was last updated in February 2022.

The database search identified two facilities that warranted further consideration; an opinion of the potential impact of these facilities to the Project Area is discussed in Section 5.2. Additional information regarding these facilities is in the EDR report in Appendix B.

3.1.14 INVENTORY: Listing of Contaminated Sites

The Inventory of Facilities in Michigan has three data sources: Facilities under Part 201, Environmental Remediation, of the Natural Resources and Environmental Protection Act, 1994 PA 451, as amended (NREPA) identified through state funded or private party response activities (Projects); Facilities under Part 213, Leaking Underground Storage Tanks of the NREPA; and Facilities identified through submittals of Baseline Environmental Assessments (BEA) submitted pursuant to Part 201 or Part 213 of the NREPA. The Part 201 Inventory does not include all of the facilities that are subject to regulation under Part 201 because owners are not required to inform EGLE about the facilities and can pursue cleanup independently. Facilities that are not known to EGLE are not on the Inventory, nor are locations with releases that resulted in low environmental impact. Part 213 facilities listed here may have more than one release; a list of releases for which corrective actions have been completed and a list of releases for which corrective actions have been completed and a list of releases for which the conclusion that the corrective actions described in a closure report meets criteria. A BEA is a document that

new or prospective property owners/operations disclose to EGLE identifying the property as a facility pursuant to Part 201 and Part 213. The Inventory of BEA Facilities overlaps in part with the Part 201 facilities and Part 213 facilities. There may be more than one BEA for each facility. This database was last updated in January 2022.

The database search identified 25 facilities that warranted further consideration; an opinion of the potential impact of each facility to the Project Area is discussed in Section 5.2. Additional information regarding the facilities is in the EDR report in Appendix B.

3.1.15 PART 201: Part 201 Site List

A Part 201 Listed site is a location that has been evaluated and scored by EGLE using the Part 201 scoring model. The location is or includes a "facility" as defined by Part 201, where there has been a release of a hazardous substance(s) in excess of the Part 201 residential criteria, and/or where corrective actions have not been completed under Part 201 to meet the applicable cleanup criteria for unrestricted residential use. The Part 201 List does not include all of the sites of contamination that are subject to regulation under Part 201 because owners are not required to inform EGLE about the sites and can pursue cleanup independently. Sites of environmental contamination that are not known to EGLE are not on the list, nor are sites with releases that resulted in low environmental impact. This database was last updated in October 2013.

The database search identified two facilities that warranted further consideration; an opinion of the potential impact of these facilities to the Project Area is discussed in Section 5.2. Additional information regarding these facilities is in the EDR report in Appendix B.

3.1.16 DEL PART 201: Delisted List of Contaminated Sites

A delisted site has been removed from the Part 201 List because information known to EGLE at the time of the evaluation does not support inclusion on the Part 201 List. This designation is often applied to sites where changes in cleanup criteria resulted in a determination that the site no longer exceeds any applicable cleanup criterion. A delisted site has been removed from the Part 201 List because response actions have reduced the levels of contaminants to concentrations which meet or are below the criteria for unrestricted residential use. This database was last updated in August 2013.

The database search identified two facilities that warranted further consideration; an opinion of the potential impact of these facilities to the Project Area is discussed in Section 5.2. Additional information regarding these facilities is in the EDR report in Appendix B.

3.1.17 State Landfill (SWL/LF) Facilities

SWF/LF type records typically contain an inventory of solid waste disposal facilities or landfills in a particular state. Depending on the state, these may be active or inactive facilities or open dumps

J:\env\31000318.001\BWB PACS report.docx



that failed to meet RCRA Subtitle D Section 4004 criteria for solid waste landfills or disposal sites. This database was last updated in December 2021.

No state landfill facilities were identified as being within the applicable search distance of the Project Area.

3.1.18 HISTORIC LF: Inactive Solid Waste Facilities

This database is used to compile information regarding inactive solid waste facilities. The facilities in this database are tracked separately from active solid waste disposal facilities. This database was compiled before March 1997; no plans exist to update the database.

No Historic Landfill facilities were identified as being within the applicable search distance of the Project.

3.1.19 LUSTs: Leaking Underground Storage Tanks

LUST records contain an inventory of reported leaking underground storage tank incidents. The database contains information about the locations of leaking tanks, the identity of leaked material, and the status of site cleanup. This database was last updated in November 2021.

The database search identified 19 facilities that warranted further consideration; an opinion of the potential impact of each facility to the Project Area is discussed in Section 5.2. Additional information regarding the facilities is in the EDR report in Appendix B.

3.1.20 UST: Underground Storage Tanks

USTs are regulated under Subtitle I of the RCRA and must be registered with the state department responsible for administering the UST program. The information includes facility, owner and tank information as submitted on the registration forms. This database was last updated in October 2021.

The database search identified 18 facilities that warranted further consideration; an opinion of the potential impact of each facility to the Project Area is discussed in Section 5.2. Additional information regarding the facilities is in the EDR report in Appendix B.

3.1.21 ASTs: Aboveground Storage Tanks

The database contains a list of registered aboveground storage tanks and includes facility, owner and tank information as submitted on registration forms. This database was last updated in November 2021.

The database search identified two facilities that warranted further consideration; an opinion of the potential impact of each facility to the Project Area is discussed in Section 5.2. Additional information regarding the facilities is in the EDR report in Appendix B.

3.1.22 AUL: Engineering and Institutional Controls

This database lists facilities that have engineering and Institutional controls in place. This database is maintained and updated by the state regulatory agency. This database was last updated in November 2021.

The database search identified five facilities that warranted further consideration; an opinion of the potential impact of each facility to the Project Area is discussed in Section 5.2. Additional information regarding the facilities is in the EDR report in Appendix B.

3.1.23 Brownfields

The Brownfield database contains all EGLE funded Part 201 and Part 213 sites as well as LUST sites that have been redeveloped by private entities using the Baseline Environmental Assessment (BEA) process. This is not a complete listing of all potential Brownfield properties. This database last updated in January 2016.

The database search identified one facility that warranted further consideration; an opinion of the potential impact of this facility to the Project Area is discussed in Section 5.2. Additional information regarding the facility is in the EDR report in Appendix B.

3.1.24 BEA: Baseline Environmental Assessment

Michigan's BEA database contains information regarding properties where contamination has been identified at concentrations that exceed cleanup criteria. BEAs provide liability protection for lenders and purchasers of property identified as contaminated. Information regarding these contaminated facilities is maintained by EGLE's Remediation and Redevelopment Division. This database was last updated in April 2022.

The database search identified nine facilities that warranted further consideration; an opinion of the potential impact of each facility to the Project Area is discussed in Section 5.2. Additional information regarding the facilities is in the EDR report in Appendix B.

3.1.25 FINDS: Facility Index System

The Facility Index System (FINDS) contains a computerized inventory of over 600,000 facilities regulated by the U.S. EPA. FINDS is used as a cross-check for sites identified though other sources. EDR has on-line access to the FINDS system. This database was last updated in November 2021.

The database search identified one facility that warranted further consideration; an opinion of the potential impact of this facility to the Project Area is discussed in Section 5.2 Additional information regarding the facility is in the EDR report in Appendix B.

3.1.26 ECHO: Enforcement and Compliance History Online Database

The Enforcement and Compliance History Online (ECHO) database provides integrated compliance and enforcement information for about 800,000 regulated facilities nationwide. This database was last updated in January 2022.

The database search identified one facility that warranted further consideration; an opinion of the potential impact of this facility to the Project Area is discussed in Section 5.2. Additional information regarding the facility is in the EDR report in Appendix B.

3.1.27 AIRS: Permit and Emissions Inventory Data

EGLE tracks permit and emissions inventory data. This database was last updated in March 2022.

The database search identified one facility that warranted further consideration; an opinion of the potential impact of this facility to the Project Area is discussed in Section 5.2. Additional information regarding the facility is in the EDR report in Appendix B.

3.1.28 DRYCLEANERS: Drycleaner Establishments

The Drycleaners database is maintained by EGLE and contains a list of drycleaning facilities in Michigan. This database was last updated in November 2021.

The database search identified two facilities that warranted further consideration; an opinion of the potential impact of each facility to the Project Area is discussed in Section 5.2. Additional information regarding the facilities is in the EDR report in Appendix B.

3.1.29 WDS: Waste Data System

The Waste Data System (WDS) tracks activities at facilities regulated by the Solid Waste, Scrap Tire, Hazardous Waste, and Liquid Industrial Waste programs. This database was last updated in November 2021.

The database search identified one facility that warranted further consideration; an opinion of the potential impact of this facility to the Project Area is discussed in Section 5.2. Additional information regarding the facility is in the EDR report in Appendix B.

3.1.30 SPILLS: List of Spills

The state SPILLS database includes sites where environmental pollution emergencies were reported to EGLE such as tanker accidents, pipeline breaks, and release of reportable quantities of hazardous substances. This database was last updated in June 2021.

No MI SPILLS facilities were identified as being within the Project Area.

3.1.31 EDR MGP: EDR Proprietary Manufactured Gas Plants

The EDR Proprietary Manufactured Gas Plant Database includes records of coal gas plants (manufactured gas plants) compiled by EDR's researchers. Manufactured gas sites were used in the United States from the 1800s to 1950s to produce a gas that could be distributed and used as fuel. These plants used whale oil, rosin, coal, or a mixture of coal, oil, and water that also produced a significant amount of waste. Many of the byproducts of the gas production, such as coal tar (oily waste containing volatile and non-volatile chemicals), sludge, oils and other compounds are potentially hazardous to human health and the environment. The byproduct from this process was frequently disposed of directly at the plant site and can remain or spread slowly, serving as a continuous source of soil and groundwater contamination.

No EDR MGP facilities were identified as being within the applicable search distance of the Project Area.

3.1.32 EDR Historic Auto: EDR Exclusive Historic Gas Stations

EDR has searched selected national collections of business directories and has collected listings of potential gas station/filling station/service station sites that were available to EDR researchers. EDR's review was limited to those categories of sources that might, in EDR's opinion, include gas station/filling station/service station establishments. The categories reviewed included, but were not limited to gas, gas station, gasoline station, filling station, auto, automobile repair, auto service station, service station, etc. This database falls within a category of information EDR classifies records that present unique and sometimes proprietary data about past sites and operations that typically create environmental concerns but may not show up in current government records searches.

The database search identified 12 facilities that warranted further consideration; an opinion of the potential impact of each facility to the Project Area is discussed in Section 5.2. Additional information regarding the facilities is in the EDR report in Appendix B.

3.1.33 EDR Historic Cleaners: EDR Exclusive Historic Dry Cleaners

EDR has searched selected national collections of business directories and has collected listings of potential dry cleaner sites that were available to EDR researchers. EDR's review was limited to those categories of sources that might, in EDR's opinion, include dry cleaning establishments. The categories reviewed included, but were not limited to dry cleaners, cleaners, laundry, laundromat, cleaning/laundry, wash & dry etc. This database falls within a category of information EDR classifies as records that present unique and sometimes proprietary data about past sites and operations that typically create environmental concerns but may not show up in current government records searches.

The database search identified one facility that warranted further consideration; an opinion of the potential impact of this facility to the Project Area is discussed in Section 5.2. Additional information regarding the facility is in the EDR report in Appendix B.

3.1.34 RGA LUST: Recovered Government Archive Leaking Underground Storage Tank

The EDR Recovered Government Archive Leaking Underground Storage Tank database provides a list of LUST incidents derived from historical databases and includes many records that no longer appear in current government lists.

The database search identified one facility that warranted further consideration; an opinion of the potential impact of this facility to the Project Area is discussed in Section 5.2. Additional information regarding the facility is in the EDR report in Appendix B.

3.1.35 RGA Part 201: Recovered Government Archive State Hazardous Waste Facilities List

The EDR Recovered Government Archive State Hazardous Waste database provides a list of SHWS incidents derived from historical databases and includes many records that no longer appear in current government lists.

The database search identified one facility that warranted further consideration; an opinion of the potential impact of this facility to the Project Area is discussed in Section 5.2. Additional information regarding the facility is in the EDR report in Appendix B.

3.1.36 RGA LF: Recovered Government Archive Solid Waste Facilities List

The EDR Recovered Government Archive Landfill database provides a list of landfills derived from historical databases and includes many records that no longer appear in current government lists.

No RGA LF facilities were identified as being within the Project Area.

3.2 Summary Table

The EDR report identified a total of 71 facility listings in various government databases within the search distance of the Project Area. WSP evaluated the facilities identified in the EDR report and consolidated the listings; numerous facilities were listed as separate listings under different or slightly different names or addresses. This evaluation reduced the number of facilities to 48. Where possible, each facility was identified and located during the reconnaissance to help evaluate its potential impact to the Project Area. These facilities may be listed in more than one database; the total number of listings, by database and within the respective search distance as discussed in the paragraphs above is depicted in Table 1.

	Total		Total				
Database	Number of	Database	Number of				
	Listings		Listings				
STANDARD ENVIRONMENTAL RECORDS							
AST	2	Proposed NPL	0				
BROWNFIELDS	1	RCRA-VSQG	9				
CORRACTS	0	RCRA-LQG	0				
Delisted NPL	0	RCRA-SQG	0				
ERNS	0	RCRA-TSDF	0				
Federal Facility	0	SEMS	0				
INDIAN LUST	0	SEMS-ARCHIVE	0				
INDIAN UST	0	SHWS	0				
INDIAN VCP	0	SWF/LF	0				
LUCIS	0	US BROWNFIELDS	2				
LUST	19	US ENG CONTROLS	0				
NPL	0	US INST CONTROLS	0				
NPL Liens	0	UST	18				
ADDITIO	NAL ENVIRO	NMENTAL RECORDS					
2020 COR ACTION	0	LIENS	0				
ABANDONED MINES	0	LIENS 2	0				
AIRS	1	MINES MRDS	0				
ASBESTOS	0	MLTS	0				
BEA	9	NPDES	0				
CDL	0	PADS	0				
COAL ASH	0	LEAD	0				
COAL ASH DOE	0	PCB TRANSFORMER	0				
COAL ASH EPA	0	PFAS	0				
CONSENT	0	PRP	0				
DEL PART 201	0	RAATS	0				
DOCKET HWC	0	RADINFO	0				
DOD	0	RCRA NonGen / NLR	9				
DOT OPS	0	RGA PART 201	1				
DRYCLEANERS	2	RGA LF	0				
ECHO	1	RGA LUST	1				
EDR Hist Auto	11	RMP	0				
EDR Hist Cleaner	1	ROD	0				
EDR MGP	0	SCRD DRYCLEANERS	0				
EPA WATCH LIST	0	SPILLS	0				
Financial Assurance	0	SSTS	0				
FINDS	1	SWRCY	0				
FTTS	0	TRIS	0				
FUDS	0	TSCA	0				
FUELS PROGRAM	0	UIC	0				
FUSRAP	0	UMTRA	0				
HIST LF	0	US AIRS	0				
HIST FTTS	0	US CDL	0				
HMIRS	0	US FIN ASSUR	0				

Table 1: Summary of Facility Listings by Regulatory Database¹

¹ Source of data: EDR report; included in Appendix B.

Database	Total Number of Listings	Database	Total Number of Listings
ICIS	0	US MINES	0
INDIAN RESERV	0	UXO	0
INVENTORY	25	WDS	1
LEAD SMELTERS	0	WY MANIFEST	0

3.3 National Pipeline Mapping System

WSP accessed the National Pipeline Mapping System (NPMS) website for publicly available information regarding pipelines in the vicinity of the Project area. This website includes graphical portrayals of the location and ownership of various pipelines, including pipelines carrying petroleum, high pressure natural gas, liquefied petroleum products, and chemicals. It also includes information about pipeline incidents.

The online mapping system did not identify any pipelines, accidents, or incidents within the Project area. The nearest feature was an oil transmission pipeline over four miles to the southwest of the Project area. The pipelines are not believed to pose a risk to the Project Area.

3.4 Regulatory Agency File and Records Review

Additional agency file information may be reviewed, when appropriate, to supplement the findings in the EDR database report for facilities identified in the environmental database record sources listed above. The purpose of the regulatory file review is to obtain sufficient information to assist the environmental professional in determining if a recognized environmental condition, historical recognized environmental condition, controlled recognized environmental condition, or a *de minimis* condition exists in connection with the listing.

Additional agency file information was requested from EGLE through the Freedom of Information Act (FOIA) for 17 of the following 48 facilities because they are within or in close proximity to the Project Area. The facility names and addresses below are taken directly from the EDR report:

- MI Dept. of Transportation Blue Water Bridge, 1410 Elmwood Street
- Pete's Car Care, 2402 Pine Grove Highway (Avenue)
- Duty Free Americas, 2425 Pine Grove Avenue
- Pete's Marathon Car Care, 2308 Pine Grove Avenue
- United 4006 Tulsa Oil Corp., 2401 Pine Grove Avenue
- Amoco Oil Co., 2539 Pine Grove Avenue

- Ecolab, 1720 Hancock Street
- Amoco Oil Co., 124 Franklin Road
- USA Petroleum Corporation, 2432 Pine Grove Avenue
- CA Wood Auto Co., 2516 Pine Grove Avenue
- MDOT, 2308 Pine Grove Avenue
- Shell Port Huron #3, 2014 Pine Grove Avenue
- Former London Farm Dairy, 2119 12th Avenue
- Ayotte Dugal B, 2108 Pine Grove Avenue
- MDOT, 2136 Pine Grove Avenue
- One Hour Cleaners, 2307 Pine Grove Avenue
- Star Location 1268, 2601 13th Avenue
- Koehns Texaco Service, 1719 Hancock Street
- Speedway #8825, 2621 Pine Grove Avenue
- Speedway #7721, 2610 Pine Grove Avenue
- Blue Water Transit, 1520 Hancock Street
- Marina, 1913 Riverside Drive
- Clark Oil #635, 1912-18 Pine Grove Avenue
- Michigan Dept. State Police, 2510 10th Avenue
- 3846113 Canada Inc., Pine Grove & Riverview
- Wilton's TV & Appliance Inc., 2703 Pine Grove Avenue
- Family Dollar Stores, 2700 Pine Grove Avenue
- Joe's Sinclair Service, 1310 Lyon Street
- Star Location #1325, 1839 Riverside
- Begin Transport, 2741 Pine Grove Avenue
- Pine Grove Corp., 1643 Garfield Behind Cleaners 290
- Troy Dry Cleaners, Inc., 1629 Garfield
- 2830-2866 Pine Grove Ave. & 1631-1641 Garfield
- Kemp Printing, 1722 Poplar Street

- Shell Port Huron #2, 2856 Pine Grove Avenue
- MDOT Right-of-Way Former Davis, 819 State Street
- City of Port Huron WTP, 915 Whipple Street
- Metalor Technologies USA Corporation, 1640 Thomas Street
- Thomas Edison Inn/Blue Water Convention Center, 500 Thomas Edison Parkway
- Speedway #8822, 2190 Water Street
- Blue Water Fuel, 2180 Water Street
- Port Huron Hotels, 2021-2025 Water Street
- Henkel Corporation, 1600 Washington Avenue
- Acheson Colloids Co., 1600 Washington Avenue
- Speedy Q Market #206, 2020 Water Street
- Barbru Grocery, 2738 Gratiot Avenue
- Light House Party Store, 2740 Gratiot Avenue
- E B Eddy Paper Inc., 1700 Washington Avenue

EGLE responded to the records request and if available, provided electronic file information for each facility; some facilities had no file information, and in two instances, the file information could not be located. The FOIA file review information is summarized in Section 5.2. WSP believes adequate information was available in the EDR database search report to evaluate the other potential sites of concern. It should be noted that a handful of facilities summarized in Section 5.2 were identified during the historical records review, and were not listed in any governmental database, thus, they were not included in the preceding list.

3.5 Physical Setting Sources

3.5.1 Current USGS Topographic Map

WSP obtained and reviewed a copy of the most recent USGS topographic map of the Port Huron, Michigan (2019) and N. Lakeport, Michigan (2019) Quadrangles for information regarding the Project Area. According to the maps, the ground elevation is approximately 600 feet above mean sea level. I-94 crosses the Project Area from the southwest corner through the center, and to the east side of the Project Area. M-25 bounds the east edge of the Project Area from the southeast corner to the north side. Other streets are also present. The Black River bounds the southwest corner of the Project Area.

3.5.2 Soils Overlying the Bedrock Formation

The map, "Quaternary Geology of Southern Michigan" (Farrand and Bell, 1982), shows that the surficial soil on most of the Project Area is composed of pale brown to reddish-brown fine to medium-grained sand, which commonly includes beds or lenses of small gravel. The sand is chiefly quartz sand, but the gravel is rich in igneous and metamorphic rocks. These soils chiefly occur as former beach and near offshore littoral deposits of the glacial Great Lakes and may include intercalated lacustrine clay. These deposits are often locally veneered by discontinuous sheets or dunes of eolian sand and may include considerable areas of organic soils. These deposits are typically 30 feet to 100 feet thick (Farrand and Bell, 1982).

The map, "Quaternary Geology of Southern Michigan" (Farrand and Bell, 1982), shows that the surficial soil on the remaining (southern) portion of the Project Area is composed of pale brown, well sorted, fine- to medium-grained sand. The sand is mostly quartz, with some heavy minerals. It occurs chiefly in massive dune ridges parallel to present leeward shorelines, but also as parabolic dunes on former (Late Wisconsinan) lake and outwash plains. It is subject to continued movement in blowouts where vegetation is disturbed, especially near present-day coasts. The dune sand is typically three to 100 feet thick (Farrand and Bell, 1982).

3.5.3 Bedrock Geology

According to the map, "Bedrock Geology of Southern Michigan" (Wilson and Milstein, 1987), the uppermost bedrock unit below the Project Area is the Late Devonian to Early Mississippian-age Antrim shale, which is approximately 150 feet below the ground surface. This formation is composed of black shale that is related to uplift in the Appalachian Region during this time period. The Antrim shale interfingers with the Ellsworth Shale in the middle of the Michigan Basin and has a maximum thickness of approximately 660 feet. Minor amounts of gas were recovered from the Antrim Shale (Dorr & Eschman, 1970) prior to 1970; however, significant gas was recovered from this formation in the northern part of the state during the late 1980s, 1990s, and 2000s.

3.5.4 Hydrology and Hydrogeology

The Project Area is within the Eastern Lower Peninsula Hydrologic Province as defined by the U.S. Geological Survey. Moderately thick, low-yielding deposits of glacial lacustrine clay overlie low-yielding Devonian and Mississippian-aged shale containing highly mineralized water. The province relies heavily on surface water, primarily from Lake Huron and Lake Erie (Rheaume, 1991). The direction of groundwater flow in the unconsolidated glacial materials above the bedrock is reportedly to the southwest and south in the northern part of the Project Area and is generally to the west and southwest in the southeast part of the Project Area.

3.6 Historical Use Information

The evaluation included a review of historical aerial photographs, Sanborn fire insurance maps, street directories, and topographic maps to help obtain information regarding the historical use of properties within the Project Area.

3.6.1 Sanborn Maps

During the late 1800's and throughout much of the 1900's, the Sanborn Map Company periodically prepared detailed maps showing the locations and types of buildings and uses of properties in areas of many towns and cities throughout the United States. Included on these maps are the locations of aboveground and underground storage tanks, and other features now recognized as RECs. Environmental Data Resources, Inc. (EDR) of Shelton, Connecticut now possesses the most complete archive of these maps.

WSP requested EDR to search for fire insurance maps for the Project Area. EDR identified and provided WSP with Sanborn maps for the years 1911, 1950, and 1967. A copy of the portion of the maps which includes the Project Area is in Appendix D. Details shown on the maps are discussed below.

The portions of the Project Area north of Elmwood was not covered by the maps and the portion of the Project Area south of Elmwood and west of 12th Avenue was also not covered by the maps.

1911 Sanborn Maps

The 1911 Sanborn Maps showed a Baptist church was at 2131 10th Avenue at the southwest corner of Harker Street and 10th Avenue. The Everitt-Metzger-Flanders Company occupied a large U-shaped building north of Elmwood Street and west of Pine Grove Avenue; this was an automobile parts manufacturer, and the building was occupied by machine shops. The machine shops included a 6,000-gallon crude oil UST, an oil house, and one or more gasoline USTs north of the main U-shaped building. A spur line, platform, and coal storage area were along the east side of the barn, and the main railroad line was just east of the spur line. The Project Area was sparsely developed, with most structures present being dwellings. The remainder of the covered portion of the Project Area was vacant, undeveloped land.

A Methodist Church was at 1425 Elmwood Street, on the north side of Elmwood Street, west of 10th Avenue.

1950 Sanborn Maps

The 1950 Sanborn Maps showed a gasoline station with two USTs was situated at 2014 Pine Grove Avenue in the area between Pine Grove Avenue and 10th Avenue. A bottling works facility and attached warehouse was at 2016 11th Avenue. An auto repair facility was at the north end of

J:\env\31000318.001\BWB PACS report.docx

the residential lot with address1413 Lyon Street. Another auto repair facility was at the northeast corner of Scott Avenue and 10th Avenue at 2004-06 10th Avenue. A second gasoline station with three USTs was at 2037 Pine Grove Avenue at the southwest corner of Pine Grove Avenue and Mansfield Road. A railroad line (PMRR) was present in the center of 12th Avenue. A third gasoline station with three USTs was at 2111 Pine Grove Avenue in the area between Pine Grove Avenue and 11th Avenue. A dairy was at the southeast corner of Pine Grove Avenue and Harker Street. The International (Blue River) Highway Bridge approach, ticket office, immigration & customs building, and a bus garage were situated at the southwest corner of 10th Avenue and Elmwood Avenue; all structures except the bus garage were on the elevated level. The large U-shaped facility north of Elmwood Street and west of Pine Grove Avenue was no longer occupied by the machine shops, it appeared to have been occupied by contractors. The property at the northwest corner of Harker Street and Pine Grove Avenue. The Detroit Edison Company Pine Grove Sub Station Transformer Yard was situated at the southwest corner of Elmwood Street and 12th Avenue and 10th Avenue force Sub Station Transformer Yard was situated at the southwest corner of Elmwood Street and 12th Avenue and included one commercial building that was constructed in 1926.

A gasoline station with two USTs was at 1310 Lyons Road, on the south side of Lyon Road between 10th Avenue and Pine Grove Avenue.

1967 Sanborn Maps

The 1967 Sanborn Maps showed a gasoline station with two USTs was situated at 2014 Pine Grove Avenue in the area between Pine Grove Avenue and 10th Avenue. The bottling works facility at 2016 11th Avenue had been enlarged. The gasoline station with three USTs at 2037 Pine Grove Avenue was no longer present and had been replaced by a used car sales facility. The auto repair facility with address 1413 Lyon Street was now used for oil storage, and a larger auto repair facility was immediately east of this location at 1915 10th Avenue. A rug cleaning facility was present on the north side of Scott Avenue east of 12th Avenue. The gas station at 2111 Pine Grove Avenue was also an auto repair and used car sales facility. Another gasoline station was across Pine Grove Avenue at 2108 Pine Grove Avenue. The dairy that was present in 1950 had been enlarged to occupy the south side of Harker Street from Pine Grove Avenue to 10th Avenue. Two additional gasoline stations were at 2307 and 2308 Pine Grove Avenue at the northwest and northeast corners of Pine Grove Avenue and Harker Street. The Blue River Bridge Plaza had been enlarged somewhat since 1950 and included more ramps to the elevated plaza level. The large U-shaped building north of Elmwood Street and west of Pine Grove Avenue was miscellaneous warehouses. An oil house and a gasoline station were situated on the north side of Elmwood Street between the railroad line and Pine Grove Avenue and had an address of 2401 Pine Grove Avenue.

A gasoline station with two USTs was at 1310 Lyons Road, on the south side of Lyon Road between 10th Avenue and Pine Grove Avenue. A second gasoline station was at 1910 Pine Grove

visp

Avenue, on the north side of Lyon Road between Pine Grove Avenue and Poplar Street, replacing a dwelling that was formerly present. An auto repair facility was at 1915 10th Avenue with an oil storage building behind (west) of the auto repair facility.

3.6.2 Aerial Photographs

Digital aerial photographs for the years 1937, 1941, 1957, 1964, 1967, 1973, 1976, 1987, 1999, 2006, 2009, 2012, and 2016 were obtained from EDR. A satellite aerial image for 2019 was reviewed from the Google Earth Pro website. No aerial photographs prior to 1937 were reviewed. The aerial photographs are included in Appendix C.

1937 Aerial Photograph

The clarity of the photographs was poor. The Project Area contained several streets, including Pine Grove Avenue, Elmwood Street, Mansfield Street, 10th Avenue, 11th Avenue, 12th Avenue, Scott Avenue, Riverview Street, Riverside Drive, and Hancock Street. A faint trail was visible along the east side of 12th Avenue and extended north of Elmwood Street; this is likely a railroad line. The portion of the Project Area west of 12th Avenue appeared to be primarily farmland, with a large U-shaped building situated immediately west of 12th Avenue and north of Elmwood Street. The portion of the project Area east of 12th Avenue was much more developed with residential dwellings and a few commercial buildings along Pine Grove Avenue. A gas station may have been present at the northwest corner of Pine Grove Avenue and Hancock Street. The north end of the Project Area appeared to contain a residential dwelling. Several dwellings and vacant land were on the southwest part of the Project Area; the Black River bounded the southwest edge of the Project Area.

1941 Aerial Photograph

The clarity of the photographs was very good. The land use within the Project Area was similar to that shown on the 1937 photograph; however, a large commercial complex (the original Blue Water Bridge Plaza building was present between Pine Grove Avenue and 10th Avenue immediately south of Elmwood Street. Several small, unnamed streets were present in the central portion of the Project Area, with a few small structures or dwellings along them; small fields or garden plots were present within the area delineated by the new roads. A commercial structure was visible north of Scott Street on the east side of 11th Avenue.

1957 Aerial Photograph

The clarity of the photographs was good. The land use within the Project Area was similar to that shown on the 1941 photograph; however, the Project Area was much more developed. I-94 was present along the west edge of the Project Area and a ramp extended east across the Project Area to the plaza building. The area north of Elmwood Street had been developed with two more large structures and streets/parking areas. Additional buildings were present along the west side

J:\env\31000318.001\BWB PACS report.docx

vsp

of Pine Grove Avenue and the south side of Hancock Street. The area south of the I-94 ramp had been developed as a residential neighborhood. The area between Hancock Street and Riverview Street was occupied by a residential neighborhood. The dwellings on the southwest part of the Project Area had been demolished, and a bridge with two spans over the Black River was now present. Riverside Drive was no longer a through street; it was cut by the I-94 bridge approach, and Scott Avenue now looped southwest close to the edge of the Black River to go under the bridge.

1964 Aerial Photograph

The clarity of the photographs was fair to good. The land use within the Project Area was similar to that shown on the 1957 photograph; however, the I-94 expressway and ramps were more developed, and a ramp connected to the customs plaza facility via a bridge over Pine Grove Avenue. The property immediately west of 12th Avenue in the central part of the Project Area was occupied by a new commercial building. Additional commercial buildings (a motel) were present in the northwest portion of the Project Area. A gas station was visible at the northwest corner of Pine Grove Avenue and Mansfield Street. A second gas station was at the southwest corner of Pine Grove Avenue and Hancock Street, a third was at the northwest corner of Pine Grove Avenue and Lyon Street.

1967 Aerial Photograph

The clarity of the photograph was good. The land use within the Project Area was similar to that shown on the 1964 photograph; however, an additional gas station was at the northwest corner of Pine Grove Avenue and Elmwood Street. The likely railroad line along the east side of 12th Avenue was less obvious, indicating it was probably no longer in use. A possible junkyard occupied the area along the south side of Hancock Street, west and south of the gas station at the corner of Hancock Street and Pine Grove Avenue.

1973 Aerial Photograph

The clarity of the photograph was good. The land use within the Project Area was similar to that shown on the 1967 photograph; however, some structures that had been south of the I-94 ramp and east of 12th Avenue had been demolished and was vacant property. Most of the dwellings that were present between Hancock Street and Riverview Street had been replaced by commercial buildings. The triangle-shaped part of the Project Area north of the I-94 bridge and the Black River and bounded by Riverview Drive and Scott Avenue now contained an apartment complex with two buildings, carports, and a parking lot.

1976 Aerial Photograph

The clarity of the photograph was good. The land use within the Project Area was similar to that shown on the 1973 photograph; however, a commercial building was situated at the southwest corner of Scott Avenue and Pine Grove Avenue. The junkyard had been partially replaced by a commercial structure immediately south of the gas station.

1987 Aerial Photograph

The clarity of the photograph was fair. The land use within the Project Area was similar to that shown on the 1976 photograph.

1999 Aerial Photograph

The clarity of the photograph was good. The central portion of the Project Area had been redeveloped with new expressway ramps, and an expanded customs plaza was on the east part of the Project Area. Two new large buildings were between the ramps on the west central part of the Project Area, and one new large building was north of the new ramp from Pine Grove Avenue to the customs plaza, replacing the former U-shaped farm building. The motel on the west part of the Project area north of the ramps to the customs plaza had been replaced with a new hotel facility. 12th Avenue ended south of the new ramps and was no longer a through street to Pine Grove Avenue. The last dwelling north of Hancock Street had been demolished and the property was vacant.

2006 Aerial Photograph

The clarity of the photograph was fair. The land use within the Project Area was similar to that shown on the 1999 photograph.

2009 Aerial Photograph

The clarity of the photograph was good. The land use within the Project Area was similar to that shown on the 2006 photograph; however, the commercial building along Riverview Street had been demolished and the property was vacant.

2012 Aerial Photograph

The clarity of the photograph was good. A new expressway off-ramp was present on the southern portion of the Project Area from the southwest corner of the Project Area to Pine Grove Road, connecting with Harker Street. Nearly all of the structures that had previously been present on the southern third of the Project Area had been demolished. Mansfield Road was no longer present west of Pine Grove Avenue. The conditions on the northern portion of the Project Area were similar to that shown on the 2009 photograph; however, the commercial building north of Hancock Street had been demolished, and the property was vacant. The apartment complex on the southwestern part of the Project Area had been demolished and the area was partially

J:\env\31000318.001\BWB PACS report.docx

visp

vegetated and partially gravel used as a possible construction staging area. The bridge over the Black River had been enlarged with the addition of a third span.

2016 Aerial Photograph

The clarity of the photograph was fair. The land use within the Project Area was similar to that shown on the 2006 photograph. The southwest part of the Project Area was fully vegetated and appeared to be landscaped.

2019 Aerial Photograph

The clarity of the photograph was excellent. The land use within the Project Area was similar to that shown on the 2016 photograph.

3.6.3 Historic Topographic Maps

WSP obtained a copy of historic topographic maps for the years 1939, 1949, 1952, 1961, 1968, 1973, 1976, 1991, 2014, 2016, and 2017 from EDR. The historic topographic maps are included in Appendix E.

1939 Historic Topographic Map

The 1939 historic topographic map did not cover the northern part of the Project Area. Several streets were depicted crossing the Project Area; only Pine Grove Avenue and Elmwood Street were labeled. A railroad line extended north-south across the Project Area along 12th Avenue, and a short spur line extended to the east of the line from south of Elmwood Street. Numerous dwellings were present along the streets, mostly along the south edge and on the southeast third of the Project Area. A U-shaped building was partially visible at the edge of the coverage area west of Pine Grove Avenue and north of Elmwood Street. Much of the southeast part of the Project area and a narrow linear feature leading north (a drainage ditch) were depicted as low, and the southwest corner of the Project Area was sloped to the southwest and the nearby Black River with two dwellings depicted in this area.

1949 Historic Topographic Map

Conditions on the 1949 historic topographic map were generally similar to those shown on the 1939 map.

1952 Historic Topographic Map

Conditions on the 1952 historic topographic map were generally similar to those shown on the 1949 map; however, a large building labeled U.S. Customs was situated at the east edge of the Project Area east of Pine Grove Avenue and south of Elmwood Street. The Project Area was shaded pink, indicating it was within the City of Port Huron. A bridge was present over the Black

River on the southwest part of the Project Area; the two dwellings formerly present in this area were no longer present.

1961 Historic Topographic Map

The 1961 historic topographic map covered only the northern portion of the Project Area that was not shown on the prior maps. This area was all shaded pink, indicating it was within an urban area. Two commercial structures were depicted within this part of the Project Area, plus one additional commercial structure that was in the excluded area between parts of the Project Area on the south side of Hancock Street. A railroad line was present on the Project Area, crossing Pine Grove Avenue near the south edge of the coverage area; it extended north of the City of Port Huron and off the map.

1968 Historic Topographic Map

Conditions on the 1968 historic topographic map were generally similar to those shown on the 1952 map (and only covered the southern part of the Project Area); however, I-94 was present along the west edge of the Project Area, with a ramp extending east through the customs plaza. Riverside Drive was no longer a through street; it was cut by I-94. Scott Avenue curved south and under the bridge over the Black River, connecting Riverside Drive on either side of I-94.

1973 Historic Topographic Map

Conditions on the 1973 historic topographic map were generally similar to those shown on the 1968 map; however, two large structures were depicted in the triangular area between Riverside Drive and Scott Avenue west of I-94. This area was not shaded pink and was therefore not within the city limits.

1976/1978 Historic Topographic Maps

The 1976/1978 historic topographic maps together covered the entire Project Area. Conditions on the 1976/1978 historic topographic maps were generally similar to those shown on the 1973 and 1961 maps.

1991 Historic Topographic Map

Conditions on the 1991 historic topographic map were generally similar to those shown on the 1973 map; however, nine commercial structures plus the U.S. Customs Plaza building were depicted as being within the southern part of the Project Area. Most of the Project Area west of Pine Grove Avenue and north of Mansfield Road was unshaded, indicating it was not within the City of Port Huron. The railroad along the east side of 12th Avenue was no longer depicted.

2014 Historic Topographic Map

The 2014 historic topographic map covered the entire Project Area. No structures were depicted, and only the roads and topographic elevation lines were shown. A new bridge span over the Black River was present, and a new exit ramp from I-94 to Pine Grove Road was present. Mansfield Road was no longer present west of Pine Grove Avenue.

2016 Historic Topographic Map

The 2016 historic topographic map covered only the northern portion of the Project Area. The conditions on this portion of the Project Area were similar to those depicted on the 2014 historic topographic map.

2017 Historic Topographic Map

The conditions on the 2017 historic topographic map were similar to those depicted on the 2014 historic topographic map.

3.6.4 Street Directories

WSP reviewed city directory information compiled by EDR and supplemented it with information obtained from directories reviewed at the Library of Michigan on May 20, 2022, July 19, 2022, and August 24, 2022. Polk's City Directory had coverage for the Project Area and surrounding area from 1930 to 1985. Data from 1992 through 2017 was provided from the EDR digital archive. No coverage for the area was available by address listing prior to 1930. Specifically, information was obtained from one or both sources from the 1930, 1933, 1936-37, 1940-41, 1946-47, 1950-51, 1953-54, 1963, 1965, 1966, 1970, 1975, 1980, 1985, 1992, 1995, 2000, 2005, 2010, 2014, 2015, 2017, and 2020 directories. A copy of the city directory information obtained from EDR is included in Appendix F.

Project Area Listings of Potential Concern

- 2014 Pine Grove Avenue was a gasoline service station under various names from at least 1930 until about 1992.
- 2037 Pine Grove Avenue was a Texaco gasoline service station in 1963 and was a onehour cleaner facility from 1970 through 2017.
- 2108 and 2118 Pine Grove Avenue were likely the same property and had gasoline stations listed under various names from at least 1963 through 1980. A dairy was listed at the 2108 address in 1985.
- 2201 Pine Grove Avenue was occupied by Moser & Sons Coal Yard from at least 1963 through 1966.

1150

- 2307 Pine Grove Avenue was occupied by a gas station under various names from at least 1950 through 1966.
- 2308 Pine Grove Avenue was occupied by a gasoline service station under various names from at least 1966 through 1980.
- 2327 Pine Grove Avenue was occupied by Koppel's Shell gas station from 1950 to 1963.
- 2401 Pine Grove Avenue was occupied by Tulsa Oil gasoline service station from at least 1953 through 1985.
- 2402 Pine Grove Avenue is immediately north of Elmwood Street and was occupied by a gasoline service station under various names from the late 1930s through 2005.
- 2432 Pine Grove Avenue is immediately south of Church Street and was occupied by a gasoline service station under various names from about 1992 through 2007. It was a used car sales facility from the early 1960s through about 1990.
- 1701 Elmwood Street was a "vacant factory" in 1930 and was occupied by Wing Ridge Stables in 1933. The address of the stables changed to 1521 Elmwood Street in 1936 but also included Oak Grove Dairy.
- 1702 Elmwood Street was occupied by a Detroit Edison Substation in 1930 and 1933. The address of the facility changed to 1602 Elmwood Street in 1946.
- 1700 and 1710 Hancock Street were occupied by Port Huron Towing in 1966, and by the Can-Am Export Store from 1980 through 1992.
- 2601 13th Avenue was occupied by Buff's Car Wash from the early 1970s through 2009
- 1413 Lyon Street and 1915 10th Avenue were occupied by auto repair facilities (possibly related). A small auto repair was in a garage on the north end of a residential lot at 1413 Lyon Street beginning in the late 1940s and lasting until the early 1950s. Beginning in the 1950s, a larger auto repair facility was at 1915 10th Avenue; it was present until the 1970s.
- 2016 11th Avenue was occupied by a bottling company from at least 1946 through 1985, and by Sweeney Cleaning Service in 1992 and 1995.

The London Farm Dairy was listed at 2136 Pine Grove Avenue from at least 1946 through 2000. The Blue Water Bridge was listed at 2340 Pine Grove Avenue from 1941 through 1985. Various brokers were listed at 2321 Pine Grove Avenue from 1995 through 2017, and the Duty Free Shop was listed at 2425 Pine Grove Avenue from 2000 through 2017. Various U.S. governmental

agencies and Michigan Department of Transportation occupied 1410 Elmwood Street from 1941 through 2017. 1718 and 1720 Hancock Street were occupied by a bowling alley and hotel under various names from 1975 through 2017. Riverview Apartments were present on the southwest portion of the Project Area from 1971 through about 2012.

Nearby and Adjacent Listings of Potential Concern

- 1310 Lyon Road was an auto supply facility from the late 1930s through the late 1940s after which it became a gas station. The gas station was present from the late 1940s through the early 1970s.
- 1912 Pine Grove Avenue is immediately southeast of the southeast corner of the Project Area and was occupied by a gasoline service station under various names from at least 1963 through 2017.
- 2516 Pine Grove Avenue is immediately northeast of the Project Area and was occupied by Cawood Auto Buick Honda from 1992 through 2017. This facility was first listed in 1980 as Cawood Auto Co. at 1528 Hancock Street.
- 2539 Pine Grove Avenue is approximately 150 feet north of the Project Area and was occupied by a gasoline service station under various names from at least 1966 through 2017.
- 2610 Pine Grove Avenue is approximately 265 feet east of the Project Area and was occupied by a gasoline service station under various names from about 1930 through 1992. Port Huron Towing was also listed at this address in 1953.
- 2621 Pine Grove Avenue is immediately east of the Project Area and was occupied by a gasoline service station under various names from 1970 through 2017.
- 1719 Hancock Street is immediately north and west of the Project Area and was occupied by Koehn's Texaco gas station in 1975. This facility also appeared to have had an address of 2614 14th Avenue and was occupied by Macs Radio & TV Service from the early 1960s through the early 1980s.
- 2624 14th Avenue is immediately west of the Project Area and was occupied by an instant oil change facility under various names from the late 1980s through 2020. In 1985 it was occupied by an auto body repair facility. From the early 1960s through the early 1970s, it was occupied by Port Huron Battery; it was vacant from the early 1970s through the early 1980s.

 2710 14th Avenue is immediately north of the Project Area and was occupied by Wilton's TV & Appliance Repair in 1989-90. This facility also has a current address of 2703 Pine Grove Avenue.

3.7 Prior Reports

A PACS report was completed for a portion of the Project Area by Soil and Materials Engineers, Inc. (SME) and Wilbur Smith Associates in 2002; the report was revised in 2003. The southern part of the current Project Area (south of Mansfield Road) was not included in the prior PACs; however, the northern portion of the prior PACs included several areas north and northeast of the existing Project Area.

The prior PACS identified several RECs, including the following:

- Four operating gas stations
- Two car dealerships with maintenance garages
- A former truck stop
- An on-site, one-hour dry cleaner
- Possible heating oil USTs associated with structures in the Project Area
- Nine former gas stations
- Five auto dealerships
- A coal yard with an associated railroad spur
- An electrical substation
- A machine shop
- A sheet metal contracting business with an associated railroad spur
- Three open LUST sites, six closed LUST sites, six active UST sites, five closed UST sites, and three RCRA generator sites

Some of the different RECs overlap with others. For instance, the former truck stop is also a LUST facility.

3.8 Historic Use Information Summary

Based upon the foregoing historical information, it appears as though the Project Area was mixed residential and undeveloped land, with one industrial car parts manufacturing facility and machine shop on it as early as 1911. This facility was vacant by 1930, and subsequently used as a stable and later by contractors as warehouse space and sheet metal fabrication. Numerous gas stations have been present on the Project Area along the Pine Grove Avenue corridor starting in the 1920s and continuing through the present day, although the greatest number were present in the 1950s and 1960s. One former gas station was also subsequently used as a dry cleaner from about 1970 through 2017. A few auto repair facilities have been present between the late 1930s and the 1970s. The Blue Water Bridge Plaza has been present since construction of the bridge in 1938; the plaza itself has undergone several expansions since its construction, most recently in the early 2000s. A Detroit Edison electrical substation has been present on the central portion of the Project Area immediately north of the bridge plaza since 1926. An apartment complex was on the southwest portion of the Project area from the early 1970s until about 2012 or 2013.

4.0 RECONNAISSANCE

4.1 Methodology and Limiting Conditions

Adam Heft and David VanGoethem, the WSP staff members who performed the Project Area reconnaissance, are Environmental Professionals as defined in 40 CFR §312.10(b)(1). They performed the reconnaissance on May 3, 2022; Mr. VanGoethem performed follow-up reconnaissance of portions of the Project Area on July 20, August 11, and August 23, 2022. WSP gathered information about activities and potential contaminants on and adjacent to the Project Area and viewed publicly accessible areas to learn about potential contaminating activities. The purpose of the reconnaissance was to identify sites of potential environmental concern based on the current property use and to confirm locations of potential facilities of concern identified in the EDR database report. The 'windshield' survey reconnaissance was conducted from public rights-of-way and was not intended to be an exhaustive, comprehensive walkover. WSP did not view the interiors of any buildings or structures on the Project Area as part of its reconnaissance.

4.2 General Project Observations

The Project Area is generally bounded by the I-94 expressway, Riverside Drive, and Scott Avenue along the west edge, Riverview Street on the north edge, Pine Grove Avenue, Church Street, Elmwood Street and 10th Avenue along the east edge, and Pine Grove Avenue, Lyon Street and Scott Avenue along the south edge. The Project Area covers approximately 99 acres, and includes governmental structures, commercial offices/businesses, vacant areas, an electrical substation/building, roads, and parking areas as shown on Figure 2.

J:\env\31000318.001\BWB PACS report.docx

The central portion of the Project Area is occupied by the Blue Water Bridge customs plaza and associated roads, ramps, and parking areas. A "hazardous materials area" is situated on the elevated plaza at the east edge of the Project Area along the south edge of the eastbound toll area. It is a concrete paved area with drains to a subsurface catchment that can be pumped out if needed. At the time of the reconnaissance, the area was unused, and no evidence of stains or hazardous materials were present. One large and one small structure were present in the parking lot at the southwest end of the plaza. The large structure housed the X-ray system for trucks crossing the border. The small structure was a maintenance building which was unused at the time of the reconnaissance.

The northern part of the Project Area was vacant property that was partially grassy, and partially gravel and concrete parking areas. The gravel parking area at the north end of the Project Area was being used as a construction staging area. WSP observed a 1,000-gallon diesel AST situated at the southeast part of this parking area; the ground around the tank was not stained by fuel spills or drips. A few pieces of heavy equipment (a front-end loader, two tandem vibratory rollers, and a bobcat) were parked in the area, and several precast concrete structures, steel manholes, and construction barrels/barricades were stored near the AST. The northwest part of the northern end of the Project Area was used for parking by employees of the adjacent Pennzoil Instant Oil Change facility. A line of concrete parking bumpers was half buried in the grass on the central part of the Northern part of the Project Area. One pole-mounted transformer was situated on the central area of the northern part of the Project Area.

The north-central portion of the Project Area was occupied by a bowling alley, parking areas, a vacant, grassy area, the Duty Free Americas facility, a Quality Inn hotel, the DTE substation building, and the former methane blower building (which was empty and unused at the time of the reconnaissance. A fenced area on the south side of the substation building housed electrical equipment owned by DTE and connected to the area's power grid. WSP observed one padmounted transformer at the southeast corner of the Quality Inn. Four pole mounted transformers were also noted along the east edge of the vacant grassy property south of the bowling alley. The transformers were a mixture of ages, and some of the transformers had a blue, non-PCB sticker affixed to them. WSP did not observe evidence of leaks or stains around or beneath any of the transformers. WSP also observed pieces of concrete and asphalt in the grassy area south of the bowling alley, indicating that this area had been previously disturbed and/or filled.

The excluded area along the south side of Hancock Street includes a Wendy's restaurant, an operating BP gasoline service station, and a McDonalds restaurant. WSP observed two padmounted transformers on the excluded properties, one near the southeast corner of the Wendy's restaurant and one at the southwest corner of the McDonalds property. Three pole-mounted transformers were observed on the southwest end of the excluded BP gas station building. Three USTs were situated on the southeast part of the BP gas station property, with several dispensers

beneath the canopy between the building and the intersection between Pine Grove Avenue and Hancock Street.

The southern portion of the Project Area was mostly vacant, landscaped grassy areas with trees and hills that was recontoured after MDOT acquired the property for the last expansion and reconstruction of the plaza and ramps. The area between the ramp to the plaza and the exit ramp leading to Pine Grove Avenue was occupied by one structure currently in use as MDOT offices. The area to the west of the structure was a parking lot used for storage (the former London Dairy Truck Stop property). WSP observed the location of a former structure at the east end of the parking area and the remains of 12th Avenue along the east side of that structure. Two hydraulic hoists and a pit were visible in the remaining concrete floor of the former structure. WSP also observed four 55-gallon drums situated at the west end of the parking lot. Two structures were situated on the southwest corner of Pine Grove Avenue and Mansfield Street that appeared to be occupied by an insurance company. The other was a medical office building situated at the northwest corner of 11th Avenue and Scott Avenue.

The southwest portion of the Project Area, west of I-94 and bounded by Riverside Drive and Scott Avenue was primarily covered with grass, with brush and a few small trees in the western portion of that area, east of Scott Street.

While performing its reconnaissance of the Project Area, WSP photographed the characteristics of the Project Area and surrounding properties from public rights-of-way. A copy of selected photographs is included in Appendix G.

WSP did not observe any pits, ponds, or lagoons (associated with waste disposal or treatment), pools of liquids, odors, stained soil or pavement, or stressed vegetation, within the Project Area during its reconnaissance.

4.2.1 Solid Waste

WSP observed significant quantities of fill soil in the elevated portion of the Plaza and ramps leading onto the Blue Water Bridge. This was confirmed by the interview with Mr. Smith, below. In addition, most of the Project Area has been disturbed and/or contains fill from former structures that were demolished, particularly along the north side of Scott Avenue on the southern portion of the Project Area.

4.3 Interview

WSP interviewed MDOT representative Dave Smith during part of the reconnaissance. Mr. Smith accompanied WSP while viewing the Bridge Plaza area and provided information regarding the

construction of the plaza. Mr. Smith said that he has been involved with the bridge plaza operations since 1994 and has lived in the area since 1970.

Mr. Smith informed WSP that the most recent bridge plaza construction involved the construction of the south ramp, which occurred from 2008 to 2010. He further indicated that the previous construction activities at the plaza in the 1980s involved the placement of up to about 25 feet of fill material on the original ground surface, and installing footer drains around the perimeter of the wall. Mr. Smith said that the source of the fill material was from the Mid-Michigan Aggregate Company sand pit, and that the volume of fill brought in as part of the construction was in the millions of cubic yards.

Mr. Smith said that the small building on the north side of the plaza near the southwest corner of the DTE substation was formerly the "methane blower building" which housed fans and air handling equipment used to draw methane from the base of the deep support columns for the plaza and safely vent it to the air to prevent a buildup of the gas and a potentially explosive atmosphere. Mr. Smith said that the building is currently empty; it was determined several years ago that operation of the venting system was not necessary, since air monitoring of the collection system showed that methane was no longer migrating along the support columns.

WSP asked Mr. Smith about utilities on the Project Area. Mr. Smith indicated that SEMCO provides natural gas, DTE provides electricity, the City of Port Huron provides water, and MDOT provides the sewers.

Mr. Smith provided information about some of the current and former buildings on the Project Area. He said that there were formerly maintenance buildings situated in the southwest parking lot. The eastern building contained offices, and the west building was used for salt storage and cold storage of various items. The building that is currently situated in that parking lot is an X-Ray machine for scanning trucks for hidden/illicit cargo. Mr. Smith also indicated that a hotel was formerly attached to the south side of the bowling alley on the northwest part of the Project Area.

WSP asked Mr. Smith about his knowledge of any contamination on the Project Area. Mr. Smith said that he was aware that contaminated soil had been found during the construction of a sewer line along the access road west of the McDonalds restaurant on the north part of the Project Area, but that he was unaware of the source of the contamination. The contaminated soil that was excavated for the installation of the sewer line was placed on the northeast part of the vacant property to the southwest of McDonalds. He also said that he was aware that back in the 1940s and 1950s, the bridge authority used to park leaking tanker trucks in a lot in the central portion of the plaza, which is now situated under 25 feet of fill soil.

Mr. Smith stated that the drums that were present at the west end of the south parking lot were generated in the week or so before the initial reconnaissance as a result of geotechnical soil boring

drilling and were stockpiled there until the drilling is complete, at which time they will be properly disposed.

5.0 EVALUATION

5.1 Evaluation Purpose and Criteria

The purpose of the PACS is to investigate parcels of property for known or potential environmental contamination that could affect the Project Area's design, cost, or schedule. The primary objectives in conducting the PACS are to determine: 1) whether any RECs exist in connection with the Project Area; 2) if a PSI is necessary to evaluate the RECs; and 3) to provide suggested mitigation for any issues.

5.2 Findings and Opinions

Using information gathered as part of this PACS, WSP evaluated the potential RECs, CRECs, HRECs, and *de minimis* environmental conditions identified on both the Project Area and at nearby facilities as to their possible impact to the Project Area. To assess the potential impact of these facilities, WSP used its best professional efforts to evaluate the possible contaminants that could be present, the toxicity and mobility of these contaminants, and geological factors that could influence the migration of possible contaminants.

Each of the facilities listed in the subsections below has been evaluated regarding its potential impact to the Project Area. The facility names and addresses depicted in the following subsections was taken directly from the EDR report Those listings that are considered to be RECs in connection with the Project Area are identified with "Site #X" in the heading after the facility name; these facility locations are depicted on Figure 2 in Appendix A with a dashed outline of the approximate property boundary.

Fill soil is known to be present on the Project Area in significant quantities. WSP was informed that "millions of cubic yards" of soil were brought to the Project Area when the elevated customs plaza was constructed; the fill is up to about 25 feet thick on top of the original ground surface. In addition, numerous structures were demolished, and fill was likely placed to bring basements or crawl spaces up to grade. Ridges of soil and plants are present along the southern part of the Project Area. WSP understands that the fill brought to the Site originated at the Mid-Michigan Aggregate sand pit and was not uncontrolled fill of unknown quality. The fill soil is therefore not considered to be a REC.

5.2.1 Wilton's TV & Appliance Inc. (Site #1)

The Wilton's TV & Appliance Inc. facility at 2703 Pine Grove Avenue in Port Huron, Michigan, is immediately north of the north end of the Project Area. The facility is listed in the UST database. According to information in the EDR report, one 1,000-gallon gasoline UST was installed in 1976 and removed from the ground in July 1990. No additional information was available regarding potential contamination associated with this property. Based on its close proximity to the Project Area, this facility is considered to be a REC.

5.2.2 North Port Pennzoil (Site #2)

The North Port Pennzoil facility at 2624 14th Avenue is immediately adjacent to the northern part of the Project Area. This facility was not listed in any database in the EDR report; however, it was listed as a REC in the prior PACS. This facility has been an oil change facility since the late 1980s, was an auto body repair facility in the mid-1980s and was a battery sales facility in the 1960s and 1970s. The operation of this facility has involved the use, storage, and disposal of hazardous substances and petroleum products for over 50 years. Although contamination is not known to exist on this property, the current and past use has likely involved spills, drips, or possibly improper disposal of these substances on the property, which may have migrated and impacted the Project Area. This facility is therefore considered to be a REC.

5.2.3 Koehn's Texaco Service (Site #3)

The Koehn's Texaco Service facility at 1719 Hancock Street in Port Huron, Michigan, is immediately north and west of the Project Area. The facility is listed in the HIST AUTO database. The facility was a gas station from 1973 through 1979. No information was available regarding whether contamination exists on this property; however, gas station properties are often contaminated. Because this property is immediately north of the Project Area across Hancock Street and immediately west of the northern part of the Project Area, it is possible that contaminants associated with the facility have migrated and impacted the Project Area. This facility is therefore considered to be a REC.

5.2.4 Star Location 1268 (Site #4)

The Star Location 1268 facility (Buff's Auto Wash – 13th Street) at 2601 13th Avenue in Port Huron, Michigan, is within the northern part of the Project Area. The facility was listed in the INVENTORY, LUST, and UST databases. According to information in the EDR report, a release was reported from the UST system in March 1991, and the investigation remains open. One 1,000-gallon diesel UST and three 8,000-gallon gasoline USTs were removed from the property in June 1991.

vsp

WSP requested information on the LUST release from EGLE; however, WSP was informed that EGLE was unable to locate the records for this facility. The prior PACS included information regarding this facility: "This site reportedly had five USTs that were removed and taken to a Type II landfill. A majority of the site has reportedly been remediated and the impacted soil was disposed of at a Type II landfill. However, the site appeared to still have impacted soil on the eastern portion of the property extending beneath 13th Avenue and along the western wall beneath the utility areas and building foundation." Contamination exists on the property in connection with the 1991 release since the investigation was not completed or closed. Based on the foregoing information, this facility is considered to be a REC.

5.2.5 Speedway #8825 (Site #5)

The Speedway #8825 facility (a.k.a. Total Petroleum Inc., Mitchell's Service) at 2621 and 2619 Pine Grove Avenue in Port Huron, Michigan, is immediately east of the Project Area. The facility is listed in the LUST, UST, Financial Assurance, WDS, RCRA-VSQG, and HIST AUTO databases. A release was reported from the UST system on the property in June 1999, and the investigation was closed in 2000. The facility has two 10,000-gallon gasoline USTs, one 4,000gallon kerosene UST, one 8,000-gallon diesel UST, and one 4,000-gallon diesel UST currently in use. One 500-gallon used oil UST, one 1,000-gallon heating oil UST, one 3,000-gallon diesel UST, one 8,000-gallon gasoline, one 12,000-gallon UST, and one 6,000-gallon gasoline UST were removed from the property. The facility has been a gas station since 1950 and is a generator of D001 ignitable waste with no violations.

Information in a Closure Report obtained from EGLE indicated that groundwater samples collected in 1999 showed that further delineation to the south in the Hancock Street right-of-way was needed. Groundwater analytical results showed that the drinking water criteria were exceeded; however, the groundwater was argued to be "Groundwater Not in an Aquifer" as defined by EGLE, and therefore the criteria were inapplicable. A potentiometric surface map for the facility shows groundwater flow was toward the south-southeast.

Although the site investigation was closed and the groundwater criteria were deemed inapplicable, it is possible that the contamination has migrated and impacted the Project Area. This facility is therefore considered to be a REC.

5.2.6 Speedway #7721 (Site #6)

The Speedway #7721 facility (a.k.a. Marathon Oil) at 2610 Pine Grove Avenue in Port Huron, Michigan, is approximately 265 feet east of the northern part of the Project Area at the northeast corner of Pine Grove Avenue and Hancock Street. The facility was listed in the LUST, UST, WDS, INVENTORY, AIRS, and HIST AUTO databases. This property was occupied by a gas station from about 1926 until the late 1990s. A release was reported from the UST system in November

1989, and the investigation was closed in 1996. One 4,000-gallon gasoline UST, three 12,000-gallon gasoline USTs, three 10,000-gallon gasoline USTs, and one 8,000-gallon diesel UST were removed from the property. The USTs were situated at the south end of the property. A soil venting system operated at this property.

Soil contamination existed on the property; however, during a station rebuild, 3,804 cubic yards of contamination soil were excavated from the north and south portions of the property and disposed. Groundwater was identified in an approximately three-foot thick zone above a confining clay layer approximately eight feet below the ground surface. The groundwater was designated as "Groundwater Not in an Aquifer" as defined by EGLE; however, groundwater contamination was identified on the property in multiple monitoring wells, and off-site to the south and west. The extent of the groundwater contamination does not appear to have been fully defined because it was classified as groundwater not in an aquifer. With contamination extending off the property to the south and west, it is possible that contamination has migrated and impacted the Project Area. This facility is therefore considered to be a REC.

5.2.7 Amoco Oil Co. (Site #7)

The Amoco Oil Co. facility (a.k.a. Drouillard's Standard Service, Sunrise Store #56) at 2539 Pine Grove Avenue in Port Huron, Michigan, is within the excluded area and in close proximity to the northern part of the Project Area. The facility was listed in the RCRA-NonGen/NLR, FINDS, ECHO, LUST, UST, INVENTORY, Financial Assurance, WDS, and HIST AUTO databases. According to information in the EDR report, this facility was a small quantity generator of D001 ignitable waste in 2011 and no violations have been reported. This facility was also listed as a gasoline station since the early 1960s. Three 12,000-gallon gasoline USTs are currently in use; four 8,000-gallon gasoline USTs and one 500-gallon used oil UST are listed as removed. A 1989 release from the UST system was reported as closed in 1996. A total of 315 cubic yards of contaminated soil was excavated and disposed as part of the removal of the prior UST system in 1989. A soil vapor extraction and pump and treat remediation system pilot test was run in 1994; only 21 gallons of groundwater were recovered, and the site was determined not to be conducive to that type of remediation. The closure was based on utility worker direct contact criteria, and the groundwater was classified as "Groundwater Not in an Aquifer".

Although this facility received an unrestricted closure, contamination remains in groundwater on the property, even though it is classified as groundwater not in an aquifer. In addition, surface spillage or drips have likely occurred in the vicinity of the pump islands during customers filling of their vehicles. Groundwater may have migrated and impacted the Project Area. This facility is therefore considered to be a REC.

5.2.8 Port Huron Towing (Site #8)

Port Huron Towing formerly occupied 1700 Hancock Street, mostly within the excluded area between the northern part of the Project Area and the north-central part of the Project Area from at least the mid-1950s through the mid-1970s. This facility was not listed in any database in the EDR report. No information was available to indicate any potentially contaminating activities occurred on this property, or that any USTs or ASTs were present; however, aerial photographs show what appears to be an impound yard or a junkyard with many vehicles parked in it. The vehicles may have been involved in accidents prior to their arrival at the storage yard and may have leaked fluids, contaminating the soil and groundwater. This facility is therefore considered to be a REC.

5.2.9 Duty Free Americas (Site #9)

The Duty Free Americas facility (a.k.a. Everitt-Metzger-Flanders Company) at 2425 Pine Grove Avenue (and historically, 2447 and 2505 Pine Grove Avenue and 1605 and 1701 Elmwood Street) in Port Huron, Michigan, is within the Project Area. The facility is listed in the UST database. According to information in the EDR report, this facility had one 4,000-gallon diesel UST; the tank was installed in 1990 and removed in 2018. EGLE records indicate that the UST was red tagged in 1997, and not subsequently used. No contamination is known to exist in connection with this UST.

This property was historically occupied by the Everitt-Metzger-Flanders Company, an automobile parts manufacturer with several machine shops, as early as 1911. The machine shops included a 6,000-gallon crude oil UST, an oil house, and one or more gasoline USTs north of the main U-shaped building. A railroad spur line, platform, and coal storage area were along the east side of the barn, and the main railroad line was just east of the spur line. The facility was vacant in 1930 and had an address of 1701 Elmwood Street at that time. It was a stable in 1933 and occupied by the Port Huron Thresher Company and Trippensee Manufacturing Company in the 1940s with address 1605 Elmwood Street. It was used by various contractors in 1950. According to the prior PACS, this facility included addresses 2425, 2447, and 2505 Pine Grove Avenue and businesses included a florist, sheet metal contracting, and commercial sales.

The use of this facility as a machine shop with likely cutting oil and/or solvent use, aboveground and underground petroleum storage, a railroad spur line, and coal storage likely contaminated the soil and groundwater on the Project Area. This facility is therefore considered to be a REC.

5.2.10 United 4006 Tulsa Oil Corp. (Site #10)

The United 4006 Tulsa Oil Corp. facility at 2401 Pine Grove Avenue is within the Project Area. The facility is listed in the UST database. According to information in the EDR report, this facility had one 6,000-gallon diesel UST, one 8,000-gallon gasoline UST, and two 20,000-gallon gasoline

J:\env\31000318.001\BWB PACS report.docx

nsp

USTs. All tanks are listed as removed in 1988. According to the prior PACS, this facility was listed as a gasoline service station from 1953 through the late 1980s.

Although no information was available regarding whether contamination exists on the property, the fact that the facility was a gas station for over 30 years makes it likely that contamination is present within the Project Area. This facility is therefore considered to be a REC.

5.2.11 USA Station #315 (Site #11)

The USA Station #315 facility (a.k.a. USA Petroleum Corporation) at 2432 Pine Grove Avenue in Port Huron, Michigan, is on the northeastern part of the Project Area at the southeast corner of Pine Grove Avenue and Church Street. The facility is listed in the RCRA VSQG, LUST, UST, INVENTORY, FINDS, ECHO, WDS, and HIST AUTO databases from 1992 through 2007; it was also listed in the street directories as a used car sales facility from 1963 through 1992. The facility was a generator of D001 ignitable waste with no violations identified.

Two 15,000-gallon gasoline USTs and one 15,000-gallon diesel/gasoline UST were registered for this facility; the tanks were installed in 1991, two were removed in 2010, and the third was closed in place. A release of gasoline and MTBE was reported from this facility in May 2010, and the status of the release is listed as "open". No additional information was available regarding this facility. The presence of a LUST facility with an open investigation on the Project Area is considered to be a REC.

5.2.12 Pete's Car Care (Site #12)

The Pete's Car Care facility at 2402 Pine Grove Avenue in Port Huron, Michigan, is an excluded property surrounded by the Project Area at the northeast corner of Pine Grove Avenue and Elmwood Street. The facility is listed in the HIST AUTO database as Pete's Car Care. It was a gas station from the late 1930s through 1982. No additional information regarding this facility, including whether the USTs were removed or whether contamination exists is available. The presence of a former gas station that operated for almost 50 years on a property completely surrounded by the Project Area is therefore considered to be a REC.

5.2.13 Detroit Edison Pine Grove Substation (Site #13)

The Detroit Edison Pine Grove Substation is situated at the southwest corner of Elmwood Street and Pine Grove Avenue, and has addresses including 1508, 1608 and 1702 Elmwood Street and 2341 Pine Grove Avenue. This facility was not listed in any database in the EDR report. The substation has been present on the Project Area since 1926 and includes an area containing transformers and other electrical components. The transformers likely contain PCB oil, and leakage has likely occurred in the 95 years since the substation was constructed, potentially

impacting the subsurface soil and/or groundwater. The presence of the substation electrical equipment is considered to be a REC.

5.2.14 MI Dept. of Transportation Blue Water Bridge (Site #14)

The MI Dept. of Transportation Blue Water Bridge facility (a.k.a. Blue Water Bridge Maintenance Garage, MDOT – Blue Water Bridge) at 1410 Elmwood Street in Port Huron, Michigan, is within the Project Area. The facility is listed in the RCRA-VSQG, FINDS, ECHO, BROWNFIELDS, RGA LUST, LUST, UST, INVENTORY, PART 201, AIRS, WDS, and RGA PART 201 databases. The facility was a conditionally exempt small quantity generator of D001 ignitable waste during construction of highways, streets, and bridges, in particular the Blue Water Bridge. No violations were identified in connection with this facility listing. A release of an unknown substance was reported from a UST system in 1991, and a release of gasoline from a UST system was reported in 1993; the 1991 release is listed as open and the 1993 release is listed as closed. The USTs were reportedly removed from the facility.

WSP requested information on the LUST releases from EGLE; however, WSP was informed that EGLE was unable to locate the records for this facility. The prior PACs included information regarding this facility: "This site reportedly had a release in 1991 and one in 1993. Based on the information reviewed, impacted soil was observed in 1991 due to releases from two 2,000-gallon USTs located on the northern portion of the site, which contained gasoline and diesel fuel. In 1993 a release was observed from a 1,000-gallon gasoline tank located in the central portion of the site. The release in 1991 reportedly was not completely remediated. The release identified in 1993 reportedly was remediated." Contamination exists on the property in connection with at least the 1991 release since the investigation was not completed or closed. Based on the foregoing information, this facility is considered to be a REC.

5.2.15 Koppel's Shell (Site #15)

The Koppel's Shell at 2327 Pine Grove Avenue was a gas station that was present from at least 1950 through 1963 and is within the Project Area. This facility was not listed in any database in the EDR report. No information was available regarding how many or what size USTs were present at this location, or whether the USTs were removed from the ground when the station was demolished and later covered by the expansion of the Blue Water Bridge expansion. The presence of a former gas station on the Project Area is considered to be a REC.

5.2.16 Moser Coal (Site #16)

The Moser Coal Yard at 2201 Pine Grove Avenue was situated at the northwest corner of Pine Grove Avenue and Harker Street from at least 1950 through the late 1960s within the Project Area. This facility was not listed in any database in the EDR report. Coal residue contains heavy metals,

and can contaminate soil underlying coal storage areas, particularly when stored on the ground. The historic presence of a coal storage area on the Project Area is considered to be a REC.

5.2.17 Bradley's Citgo (Site #17)

The Bradley's Citgo facility at 2307 Pine Grove Avenue was a gasoline station near the northwest corner of Pine Grove Avenue and Harker Street within the Project Area. It was depicted on the Sanborn maps and street directories during the 1950s and 1960s. This facility was not listed in any database in the EDR report. No information was available regarding how many or what size USTs were present at this location, or whether the USTs were removed from the ground when the station was demolished and later covered by the expansion of the Blue Water Bridge expansion. The presence of a former gas station in the Project Area is considered to be a REC.

5.2.18 Pete's Marathon Car Care (Site #18)

The Pete's Marathon Car Care facility (a.k.a. MDOT, Baker's Dozen/Can AM 5027) at 2308 Pine Grove Avenue in Port Huron, Michigan, is within the Project Area. The facility is listed in the INVENTORY, LUST, UST, and HIST AUTO databases and was a gas station from 1948 until 1978. A release from five 4,000-gallon USTs on the property was reported in May 1991; the release investigation is currently listed as open.

The prior PACS indicates that the facility had five USTs that were removed, the building was demolished, and that approximately 13,000 cubic yards of contaminated soil were excavated and disposed at a landfill. The addition to the Blue Water Bridge Plaza was constructed on top of this property. The soil excavation did not remove all of the contaminated material; some remained along the western portion of the property and extended beyond Pine Grove Avenue. Although significant contamination had been remediated, the presence of residual contamination within the Project Area is considered to be a REC.

5.2.19 Former London Farm Dairy (Site #19)

The Former London Farm Dairy facility (a.k.a. Ryder Transportation Services) at 2119 12th Avenue is within the Project Area. The facility is listed in the LUST, UST, INVENTORY, WDS, RCRA NonGen/NLR, RCRA-VSQG, FINDS, and ECHO databases. According to the former PACS, this facility operated from the early 1950s until 2001. A pump island was situated in the center of the property.

According to the EDR report, three releases were reported from UST systems at the facility, including two in 1990 and one in 1991. All three releases are listed as closed. The facility had three 12,000-gallon diesel USTs. WSP obtained information from EGLE regarding a fourth release that was reported in 2004 from a 12,000-gallon diesel UST discovered during construction of bridge work on the property; it is unclear whether the UST for which the fourth release was

J:\env\31000318.001\BWB PACS report.docx

reported was one of the original three USTs. It appears that the 2004 release remains as "open" status, and no additional information was available regarding the release from EGLE. This facility formerly was a generator of D001 ignitable waste, and no violations were reported. Because at least the 2004 release appears to have not been investigated or closed, contamination likely remains on the property.

WSP also observed the presence of one or more hydraulic hoists and a pit or drain in the floor of the former maintenance garage on the eastern portion of this property. The hoists may have leaked, and the hydraulic oil reservoirs for the hoists likely remain in the ground at this location. Because of the foregoing information and the fact that this location is within the Project Area, this facility is considered to be a REC.

5.2.20 Guizar's Auto Co. (Site #20)

The Guizar's Auto Co. facility at 2107-2111 Pine Grove Avenue was a gasoline station in the 1940s, 1950s, and 1960s. This facility is located within the Project Area in the area bounded by Pine Grove Avenue, the abandoned Mansfield Street, and the abandoned 12th Avenue. This facility was not listed in any database in the EDR report. The prior PACS report indicated that the property was an auto dealership and service garage from the 1960s through 2002. EGLE indicated that it had no records regarding this facility. Gas stations and auto repair facilities generally have soil and groundwater contamination associated with them. The presence of a former gas station and auto repair facility on the property is considered to be a REC.

5.2.21 Ayotte Dugal B (Site #21)

The Ayotte Dugal B facility at 2108 Pine Grove Avenue in Port Huron, Michigan, is within the Project Area at the northeast corner of the abandoned Mansfield Road and Pine Grove Avenue. The facility is listed in the HIST AUTO database. It was listed as a gas station from 1972 through 1975. The street directories also indicate that a gas station was present at this location from 1966 through 1980.

EGLE indicated that it had no records regarding this facility. There is also no information available regarding whether the USTs associated with the former gas station had been removed. Gas stations generally have soil and groundwater contamination associated with them. Contamination from this facility may have migrated and impacted the Project Area. This facility is therefore considered to be a REC.

5.2.22 One Hour Cleaners (Site #22)

The One Hour Cleaners facility (a.k.a. One Hour Martinizing) at 2037 Pine Grove Avenue in Port Huron, Michigan, is within the Project Area. The facility is listed in the HIST CLEANER, DRYCLEANERS, RCRA-NonGen/NLR, FINDS, and ECHO databases. According to information

J:\env\31000318.001\BWB PACS report.docx

in the EDR report, this facility was a one-hour dry cleaner from 1969 through 2001. The prior PACS also indicates that this facility was a gas station from about 1940 through the early 1960s; the 1950 Sanborn map shows three USTs were present at this property. The facility was a generator of D001 ignitable waste, and no violations were reported.

EGLE indicated that it had no records regarding this facility. There is also no information available regarding whether the USTs associated with the former gas station had been removed. Gas stations generally have soil and groundwater contamination associated with them, and dry cleaners often had leaks or spills or improper handling and disposal of wastes that could also have contaminated the property. The presence of a former gas station and dry cleaner operation within the Project Area is considered to be a REC.

5.2.23 Shell Port Huron #3 (Site #23)

The Shell Port Huron #3 facility (a.k.a. Shell Oil Company, Dimon's Shell Service) at 2014 Pine Grove Avenue in Port Huron, Michigan, is immediately east of the Project Area in the wedge of greenspace between Pine Grove Avenue and 10th Avenue. The facility was listed in the UST, LUST, RCRA NonGen/NLR, FINDS, ECHO, INVENTORY, WDS, and HIST AUTO databases. The site is currently a vacant, grass-covered property, but was listed as a gas station from 1971 through 1997. Three USTs were listed for this facility, including a 1,000-gallon used oil UST and two 8,000-gallon gasoline USTs. A release of gasoline was reported in July 2000 and the release investigation is listed as open. RCRA non-generators do not presently generate hazardous waste. This site was formerly a generator of D001 ignitable waste, and no violations were reported.

Groundwater was identified in borings drilled on the property at depths of approximately four feet below the ground surface. The direction of groundwater flow at this facility was found to be to the east in August 2000, and to the west-southwest in April/May 2001. Soil and groundwater contamination remains on the property at concentrations exceeding regulatory criteria. It is unclear whether all USTs were removed from the property when the station was demolished. Because of the foregoing information, this facility is considered to be a REC.

5.2.24 Former Gasoline Station (Site #24)

A former gasoline station was present at 2004 10th Avenue, immediately east and north of the southeast corner of the Project Area. This facility was not listed in any database in the EDR report. A gasoline service station was listed under different names from at least 1936 through 1953. No information was available regarding whether contamination exists at this property, or whether the USTs were ever removed. Information obtained from EGLE for nearby properties of concern shows that groundwater is present, and that it may flow to the west in this area, allowing contaminants to migrate and impact the Project Area. This facility is therefore considered to be a REC.

5.2.25 Former Auto Repair and Oil Storage (Site #25)

The property at 1413 Lyon Street and 1915 10th Avenue on the southeast portion of the Project Area were occupied by auto repair facilities (possibly related). This facility was not listed in any database in the EDR report. A small auto repair was in a garage on the north end of a residential lot at 1413 Lyon Street beginning in the late 1940s and lasting until the early 1950s. Beginning in the 1950s, a larger auto repair facility was at 1915 10th Avenue; it was present until the 1970s. While the auto repair facility was at the location on 10th Avenue, the garage on Lyon Street was used for oil storage.

No additional information was available regarding these facilities, or whether contamination exists in connection with the historic auto repair activities. Auto repair facilities often have contamination associated with them as a result of leaks, spills, drips, poor housekeeping, and/or improper waste disposal practices. The presence of historic auto repair operations on the Project Area is therefore considered to be a REC.

5.2.26 Clark Oil #635 (Site #26)

The Clark Oil #635 facility (a.k.a. Clark Retail Enterprises Inc., Clark Station #635, Clark Oil Co., Admiral Petroleum II LLC #5873) at 1912-18 Pine Grove Avenue in Port Huron, Michigan, is immediately adjacent to the southeast corner of the Project Area. The facility is listed in the LUST, UST, INVENTORY, SPILLS, AUL, BEA, RCRA-VSQG, FINDS, ECHO, and WDS databases. The facility was listed as a gas station from 1991 through 2014; the 1967 historic Sanborn map also showed the property was occupied by a gas station that had been constructed in 1959. This site was a generator of D001 ignitable waste, and no violations were reported.

A release was reported from the UST system on the property in 1991, and the investigation was closed in 2018. Two 7,500-gallon gasoline USTs are listed as removed from the ground, and two 12,000-gallon gasoline USTs are listed as in use. Approximately 745 cubic yards of contaminated soil was excavated and disposed at a landfill during the UST removal activities. The AUL is filed with MDOT, indicating that contamination remains in the Pine Grove Avenue right-of-way. A spill of gasoline was reported on the property in 2010 when an automatic shut off on a dispenser failed, and two or three gallons of gasoline overfilled onto the ground.

According to a BEA report for the facility obtained from EGLE, high concentrations of soil and groundwater contaminants are present on the property; some of the soil constituents exceed the C_{sat} concentrations, indicating that non aqueous phase liquid (NAPL) could be present although NAPL has not been identified in the monitoring wells on or off the property. The contaminants appear to extend off the property under Pine Grove Avenue primarily to the southwest (onto the Project Area). Groundwater, which is present approximately three to four feet below the ground surface, has been shown to flow to the east, west, and southwest. Because contamination from

this facility has migrated off the property to the east and west into the adjacent rights-of-way and onto the Project Area, WSP considers this facility to be a REC.

5.2.27 Former Gas Station (Site #27)

The property at 1310 Lyon Road in Port Huron, Michigan, is immediately south of the southeast part of the Project Area. This facility was not listed in any database in the EDR report. This property was an auto supply business from the late 1930s through the late 1940s, when it became a gas station. It operated as a gas station until the early 1970s. No additional information is available regarding this facility, including whether the USTs were removed or whether contamination exists in connection with the historical gas station operation. Because of the close proximity of this former gas station to the Project Area, this facility is believed to be a REC.

5.2.28 Ecolab

The Ecolab facility at 1720 Hancock Street in Port Huron, Michigan, is within the Project Area. The facility was listed in the RCRA-VSQG, FINDS, and ECHO databases. This site was a generator of D001 ignitable waste, and no violations were reported. WSP requested file information for this property from EGLE; however, EGLE indicated that it had no records regarding this facility.

The address of this facility corresponds to the Quality Inn on the northwestern part of the Project Area. During the reconnaissance, WSP observed no evidence of Ecolab as a current or former business at this address. WSP believes that the listing of this facility at 1720 Hancock Street may be erroneous, and that it is unlikely that contamination associated with this business has impacted the property. This facility is therefore not considered to be a REC.

5.2.29 Blue Water Transit

The Blue Water Transit facility at 1520 Hancock Street in Port Huron, Michigan, is approximately 160 feet northeast of the Project Area at the southeast corner of Pine Grove Avenue and Hancock Street. The facility was listed in the AST database. One 15,000-gallon compressed natural gas AST is listed as in use at this facility. WSP did not observe the AST or any other development at the mapped location; the property was a small, triangular-shaped property that was covered by grass and a few small trees. WSP believes that this facility was erroneously mapped and is actually located at another location. This facility is therefore not considered to be a REC.

5.2.30 Shell Port Huron #2

The Shell Port Huron #2 facility at 2856 Pine Grove Avenue in Port Huron, Michigan, is approximately 975 feet north of the Project Area. The facility is listed in the LUST, UST, INVENTORY, Financial Assurance, and WDS databases. A petroleum release was reported in

visp

2000 and the release incident remains open. According to the EDR report, the facility has four 12,000-gallon gasoline USTs currently in use. One 1,000-gallon used oil UST, one 4,000-gallon diesel UST, one 4,000-gallon gasoline UST, one 6,000-gallon gasoline UST, and one 8,000-gallon gasoline UST were listed as removed. Although contamination exists at this property, the facility is believed to be too distant for the contaminants to migrate and impact the Project Area. This facility is therefore not considered to be a REC.

5.2.31 2830-2866 Pine Grove Ave. & 1631-1641 Garfield

The 2830-2866 Pine Grove Ave. & 1631-1641 Garfield facility in Port Huron, Michigan, is approximately 700 feet north of the Project Area. The site was listed in the INVENTORY and BEA databases. Although contamination exists at this property, the facility is believed to be too distant for the contaminants to migrate and impact the Project Area. This facility is therefore not considered to be a REC.

5.2.32 Begin Transport

The Begin Transport facility at 2741 Pine Grove Avenue in Port Huron, Michigan, is approximately 350 feet north of the Project Area. The facility is listed in the RCRA-NonGen/NLR database. RCRA non-generators do not presently generate hazardous waste. This site was formerly a generator of D001 ignitable waste, and no violations were reported. Based upon the foregoing information, and since no known contamination is associated with this facility, this facility is not considered to be a REC.

5.2.33 3846113 Canada Inc.

The 3846113 Canada Inc. facility was plotted at Pine Grove Avenue and Riverview Road in Port Huron, Michigan by EDR. The only street address given in the EDR report for this business is 2814 14th Avenue; however, WSP researched the company, and this company address is in Markham, ON (a suburb of Toronto, Ontario). WSP believes that the plotting of this facility near the Project Area is erroneous. The facility is listed in the RCRA NonGen/NLR database. RCRA non-generators do not presently generate hazardous waste. This facility was a generator of D001 ignitable waste with no violations; the EDR report indicates the NAICS description was for "remediation services". Based on the foregoing information, this facility is not considered to be a REC.

5.2.34 Family Dollar Stores

The Family Dollar Stores facility at 2700 Pine Grove Avenue in Port Huron, Michigan, is approximately 290 feet northeast of the Project Area. This facility is listed in the RCRA-VSQG database. This facility is a generator of D001 ignitable waste with no violations. No contamination

is known to exist in connection with this facility. This facility is therefore not considered to be a REC.

5.2.35 CA Wood Auto Co.

The CA Wood Auto Co. facility (a.k.a. Cawood Pontiac Buick Honda) at 2516 Pine Grove Avenue in Port Huron, Michigan, is immediately northeast of the Project Area at the northeast corner of Pine Grove Avenue and Church Street. The facility was listed in the LUST, UST, INVENTORY, DEL PART 201, BEA, RCRA-VSQG, FINDS, ECHO, and WDS databases. This property has been an automobile dealership and service facility since the late 1950s. Five USTs were removed from this facility, including one 550-gallon motor oil UST, one 550-gallon transmission fluid UST, one 1,000-gallon used oil UST, one 1,500-gallon motor oil UST, and one 5,000-gallon gasoline UST. One of the USTs was situated north of the main building, and the others were situated along the southwest corner of the main building. A release from a UST system was reported in June 1991 and closed in August 1991. Approximately 120 cubic yards of contaminated soil were excavated and disposed as part of the UST removal activities. This site was formerly a generator of D001 ignitable waste, and several violations were reported in the generators – general, pre-treatment, and recordkeeping categories.

WSP reviewed a BEA prepared by PM Environmental for the property in 2019. A total of 18 soil borings were drilled on the property to evaluate RECs associated with the current and historical uses of the property. Groundwater was typically encountered in soil borings drilled on the property at depths between two and four feet below the ground surface. Laboratory analytical results indicate that trimethylbenzene compounds were present in groundwater at concentrations exceeding the most restrictive residential cleanup criteria established by EGLE, making the site a Facility. The contamination associated with this facility appears to be restricted to the property and has not migrated off site or impacted the Project Area. This facility is therefore not considered to be a REC.

5.2.36 MDOT

The MDOT facility at 2136 Pine Grove Avenue in Port Huron, Michigan, is within the Project Area. The facility is listed in the RCRA NonGen/NLR database. RCRA non-generators do not presently generate hazardous waste. This site was formerly a generator of D001 ignitable waste, and no violations were reported. This facility does not appear to correspond to any structure currently in the Project Area and is mapped at the intersection of Pine Grove Avenue and Harker Street. This listing is likely the result of construction of bridge and highway work for the plaza expansion and may have been a temporary or prior building address used as an office by MDOT at the time. Based on the foregoing information, this facility is not considered to be a REC.

5.2.37 Michigan Department of State Police

The Michigan Department of State Police facility at 2510 10th Avenue in Port Huron, Michigan, is approximately 560 feet northeast of the Project area, northeast of the intersection of Church Street and 10th Avenue. The facility is a residential dwelling and is listed in the RCRA NonGen/NLR database. In 2009, this facility was a generator of D001 ignitable waste; the EDR report indicates the NAICS description was for "remediation services" likely indicating this was a cleanup of a drug house. Based on the foregoing information, it is believed that this facility is too distant to pose a threat to the Project Area, therefore, this facility is not considered to be a REC.

5.2.38 Former City Bottling Works

The city bottling works was formerly present at 2014 11th Avenue from at least 1946 through 1985. The facility was subsequently occupied by Sweeny Cleaning Services in the early to mid-1990s. It is unclear exactly what activities occurred in the bottling works; however, it is likely that machinery was used to sterilize, fill, cap, and package bottles for shipment. The bottling machinery would require periodic maintenance. The cleaning company was a facility that responded to off-site businesses or homes to do cleaning. While cleaning chemicals were likely stored at the facility, no cleaning was likely conducted on the property. No information exists to suggest that contamination exists on the property, and the activities conducted likely did not involve the widespread or regular use of quantities of chemicals. This facility is therefore not considered to be a REC.

5.2.39 Amoco Oil Co.

The Amoco Oil Co. facility at 124 Franklin Road in Port Huron, Michigan, was plotted by EDR as immediately northeast of the Project Area at the northeast corner of Church Street and Pine Grove Avenue, which corresponds to the CA Wood Auto property. The facility was listed in the UST database and had one 2,000-gallon UST that is listed as closed in place in 1975. WSP was unable to ascertain the location of this facility but believes that it is not located in proximity to the Project Area. This facility is therefore not considered to be a REC.

5.2.40 Marina

The Marina facility (a.k.a. Mitch's Landing) at 1913 Riverside Drive in Port Huron, Michigan, is immediately south of the Project Area on the east bank of the Black River south of I-94. The facility is listed in the AST and UST databases. According to information in the EDR report, this facility has a 6,000-gallon AST currently in use, and a 10,000-gallon gasoline/kerosene UST that was installed in 1976 and removed from the ground in 2012. No information is available regarding whether contamination exists on the property. The AST is situated approximately 200 feet south of the edge of the Project Area, and only 20 feet from the water's edge. Aboveground piping extends from the AST to the fuel dispenser on the dock southwest of the store. Groundwater, if

present, likely flows southwest to the adjacent Black River, and is unlikely to impact the Project Area. This facility is therefore not considered to be a REC.

5.2.41 Star Location #1325

The Star Location #1325 facility at 1839 Riverside Road in Port Huron, Michigan, is approximately 600 feet south of the Project Area. The facility is listed in the UST database. According to information in the EDR report, one 550-gallon gasoline UST and one 1,000-gallon gasoline UST were removed from the property in 1981. This facility is mapped at a residential dwelling, which is unlikely to be the correct location of the facility where the USTs were situated. Based upon the foregoing information, and since no known contamination is associated with this facility, this facility is not considered to be a REC.

5.2.42 Joe's Sinclair Service

The Joe's Sinclair Service facility at 1310 Lyon Street in Port Huron, Michigan is immediately southeast of the Project Area on the south side of Lyon Street between 10th Avenue and Pine Grove Avenue. This facility is listed in the HIST AUTO database as a gasoline station from 1969 through 1971. Historic Sanborn maps show that a gasoline station with two USTs was on the property in 1950. No additional information is available regarding whether contamination exists on the property, or whether groundwater is present and may flow northwest toward the Project Area. Gas station properties are often contaminated; however, contaminants typically are limited to an area of only up to a few hundred feet from the source. The direction of groundwater flow at the north end of the Project Area was to the south, which would carry contaminants from this facility away from the Project Area. Based upon the foregoing information, this facility is not considered to be a REC.

5.2.43 Pine Grove Corp.

The Pine Grove Corp. facility at 1643 Garfield Behind Cleaners 290 [sic] in Port Huron, Michigan, is approximately 550 feet north-northeast of the Project Area. The facility is listed in the UST database. According to information in the EDR report, one 2,000-gallon gasoline UST was installed on the property in 1993, and it was removed in 1998. No contamination was identified in connection with the UST at this facility. Based upon the foregoing information, this facility is not considered to be a REC.

5.2.44 Troy Dry Cleaners, Inc.

The Troy Dry Cleaners, Inc. facility (a.k.a. Troy Laundry Inc.) at 1629 Garfield Street in Port Huron, Michigan, is approximately 700 feet north-northeast of the Project Area. The facility is listed in the DRYCLEANERS, RCRA-VSQG, FINDS, and ECHO databases. The facility is a generator of D001 ignitable waste, and no violations have been identified. It is unclear whether contamination

exists at this property, but if so, the facility is believed to be too distant for the contaminants to migrate and impact the Project Area. This facility is therefore not considered to be a REC.

5.2.45 Kemp Printing

The Kemp Printing facility at 1722 Poplar Street in Port Huron, Michigan, is approximately 1,250 feet southeast of the Project Area. The site was listed in the RCRA-NonGen/NLR, FINDS, and ECHO databases. According to information in the EDR report, this facility was a small quantity generator of ignitable waste, and no violations were reported. Based upon the foregoing information, its distance from the Project Area, and since no known contamination is associated with this facility, this facility is not considered to be a REC.

5.2.46 MDOT Right-of-Way Former Davis

The MDOT Right-of-Way Former Davis facility at 819 State Street in Port Huron, Michigan, is approximately 1,600 feet east of the Project Area. The facility is listed in the LUST and INVENTORY databases. Groundwater, if present at this location, likely flows east to the nearby St. Clair River, and is unlikely to flow west to impact the Site. Based upon the foregoing information, this facility is not considered to be a REC.

5.2.47 City of Port Huron WTP

The City of Port Huron WTP facility (a.k.a. City of Port Huron WTP, City of Port Huron – Whipple St.) at 915 Whipple Street in Port Huron, Michigan, is approximately 1,650 feet southeast of the Project Area. The site is listed in the INVENTORY, LUST, UST and WDS databases. According to the EDR report, a release from the UST system on the property was reported in 1989, and another in January 1990. Both releases are listed as open. Two unregistered USTs were removed from the property in 1990. Groundwater, if present at this location, likely flows east to the nearby St. Clair River, and is unlikely to flow northwest to impact the Site. Based upon the foregoing information, this facility is not considered to be a REC.

5.2.48 Metalor Technologies USA Corporation

The Metalor Technologies USA Corporation facility at 1640 Thomas Street in Port Huron, Michigan, is approximately 1,740 feet south of the Project Area. The site was listed in the INVENTORY, BEA, and WDS databases. Groundwater, if present at this location, likely flows west to the nearby Black River, or southeast toward the St. Clair River, and is unlikely to flow north to impact the Site. Based upon the foregoing information, this facility is not considered to be a REC.

5.2.49 Thomas Edison Inn/Blue Water Convention Center

The Thomas Edison Inn/Blue Water Convention Center facility (a.k.a. Thomas Edison Inn & Contiguous Parcels) at 500 Thomas Edison Parkway in Port Huron, Michigan, is approximately 1,900 feet east of the Project Area. The site is listed in the BROWNFIELDS, FINDS, and BEA databases. According to the EDR report, the property was formerly a cement plant and use by the Grand Trunk Railway (including a roundhouse). The contaminants associated with the prior uses of the property are likely to be relatively immobile or will have limited migration. In addition, the direction of groundwater flow at this facility (if present) is likely to be east to the adjacent St. Clair River, which is away from the Project Area. Based upon the foregoing information and its distance from the Project Area, this facility is not considered to be a REC.

5.2.50 Speedway #8822

The Speedway #8822 facility (a.k.a. 2190 Water Street) at 2190 Water Street in Port Huron, Michigan, is approximately 1,600 feet southwest of the Project Area on the other side of the Black River. The site is listed in the INVENTORY, BEA, and AUL databases. No specific information was available regarding contamination at this facility. Based upon the facility's distance from the Project Area, and the presence of the Black River between the facility and the Project Area, this facility is not considered to be a REC.

5.2.51 Blue Water Fuel

The Blue Water Fuel facility at 2180 Water Street in Port Huron, Michigan, is approximately 1,860 feet southwest of the Project Area on the other side of the Black River. The site is listed in the LUST, UST, AUL, INVENTORY, BEA, Financial Assurance, and WDS databases. Based upon the facility's distance from the Project Area, and the presence of the Black River between the facility and the Project Area, this facility is not considered to be a REC.

5.2.52 Port Huron Hotels

The Port Huron Hotels facility at 2021-2025 Water Street in Port Huron, Michigan is approximately 1,690 feet southwest of the Project Area on the other side of the Black River. The facility is listed in the INVENTORY, BEA, and BROWNFIELDS databases. Based upon the facility's distance from the Project Area, and the presence of the Black River between the facility and the Project Area, this facility is not considered to be a REC.

5.2.53 Speedy Q Market #206

The Speedy Q Market #206 facility at 2020 Water Street in Port Huron, Michigan, is approximately 2,175 feet southwest of the Project Area on the other side of the Black River. The site is listed in the INVENTORY, Financial Assurance, LUST, UST, AUL, and WDS databases. Three releases were reported from the UST system on the property: one in 1991 which is listed as closed, one

J:\env\31000318.001\BWB PACS report.docx

in 2009 and one in 2011, both of which are listed as open. Based upon the facility's distance from the Project Area, and the presence of the Black River between the facility and the Project Area, this facility is not considered to be a REC.

5.2.54 E B Eddy Paper Inc.

The E B Eddy Paper Inc. facility at 1700 Washington Avenue in Port Huron, Michigan, is approximately 2,800 feet south of the Project Area. This property is listed in the DEL PART 201 and NPDES databases. Based upon the facility's distance from the Project Area, this facility is not considered to be a REC.

5.2.55 Henkel Corporation

The Henkel Corporation facility (a.k.a. Acheson Colloids Co.) at 1600 Washington Avenue in Port Huron, Michigan is approximately 2,600 feet south of the Project Area. The facility was listed in the LUST, UST, and PART 201, INVENTORY, AIRS, and WDS databases. According to information in the EDR report, contaminants at this facility include petroleum, coal products, and trichloroethylene. The address for this facility is a residential dwelling; therefore, it is likely not the actual location of the contaminated facility. WSP believes that the actual facility location is in the industrial area west of the dwelling's location and is still about a half mile south of the Project Area. Groundwater, if present at this location, likely flows west to the nearby Black River, or southeast toward the St. Clair River, and is unlikely to flow north to impact the Site. Based upon the foregoing information, this facility is not considered to be a REC.

5.2.56 Barbru Grocery

The Barbru Grocery facility (a.k.a. Light House Party Store) at 2738-40 Gratiot Avenue in Port Huron, Michigan, is approximately 2,700 feet northeast of the Project area. The site is listed in the INVENTORY, LUST, UST, and WDS databases. A release from the UST system on the property was reported in 1991 and another was reported in 2005; the release investigations are both currently listed as open. This facility is believed to be too distant from the Project Area and therefore is not considered to be a REC.

6.0 CONCLUSIONS

This report documents a PACS performed for the Blue Water Bridge (BWB) Plaza (the Project Area) for MDOT. A PACS was previously conducted in 2002 to inform the NEPA decision. The purpose of this PACs is to reevaluate and inform a decision for the NEPA reevaluation. The Project Area covers approximately 99 acres and is roughly bounded by I-94/I-69, Riverside Drive, Scott Avenue, and the Black River on the west, Riverview Street on the north, Pine Grove Avenue to Church Street to 10th Avenue on the east, and Scott Avenue and Lyon Street on the south.

The Project Area is situated in Port Huron, St. Clair County, Michigan as shown on Figure 1 in Appendix A.

The purpose of the PACS is to investigate parcels of property for known or potential environmental contamination that could affect the Project's design, cost, or schedule. The primary objectives in conducting the PACS are to determine: 1) whether any RECs exist in connection with the Project Area; 2) if a PSI is necessary to evaluate the RECs; and 3) to provide suggested mitigation for any issues.

The PACs evaluation included the following activities: 1) governmental database records search, with a review of supplemental state or local agency records to help clarify key information in the database search report, as appropriate; 2) site reconnaissance to help identify properties or uses that could potentially impact the Project Area as well as to verify the database findings; and 3) historical sources review (aerial photographs, Sanborn fire insurance maps, street directories, and topographic maps) to obtain information regarding the historical use of properties near or within the Project Area.

The current PACS identified 27 RECs both within and immediately adjacent to the Project Area as shown on Figure 2 in Appendix A. The list number of the RECs below correspond to the REC numbers illustrated on Figure 2. The following table summarizes the RECs:

- The Wilton's TV Appliance Repair facility at 2703 Pine Grove Avenue, immediately north
 of the Project Area is a UST facility. The UST was reportedly removed, but no information
 was available regarding whether any contamination existed on the property. Because this
 property is immediately adjacent to the Project Area, and groundwater flow in the area
 generally flows south, contaminants could have migrated and impacted the Project Area.
- 2. An instant oil change facility has been present at 2624 14th Avenue, immediately west of the north part of the Project Area since the late 1980s. Before that, the property was occupied by an auto body repair facility and a battery sales facility. No information is available regarding whether contamination exists on the property. Because this property is immediately adjacent to the Project Area, contaminants could extend onto or have migrated and impacted the Project Area.
- 3. The former Koehn's Texaco service station at 1719 Hancock Street was a former gas station during at least the 1970s and was situated immediately north and west of the Project Area. No information is available regarding whether the USTs associated with the former gas station were removed, or whether soil and/or groundwater contamination exists in connection with the facility. Groundwater on several nearby properties has been shown to flow to the south, which would allow contaminants to migrate and impact the Project Area.

1150

- 4. The former Star Location 1268 facility at 2601 13th Avenue is situated within the northern part of the Project Area. This is a LUST facility with an open investigation, and soil and groundwater contamination exists on the property.
- 5. The Speedway #8825 facility at 2619 and 2621 Pine Grove Avenue is immediately east of the Project Area. Contamination exists in connection with this facility that extends under Hancock Street, and groundwater flow at the facility has been shown to flow to the south toward the Project Area.
- The Speedway #7721 facility at 2610 Pine Grove Avenue is northeast of the Project Area. Soil and groundwater contamination associated with this facility exists and has migrated to the southwest toward the Project Area.
- 7. The BP gas station (former Amoco Oil) at 2539 Pine Grove Avenue is within the excluded area and in close proximity to the Project Area. Contamination exists on the property at concentrations exceeding unrestrictive regulatory criteria and may have migrated and impacted the Project Area.
- 8. The former Port Huron Towing business occupied 1700 Hancock Street, mostly within the excluded area between the northern part of the Project Area and the north-central part of the Project Area, from at least the mid-1950s through the mid-1970s. Aerial photographs show what appears to be an impound yard or a junkyard with many vehicles parked in it. The vehicles appear to have leaked fluids, contaminating the soil and groundwater. Construction of a sewer line through the area occupied by the former towing company encountered contaminated soil. The contamination may extend onto or have migrated and impacted the Project Area.
- 9. The Duty Free Americas facility at 2425 Pine Grove Avenue on the northern portion of the Project Area was formerly the location of an automobile manufacturing facility and machine shops with both aboveground and underground petroleum storage and probable solvent use. Soil and groundwater contamination likely exists in connection with the former manufacturing operation.
- 10. The former United 4006 Tulsa Oil facility at 2401 Pine Grove Avenue is situated on the northern part of the Project Area. It was a gas station from the early 1950s through the 1980s. Although the USTs were removed, no information is available regarding whether contamination is present in connection with the former gas station operation.
- 11. The former USA Station #315 facility at 2432 Pine Grove Avenue is on the northern part of the Project Area and is an open LUST facility. The property is contaminated with petroleum compounds, the extent of which has not been defined.

115D

- 12. The former Pete's Car Care facility at 2402 Pine Grove Avenue is an excluded property at the northeast corner of Pine Grove Avenue and Elmwood Street and is surrounded by the Project Area. The property is contaminated with petroleum compounds, the extent of which has not been defined, and could have migrated and impacted the Project Area.
- 13. The Detroit Edison Pine Grove Substation at 1508 Elmwood Street has been present on the Project Area since 1926. The electrical equipment within the substation may have leaked during the last 95 years, contaminating the soil and/or groundwater with transformer oil and other substances, including polychlorinated biphenyls (PCBs).
- 14. The ""MI Dept. of Transportation Blue Water Bridge" facility at 1410 Elmwood Street within the Project Area is listed in the LUST database and has had multiple releases reported. At least one of the release investigations is still listed as open, indicating that contamination exists on the Project Area.
- 15. The former Koppels Shell at 2327 Pine Grove Avenue was a gas station in the 1950s and early 1960s and was situated on the central portion of the Project Area under the existing bridge plaza. No information is available regarding whether the USTs were removed or whether soil or groundwater contamination exists. This area is currently under about 25 feet of fill.
- 16. The former Moser Coal Yard at 2201 Pine Grove Avenue was on the central portion of the Project Area during the 1950s and 1960s. Residual coal apparently remained on the property after this operation ceased. Coal residue contains heavy metals, and can contaminate soil underlying coal storage areas, particularly when stored on the ground. This area is currently under about 25 feet of fill.
- 17. The former Bradley's Citgo facility at 2307 Pine Grove Avenue was a gas station during the 1950s and 1960s and was situated on the central portion of the Project Area under the existing bridge plaza. No information is available regarding whether the USTs were removed or whether soil or groundwater contamination exists. This area is currently under about 25 feet of fill.
- 18. The former Pete's Marathon Car Care facility at 2308 Pine Grove Avenue was a gas station from the 1940s through the late 1970s and was situated on the central portion of the Project Area under the existing bridge plaza. The USTs were removed and some of the contaminated soil was excavated and disposed; however, residual contamination remains. The release investigation is currently listed as open. This area is currently under about 25 feet of fill.

- 19. The former London Farm Dairy facility at 2119 12th Avenue occupied the south-central part of the Project Area and is a LUST facility with an open investigation. Soil and groundwater contamination exists on the property. In addition, WSP observed a hydraulic hoist remaining in the ground at the location of the former garage building on the east part of the property.
- 20. The former Guizar's Auto Company at 2107-2111 Pine Grove Avenue was a gas station and auto repair facility situated on the southeast part of the Project Area from the 1940s through the 1960s. There is no information available regarding whether the USTs associated with the former gas station were removed or whether soil and/or groundwater contamination exists.
- 21. The former Ayotte Dugal B facility at 2108 Pine Grove Avenue was a gas station that operated immediately east of Pine Grove Avenue and north of (abandoned) Mansfield Street within the Project Area from the 1960s through the 1980s. No information is available regarding whether the USTs were removed or whether soil or groundwater contamination exists.
- 22. The former One Hour Cleaners facility at 2037 Pine Grove Avenue was situated on the southeast part of the Project Area. This facility was a gas station from about 1940 through the 1960s, and a dry cleaner from the late 1960s through 2001. Soil and groundwater contamination associated with either or both former businesses likely is present on the property.
- 23. The former Shell Port Huron #3 facility at 2014 Pine Grove Avenue was situated between Pine Grove Avenue and 10th Avenue on the southeast part of the Project Area was a gas station from the early 1970s through the late 1990s and is a LUST facility. The investigation is listed as open, and contamination exists on the property.
- 24. A former gas station was present at 2004 10th Avenue, immediately northeast of the southeast portion of the Project Area from the 1930s through 1950s. No information is available regarding whether the USTs were removed, or whether soil and/or groundwater contamination exists in connection with the former operation. Groundwater at a nearby facility was shown to flow to the west, which could allow contamination to migrate and impact the Project Area.
- 25. The property at 1413 Lyon Street and 1915 10th Avenue, situated within the southeast portion of the Project Area, were occupied by auto repair facilities and oil storage beginning in the late 1940s and lasting until the 1970s. Auto repair facilities often have contamination associated with them as a result of leaks, spills, drips, poor housekeeping, and/or improper waste disposal practices.



- 26. A gas station immediately southeast of the southeast corner of the Project Area has been at 1912-18 Pine Grove Avenue from 1959 through 2014, and a release was reported in 1991. High concentrations of soil and groundwater contaminants are present on the property, and contamination has migrated off the property onto the Project Area. An activity and use limitation (AUL) is filed with MDOT for contamination that remains in the Pine Grove Avenue right-of-way.
- 27. The property at 1310 Lyon Road is immediately south of the southeast part of the Project Area and operated as a gas station from the late 1940s through the early 1970s. Contamination may have migrated from this facility onto the adjacent Project Area.

Based on the information gathered as part of this PACS evaluation, review of the relevant data, and understanding of the planned activities, WSP recommends the following activities be completed:

- 1) Conduct Preliminary Site Investigation (PSI) testing activities to evaluate the above RECs for the presence or absence of contamination to serve as a basis for worker protection and contaminant material handling, management, and disposal.
- 2) The open LUST investigations for incidents within the Project Area should be brought to closure in accordance with Part 213 of Michigan's Natural Resources and Protection Act of 1994 (1994 PA 451 Part 213) so that proposed construction activities do not exacerbate contamination or impede investigatory or cleanup activities that need to be conducted.
- 3) The construction contract should include provisions to handle, manage, and dispose of contaminated waste in case unanticipated contamination is encountered during project construction activities.

7.0 REFERENCES

Professional Standards

40 CFR Part 312, Standards and Practices for All Appropriate Inquiries, 69 Fed. Reg. 52541, November 1, 2005.

"E 1527-13, Standard Practice for Environmental Site Assessments: Phase I Environmental Site Assessment Process," American Society of Testing and Materials, West Conshohocken, PA, 2013.

Geology References

Dorr, J.A. and Eschman, D.F., Geology of Michigan, University of Michigan Press, 1970.

J:\env\31000318.001\BWB PACS report.docx

Farrand, W.R. and Bell, D.L., *Quaternary Geology of Southern Michigan*, University of Michigan Department of Geological Sciences, 1982.

Grant, R.P. and Pringle, C.H., *Topographic Map of the Bedrock Surface of the Southern Peninsula of Michigan*, Miscellaneous Map Number 3585, Michigan Department of Natural Resources, Geological Survey Division, 1943.

Rheaume, S.J., *Hydrologic Provinces of Michigan*, U.S. Geological Survey Water Resources Investigation Report 91-4120, 1991.

United States Department of Agriculture – Natural Resources Conservation Service: USDA Online Soil Survey website: <u>http://websoilsurvey.nrcs.usda.gov/app/</u>.

Wilson, S. and Milstien, R.L., *Bedrock Geology of Southern Michigan*, Michigan Department of Natural Resources, Geological Survey Division, 1987.

State & Federal Database Report:

The EDR Radius Map™ Report with GeoCheck®, Blue Water Bridge Plaza Project, 1410 Elmwood Street, Port Huron, Michigan, 48060, Environmental Data Resources, Inc., Shelton, Connecticut, April 19, 2022.

Sanborn Map Report:

Certified Sanborn® *Map Report, Blue Water Bridge Plaza Project, 1410 Elmwood Street, Port Huron, Michigan, 48060,* Environmental Data Resources, Inc., Shelton, Connecticut, April 21, 2022, (1911, 1950, 1967).

Aerial Photographs:

The EDR USGS Aerial Photography Package, Blue Water Bridge Plaza Project, 1410 Elmwood Street, Port Huron, Michigan, 48060, Environmental Data Resources, Inc., Shelton, Connecticut, April 21, 2022 (1937, 1941, 1957, 1964, 1967, 1973, 1976, 1987, 1999, 2006, 2009, 2012, 2016).

Google Earth Pro website, <u>www.earth.google.com</u> (2019).

Topographic Maps:

The EDR Historical Topographic Map Report, Blue Water Bridge Plaza Project, 1410 Elmwood Street, Port Huron, Michigan, 48060, Environmental Data Resources, Inc., Shelton, Connecticut, April 19, 2022, (1939, 1949, 1952, 1961, 1968, 1973, 1976-1978, 1991, 2014, 2016, 2019).

Websites:

NRCS on-line soil surveys: <u>http://soils.usda.gov/survey/printed_surveys/</u>.

National Pipeline Mapping System: <u>https://www.npms.phmsa.dot.gov/default.aspx</u>

Street Directories

The EDR City Directory Abstract, Blue Water Bridge Plaza Project, 1410 Elmwood Street, Port Huron, Michigan, 48060, Environmental Data Resources, Inc., Shelton, Connecticut, April 26, 2022, (1930, 1933, 1963, 1966, 1970, 1975, 1980, 1985, 1992, 1995, 2000, 2005, 2010, 2014, 2017).

Polk's Port Huron, Michigan City Directory, (1930, 1936-37, 1940-41, 1946-47, 1950-51, 1953-54, 1965, 1970, 1975, 1980, 1985, 1989-90, 1995, 2000, 2005, 2010, 2015, 2020).

Prior Reports

Soil and Materials Engineers, Inc., and Wilbur Smith Associates, *Blue Water Bridge Plaza Study*, performed for The Michigan Department of Transportation, December 18, 2002, Revised August 13, 2003.

Personal Interviews and Contacts:

Mr. Dave Smith, MDOT, (810) 984-3131

usp

8.0 SIGNATURES OF ENVIRONMENTAL PROFESSIONALS

We declare that, to the best of our professional knowledge and belief, we meet the definition of Environmental Professional as defined in §312.10 of 40 CFR Part 312. We have the specific qualifications based on education, training, and experience to assess a property of the nature, history, and setting of the subject property.

adam W. Ikift

Adam W. Heft, CPG Senior Geologist

1 Hunter

David R. VanGoethem, P.E. Senior Environmental Engineer

wsp

9.0 GLOSSARY

This section of the report provides definitions of acronyms and special terms used in the report. It is not all inclusive.

AAI: All Appropriate Inquiry. An investigation into the historical use and possible presence of contamination on a property that is a necessary component for persons seeking to establish one of the three CERCLA defenses as part of conducting due diligence.

ACM: Asbestos Containing Material. This is a material that contains more than one percent of an asbestos mineral. These materials are only identified in WSP's reports if an asbestos survey was performed prior to, or in conjunction with, WSP's environmental assessment.

AST: Aboveground Storage Tank. Any aboveground storage container larger than a 55-gallon drum, either empty or full.

ASTM: American Society of Testing Materials. This is the organization that creates standards for materials and testing; in this case, the standard for environmental site assessments, which is also based on the U.S. EPA standards for all appropriate inquiry.

AUL: Activity and Use Limitation. A legal mechanism that imposes land use controls (such as an ordinance barring the installation of water wells in a municipal area) or engineering controls (such as a deed restriction limiting a property's use to commercial zoning).

BEA: Baseline Environmental Assessment. A process used in Michigan whereby the conditions of a property are established prior to purchase, occupancy, or foreclosure, and protects the new purchaser or lessee from liability associated with preexisting contamination on the property.

CERCLA: Comprehensive Environmental Response, Compensation, and Liability Act. Facilities regulated by this act are listed in the CERCLIS database.

CERCLIS: Comprehensive Environmental Response, Compensation, and Liability Information System. The CERCLIS database lists properties that are on or are proposed to be on the National Priorities List.

CFR: Code of Federal Regulations. The regulatory code developed by federal agencies pursuant to acts passed by the US Congress.

CREC: Controlled REC. A recognized environmental condition resulting from a past release of hazardous substances or petroleum products that has been addressed to the satisfaction of the

wsp

applicable regulatory authority, with hazardous substances or petroleum products allowed to remain in place subject to the implementation of required controls.

Data Failure: Data failure occurs when all of the standard historical sources that are reasonably ascertainable and likely to be useful have been reviewed and yet the historical research objectives have not been met.

Data Gap: A data gap is a lack or inability to obtain information required by the ASTM and AAI standards, in spite of good faith efforts to obtain the information.

De minimis: Conditions that generally do not present a material risk of harm to public health or the environment and that generally would not be the subject of an enforcement action if brought to the attention of appropriate governmental agencies.

Due Diligence: The care a reasonable person should take before entering into a transaction with another party.

EDR: Environmental Data Resources. This company owns the Sanborn Fire Insurance Map Company holdings, and provides the governmental records search used in WSP's reports.

EGLE: Michigan Department of Environment, Great Lakes, and Energy. The State of Michigan agency that oversees environmental issues. Formerly the MDEQ.

EGLE-RRD: Michigan Department of Environment, Great Lakes, and Energy – Remediation and Redevelopment Division.

Environmental Professional: An individual who, as defined in the standards for all appropriate inquiry, possess the education and experience requirements to conduct and/or oversee certain aspects of environmental site assessments.

EPA: The U.S. Environmental Protection Agency.

ESA: Environmental Site Assessment.

Good Faith Effort: According to the AAI standards, good faith effort is "the absence of any intention to seek an unfair advantage or to defraud another party; an honest and sincere intention to fulfill one's obligations in the conduct or transaction concerned."

Good Faith Effort: According to the AAI standards, good faith effort is "the absence of any intention to seek an unfair advantage or to defraud another party; an honest and sincere intention to fulfill one's obligations in the conduct or transaction concerned."

visp

HREC: Historic Recognized Environmental Condition. A past release of any hazardous substances or petroleum products that has occurred in connection with the property and has been addressed to the satisfaction of the applicable regulatory authority or meeting unrestricted use criteria without subjecting the property to any required controls. HRECs are not considered to be RECs.

LUST: Leaking Underground Storage Tank.

MDEQ: Michigan Department of Environmental Quality. The former name of the State of Michigan agency that oversees environmental issues. Currently EGLE.

NPL: National Priorities List. A list of contaminated properties whose cleanup is being overseen by the U.S. EPA.

PCB: Polychlorinated Biphenyls. A contaminant commonly found in old hydraulic equipment or electrical transformers.

RCRA: Resource Conservation and Recovery Act. The RCRA database includes selective information on facilities that generate, transport, store, treat and/or dispose of hazardous wastes.

REC: Recognized Environmental Condition. The presence or likely presence of any hazardous substances or petroleum products in, on, or at a property: (1) due to release to the environment; (2) under conditions indicative of a release to the environment; or (3) under conditions that pose a material threat of a future release to the environment. *De minimis* conditions are not recognized environmental conditions.

SHWS: State Hazardous Waste Sites. Properties included in the SHWS database have been identified by the State environmental regulatory agency as having been contaminated with hazardous wastes.

USC: U.S. Code. The full set of Laws passed by the U.S. Congress.

User: The individual or entity for which the Phase I environmental assessment has been prepared.

UST: Underground Storage Tank. Any buried storage container larger than a 55-gallon drum, either empty or full. Underground storage tanks do not include septic tanks.

APPENDIX A: FIGURES





LEGEND:

1

= Project Area boundary

A = Current occupant/use; refer to letter designation in above key

= Recognized Environmental Condition (REC) boundary and identification number

Blue Water Bridge Plaza Project 1410 Elmwood Street Port Huron, Michigan



Adaptedfrom 2019 Google Earth imagery Not to Scale FIGURE

APPENDIX B: ENVIRONMENTAL DATABASE SEARCH REPORT

Blue Water Bridge Plaza Project

1410 Elmwood Street Port Huron, MI 48060

Inquiry Number: 6947026.2s April 19, 2022

The EDR Radius Map[™] Report with GeoCheck[®]



6 Armstrong Road, 4th floor Shelton, CT 06484 Toll Free: 800.352.0050 www.edrnet.com

FORM-LBC-SPM

TABLE OF CONTENTS

SECTION

PAGE

Executive Summary	ES1
Overview Map	2
Detail Map	3
Map Findings Summary	4
Map Findings	8
Orphan Summary	265
Government Records Searched/Data Currency Tracking	GR-1

GEOCHECK ADDENDUM

Physical Setting Source Addendum	A-1
Physical Setting Source Summary	A-2
Physical Setting SSURGO Soil Map	A-5
Physical Setting Source Map	A-8
Physical Setting Source Map Findings	A-10
Physical Setting Source Records Searched	PSGR-1

Thank you for your business. Please contact EDR at 1-800-352-0050 with any questions or comments.

Disclaimer - Copyright and Trademark Notice

This Report contains certain information obtained from a variety of public and other sources reasonably available to Environmental Data Resources, Inc. It cannot be concluded from this Report that coverage information for the target and surrounding properties does not exist from other sources. NO WARRANTY EXPRESSED OR IMPLIED, IS MADE WHATSOEVER IN CONNECTION WITH THIS REPORT. ENVIRONMENTAL DATA RESOURCES, INC. SPECIFICALLY DISCLAIMS THE MAKING OF ANY SUCH WARRANTIES, INCLUDING WITHOUT LIMITATION, MERCHANTABILITY OR FITNESS FOR A PARTICULAR USE OR PURPOSE. ALL RISK IS ASSUMED BY THE USER. IN NO EVENT SHALL ENVIRONMENTAL DATA RESOURCES, INC. BE LIABLE TO ANYONE, WHETHER ARISING OUT OF ERRORS OR OMISSIONS, NEGLIGENCE, ACCIDENT OR ANY OTHER CAUSE, FOR ANY LOSS OF DAMAGE, INCLUDING, WITHOUT LIMITATION, SPECIAL, INCIDENTAL, CONSEQUENTIAL, OR EXEMPLARY DAMAGES. ANY LIABILITY ON THE PART OF ENVIRONMENTAL DATA RESOURCES, INC. IS STRICTLY LIMITED TO A REFUND OF THE AMOUNT PAID FOR THIS REPORT. Purchaser accepts this Report "AS IS". Any analyses, estimates, ratings, environmental risk levels or risk codes provided in this Report are provided for illustrative purposes only, and are not intended to provide, nor should they be interpreted as providing any facts regarding, or prediction or forecast of, any environmental risk for any property. Only a Phase I Environmental St Assessment performed by an environmental professional can provide information regarding the environmental risk for any property. Additionally, the information provided in this Report is not to be construed as legal advice.

Copyright 2020 by Environmental Data Resources, Inc. All rights reserved. Reproduction in any media or format, in whole or in part, of any report or map of Environmental Data Resources, Inc., or its affiliates, is prohibited without prior written permission.

EDR and its logos (including Sanborn and Sanborn Map) are trademarks of Environmental Data Resources, Inc. or its affiliates. All other trademarks used herein are the property of their respective owners.

A search of available environmental records was conducted by Environmental Data Resources, Inc (EDR). The report was designed to assist parties seeking to meet the search requirements of EPA's Standards and Practices for All Appropriate Inquiries (40 CFR Part 312), the ASTM Standard Practice for Environmental Site Assessments (E1527-21), the ASTM Standard Practice for Environmental Site Assessments for Forestland or Rural Property (E 2247-16), the ASTM Standard Practice for Limited Environmental Due Diligence: Transaction Screen Process (E 1528-14) or custom requirements developed for the evaluation of environmental risk associated with a parcel of real estate.

TARGET PROPERTY INFORMATION

ADDRESS

1410 ELMWOOD STREET PORT HURON, MI 48060

COORDINATES

Latitude (North):	42.9989590 - 42 59' 56.25"
Longitude (West):	82.4358570 - 82^ 26' 9.08''
Universal Tranverse Mercator:	Zone 17
UTM X (Meters):	382959.5
UTM Y (Meters):	4761484.5
Elevation:	601 ft. above sea level

USGS TOPOGRAPHIC MAP ASSOCIATED WITH TARGET PROPERTY

Target Property Map:	14450102 PORT HURON, MI
Version Date:	2019
North Map:	14457545 LAKEPORT, MI
Version Date:	2019

AERIAL PHOTOGRAPHY IN THIS REPORT

Portions of Photo from:	20140705
Source:	USDA

Target Property Address: 1410 ELMWOOD STREET PORT HURON, MI 48060

Click on Map ID to see full detail.

CIICK U					
MAP ID	SITE NAME	ADDRESS	DATABASE ACRONYMS	RELATIVE ELEVATION	DIST (ft. & mi.) DIRECTION
A1	MI DEPT/TRANSPORTATI	1410 ELMWOOD ST	RCRA-VSQG, FINDS, ECHO		TP
A2	BLUE WATER BRIDGE MA	1410 ELMWOOD ST.	MI BROWNFIELDS		ТР
A3	BLUE WATER BRIDGE MA	1410 ELMWOOD ST	MI RGA LUST		ТР
A4	BLUE WATER BRIDGE MA	1410 ELMWOOD ST	MI LUST, MI UST, MI INVENTORY, MI PART 201, MI		ТР
A5	MDOT- BLUE WATER BRI	1410 ELMWOOD ST.	MI RGA PART 201		ТР
B6	PETES CAR CARE	2402 PINE GROVE HWY	EDR Hist Auto	Lower	1 ft.
B7	DUTY FREE AMERICAS	2425 PINE GROVE AVE	MIUST	Lower	1 ft.
C8	PETES MARATHON CAR C	2308 PINE GROVE AVE	EDR Hist Auto	Lower	1 ft.
B9	UNITED 4006 TULSA OI	2401 PINE GROVE AVE	MIUST	Lower	1 ft.
D10	AMOCO OIL CO	2539 PINE GROVE AVE	RCRA NonGen / NLR, FINDS, ECHO	Lower	1 ft.
D11	DROUILLARDS STANDARD	2539 PINEGROVE	EDR Hist Auto	Lower	1 ft.
E12	ECOLAB	1720 HANCOCK STREET	RCRA-VSQG, FINDS, ECHO	Lower	1 ft.
D13	AMOCO OIL CO	124 FRANKLIN RD	MIUST	Lower	1 ft.
D14	SUNRISE STORE #56	2539 PINE GROVE AVE	MI LUST, MI UST, MI INVENTORY, MI Financial	Lower	1 ft.
B15	USA PETROLEUM CORPOR	2432 PINE GROVE AVE	EDR Hist Auto	Lower	1 ft.
B16	USA STATION #315	2432 PINE GROVE AVE	RCRA-VSQG, MI LUST, MI UST, MI INVENTORY, FINDS	, Lower	1 ft.
D17	CA WOOD AUTO CO	2516 PINE GROVE AVE	MI LUST, MI UST, MI INVENTORY, MI DEL PART 201, M	I Lower	1 ft.
D18	CAWOOD PONTIAC BUICK	2516 PINE GROVE AVE	RCRA-VSQG, FINDS, ECHO	Lower	1 ft.
C19	MDOT	2308 PINE GROVE AVE.	MI INVENTORY	Lower	1 ft.
F20	SHELL PORT HURON #3	2014 PINE GROVE AVE	MI LUST, MI UST	Lower	1 ft.
G21	FORMER LONDON FARM D	2119 12TH AVE	MI LUST, MI UST, MI INVENTORY, MI WDS	Lower	1 ft.
G22	RYDER TRANSPORTATION	2119 12TH AVE	RCRA NonGen / NLR, FINDS, ECHO	Lower	1 ft.
F23	SHELL OIL COMPANY	2014 PINE GROVE AVE	RCRA NonGen / NLR, FINDS, ECHO	Lower	1 ft.
F24	SHELL OIL COMPANY	2014 PINE GROVE AVE	MI INVENTORY, MI WDS	Lower	1 ft.
F25	DIMONS SHELL SVC	2014 PINE GROVE AVE	EDR Hist Auto	Lower	1 ft.
G26	LONDONS FARM DAIRY I	2119 12TH AVE	RCRA-VSQG	Lower	1 ft.
H27	AYOTTE DUGAL B	2108 PINE GROVE	EDR Hist Auto	Lower	1 ft.
H28	MI DEPT/TRANSPORTATI	2136 PINE GROVE AVE	RCRA NonGen / NLR	Lower	1 ft.
C29	BAKERS DOZEN/CAN AM	2308 PINE GROVE AVE	MI LUST, MI UST, MI INVENTORY	Lower	1 ft.
F30	ONE HOUR CLEANERS	2037 PINE GROVE AVE	EDR Hist Cleaner	Lower	1 ft.
F31	ONE HOUR MARTINIZING	2037 PINE GROVE AVE	MI DRYCLEANERS, MI WDS	Lower	1 ft.
F32	ONE HOUR MARTINIZING	2037 PINE GROVE AVE	RCRA NonGen / NLR, FINDS, ECHO	Lower	1 ft.
E33	STAR LOCATION 1268	2601 13TH AVE	MI INVENTORY	Lower	6, 0.001, NW
E34	BUFF'S AUTO WASH - 1	2601 THIRTEENTH AVE	MI INVENTORY	Lower	6, 0.001, NW
E35	STAR LOCATION 1268	2601 13TH AVE	MI LUST, MI UST	Lower	6, 0.001, NW
E36	KOEHNS TEXACO SERVIC	1719 HANCOCK	EDR Hist Auto	Lower	16, 0.003, NW
137	SPEEDWAY #8825	2621 PINE GROVE AVE	MI LUST, MI UST, MI Financial Assurance, MI WDS	Lower	44, 0.008, NW
138	TOTAL PETROLEUM INC	2621 PINE GROVE AVE	EDR Hist Auto	Lower	44, 0.008, NW
139	SPEEDWAY LLC	2621 PINE GROVE AVE	RCRA-VSQG	Lower	44, 0.008, NW

Target Property Address: 1410 ELMWOOD STREET PORT HURON, MI 48060

Click on Map ID to see full detail.

MAP ID	SITE NAME	ADDRESS	DATABASE ACRONYMS	RELATIVE ELEVATION	DIST (ft. & mi.) DIRECTION
140	SPEEDWAY #7721	2610 PINE GROVE AVE	MI LUST, MI UST, MI INVENTORY, MI AIRS, MI WDS	Lower	62, 0.012, NW
l41	MARATHON OIL	2610 PINE GROVE AVE	EDR Hist Auto	Lower	62, 0.012, NW
42	BLUE WATER TRANSIT	1520 HANCOCK ST	MIAST	Lower	227, 0.043, NNW
J43	MARINA	1913 RIVERSIDE DR	MIAST	Higher	321, 0.061, SW
J44	MITCH'S LANDING	1913 RIVERSIDE DR	MIUST	Higher	321, 0.061, SW
K45	CLARK OIL #635	1918 PINE GROVE AVEN	MIAUL	Lower	379, 0.072, SSE
K46	CLARK RETAIL ENTERPR	1912 PINE GROVE AVE	EDR Hist Auto	Lower	405, 0.077, SSE
K47	CLARK STATION #635 (1912 PINE GROVE AVEN	MI BEA	Lower	405, 0.077, SSE
K48	CLARK OIL CO	1912 PINE GROVE AVE	RCRA-VSQG, FINDS, ECHO	Lower	405, 0.077, SSE
K49	ADMIRAL PETROLEUM II	1912 PINE GROVE AVE	MI LUST, MI UST, MI AUL, MI INVENTORY, MI SPILLS,	. Lower	405, 0.077, SSE
50	MI DEPT/STATE POLICE	2510 10TH AVE	RCRA NonGen / NLR	Lower	410, 0.078, NNE
L51	3846113 CANADA INC	PINE GROVE & RIVERVI	RCRA NonGen / NLR	Lower	461, 0.087, NW
L52	WILTONS TV & APPLIAN	2703 PINE GROVE AVE	MIUST	Lower	468, 0.089, NW
L53	FAMILY DOLLAR STORES	2700 PINE GROVE AVE	RCRA-VSQG	Lower	473, 0.090, NW
K54	JOES SINCLAIR SERVIC	1310 LYON ST	EDR Hist Auto	Lower	519, 0.098, SSE
55	STAR LOCATION #1325	1839 RIVERSIDE DR	MIUST	Higher	653, 0.124, SW
L56	BEGIN TRANSPORT	2741 PINE GROVE AVE	RCRA NonGen / NLR	Lower	654, 0.124, NW
M57	PINE GROVE CORP	1643 GARFIELD BEHIND	MIUST	Lower	949, 0.180, NNW
M58	TROY DRY CLEANERS, I	1629 GARFIELD	MI DRYCLEANERS	Lower	958, 0.181, NNW
M59	TROY LAUNDRY INC	1629 GARFIELD RD	RCRA-VSQG, FINDS, ECHO	Lower	958, 0.181, NNW
60	2830-2866 PINE GROVE	2830-2866 PINE GROVE	MI INVENTORY, MI BEA	Lower	1085, 0.205, NW
61	KEMP PRINTING	1722 POPLAR ST	RCRA NonGen / NLR, FINDS, ECHO	Lower	1201, 0.227, SSE
62	SHELL PORT HURON # 2	2856 PINE GROVE AVE	MI LUST, MI UST, MI INVENTORY, MI Financial	Lower	1486, 0.281, NNW
63	MDOT RIGHT-OF-WAY FO	819 STATE ST	MI LUST, MI INVENTORY	Lower	1567, 0.297, East
N64	CITY OF PORT HURON W	915 WHIPPLE ST	MI INVENTORY, MI WDS	Lower	1576, 0.298, SSE
N65	CITY OF PORT HURON W	915 WHIPPLE ST	MI LUST, MI UST	Lower	1576, 0.298, SSE
N66	CITY OF PORT HURON -	915 WHIPPLE STREET	MI INVENTORY	Lower	1576, 0.298, SSE
67	METALOR TECHNOLOGIES	1640 THOMAS STREET	MI INVENTORY, MI BEA, MI WDS	Lower	1704, 0.323, SSW
O68	THOMAS EDISON INN/BL	500 THOMAS EDISON PA	US BROWNFIELDS, FINDS	Lower	2058, 0.390, SE
O 69	THOMAS EDISON INN &	500 THOMAS EDISON PA	MI BEA	Lower	2058, 0.390, SE
P70	2190 WATER STREET	2190 WATER STREET	MI INVENTORY, MI BEA	Higher	2202, 0.417, SW
P71	SPEEDWAY #8822	2190 WATER STREET	MIAUL	Higher	2202, 0.417, SW
P72	BLUEL WATER FUEL	2180 WATER ST	MI LUST, MI UST, MI AUL, MI INVENTORY, MI BEA, MI	. Higher	2262, 0.428, SW
Q73	2021-2025 WATER STRE	2021-2025 WATER STRE	MI INVENTORY, MI BEA	Lower	2506, 0.475, SW
R74	HENKEL CORPORATION	1600 WASHINGTON AVE	MI PART 201, MI INVENTORY, MI AIRS, MI WDS	Lower	2544, 0.482, South
R75	ACHESON COLLOIDS CO	1600 WASHINGTON AVEN	MI LUST, MI UST, WI MANIFEST	Lower	2544, 0.482, South
Q76	SPEEDY Q MARKET #206	2020 WATER ST	MI INVENTORY, MI Financial Assurance	Lower	2562, 0.485, SW
Q77	SPEEDY Q MARKET #206	2020 WATER ST	MI LUST, MI UST, MI AUL, MI WDS	Lower	2562, 0.485, SW
S78	BARBRU GROCERY	2738 GRATIOT	MIINVENTORY	Lower	2586, 0.490, NE

Target Property Address: 1410 ELMWOOD STREET PORT HURON, MI 48060

Click on Map ID to see full detail.

MAP

MAP ID	SITE NAME	ADDRESS	DATABASE ACRONYMS	RELATIVE ELEVATION	DIST (ft. & mi.) DIRECTION
S79	BARBRU GROCERY	2738 GRATIOT AVE	MILUST	Lower	2586, 0.490, NE
S8 0	LIGHT HOUSE PARTY ST	2740 GRATIOT AVE	MI LUST, MI UST, MI INVENTORY, MI WDS	Lower	2592, 0.491, NE
Q81	PORT HURON HOTELS	2021-2025 WATER STRE	US BROWNFIELDS	Lower	2598, 0.492, SW
82	E B EDDY PAPER INC	1700 WASHINGTON AVE	MI DEL PART 201, MI NPDES	Lower	2699, 0.511, South

TARGET PROPERTY SEARCH RESULTS

The target property was identified in the following records. For more information on this property see page 8 of the attached EDR Radius Map report:

Site	Database(s)	EPA ID
MI DEPT/TRANSPORTATI 1410 ELMWOOD ST	RCRA-VSQG EPA ID:: MID981954738	MID981954738
PORT HURON, MI 48060	FINDS Registry ID:: 110003625916	
	ECHO Registry ID: 110003625916	
BLUE WATER BRIDGE MA 1410 ELMWOOD ST. ST. CLAIR, MI	MI BROWNFIELDS Database: BROWNFIELDS, Date of Government Version: (Facility Id: 00020381	N/A 01/15/2016
BLUE WATER BRIDGE MA 1410 ELMWOOD ST PORT HURON, MI	MI RGA LUST Facility ID: 00020381 Facility ID: 0-020381 Facility ID: 20381	N/A
BLUE WATER BRIDGE MA 1410 ELMWOOD ST PORT HURON, MI 48060	MI LUST Release Status: Closed Release Status: Open Substance Release: Gasoline Substance Release: Unknown Facility Id: 00020381	N/A
	MI UST Database: UST, Date of Government Version: 10/01/2021 Tank Status: Removed from Ground Facility Type: CLOSED Facility Id: 00020381	
	MI INVENTORY Facility ID: 20381 Facility ID: 74000097	
	MI PART 201 Facility Status: Inactive - no actions taken to address conta Facility ID: 74000097	mination
	MI AIRS State Registration Id: N3587	
	MI WDS Site Id: MID981954738 WMD Id: 400562	
MDOT- BLUE WATER BRI 1410 ELMWOOD ST. PORT HURON, MI	MI RGA PART 201	N/A

Facility ID: 7400009 Facility ID: 74000097

DATABASES WITH NO MAPPED SITES

No mapped sites were found in EDR's search of available ("reasonably ascertainable ") government records either on the target property or within the search radius around the target property for the following databases:

STANDARD ENVIRONMENTAL RECORDS

Lists of Federal NPL (Superfund) sites

NPL	National Priority List
	Proposed National Priority List Sites
NPL LIENS	Federal Superfund Liens

Lists of Federal Delisted NPL sites

Delisted NPL..... National Priority List Deletions

Lists of Federal sites subject to CERCLA removals and CERCLA orders

FEDERAL FACILITY______ Federal Facility Site Information listing SEMS______ Superfund Enterprise Management System

Lists of Federal CERCLA sites with NFRAP

SEMS-ARCHIVE...... Superfund Enterprise Management System Archive

Lists of Federal RCRA facilities undergoing Corrective Action

CORRACTS..... Corrective Action Report

Lists of Federal RCRA TSD facilities

RCRA-TSDF..... RCRA - Treatment, Storage and Disposal

Lists of Federal RCRA generators

RCRA-LQG	RCRA - Large Quantity Generators

Federal institutional controls / engineering controls registries

LUCIS_____ Land Use Control Information System US ENG CONTROLS_____ Engineering Controls Sites List

US INST CONTROLS..... Institutional Controls Sites List

Federal ERNS list

ERNS..... Emergency Response Notification System

Lists of state- and tribal hazardous waste facilities

MI SHWS______ This state does not maintain a SHWS list. See the Federal CERCLIS list and Federal NPL list.

Lists of state and tribal landfills and solid waste disposal facilities

MI SWF/LF..... Solid Waste Facilities Database

Lists of state and tribal leaking storage tanks

INDIAN LUST..... Leaking Underground Storage Tanks on Indian Land

Lists of state and tribal registered storage tanks

FEMA UST...... Underground Storage Tank Listing INDIAN UST...... Underground Storage Tanks on Indian Land

Lists of state and tribal voluntary cleanup sites

INDIAN VCP...... Voluntary Cleanup Priority Listing

ADDITIONAL ENVIRONMENTAL RECORDS

Local Lists of Landfill / Solid Waste Disposal Sites

MI SWRCY	Recycling Facilities
MI HIST LF	Inactive Solid Waste Facilities
INDIAN ODI	Report on the Status of Open Dumps on Indian Lands
ODI	Open Dump Inventory
DEBRIS REGION 9	Torres Martinez Reservation Illegal Dump Site Locations
IHS OPEN DUMPS	Open Dumps on Indian Land

Local Lists of Hazardous waste / Contaminated Sites

US HIST CDL	Delisted National Clandestine Laboratory Register
MI CDL	Clandestine Drug Lab Listing
US CDL	National Clandestine Laboratory Register
MI PFAS	PFAS Contaminated Sites Listing

Local Land Records

MI LIENS	Lien List
LIENS 2	CERCLA Lien Information

Records of Emergency Release Reports

HMIRS..... Hazardous Materials Information Reporting System

Other Ascertainable Records

FUDS	Formerly Used Defense Sites
DOD	Department of Defense Sites
SCRD DRYCLEANERS	State Coalition for Remediation of Drycleaners Listing
US FIN ASSUR	Financial Assurance Information
EPA WATCH LIST	
2020 COR ACTION	2020 Corrective Action Program List
	_ Toxic Substances Control Act
	Toxic Chemical Release Inventory System
	Section 7 Tracking Systems
ROD	Records Of Decision
RMP	
RAATS	RCRA Administrative Action Tracking System
	Potentially Responsible Parties
	PCB Activity Database System
	Integrated Compliance Information System
FTTS	, FIFRA/ TSCA Tracking System - FIFRA (Federal Insecticide, Fungicide, & Rodenticide
	Act)/TSCA (Toxic Substances Control Act) Material Licensing Tracking System
MLTS	_ Material Licensing Tracking System
COAL ASH DOE	Steam-Electric Plant Operation Data
COAL ASH EPA	Coal Combustion Residues Surface Impoundments List
PCB TRANSFORMER	PCB Transformer Registration Database
RADINFO	Radiation Information Database
HIST FTTS	- FIFRA/TSCA Tracking System Administrative Case Listing
DOT OPS	Incident and Accident Data
	_ Superfund (CERCLA) Consent Decrees
INDIAN RESERV	
	Formerly Utilized Sites Remedial Action Program
UMTRA	Uranium Mill Tailings Sites
LEAD SMELTERS	Lead Smelter Sites
US AIRS	Aerometric Information Retrieval System Facility Subsystem
US MINES	. Mines Master Index File
ABANDONED MINES	
UXO	. Unexploded Ordnance Sites
DOCKET HWC	- Hazardous Waste Compliance Docket Listing
	EPA Fuels Program Registered Listing
MI ASBESTOS	
MI COAL ASH	Coal Ash Disposal Sites
MI LEAD	Lead Safe Housing Registry
	Underground Injection Wells Database
MINES MRDS	_ Mineral Resources Data System

EDR HIGH RISK HISTORICAL RECORDS

EDR Exclusive Records

EDR MGP..... EDR Proprietary Manufactured Gas Plants

EDR RECOVERED GOVERNMENT ARCHIVES

Exclusive Recovered Govt. Archives

MI RGA LF..... Recovered Government Archive Solid Waste Facilities List

SURROUNDING SITES: SEARCH RESULTS

Surrounding sites were identified in the following databases.

Elevations have been determined from the USGS Digital Elevation Model and should be evaluated on a relative (not an absolute) basis. Relative elevation information between sites of close proximity should be field verified. Sites with an elevation equal to or higher than the target property have been differentiated below from sites with an elevation lower than the target property. Page numbers and map identification numbers refer to the EDR Radius Map report where detailed data on individual sites can be reviewed.

Sites listed in **bold italics** are in multiple databases.

Unmappable (orphan) sites are not considered in the foregoing analysis.

STANDARD ENVIRONMENTAL RECORDS

Lists of Federal RCRA generators

RCRA-VSQG: RCRAInfo is EPA's comprehensive information system, providing access to data supporting the Resource Conservation and Recovery Act (RCRA) of 1976 and the Hazardous and Solid Waste Amendments (HSWA) of 1984. The database includes selective information on sites which generate, transport, store, treat and/or dispose of hazardous waste as defined by the Resource Conservation and Recovery Act (RCRA). Very small quantity generators (VSQGs) generate less than 100 kg of hazardous waste, or less than 1 kg of acutely hazardous waste per month.

A review of the RCRA-VSQG list, as provided by EDR, and dated 02/28/2022 has revealed that there are 8 RCRA-VSQG sites within approximately 0.25 miles of the target property.

Lower Elevation	Address	Direction / Distance	Map ID	Page
ECOLAB EPA ID:: MIK212631139	1720 HANCOCK STREET	0 - 1/8 (0.000 mi.)	E12	32
USA STATION #315 EPA ID:: MI0000992917	2432 PINE GROVE AVE	0 - 1/8 (0.000 mi.)	B16	44
CAWOOD PONTIAC BUICK EPA ID:: MID017324906	2516 PINE GROVE AVE	0 - 1/8 (0.000 mi.)	D18	56
LONDONS FARM DAIRY I EPA ID:: MID985612365	2119 12TH AVE	0 - 1/8 (0.000 mi.)	G26	93
SPEEDWAY LLC EPA ID:: MI0000008177	2621 PINE GROVE AVE	NW 0 - 1/8 (0.008 mi.)	139	127
CLARK OIL CO EPA ID:: MI0000198531	1912 PINE GROVE AVE	SSE 0 - 1/8 (0.077 mi.)	K48	144
FAMILY DOLLAR STORES EPA ID:: MIK464904412	2700 PINE GROVE AVE	NW 0 - 1/8 (0.090 mi.)	L53	164
TROY LAUNDRY INC EPA ID:: MID017329608	1629 GARFIELD RD	NNW 1/8 - 1/4 (0.181 mi.)	M59	174

Lists of state and tribal leaking storage tanks

MI LUST: The Leaking Underground Storage Tank Incident Reports contain an inventory of reported leaking underground storage tank incidents. The data come from the Department of Environmental Quality's Leaking Underground Storage Tank (LUST) Database.

A review of the MI LUST list, as provided by EDR, and dated 11/08/2021 has revealed that there are 18 MI LUST sites within approximately 0.5 miles of the target property.

Equal/Higher Elevation	Address	Direction / Distance	Map ID	Page
BLUEL WATER FUEL Release Status: Closed Release Status: Open Substance Release: Gasoline Substance Release: Gasoline,Gasolin Facility Id: 00010670	2180 WATER ST	SW 1/4 - 1/2 (0.428 mi.) soline,Gasoline,Diesel,Keroser	P72	218
Lower Elevation	Address	Direction / Distance	Map ID	Page
SUNRISE STORE #56 Release Status: Closed Facility Id: 00005750	2539 PINE GROVE AVE	0 - 1/8 (0.000 mi.)	D14	36
USA STATION #315 Release Status: Open Substance Release: Gasoline,Gasolir Facility Id: 00035934	2432 PINE GROVE AVE	0 - 1/8 (0.000 mi.)	B16	44
CA WOOD AUTO CO Release Status: Closed Substance Release: Unknown Facility Id: 00035342	2516 PINE GROVE AVE	0 - 1/8 (0.000 mi.)	D17	51
SHELL PORT HURON #3 Release Status: Open Substance Release: Gasoline Facility Id: 00010347	2014 PINE GROVE AVE	0 - 1/8 (0.000 mi.)	F20	74
FORMER LONDON FARM D Release Status: Closed Substance Release: Unknown Facility Id: 00034469	2119 12TH AVE	0 - 1/8 (0.000 mi.)	G21	81
BAKERS DOZEN/CAN AM Release Status: Open Facility Id: 00005027	2308 PINE GROVE AVE	0 - 1/8 (0.000 mi.)	C29	100
STAR LOCATION 1268 Release Status: Open Facility Id: 00010334	2601 13TH AVE	NW 0 - 1/8 (0.001 mi.)	E35	111
SPEEDWAY #8825 Release Status: Closed Substance Release: Unknown Facility Id: 00011591	2621 PINE GROVE AVE	NW 0 - 1/8 (0.008 mi.)	137	118
SPEEDWAY #7721 Release Status: Closed Facility Id: 00009624	2610 PINE GROVE AVE	NW 0 - 1/8 (0.012 mi.)	140	131
ADMIRAL PETROLEUM II	1912 PINE GROVE AVE	SSE 0 - 1/8 (0.077 mi.)	K49	149

Release Status: Closed Substance Release: Unknown Facility Id: 00012362				
SHELL PORT HURON # 2 Release Status: Open Substance Release: Unknown Facility Id: 00010345	2856 PINE GROVE AVE	NNW 1/4 - 1/2 (0.281 mi.)	62	182
MDOT RIGHT-OF-WAY FO Release Status: Open Substance Release: Unknown Facility Id: 50001820	819 STATE ST	E 1/4 - 1/2 (0.297 mi.)	63	190
CITY OF PORT HURON W Release Status: Open Facility Id: 50000530	915 WHIPPLE ST	SSE 1/4 - 1/2 (0.298 mi.)	N65	192
ACHESON COLLOIDS CO Release Status: Closed Substance Release: Other Substance Release: Unknown Facility Id: 00015246	1600 WASHINGTON AVEN	S 1/4 - 1/2 (0.482 mi.)	R75	231
SPEEDY Q MARKET #206 Release Status: Open Release Status: Closed Substance Release: Gasohol Substance Release: Diesel,Diesel Facility Id: 00005220	2020 WATER ST	SW 1/4 - 1/2 (0.485 mi.)	Q77	241
BARBRU GROCERY Release Status: Open Facility Id: 50000781	2738 GRATIOT AVE	NE 1/4 - 1/2 (0.490 mi.)	S79	249
LIGHT HOUSE PARTY ST Release Status: Open Substance Release: Unknown,Unknown Facility Id: 00041819	2740 GRATIOT AVE	NE 1/4 - 1/2 (0.491 mi.)	S80	250

Lists of state and tribal registered storage tanks

MI UST: The Underground Storage Tank database contains registered USTs. USTs are regulated under Subtitle I of the Resource Conservation and Recovery Act (RCRA). The data come from the Department of Environmental Quality's Michigan UST database.

A review of the MI UST list, as provided by EDR, has revealed that there are 17 MI UST sites within approximately 0.25 miles of the target property.

Equal/Higher Elevation	Address	Direction / Distance	Map ID	Page
MITCH'S LANDING	1913 RIVERSIDE DR	SW 0 - 1/8 (0.061 mi.)	J44	140
Database: UST, Date of Governme Tank Status: Removed from Groun Facility Type: CLOSED				
Facility Id: 00000878				
STAR LOCATION #1325 Database: UST 2, Date of Governm Database: UST, Date of Governme		SW 0 - 1/8 (0.124 mi.)	55	167

Tank Status: Removed from Ground Tank Status: Closed in Ground Facility ID: 00010332 Facility Type: CLOSED Facility Id: 00010332

Lower Elevation	Address	Direction / Distance	Map ID	Page
DUTY FREE AMERICAS Database: UST, Date of Government Ve Tank Status: Removed from Ground Facility Type: CLOSED Facility Id: 00035568	2425 PINE GROVE AVE ersion: 10/01/2021	0 - 1/8 (0.000 mi.)	B7	23
UNITED 4006 TULSA OI Database: UST, Date of Government Ve Tank Status: Removed from Ground Facility Type: CLOSED Facility Id: 00011866	2401 PINE GROVE AVE ersion: 10/01/2021	0 - 1/8 (0.000 mi.)	B9	24
AMOCO OIL CO Database: UST, Date of Government Ve Tank Status: Closed in Ground Facility Type: CLOSED Facility Id: 00021293	124 FRANKLIN RD ersion: 10/01/2021	0 - 1/8 (0.000 mi.)	D13	35
SUNRISE STORE #56 Database: UST, Date of Government Ve Tank Status: Removed from Ground Tank Status: Currently In Use Facility Type: ACTIVE Facility Id: 00005750	2539 PINE GROVE AVE ersion: 10/01/2021	0 - 1/8 (0.000 mi.)	D14	36
USA STATION #315 Database: UST, Date of Government Ve Tank Status: Removed from Ground Tank Status: Closed in Ground Facility Type: CLOSED Facility Id: 00035934	2432 PINE GROVE AVE ersion: 10/01/2021	0 - 1/8 (0.000 mi.)	B16	44
CA WOOD AUTO CO Database: UST, Date of Government Ve Tank Status: Removed from Ground Facility Type: CLOSED Facility Id: 00035342	2516 PINE GROVE AVE ersion: 10/01/2021	0 - 1/8 (0.000 mi.)	D17	51
SHELL PORT HURON #3 Database: UST 2, Date of Government of Database: UST, Date of Government Ve Tank Status: Currently In Use Tank Status: Removed from Ground Facility ID: 00010347 Facility Type: ACTIVE Facility Id: 00010347		0 - 1/8 (0.000 mi.)	F20	74
FORMER LONDON FARM D Database: UST, Date of Government Ve Tank Status: Removed from Ground Facility Type: CLOSED	2119 12TH AVE ersion: 10/01/2021	0 - 1/8 (0.000 mi.)	G21	81

Facility Id: 00034469				
BAKERS DOZEN/CAN AM Database: UST, Date of Government Ver Tank Status: Removed from Ground Facility Type: CLOSED Facility Id: 00005027	2308 PINE GROVE AVE ision: 10/01/2021	0 - 1/8 (0.000 mi.)	C29	100
STAR LOCATION 1268 Database: UST 2, Date of Government V Database: UST, Date of Government Ver Tank Status: Removed from Ground Facility ID: 00010334 Facility Type: CLOSED Facility Id: 00010334		NW 0 - 1/8 (0.001 mi.)	E35	111
SPEEDWAY #8825 Database: UST, Date of Government Ver Tank Status: Removed from Ground Tank Status: Currently In Use Facility Type: ACTIVE Facility Id: 00011591	2621 PINE GROVE AVE sion: 10/01/2021	NW 0 - 1/8 (0.008 mi.)	137	118
SPEEDWAY #7721 Database: UST, Date of Government Ver Tank Status: Removed from Ground Facility Type: CLOSED Facility Id: 00009624	2610 PINE GROVE AVE ision: 10/01/2021	NW 0 - 1/8 (0.012 mi.)	140	131
ADMIRAL PETROLEUM II Database: UST, Date of Government Ver Tank Status: Removed from Ground Tank Status: Currently In Use Facility Type: ACTIVE Facility Id: 00012362	1912 PINE GROVE AVE ision: 10/01/2021	SSE 0 - 1/8 (0.077 mi.)	K49	149
WILTONS TV & APPLIAN Database: UST, Date of Government Ver Tank Status: Removed from Ground Facility Type: CLOSED Facility Id: 00003415	2703 PINE GROVE AVE sion: 10/01/2021	NW 0 - 1/8 (0.089 mi.)	L52	163
PINE GROVE CORP Database: UST, Date of Government Ver Tank Status: Removed from Ground Facility Type: CLOSED Facility Id: 00009312	1643 GARFIELD BEHIND sion: 10/01/2021	NNW 1/8 - 1/4 (0.180 mi.)	M57	173

MI AST: The Aboveground Storage Tank database contains registered ASTs. The data come from the Department of Natural Resources' Michigan AST database.

A review of the MI AST list, as provided by EDR, and dated 11/10/2021 has revealed that there are 2 MI AST sites within approximately 0.25 miles of the target property.

Equal/Higher Elevation	Address	Direction / Distance	Map ID	Page
MARINA Facility Id: 91084842	1913 RIVERSIDE DR	SW 0 - 1/8 (0.061 mi.)	J43	140

Tank Status: Currently In Use

Lower Elevation	Address	Direction / Distance	Map ID	Page
BLUE WATER TRANSIT Facility Id: 93084038 Tank Status: Currently In Use	1520 HANCOCK ST	NNW 0 - 1/8 (0.043 mi.)	42	139

State and tribal institutional control / engineering control registries

MI AUL: A listing of sites with institutional and/or engineering controls in place.

A review of the MI AUL list, as provided by EDR, and dated 11/15/2021 has revealed that there are 5 MI AUL sites within approximately 0.5 miles of the target property.

Equal/Higher Elevation	Address	Direction / Distance	Map ID	Page
SPEEDWAY #8822 Facility ID: 00010670	2190 WATER STREET	SW 1/4 - 1/2 (0.417 mi.)	P71	217
BLUEL WATER FUEL Facility ID: 00010670	2180 WATER ST	SW 1/4 - 1/2 (0.428 mi.)	P72	218
Lower Elevation	Address	Direction / Distance	Map ID	Page
CLARK OIL #635 Facility ID: 00012362	1918 PINE GROVE AVEN	SSE 0 - 1/8 (0.072 mi.)	K45	141
ADMIRAL PETROLEUM II Facility ID: 00012362	1912 PINE GROVE AVE	SSE 0 - 1/8 (0.077 mi.)	K49	149
SPEEDY Q MARKET #206 Facility ID: 00005220	2020 WATER ST	SW 1/4 - 1/2 (0.485 mi.)	Q77	241

ADDITIONAL ENVIRONMENTAL RECORDS

Local Brownfield lists

US BROWNFIELDS: The EPA's listing of Brownfields properties from the Cleanups in My Community program, which provides information on Brownfields properties for which information is reported back to EPA, as well as areas served by Brownfields grant programs.

A review of the US BROWNFIELDS list, as provided by EDR, and dated 02/23/2022 has revealed that there are 2 US BROWNFIELDS sites within approximately 0.5 miles of the target property.

Lower Elevation	Address	Direction / Distance	Map ID	Page
THOMAS EDISON INN/BL ACRES property ID: 183521 Cleanup Completion Date: -	500 THOMAS EDISON PA	SE 1/4 - 1/2 (0.390 mi.)	O68	196
PORT HURON HOTELS	2021-2025 WATER STRE	SW 1/4 - 1/2 (0.492 mi.)	Q81	253

ACRES property ID: 183861 Cleanup Completion Date: -

Local Lists of Hazardous waste / Contaminated Sites

MI PART 201: A Part 201 Listed site is a location that has been evaluated and scored by the DEQ using the Part 201 scoring model. The location is or includes a "facility" as defined by Part 201, where there has been a release of a hazardous substance(s) in excess of the Part 201 residential criteria, and/or where corrective actions have not been completed under Part 201 to meet the applicable cleanup criteria for unrestricted residential use. The Part 201 List does not include all of the sites of contamination that are subject to regulation under Part 201 because owners are not required to inform the DEQ about the sites and can pursue cleanup independently. Sites of environmental contamination that are not known to DEQ are not on the list, nor are sites with releases that resulted in low environmental impact.

A review of the MI PART 201 list, as provided by EDR, and dated 10/01/2013 has revealed that there is 1 MI PART 201 site within approximately 1 mile of the target property.

Lower Elevation	Address	Direction / Distance	Map ID	Page
HENKEL CORPORATION	1600 WASHINGTON AVE	S 1/4 - 1/2 (0.482 mi.)	R74	229
Facility Status: Interim Response in pro-	gress			
Facility ID: 74000157				

MI INVENTORY: The Inventory of Facilities has three data sources: Facilities under Part 201, Environmental Remediation, of the Natural Resources and Environmental Protection Act, 1994 PA 451, as amended (NREPA) identified through state funded or private party response activities (Projects); Facilities under Part 213, Leaking Underground Storage Tanks of the NREPA; and Facilities identified through submittals of Baseline Environmental Assessments (BEA) submitted pursuant to Part 201 or Part 213 of the NREPA. The Part 201 Projects Inventory does not include all of the facilities that are subject to regulation under Part 201 because owners are not required to inform the Department of Environmental Quality (DEQ) about the facilities and can pursue cleanup independently. Facilities that are not known to DEQ are not on the Inventory, nor are locations with releases that resulted in low environmental impact. Part 213 facilities listed here may have more than one release: a list of releases for which corrective actions have been completed and list of releases for which corrective action has not been completed is located on the Leaking Underground Storage Tanks Site Search webpage. The DEQ may or may not have reviewed and concurred with the conclusion that the corrective actions described in a closure report meets criteria. A BEA is a document that new or prospective property owners/operations disclose to the DEQ identifying the property as a facility pursuant to Part 201 and Part 213. The Inventory of BEA Facilities overlaps in part with the Part 201 Projects facilities and Part 213 facilities. There may be more than one BEA for each facility.

A review of the MI INVENTORY list, as provided by EDR, and dated 01/19/2022 has revealed that there are 24 MI INVENTORY sites within approximately 0.5 miles of the target property.

Equal/Higher Elevation	Address	Direction / Distance	Map ID	Page
2190 WATER STREET Facility ID: 74500086	2190 WATER STREET	SW 1/4 - 1/2 (0.417 mi.)	P70	215
BLUEL WATER FUEL Facility ID: 10670	2180 WATER ST	SW 1/4 - 1/2 (0.428 mi.)	P72	218
Lower Elevation	Address	Direction / Distance	Map ID	Page
SUNRISE STORE #56	2539 PINE GROVE AVE	0 - 1/8 (0.000 mi.)	D14	36

Facility ID: 5750				
USA STATION #315 Facility ID: 35934	2432 PINE GROVE AVE	0 - 1/8 (0.000 mi.)	B16	44
CA WOOD AUTO CO Facility ID: 35342	2516 PINE GROVE AVE	0 - 1/8 (0.000 mi.)	D17	51
MDOT Facility ID: 74000095	2308 PINE GROVE AVE.	0 - 1/8 (0.000 mi.)	C19	73
FORMER LONDON FARM D Facility ID: 34469	2119 12TH AVE	0 - 1/8 (0.000 mi.)	G21	81
SHELL OIL COMPANY Facility ID: 10347	2014 PINE GROVE AVE	0 - 1/8 (0.000 mi.)	F24	92
BAKERS DOZEN/CAN AM Facility ID: 5027	2308 PINE GROVE AVE	0 - 1/8 (0.000 mi.)	C29	100
STAR LOCATION 1268 Facility ID: 10334	2601 13TH AVE	NW 0 - 1/8 (0.001 mi.)	E33	110
BUFF'S AUTO WASH - 1 Facility ID: 74000046	2601 THIRTEENTH AVE	NW 0 - 1/8 (0.001 mi.)	E34	110
SPEEDWAY #7721 Facility ID: 9624	2610 PINE GROVE AVE	NW 0 - 1/8 (0.012 mi.)	140	131
ADMIRAL PETROLEUM II Facility ID: 12362	1912 PINE GROVE AVE	SSE 0 - 1/8 (0.077 mi.)	K49	149
2830-2866 PINE GROVE Facility ID: 74500100	2830-2866 PINE GROVE	NW 1/8 - 1/4 (0.205 mi.)	60	178
SHELL PORT HURON # 2 Facility ID: 10345	2856 PINE GROVE AVE	NNW 1/4 - 1/2 (0.281 mi.)	62	182
<i>MDOT RIGHT-OF-WAY FO</i> Facility ID: 50001820	819 STATE ST	E 1/4 - 1/2 (0.297 mi.)	63	190
CITY OF PORT HURON W Facility ID: 50000530	915 WHIPPLE ST	SSE 1/4 - 1/2 (0.298 mi.)	N64	191
CITY OF PORT HURON - Facility ID: 74000055	915 WHIPPLE STREET	SSE 1/4 - 1/2 (0.298 mi.)	N66	194
METALOR TECHNOLOGIES Facility ID: 74500077	1640 THOMAS STREET	SSW 1/4 - 1/2 (0.323 mi.)	67	194
2021-2025 WATER STRE Facility ID: 74500081	2021-2025 WATER STRE	SW 1/4 - 1/2 (0.475 mi.)	Q73	228
HENKEL CORPORATION Facility ID: 74000157	1600 WASHINGTON AVE	S 1/4 - 1/2 (0.482 mi.)	R74	229
SPEEDY Q MARKET #206 Facility ID: 5220	2020 WATER ST	SW 1/4 - 1/2 (0.485 mi.)	Q76	241
BARBRU GROCERY Facility ID: 74000025	2738 GRATIOT	NE 1/4 - 1/2 (0.490 mi.)	S78	249
LIGHT HOUSE PARTY ST Facility ID: 41819	2740 GRATIOT AVE	NE 1/4 - 1/2 (0.491 mi.)	S80	250

MI DEL PART 201: A deleted site has been removed from the Part 201 List because information known to the DEQ at the time of the evaluation does not support inclusion on the Part 201 List. This designation is often applied to sites where changes in cleanup criteria resulted in a determination that the site no longer exceeds any applicable cleanup criterion. A delisted site has been removed from the Part 201 List because response actions have reduced the levels of contaminants to concentrations which meet or are below the criteria for unrestricted residential use.

A review of the MI DEL PART 201 list, as provided by EDR, and dated 08/01/2013 has revealed that there are 2 MI DEL PART 201 sites within approximately 1 mile of the target property.

Lower Elevation	Address	Direction / Distance	Map ID	Page
CA WOOD AUTO CO Facility Id: 74000049	2516 PINE GROVE AVE	0 - 1/8 (0.000 mi.)	D17	51
E B EDDY PAPER INC Facility Id: 74000064	1700 WASHINGTON AVE	S 1/2 - 1 (0.511 mi.)	82	263

Other Ascertainable Records

RCRA NonGen / NLR: RCRAInfo is EPA's comprehensive information system, providing access to data supporting the Resource Conservation and Recovery Act (RCRA) of 1976 and the Hazardous and Solid Waste Amendments (HSWA) of 1984. The database includes selective information on sites which generate, transport, store, treat and/or dispose of hazardous waste as defined by the Resource Conservation and Recovery Act (RCRA). Non-Generators do not presently generate hazardous waste.

A review of the RCRA NonGen / NLR list, as provided by EDR, and dated 02/28/2022 has revealed that there are 9 RCRA NonGen / NLR sites within approximately 0.25 miles of the target property.

Lower Elevation	Address	Direction / Distance	Map ID	Page
AMOCO OIL CO EPA ID:: MID985608249	2539 PINE GROVE AVE	0 - 1/8 (0.000 mi.)	D10	27
RYDER TRANSPORTATION EPA ID:: MIK649428570	2119 12TH AVE	0 - 1/8 (0.000 mi.)	G22	84
SHELL OIL COMPANY EPA ID:: MID985652890	2014 PINE GROVE AVE	0 - 1/8 (0.000 mi.)	F23	89
MI DEPT/TRANSPORTATI EPA ID:: MID020102505	2136 PINE GROVE AVE	0 - 1/8 (0.000 mi.)	H28	96
ONE HOUR MARTINIZING EPA ID:: MID981796535	2037 PINE GROVE AVE	0 - 1/8 (0.000 mi.)	F32	106
MI DEPT/STATE POLICE EPA ID:: MIK265335687	2510 10TH AVE	NNE 0 - 1/8 (0.078 mi.)	50	157
3846113 CANADA INC EPA ID:: MIK263234445	PINE GROVE & RIVERVI	NW 0 - 1/8 (0.087 mi.)	L51	159
BEGIN TRANSPORT EPA ID:: MIK991873837	2741 PINE GROVE AVE	NW 0 - 1/8 (0.124 mi.)	L56	170
KEMP PRINTING EPA ID:: MIR000019455	1722 POPLAR ST	SSE 1/8 - 1/4 (0.227 mi.)	61	179

MI BEA: A BEA is a document that new or prospective property owners/operations disclose to the DEQ identifying the property as a facility pursuant to Part 201 and Part 213. The Inventory of BEA Facilities overlaps in part with the Part 201 Projects facilities and Part 213 facilities. There may be more than one BEA for each facility.

A review of the MI BEA list, as provided by EDR, and dated 04/04/2022 has revealed that there are 9 MI BEA sites within approximately 0.5 miles of the target property.

Equal/Higher Elevation	Address	Direction / Distance	Map ID	Page
2190 WATER STREET	2190 WATER STREET	SW 1/4 - 1/2 (0.417 mi.)	P70	215
BLUEL WATER FUEL	2180 WATER ST	SW 1/4 - 1/2 (0.428 mi.)	P72	218
Lower Elevation	Address	Direction / Distance	Map ID	Page
CA WOOD AUTO CO	2516 PINE GROVE AVE	0 - 1/8 (0.000 mi.)	D17	51
CLARK STATION #635 (1912 PINE GROVE AVEN	SSE 0 - 1/8 (0.077 mi.)	K47	143
ADMIRAL PETROLEUM II	1912 PINE GROVE AVE	SSE 0 - 1/8 (0.077 mi.)	K49	149
2830-2866 PINE GROVE	2830-2866 PINE GROVE	NW 1/8 - 1/4 (0.205 mi.)	60	178
METALOR TECHNOLOGIES	1640 THOMAS STREET	SSW 1/4 - 1/2 (0.323 mi.)	67	194
THOMAS EDISON INN &	500 THOMAS EDISON PA	SE 1/4 - 1/2 (0.390 mi.)	O69	215
2021-2025 WATER STRE	2021-2025 WATER STRE	SW 1/4 - 1/2 (0.475 mi.)	Q73	228

MI DRYCLEANERS: A listing of drycleaning facilities in Michigan.

A review of the MI DRYCLEANERS list, as provided by EDR, and dated 11/09/2021 has revealed that there are 2 MI DRYCLEANERS sites within approximately 0.25 miles of the target property.

Lower Elevation	Address	Direction / Distance	Map ID	Page
ONE HOUR MARTINIZING Establishment#: 7400004 Establishment#: 7400008	2037 PINE GROVE AVE	0 - 1/8 (0.000 mi.)	F31	105
TROY DRY CLEANERS, I Establishment#: 7400003	1629 GARFIELD	NNW 1/8 - 1/4 (0.181 mi.)	M58	173

EDR HIGH RISK HISTORICAL RECORDS

EDR Exclusive Records

EDR Hist Auto: EDR has searched selected national collections of business directories and has collected listings of potential gas station/filling station/service station sites that were available to EDR researchers. EDR's review was limited to those categories of sources that might, in EDR's opinion, include gas station/filling station/service station establishments. The categories reviewed included, but were not limited to gas, gas station, gasoline station, filling station, auto, automobile repair, auto service station, service station, etc. This database falls within a category of information EDR classifies as "High Risk Historical Records", or HRHR. EDR's HRHR effort presents unique and sometimes proprietary data about past sites and operations that typically create environmental concerns, but may not show up in current government records searches.

A review of the EDR Hist Auto list, as provided by EDR, has revealed that there are 11 EDR Hist Auto

sites within approximately 0.125 miles of the target property.

Lower Elevation	Address	Direction / Distance	Map ID	Page
PETES CAR CARE	2402 PINE GROVE HWY	0 - 1/8 (0.000 mi.)	B6	23
PETES MARATHON CAR C	2308 PINE GROVE AVE	0 - 1/8 (0.000 mi.)	C8	24
DROUILLARDS STANDARD	2539 PINEGROVE	0 - 1/8 (0.000 mi.)	D11	32
USA PETROLEUM CORPOR	2432 PINE GROVE AVE	0 - 1/8 (0.000 mi.)	B15	43
DIMONS SHELL SVC	2014 PINE GROVE AVE	0 - 1/8 (0.000 mi.)	F25	93
AYOTTE DUGAL B	2108 PINE GROVE	0 - 1/8 (0.000 mi.)	H27	96
KOEHNS TEXACO SERVIC	1719 HANCOCK	NW 0 - 1/8 (0.003 mi.)	E36	117
TOTAL PETROLEUM INC	2621 PINE GROVE AVE	NW 0 - 1/8 (0.008 mi.)	138	127
MARATHON OIL	2610 PINE GROVE AVE	NW 0 - 1/8 (0.012 mi.)	l41	139
CLARK RETAIL ENTERPR	1912 PINE GROVE AVE	SSE 0 - 1/8 (0.077 mi.)	K46	142
JOES SINCLAIR SERVIC	1310 LYON ST	SSE 0 - 1/8 (0.098 mi.)	K54	167

EDR Hist Cleaner: EDR has searched selected national collections of business directories and has collected listings of potential dry cleaner sites that were available to EDR researchers. EDR's review was limited to those categories of sources that might, in EDR's opinion, include dry cleaning establishments. The categories reviewed included, but were not limited to dry cleaners, cleaners, laundry, laundromat, cleaning/laundry, wash & dry etc. This database falls within a category of information EDR classifies as "High Risk Historical Records", or HRHR. EDR's HRHR effort presents unique and sometimes proprietary data about past sites and operations that typically create environmental concerns, but may not show up in current government records searches.

A review of the EDR Hist Cleaner list, as provided by EDR, has revealed that there is 1 EDR Hist Cleaner site within approximately 0.125 miles of the target property.

Lower Elevation	Address	Direction / Distance	Map ID	Page
ONE HOUR CLEANERS	2037 PINE GROVE AVE	0 - 1/8 (0.000 mi.)	F30	105

MI CDL MI CDL

ECHO

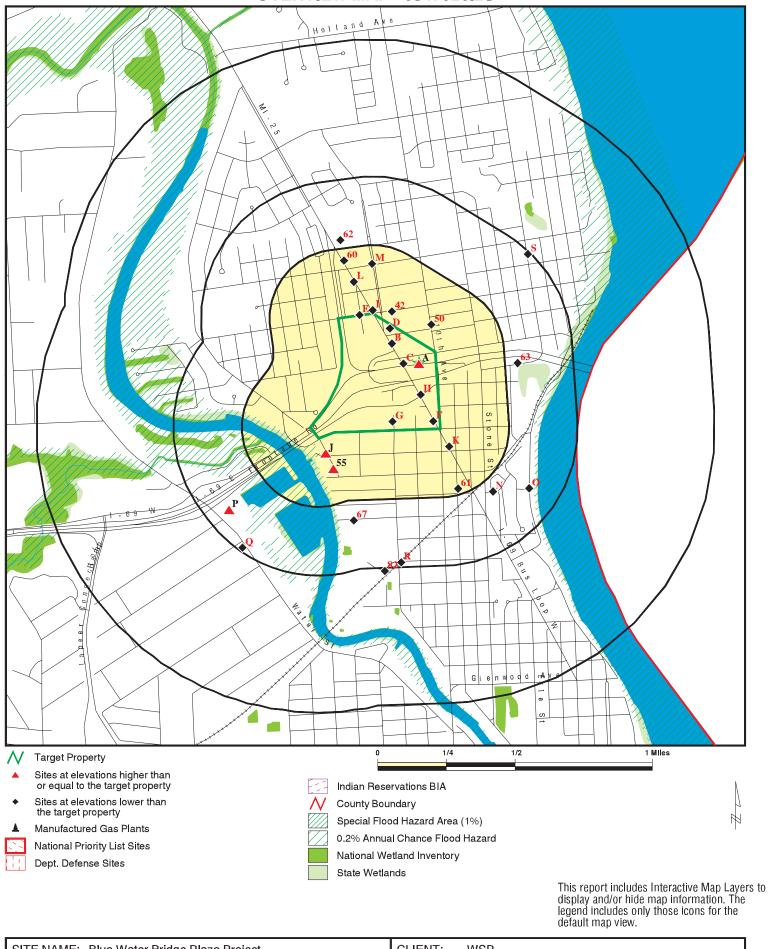
Due to poor or inadequate address information, the following sites were not mapped. Count: 26 records.

Site Name	Database(s)
MICHIGAN DEPT TRANSPORTATION BLUE MICHIGAN DEPT TRANSPORTATION BLUE	MI WDS RCRA-VSQG
MICHIGAN DEPT TRANSPORTATION BLUE	FINDS
	MI CDL
	MICDL
	MICDL
	MI CDL
	MICDL

MICHIGAN DEPT TRANSPORTATION BLUE

TC6947026.2s EXECUTIVE SUMMARY 20

OVERVIEW MAP - 6947026.2S

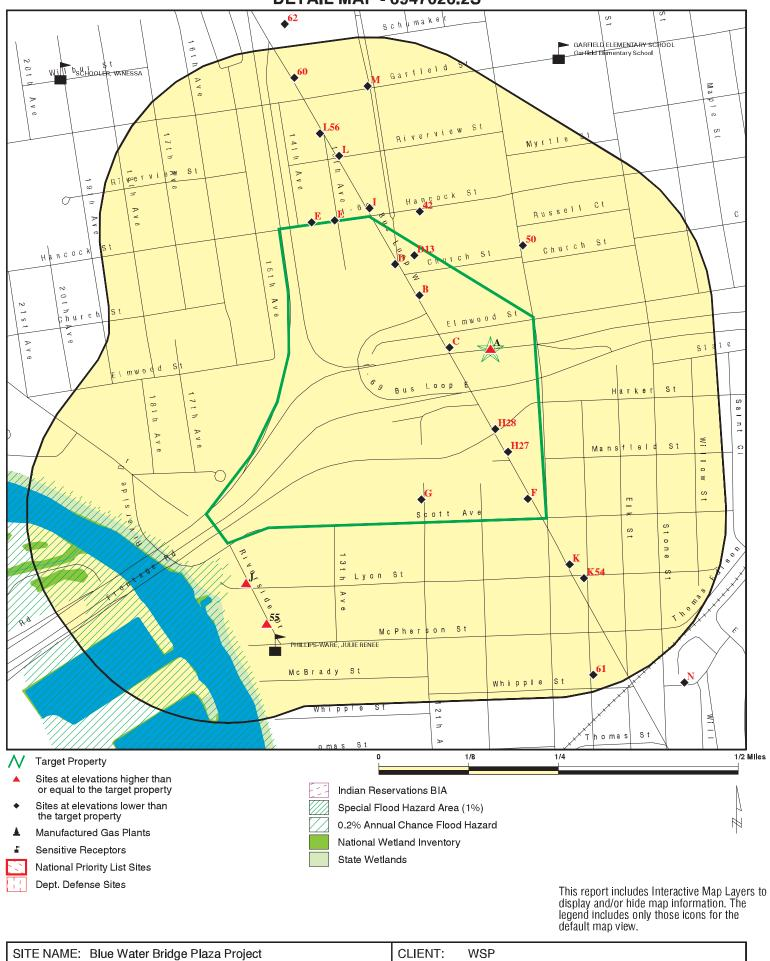


		CLIEN
ADDRESS:		CONT
LAT/LONG:	42.998959 / 82.435857	DATE

CLIENT: WSP CONTACT: Adam Heft NQUIRY #: 6947026.2s DATE: April 19, 2022 4:40 pm

Copyright © 2022 EDR, Inc. © 2015 TomTom Rel. 2015.

DETAIL MAP - 6947026.2S



Blue Water Bridge Plaza Project
1410 Elmwood Štreet
Port Huron MI 48060
42.998959 / 82.435857

CLIENT: WSP CONTACT: Adam Heft INQUIRY #: 6947026.2s DATE: April 19, 2022 4:40 pm

Copyright © 2022 EDR, Inc. © 2015 TomTom Rel. 2015.

Database	Search Distance (Miles)	Target Property	< 1/8	1/8 - 1/4	1/4 - 1/2	1/2 - 1	> 1	Total Plotted
STANDARD ENVIRONMEN	TAL RECORDS							
Lists of Federal NPL (Su	perfund) site	S						
NPL Proposed NPL NPL LIENS	1.000 1.000 1.000		0 0 0	0 0 0	0 0 0	0 0 0	NR NR NR	0 0 0
Lists of Federal Delisted	NPL sites							
Delisted NPL	1.000		0	0	0	0	NR	0
Lists of Federal sites su CERCLA removals and		rs						
FEDERAL FACILITY SEMS	0.500 0.500		0 0	0 0	0 0	NR NR	NR NR	0 0
Lists of Federal CERCL	A sites with N	FRAP						
SEMS-ARCHIVE	0.500		0	0	0	NR	NR	0
Lists of Federal RCRA for undergoing Corrective J								
CORRACTS	1.000		0	0	0	0	NR	0
Lists of Federal RCRA 1	SD facilities							
RCRA-TSDF	0.500		0	0	0	NR	NR	0
Lists of Federal RCRA g	enerators							
RCRA-LQG RCRA-SQG RCRA-VSQG	0.250 0.250 0.250	1	0 0 7	0 0 1	NR NR NR	NR NR NR	NR NR NR	0 0 9
Federal institutional con engineering controls re								
LUCIS US ENG CONTROLS US INST CONTROLS	0.500 0.500 0.500		0 0 0	0 0 0	0 0 0	NR NR NR	NR NR NR	0 0 0
Federal ERNS list								
ERNS	TP		NR	NR	NR	NR	NR	0
Lists of state- and tribal hazardous waste faciliti								
MI SHWS	1.000		0	0	0	0	NR	0
Lists of state and tribal landfills and solid waste disposal facilities								
MI SWF/LF	0.500		0	0	0	NR	NR	0
Lists of state and tribal	leaking storag	je tanks						
MI LUST	0.500	1	10	0	8	NR	NR	19

Database	Search Distance (Miles)	Target Property	< 1/8	1/8 - 1/4	1/4 - 1/2	1/2 - 1	> 1	Total Plotted
INDIAN LUST	0.500		0	0	0	NR	NR	0
Lists of state and tribal	registered sto	orage tanks						
FEMA UST MI UST MI AST INDIAN UST	0.250 0.250 0.250 0.250	1	0 16 2 0	0 1 0 0	NR NR NR NR	NR NR NR NR	NR NR NR NR	0 18 2 0
State and tribal instituti control / engineering co		s						
MIAUL	0.500		2	0	3	NR	NR	5
Lists of state and tribal	voluntary clea	anup sites						
INDIAN VCP	0.500		0	0	0	NR	NR	0
Lists of state and tribal	brownfield sit	tes						
MI BROWNFIELDS	0.500	1	0	0	0	NR	NR	1
ADDITIONAL ENVIRONME	NTAL RECORD	<u>s</u>						
Local Brownfield lists								
US BROWNFIELDS	0.500		0	0	2	NR	NR	2
Local Lists of Landfill / Waste Disposal Sites	Solid							
MI SWRCY MI HIST LF INDIAN ODI ODI DEBRIS REGION 9 IHS OPEN DUMPS	0.500 0.500 0.500 0.500 0.500 0.500		0 0 0 0 0	0 0 0 0 0	0 0 0 0 0	NR NR NR NR NR NR	NR NR NR NR NR	0 0 0 0 0
Local Lists of Hazardou Contaminated Sites	is waste /							
US HIST CDL MI PART 201 MI INVENTORY MI CDL MI DEL PART 201 US CDL MI PFAS	TP 1.000 0.500 TP 1.000 TP 0.500	1 1	NR 0 11 NR 1 NR 0	NR 0 1 NR 0 NR 0	NR 1 12 NR 0 NR 0	NR 0 NR NR 1 NR NR	NR NR NR NR NR NR	0 25 0 2 0 0
Local Land Records								
MI LIENS LIENS 2	TP TP		NR NR	NR NR	NR NR	NR NR	NR NR	0 0
Records of Emergency	Records of Emergency Release Reports							
HMIRS MI SPILLS	TP TP		NR NR	NR NR	NR NR	NR NR	NR NR	0 0
Other Ascertainable Records								
RCRA NonGen / NLR	0.250		8	1	NR	NR	NR	9

Database	Search Distance (Miles)	Target Property	< 1/8	1/8 - 1/4	1/4 - 1/2	1/2 - 1	> 1	Total Plotted
FUDS	1.000		0	0	0	0	NR	0
DOD	1.000		Õ	Õ	Õ	Õ	NR	Õ
SCRD DRYCLEANERS	0.500		0	0	0	NR	NR	0
US FIN ASSUR	TP		NR	NR	NR	NR	NR	0
EPA WATCH LIST	TP		NR	NR	NR	NR	NR	0
2020 COR ACTION	0.250		0	0	NR	NR	NR	0
TSCA	TP		NR	NR	NR	NR	NR	0
TRIS	TP		NR	NR	NR	NR	NR	0
SSTS ROD	TP 1.000		NR 0	NR 0	NR 0	NR 0	NR NR	0 0
RMP	TP		NR	NR	0 NR	NR	NR	0
RAATS	TP		NR	NR	NR	NR	NR	0
PRP	TP		NR	NR	NR	NR	NR	õ
PADS	TP		NR	NR	NR	NR	NR	Õ
ICIS	TP		NR	NR	NR	NR	NR	0
FTTS	TP		NR	NR	NR	NR	NR	0
MLTS	TP		NR	NR	NR	NR	NR	0
COAL ASH DOE	TP		NR	NR	NR	NR	NR	0
COAL ASH EPA	0.500		0	0	0	NR	NR	0
PCB TRANSFORMER	TP TP		NR NR	NR	NR	NR	NR	0
RADINFO HIST FTTS	TP		NR	NR NR	NR NR	NR NR	NR NR	0 0
DOT OPS	TP		NR	NR	NR	NR	NR	0
CONSENT	1.000		0	0	0	0	NR	Ő
INDIAN RESERV	1.000		Õ	Õ	Õ	Õ	NR	Õ
FUSRAP	1.000		0	0	0	0	NR	0
UMTRA	0.500		0	0	0	NR	NR	0
LEAD SMELTERS	TP		NR	NR	NR	NR	NR	0
USAIRS	TP		NR	NR	NR	NR	NR	0
	0.250		0	0	NR	NR	NR	0
ABANDONED MINES FINDS	0.250 TP	1	0 NR	0 NR	NR NR	NR NR	NR NR	0 1
ECHO	TP	1	NR	NR	NR	NR	NR	1
UXO	1.000	•	0	0	0	0	NR	0
DOCKET HWC	TP		NŘ	NR	NR	NR	NR	Õ
FUELS PROGRAM	0.250		0	0	NR	NR	NR	0
MIAIRS	TP	1	NR	NR	NR	NR	NR	1
MI ASBESTOS	TP		NR	NR	NR	NR	NR	0
MIBEA	0.500		3	1	5	NR	NR	9
	0.500		0	0	0	NR	NR	0
MI DRYCLEANERS MI Financial Assurance	0.250 TP		1 NR	1 NR	NR NR	NR NR	NR NR	2 0
MI LEAD	TP		NR	NR	NR	NR	NR	0
WIMANIFEST	0.250		0	0	NR	NR	NR	Ö
MINPDES	TP		NR	NR	NR	NR	NR	Õ
MIUIC	TP		NR	NR	NR	NR	NR	0
MI WDS	TP	1	NR	NR	NR	NR	NR	1
MINES MRDS	TP		NR	NR	NR	NR	NR	0
EDR HIGH RISK HISTORICAL RECORDS								
EDR Exclusive Records								
EDR MGP	1.000		0	0	0	0	NR	0
	1.000		0	U	U	U		0

Database	Search Distance (Miles)	Target Property	< 1/8	1/8 - 1/4	1/4 - 1/2	1/2 - 1	> 1	Total Plotted
EDR Hist Auto EDR Hist Cleaner	0.125 0.125		11 1	NR NR	NR NR	NR NR	NR NR	11 1
EDR RECOVERED GOVERN	IMENT ARCHIV	ES						
Exclusive Recovered Go	vt. Archives							
MI RGA PART 201 MI RGA LF MI RGA LUST	TP TP TP	1 1	NR NR NR	NR NR NR	NR NR NR	NR NR NR	NR NR NR	1 0 1
- Totals		12	73	6	31	1	0	123

NOTES:

TP = Target Property

NR = Not Requested at this Search Distance

Sites may be listed in more than one database

Direction Distance Elevation Site Elevation Site Elevation Site Elevation Site Elevation Site Elevation Site Sit	Map ID	MAP FINDINGS	
Target 1140 ELMWOOD ST FIDS MIDBe1954738 Property FORT HURON, MI 48660 ECHO Stet of 5 in cluster A ECHO Actual: RCRA-VSQG: 20181031 Boil T. RCRA-VSQG: 1410 ELMWOOD ST Handler Address: MIDBe1954784 1410 ELMWOOD ST Handler Address: MIDBe1954738 1410 ELMWOOD ST Handler Charles: MIDBe1954738 1410 ELMWOOD ST Contact Abdress: Not reported Contact Abdress: Contact Charles: S10-894-4482 Contact Charles: Contact Telephone: S10-894-4482 Contact Charles: Contact Email: MCINTYRE_J@MICHIGAN.GOV Contact Telephone: Contact Telephone: S10-894-4482 Contact Charles: Contact Email: MCINTYRE_J@MICHIGAN.GOV Contact Charles: Contact Telephone: S10-894-4482 Contact Charles: Contact Telephone: Contact Charles: Contact Charles: Contact Telephone: MCINTYRE		Site	
Target 1140 ELMWOOD ST FIDS MIDBe1954738 Property FORT HURON, MI 48660 ECHO Stet of 5 in cluster A ECHO Actual: RCRA-VSQG: 20181031 Boil T. RCRA-VSQG: 1410 ELMWOOD ST Handler Address: MIDBe1954784 1410 ELMWOOD ST Handler Address: MIDBe1954738 1410 ELMWOOD ST Handler Charles: MIDBe1954738 1410 ELMWOOD ST Contact Abdress: Not reported Contact Abdress: Contact Charles: S10-894-4482 Contact Charles: Contact Telephone: S10-894-4482 Contact Charles: Contact Email: MCINTYRE_J@MICHIGAN.GOV Contact Telephone: Contact Telephone: S10-894-4482 Contact Charles: Contact Email: MCINTYRE_J@MICHIGAN.GOV Contact Charles: Contact Telephone: S10-894-4482 Contact Charles: Contact Telephone: Contact Charles: Contact Charles: Contact Telephone: MCINTYRE			
Actual: BOT II: Date Form Received by Agency: MIDEPT/TRANSPORTATION BLUE WATER BRIDGE Handler Address: Handler Address: Handler Address: Handler Address: EPA ID: Contact Name: Contact Name: Contact Address: Contact Address: Contact Address: Contact Address: Contact Telephone: Contact Email: Contact Emai	Target	1410 ELMWOOD ST	FINDS MID981954738
601 ft. Date Form Received by Agency: 2013/1031 Handler Address: MID DEPT/TRANSPORTATION BLUE WATER BRIDGE Handler Address: MID DEPT/TRANSPORTATION BLUE WATER BRIDGE Handler Address: MID DEPT/TRANSPORTATION BLUE WATER BRIDGE Handler Address: MID DEPT/TRANSPORTATION EPA ID: MIDDentify State Zip: Contact Address: Nor reported Contact Address: Nor reported Contact Address: Nor reported Contact Telephone: 810-434-1275 Contact Eraal: MOIT POPTed Contact Eraal: MOIT POPTed Contact Eraal: MOIT POPTed Contact Eraal: MOIT Popted Contact Title: Nor reported Contact State Generator Description: Containally Exempt Small Quantity Generator Non-Notifier Nor reported Receinal Waste Generator Description: Nor reported Accise State Indicator: Nor reported Mailing CAG State.Zip: PORT HURON, MI 48060 Owner Type: Nor reported Mailing CAG State.Zip: Nor reported Mailing CAG State.Zip: <th></th> <th>Site 1 of 5 in cluster A</th> <th></th>		Site 1 of 5 in cluster A	
Sub-Part K Indicator:Not reportedCommercial TSD Indicator:NoTreatment Storage and Disposal Type:Not reported2018 GPRA Permit Baseline:Not on the Baseline2018 GPRA Renewals Baseline:Not on the Baseline		RCRA-VSQG: Date Form Received by Agency: Handler Name: MI DEPT/TRANSPORTAT Handler Address: Handler City, State, Zip: EPA ID: Contact Name: Contact Name: Contact Tak: Contact Telephone: Contact Telephone: Contact Telephone: Contact Title: EPA Region: Land Type: Federal Waste Generator Description: Non-Notifier: Biennial Report Cycle: Accessibility: Active Site Indicator: State District: Mailing Address: Mailing Address: Mailing City, State, Zip: Owner Name: Oyner Type: Operator Name: Operator Type: Short-Term Generator Activity: Importer Activity: Mixed Waste Generator: Transporter Activity: Transfer Facility Activity: Recycler Activity with Storage: Small Quantity On-Site Burner Exemption: Smelting Matte Receipt: Universal Waste Receipt: Universal Waste Destination Facility: Active Site Fed-Reg Treatment Storage and Disposal Facility: Active Site Converter Treatment Storage and Disposal Facility: Active Site State-Reg Treatment Storage and Disposal Facility: Active Site State-Reg Handler:	ION BLUE WATER BRIDGE 1410 ELMWOOD ST PORT HURON, MI 48060 MID981954738 JOE MC INTYRE Not reported 810-984-4482 810-434-1275 MCINTYREJ@MICHIGAN.GOV Not reported 05 State Conditionally Exempt Small Quantity Generator Not reported Not reported Not reported Not reported Not reported 1410 ELMWOOD ST PORT HURON, MI 48060 MICH DEPT OF TRANSPORTATION State MICH DEPT OF TRANSPORTATION State No No No No No No No No No No
		Sub-Part K Indicator: Commercial TSD Indicator: Treatment Storage and Disposal Type: 2018 GPRA Permit Baseline: 2018 GPRA Renewals Baseline:	Not reported No Not reported Not on the Baseline Not on the Baseline

Map ID Direction Distance Elevation Site

Database(s)

EDR ID Number EPA ID Number

MI DEPT/TRANSPORTATION BLUE WATER BRIDGE (Continued)

Permit Workload Universe:	Not reported
Permit Progress Universe:	Not reported
Post-Closure Workload Universe:	Not reported
Closure Workload Universe:	Not reported
202 GPRA Corrective Action Baseline:	No
Corrective Action Workload Universe:	No
Subject to Corrective Action Universe:	No
Non-TSDFs Where RCRA CA has Been Imposed Universe:	No
TSDFs Potentially Subject to CA Under 3004 (u)/(v) Universe:	No
TSDFs Only Subject to CA under Discretionary Auth Universe:	No
Corrective Action Priority Ranking:	No NCAPS ranking
Environmental Control Indicator:	No
Institutional Control Indicator:	No
Human Exposure Controls Indicator:	N/A
Groundwater Controls Indicator:	N/A
Operating TSDF Universe:	Not reported
Full Enforcement Universe:	Not reported
Significant Non-Complier Universe:	No
Unaddressed Significant Non-Complier Universe:	No
Addressed Significant Non-Complier Universe:	No
Significant Non-Complier With a Compliance Schedule Universe:	No
Financial Assurance Required:	Not reported
Handler Date of Last Change:	20181120
Recognized Trader-Importer:	No
Recognized Trader-Exporter:	No
Importer of Spent Lead Acid Batteries:	No
Exporter of Spent Lead Acid Batteries:	No
Recycler Activity Without Storage:	No
Manifest Broker:	No
Sub-Part P Indicator:	No

Hazardous Waste Summary: Waste Code: Waste Description:

D001 IGNITABLE WASTE

Handler - Owner Operator: Owner/Operator Indicator: Owner/Operator Name: Legal Status: Date Became Current: Date Ended Current: Owner/Operator Address: Owner/Operator City,State,Zip: Owner/Operator Telephone: Owner/Operator Telephone Ext: Owner/Operator Fax: Owner/Operator Email:

Owner/Operator Indicator: Owner/Operator Name: Legal Status: Date Became Current: Date Ended Current: Owner/Operator Address: Owner/Operator City,State,Zip: Operator MICH DEPT OF TRANSPORTATION State 19380630 Not reported Not reported

Owner MICH DEPT OF TRANSPORTATION State 19380630 Not reported Not reported Not reported Map ID Direction Distance Elevation Site

MAP FINDINGS

Database(s)

EDR ID Number EPA ID Number

MI DEPT/TRANSPORTATION BLUE WATER BRIDGE (Continued)

Owner/Operator Telephone: Owner/Operator Telephone Ext: Owner/Operator Fax: Owner/Operator Email:

Owner/Operator Indicator: Owner/Operator Name: Legal Status: Date Became Current: Date Ended Current: Owner/Operator Address: Owner/Operator City,State,Zip: Owner/Operator Telephone: Owner/Operator Telephone Ext: Owner/Operator Fax: Owner/Operator Email:

Owner/Operator Indicator: Owner/Operator Name: Legal Status: Date Became Current: Date Ended Current: Owner/Operator Address: Owner/Operator City,State,Zip: Owner/Operator Telephone: Owner/Operator Telephone Ext: Owner/Operator Fax: Owner/Operator Email:

Owner/Operator Indicator: Owner/Operator Name: Legal Status: Date Became Current: Date Ended Current: Owner/Operator Address: Owner/Operator City,State,Zip: Owner/Operator Telephone: Owner/Operator Telephone Ext: Owner/Operator Fax: Owner/Operator Email:

Owner/Operator Indicator: Owner/Operator Name: Legal Status: Date Became Current: Date Ended Current: Owner/Operator Address: Owner/Operator Telephone: Owner/Operator Telephone Ext: Owner/Operator Fax: Owner/Operator Email:

Owner/Operator Indicator: Owner/Operator Name: Legal Status: Date Became Current: Not reported Not reported Not reported Not reported Operator MICH DEPT OF TRANSPORTATION State 19380630 Not reported Owner MICH DEPT OF TRANSPORTATION State 19380630 Not reported Owner MICH DEPT OF TRANSPORTATION State 19380630 Not reported Operator MICH DEPT OF TRANSPORTATION State 19380630 Not reported Not reported Not reported Not reported Not reported Not reported Not reported

Owner MICH DEPT OF TRANSPORTATION State 19380630

1000237942

Map ID Direction Distance Elevation Site

MAP FINDINGS

Database(s)

EDR ID Number EPA ID Number

1000237942

MI DEPT/TRANSPORTATION BLUE WATER BRIDGE (Continued)

Date Ended Current: Owner/Operator Address: Owner/Operator City,State,Zip: Owner/Operator Telephone: Owner/Operator Telephone Ext: Owner/Operator Fax: Owner/Operator Email:

Owner/Operator Indicator: Owner/Operator Name: Legal Status: Date Became Current: Date Ended Current: Owner/Operator Address: Owner/Operator Telephone: Owner/Operator Telephone Ext: Owner/Operator Fax: Owner/Operator Email:

Owner/Operator Indicator: Owner/Operator Name: Legal Status: Date Became Current: Date Ended Current: Owner/Operator Address: Owner/Operator City,State,Zip: Owner/Operator Telephone: Owner/Operator Telephone Ext: Owner/Operator Fax: Owner/Operator Email:

Owner/Operator Indicator: Owner/Operator Name: Legal Status: Date Became Current: Date Ended Current: Owner/Operator Address: Owner/Operator City,State,Zip: Owner/Operator Telephone: Owner/Operator Telephone Ext: Owner/Operator Fax: Owner/Operator Email:

Owner/Operator Indicator: Owner/Operator Name: Legal Status: Date Became Current: Date Ended Current: Owner/Operator Address: Owner/Operator City,State,Zip: Owner/Operator Telephone: Owner/Operator Telephone Ext: Owner/Operator Fax: Owner/Operator Email:

Owner/Operator Indicator:

Not reported 1410 ELMWOOD ST PORT HURON, MI 48060-3041 Not reported Not reported Not reported Not reported Not reported

Owner

MICH DEPT OF TRANSPORTATION State 19380630 Not reported Not reported

Owner

MICH DEPT OF TRANSPORTATION State 19380630 Not reported Not reported

Owner MICH DEPT OF TRANSPORTATION State 19380630 Not reported Not reported

Operator MICH DEPT OF TRANSPORTATION State 19380630 Not reported Not reported

Operator

EDR ID Number EPA ID Number

Database(s)

MI DEPT/TRANSPORTATION BLUE WATER BRIDGE (Continued) MICH DEPT OF TRANSPORTATION Owner/Operator Name: Legal Status: State Date Became Current: 19380630 Date Ended Current: Not reported Owner/Operator Address: Not reported Owner/Operator City,State,Zip: Not reported Owner/Operator Telephone: Not reported Owner/Operator Telephone Ext: Not reported Owner/Operator Fax: Not reported Owner/Operator Email: Not reported Owner/Operator Indicator: Owner MICH DEPT OF TRANSPORTATION Owner/Operator Name: Legal Status: State Date Became Current: 19380630 Date Ended Current: Not reported Owner/Operator Address: Not reported Owner/Operator City, State, Zip: Not reported Owner/Operator Telephone: Not reported Owner/Operator Telephone Ext: Not reported Owner/Operator Fax: Not reported Owner/Operator Email: Not reported Owner/Operator Indicator: Operator MICH DEPT OF TRANSPORTATION Owner/Operator Name: Legal Status: State Date Became Current: 19380630 Date Ended Current: Not reported Owner/Operator Address: Not reported Owner/Operator City,State,Zip: Not reported Owner/Operator Telephone: Not reported Owner/Operator Telephone Ext: Not reported **Owner/Operator Fax:** Not reported Owner/Operator Email: Not reported Owner/Operator Indicator: Operator Owner/Operator Name: MICH DEPT OF TRANSPORTATION Legal Status: State Date Became Current: 19380630 Date Ended Current: Not reported Owner/Operator Address: Not reported Owner/Operator City,State,Zip: Not reported Owner/Operator Telephone: Not reported Owner/Operator Telephone Ext: Not reported Owner/Operator Fax: Not reported Owner/Operator Email: Not reported Owner/Operator Indicator:

Owner/Operator Name:

Date Became Current:

Owner/Operator Address: Owner/Operator City,State,Zip:

Owner/Operator Telephone:

Owner/Operator Telephone Ext:

Date Ended Current:

Owner/Operator Fax:

Legal Status:

Owner MICH DEPT OF TRANSPORTATION State 19380630 Not reported Not reported Not reported Not reported Not reported Not reported Not reported

1000237942

TC6947026.2s Page 12

Database(s)

EDR ID Number EPA ID Number

1000237942

MI DEPT/TRANSPORTATION BLUE WATER BRIDGE (Continued)

Owner/Operator Email: Owner/Operator Indicator:

Owner/Operator Name: Legal Status: Date Became Current: Date Ended Current: Owner/Operator Address: Owner/Operator City,State,Zip: Owner/Operator Telephone: Owner/Operator Telephone Ext: Owner/Operator Fax: Owner/Operator Email:

Owner/Operator Indicator: Owner/Operator Name: Legal Status: Date Became Current: Date Ended Current: Owner/Operator Address: Owner/Operator City,State,Zip: Owner/Operator Telephone: Owner/Operator Telephone Ext: Owner/Operator Fax: Owner/Operator Email:

Owner/Operator Indicator: Owner/Operator Name: Legal Status: Date Became Current: Date Ended Current: Owner/Operator Address: Owner/Operator City,State,Zip: Owner/Operator Telephone: Owner/Operator Telephone Ext: Owner/Operator Fax: Owner/Operator Email:

Owner/Operator Indicator: Owner/Operator Name: Legal Status: Date Became Current: Date Ended Current: Owner/Operator Address: Owner/Operator City,State,Zip: Owner/Operator Telephone: Owner/Operator Telephone Ext: Owner/Operator Fax: Owner/Operator Email:

Owner/Operator Indicator: Owner/Operator Name: Legal Status: Date Became Current: Date Ended Current: Owner/Operator Address: Owner/Operator City,State,Zip: Not reported

Owner MICH DEPT OF TRANSPORTATION State 19380630 Not reported Not reported

Operator MICH DEPT OF TRANSPORTATION State 19380630 Not reported Not reported

Owner MICH DEPT OF TRANSPORTATION State 19380630 Not reported Not reported

Operator MICH DEPT OF TRANSPORTATION State 19380630 Not reported Not reported

Operator MICH DEPT OF TRANSPORTATION State 19380630 Not reported Not reported Not reported

Database(s)

EDR ID Number EPA ID Number

MI DEPT/TRANSPORTATION BLUE WATER BRIDGE (Co	ntinued)
Owner/Operator Telephone:	Not reported
Owner/Operator Telephone Ext:	Not reported
Owner/Operator Fax:	Not reported
Owner/Operator Email:	Not reported
Owner/Operator Indicator:	Operator
Owner/Operator Name:	MICH DEPT OF TRANSPORTATION
Legal Status:	State
Date Became Current:	19380630
Date Ended Current:	Not reported
Owner/Operator Address:	1410 ELMWOOD ST
Owner/Operator City,State,Zip:	PORT HURON, MI 48060-3041
Owner/Operator Telephone:	Not reported
Owner/Operator Telephone Ext:	Not reported
Owner/Operator Fax:	Not reported
Owner/Operator Email:	Not reported
Historic Generators:	
Receive Date:	19870312
Handler Name: MI DEPT/TRANSPORTATION	
Federal Waste Generator Description:	Small Quantity Generator
State District Owner:	Not reported
Large Quantity Handler of Universal Waste:	No
Recognized Trader Importer:	No
Recognized Trader Exporter:	No
Spent Lead Acid Battery Importer:	No
Spent Lead Acid Battery Exporter:	No
Current Record:	No
Non Storage Recycler Activity:	Not reported
Electronic Manifest Broker:	Not reported
Receive Date:	20031231
Handler Name: MI DEPT/TRANSPORTATION	
Federal Waste Generator Description:	Small Quantity Generator
State District Owner:	Not reported
Large Quantity Handler of Universal Waste:	No
Recognized Trader Importer:	No
Recognized Trader Exporter:	No
Spent Lead Acid Battery Importer:	No
Spent Lead Acid Battery Exporter:	No
Current Record:	No
Non Storage Recycler Activity:	Not reported
Electronic Manifest Broker:	Not reported
Receive Date:	20021231
Handler Name: MI DEPT/TRANSPORTATION	Not a management of a second field
Federal Waste Generator Description:	Not a generator, verified
State District Owner:	Not reported
Large Quantity Handler of Universal Waste:	No
Recognized Trader Importer:	No
Recognized Trader Exporter:	No
Spent Lead Acid Battery Importer:	No
Spent Lead Acid Battery Exporter:	No
Current Record:	No Not reported
Non Storage Recycler Activity:	Not reported
Electronic Manifest Broker:	Not reported

Map ID Direction	MAP FIND	INGS	
Distance Elevation	Site		Database(s)
	MI DEPT/TRANSPORTATION BLUE WATER BRIDGE (Co	ontinued)	
	Receive Date:	20040322	
	Handler Name: MI DEPT/TRANSPORTATION		
	Federal Waste Generator Description:	Small Quantity Generator	
	State District Owner:	Not reported	
	Large Quantity Handler of Universal Waste:	No	
	Recognized Trader Importer:	No	
	Recognized Trader Exporter:	No	
	Spent Lead Acid Battery Importer:	No	
	Spent Lead Acid Battery Exporter:	No	
	Current Record: Non Storage Recycler Activity:	No Not reported	
	Electronic Manifest Broker:	Not reported	
		Notropolica	
	Receive Date:	20060803	
	Handler Name: MI DEPT/TRANSPORTATION	1	
	Federal Waste Generator Description:	Conditionally Exempt Smal	II Quantity Generator
	State District Owner:	Not reported	
	Large Quantity Handler of Universal Waste:	No	
	Recognized Trader Importer:	No	
	Recognized Trader Exporter:	No No	
	Spent Lead Acid Battery Importer: Spent Lead Acid Battery Exporter:	No	
	Current Record:	No	
	Non Storage Recycler Activity:	Not reported	
	Electronic Manifest Broker:	Not reported	
	Receive Date:	20100930	
	Handler Name: MI DEPT/TRANSPORTATION		
	Federal Waste Generator Description:	Not a generator, verified	
	State District Owner:	Not reported	
	Large Quantity Handler of Universal Waste:	No	
	Recognized Trader Importer:	No	
	Recognized Trader Exporter:	No	
	Spent Lead Acid Battery Importer:	No	
	Spent Lead Acid Battery Exporter:	No	
	Current Record:	No Not reported	
	Non Storage Recycler Activity: Electronic Manifest Broker:	Not reported Not reported	
		Notropolica	
Receive Date:		20120926	
	Handler Name: MI DEPT/TRANSPORTATION	1	
	Federal Waste Generator Description:	Small Quantity Generator	
	State District Owner:	Not reported	
	Large Quantity Handler of Universal Waste:	No	
	Recognized Trader Importer:	No	
	Recognized Trader Exporter:	No	
	Spent Lead Acid Battery Importer:	No No	
	Spent Lead Acid Battery Exporter: Current Record:	No	
	Non Storage Recycler Activity:	Not reported	
	Electronic Manifest Broker:	Not reported	
	Receive Date:	20140818	
	Handler Name: MI DEPT/TRANSPORTATION		
	Federal Waste Generator Description:	Small Quantity Generator	
	State District Owner:	Not reported	
	Large Quantity Handler of Universal Waste:	No	

EDR ID Number

EPA ID Number

1000237942

Map ID Direction Distance Elevation Site

Database(s)

EDR ID Number EPA ID Number

State District Owner:Not reportedLarge Quantity Handler of Universal Waste:NoRecognized Trader Importer:NoRecognized Trader Exporter:NoSpent Lead Acid Battery Importer:NoSpent Lead Acid Battery Exporter:NoCurrent Record:NoNon Storage Recycler Activity:Not reportedElectronic Manifest Broker:Not reportedReceive Date:20180321Handler Name:MI DEPT/TRANSPORTATION BLUE WATFederal Waste Generator Description:Small QuantityState District Owner:NoLarge Quantity Handler of Universal Waste:NoRecognized Trader Importer:NoSpent Lead Acid Battery Importer:NoSpent Lead Acid Battery Exporter:NoSpent Lead Acid Battery Exporter:NoNon Storage Recycler Activity:Not reportedElectronic Manifest Broker:Not reportedReceive Date:20181031Handler Name:MI DEPT/TRANSPORTATION BLUE WATFederal Waste Generator Description:ConditionallState District Owner:NoReceive Date:NoReceive Date:NoReceive Date:NoReceive Date:NoReceive Date:NoReceive Date:NoReceive Date:NoRece	
Spent Lead Acid Battery Exporter:NoCurrent Record:NoNon Storage Recycler Activity:Not reporterElectronic Manifest Broker:Not reporterReceive Date:20170725Handler Name:MI DEPT/TRANSPORTATION BLUE WATFederal Waste Generator Description:ConditionalState District Owner:Not reporterLarge Quantity Handler of Universal Waste:NoRecognized Trader Exporter:NoSpent Lead Acid Battery Importer:NoSpent Lead Acid Battery Exporter:NoSpent Lead Acid Battery Exporter:NoNon Storage Recycler Activity:No treporterElectronic Manifest Broker:No treporterReceive Date:20180321Handler Name:MI DEPT/TRANSPORTATION BLUE WATFederal Waste Generator Description:Small QuarState District Owner:NoRacognized Trader Importer:NoRecognized Trader Importer:NoRecognized Trader Importer:NoSpent Lead Acid Battery Importer:NoSpent Lead Acid Battery Importer:NoSpent Lead Acid Battery Exporter:NoSpent Lead Acid Battery Exporter:NoNoSpent Lead Acid Battery Exporter:NoSpent Lead Acid Battery Importer:NoNoSpent Lead Acid Battery Exporter:NoNon Storage Recycler Activity:Not reporterLarge Quantity Handler of Universal Waste:NoReceive Date:20181031Handler Name:MI DEPT/TRAN	
Current Record: No Non Storage Recycler Activity: Not reporter Electronic Manifest Broker: Not reporter Receive Date: 20170725 Handler Name: MI DEPT/TRANSPORTATION BLUE WAT Federal Waste Generator Description: Conditional State District Owner: No Large Quantity Handler of Universal Waste: No Recognized Trader Importer: No Spent Lead Acid Battery Importer: No Spent Lead Acid Battery Exporter: No Spent Lead Acid Battery Exporter: No Spent Lead Acid Battery Exporter: No Non Storage Recycler Activity: Not reporter Electronic Manifest Broker: Not reporter Receive Date: 20180321 Handler Name: MI DEPT/TRANSPORTATION BLUE WAT Federal Waste Generator Description: Small Quantstate State District Owner: No Large Quantity Handler of Universal Waste: No Recognized Trader Exporter: No Spent Lead Acid Battery Importer: No Spent Lead Acid Battery Exporter: No Current Record: N	
Non Storage Recycler Activity: Not reported Electronic Manifest Broker: Not reported Receive Date: 20170725 Handler Name: MI DEPT/TRANSPORTATION BLUE WAT Federal Waste Generator Description: Conditional State District Owner: Not reported Large Quantity Handler of Universal Waste: No Recognized Trader Importer: No Recognized Trader Exporter: No Spent Lead Acid Battery Importer: No Spent Lead Acid Battery Exporter: No Non Storage Recycler Activity: Not reported Electronic Manifest Broker: Not reported Receive Date: 20180321 Handler Name: MI DEPT/TRANSPORTATION BLUE WAT Federal Waste Generator Description: Small Quan State District Owner: Not reported Large Quantity Handler of Universal Waste: No Recognized Trader Exporter: No Recognized Trader Exporter: No Recognized Trader Exporter: No Current Record: No Spent Lead Acid Battery Importer: No Recognized Trader Exporter:	
Electronic Manifest Broker: Not reported Receive Date: 20170725 Handler Name: MI DEPT/TRANSPORTATION BLUE WAT Federal Waste Generator Description: Conditional State District Owner: Not reported Large Quantity Handler of Universal Waste: No Recognized Trader Exporter: No Spent Lead Acid Battery Importer: No Spent Lead Acid Battery Exporter: No Non Storage Recycler Activity: Not reported Electronic Manifest Broker: Not reported Receive Date: 20180321 Handler Name: MI DEPT/TRANSPORTATION BLUE WAT Federal Waste Generator Description: Small Quant State District Owner: Not reported Large Quantity Handler of Universal Waste: No Recognized Trader Importer: No Spent Lead Acid Battery Exporter: No Spent	
Receive Date: 20170725 Handler Name: MI DEPT/TRANSPORTATION BLUE WAT Federal Waste Generator Description: Conditional State District Owner: Not reporter Large Quantity Handler of Universal Waste: No Recognized Trader Importer: No Spent Lead Acid Battery Importer: No Spent Lead Acid Battery Exporter: No Spent Lead Acid Battery Exporter: No Non Storage Recycler Activity: Not reporter Electronic Manifest Broker: Not reporter Receive Date: 20180321 Handler Name: MI DEPT/TRANSPORTATION BLUE WAT Federal Waste Generator Description: Small Quant State District Owner: No Large Quantity Handler of Universal Waste: No Recognized Trader Importer: No Recognized Trader Exporter: No Recognized Trader Sporter: No Spent Lead Acid Battery Exporter:	d
Handler Name:MI DEPT/TRANSPORTATION BLUE WATFederal Waste Generator Description:ConditionalState District Owner:Not reportedLarge Quantity Handler of Universal Waste:NoRecognized Trader Importer:NoSpent Lead Acid Battery Importer:NoSpent Lead Acid Battery Exporter:NoSpent Lead Acid Battery Exporter:NoSpent Lead Acid Battery Exporter:NoSpent Lead Acid Battery Exporter:NoSpent Lead Acid Battery Exporter:NoNon Storage Recycler Activity:Not reportedElectronic Manifest Broker:Not reportedReceive Date:20180321Handler Name:MI DEPT/TRANSPORTATION BLUE WATFederal Waste Generator Description:Small QuanState District Owner:NoLarge Quantity Handler of Universal Waste:NoRecognized Trader Importer:NoSpent Lead Acid Battery Importer:NoSpent Lead Acid Battery Exporter:NoSpent Lead Acid Battery Exporter:NoNon Storage Recycler Activity:Not reportedElectronic Manifest Broker:Not reportedReceive Date:20181031Handler Name:MI DEPT/TRANSPORTATION BLUE WATFederal Waste Generator Description:ConditionalState District Owner:Not reportedLarge Quantity Handler of Universal Waste:NoReceive Date:20181031Handler Name:MI DEPT/TRANSPORTATIONLue Quantity Handler of Universal Waste:No <t< th=""><th>d</th></t<>	d
Federal Waste Generator Description:ConditionalState District Owner:Not reportedLarge Quantity Handler of Universal Waste:NoRecognized Trader Importer:NoSpent Lead Acid Battery Importer:NoSpent Lead Acid Battery Exporter:NoSpent Lead Acid Battery Exporter:NoNon Storage Recycler Activity:Not reportedElectronic Manifest Broker:Not reportedReceive Date:20180321Handler Name:MI DEPT/TRANSPORTATION BLUE WATFederal Waste Generator Description:Small QuantState District Owner:NoLarge Quantity Handler of Universal Waste:NoRecognized Trader Importer:NoRecognized Trader Exporter:NoSpent Lead Acid Battery Exporter:NoSpent Lead Acid Battery Exporter:NoNon Storage Recycler Activity:Not reportedLarge Quantity Handler of Universal Waste:NoNon Storage Recycler Activity:Not reportedLarge Quantity Handler of Universal Waste:NoNon Storage Recycler Activity:Not reportedElectronic Manifest Broker:NoNon Storage Recycler Activity:Not reportedLarge Quantity Handler of Universal Waste:NoReceive Date:20181031Handler Name:MI DEPT/TRANSPORTATION BLUE WATFederal Waste Generator Description:ConditionalState District Owner:NoReceive Date:NoSpent Lead Acid Battery Importer:NoSpent	
State District Owner:Not reportedLarge Quantity Handler of Universal Waste:NoRecognized Trader Importer:NoSpent Lead Acid Battery Exporter:NoSpent Lead Acid Battery Exporter:NoSpent Lead Acid Battery Exporter:NoCurrent Record:NoNon Storage Recycler Activity:Not reportedElectronic Manifest Broker:Not reportedReceive Date:20180321Handler Name:MI DEPT/TRANSPORTATION BLUE WATFederal Waste Generator Description:Small QuantState District Owner:Not reportedLarge Quantity Handler of Universal Waste:NoRecognized Trader Importer:NoSpent Lead Acid Battery Exporter:NoNon Storage Recycler Activity:Not reportedElectronic Manifest Broker:Not reportedReceive Date:20181031Handler Name:MI DEPT/TRANSPORTATION BLUE WATFederal Waste Generator Description:ConditionalState District Owner:Not reportedLarge Quantity Handler of Universal Waste:NoReceive Date:20181031Handler Name:MI DEPT/TRANSPORTATION BLUE WATFederal Waste Generator Description:ConditionalState District Owner:No reportedLarge Quantity Handler of Universal Waste:NoReceiv	ER BRIDGE
Large Quantity Handler of Universal Waste: No Recognized Trader Importer: No Spent Lead Acid Battery Importer: No Spent Lead Acid Battery Exporter: No Current Record: No Non Storage Recycler Activity: Not reporte Electronic Manifest Broker: Not reporte Electronic Manifest Broker: Not reporte Receive Date: 20180321 Handler Name: MI DEPT/TRANSPORTATION BLUE WAT Federal Waste Generator Description: Small Quan State District Owner: Not reporte Large Quantity Handler of Universal Waste: No Recognized Trader Importer: No Spent Lead Acid Battery Importer: No Spent Lead Acid Battery Exporter: No Current Record: No Non Storage Recycler Activity: Not reporte Electronic Manifest Broker: No Recognized Trader Exporter: No Spent Lead Acid Battery Exporter: No Current Record: No Non Storage Recycler Activity: Not reporte Electronic Manifest Broker: No Receive Date: 20181031 Handler Name: MI DEPT/TRANSPORTATION BLUE WAT Federal Waste Generator Description: Conditional State District Owner: No Recognized Trader Importer: No Receive Date: 20181031 Handler Name: MI DEPT/TRANSPORTATION BLUE WAT Federal Waste Generator Description: Conditional State District Owner: No Recognized Trader Importer: No Recognized Trader Importer: No Spent Lead Acid Battery Importer: No Spent Lead Acid Battery Exporter: No Spent Lead Acid Battery	ly Exempt Small Quantity Generator
Recognized Trader Importer:NoRecognized Trader Exporter:NoSpent Lead Acid Battery Importer:NoSpent Lead Acid Battery Exporter:NoCurrent Record:NoNon Storage Recycler Activity:Not reporterElectronic Manifest Broker:Not reporterReceive Date:20180321Handler Name:MI DEPT/TRANSPORTATION BLUE WATFederal Waste Generator Description:Small QuanState District Owner:NoLarge Quantity Handler of Universal Waste:NoRecognized Trader Importer:NoSpent Lead Acid Battery Importer:NoSpent Lead Acid Battery Exporter:NoSpent Lead Acid Battery Exporter:NoSpent Lead Acid Battery Exporter:NoNon Storage Recycler Activity:Not reporterElectronic Manifest Broker:NoNon Storage Recycler Activity:Not reporterElectronic Manifest Broker:Not reporterReceive Date:20181031Handler Name:MI DEPT/TRANSPORTATION BLUE WATFederal Waste Generator Description:ConditionalState District Owner:NoRecognized Trader Importer:NoRecognized Trader Exporter:NoRecognized Trader Importer:NoRecognized Trader Exporter:NoSpent Lead Acid Battery Importer:NoSpent Lead Acid Battery Importer:NoSpent Lead Acid Battery Importer:NoSpent Lead Acid Battery Importer:NoSpent Lead Acid Battery	d
Recognized Trader Exporter:NoSpent Lead Acid Battery Importer:NoSpent Lead Acid Battery Exporter:NoCurrent Record:NoNon Storage Recycler Activity:Not reporteElectronic Manifest Broker:Not reporteReceive Date:20180321Handler Name:MI DEPT/TRANSPORTATION BLUE WATFederal Waste Generator Description:Small QuanState District Owner:NoLarge Quantity Handler of Universal Waste:NoRecognized Trader Importer:NoSpent Lead Acid Battery Importer:NoSpent Lead Acid Battery Exporter:NoSpent Lead Acid Battery Exporter:NoNon Storage Recycler Activity:Not reporteElectronic Manifest Broker:Not reporteReceive Date:20181031Handler Name:MI DEPT/TRANSPORTATION BLUE WATFederal Waste Generator Description:ConditionalState District Owner:Not reportedLarge Quantity Handler of Universal Waste:NoReceive Date:20181031Handler Name:MI DEPT/TRANSPORTATION BLUE WATFederal Waste Generator Description:ConditionalState District Owner:NoLarge Quantity Handler of Universal Waste:NoRecognized Trader Exporter:NoReceive Date:NoSpent Lead Acid Battery Exporter:NoSpent Lead Acid Battery Importer:NoSpent Lead Acid Battery Exporter:NoSpent Lead Acid Battery Exporter:NoS	
Spent Lead Acid Battery Importer:NoSpent Lead Acid Battery Exporter:NoCurrent Record:NoNon Storage Recycler Activity:Not reporterElectronic Manifest Broker:Not reporterReceive Date:20180321Handler Name:MI DEPT/TRANSPORTATION BLUE WATFederal Waste Generator Description:Small QuanState District Owner:NoLarge Quantity Handler of Universal Waste:NoRecognized Trader Importer:NoRecognized Trader Exporter:NoSpent Lead Acid Battery Importer:NoSpent Lead Acid Battery Exporter:NoSpent Lead Acid Battery Exporter:NoNon Storage Recycler Activity:Not reporterElectronic Manifest Broker:Not reporterReceive Date:20181031Handler Name:MI DEPT/TRANSPORTATION BLUE WATFederal Waste Generator Description:ConditionalState District Owner:Not reporterLarge Quantity Handler of Universal Waste:NoReceive Date:20181031Handler Name:MI DEPT/TRANSPORTATION BLUE WATFederal Waste Generator Description:ConditionalState District Owner:NoRecognized Trader Importer:NoRecognized Trader Exporter:NoReceive Date:YesNon Storage Recycler Activity:NoReceive Date:YesNon Storage Recycler Activity:NoReceive Date:YesNon Storage Recycler Activity:No	
Spent Lead Acid Battery Exporter:NoCurrent Record:NoNon Storage Recycler Activity:Not reporterElectronic Manifest Broker:Not reporterReceive Date:20180321Handler Name:MI DEPT/TRANSPORTATION BLUE WATFederal Waste Generator Description:Small QuantState District Owner:Not reporterLarge Quantity Handler of Universal Waste:NoRecognized Trader Importer:NoRecognized Trader Exporter:NoSpent Lead Acid Battery Exporter:NoSpent Lead Acid Battery Exporter:NoSpent Lead Acid Battery Exporter:NoNon Storage Recycler Activity:Not reporterElectronic Manifest Broker:Not reporterReceive Date:20181031Handler Name:MI DEPT/TRANSPORTATION BLUE WATFederal Waste Generator Description:ConditionalState District Owner:NoLarge Quantity Handler of Universal Waste:NoRecognized Trader Importer:NoRecognized Trader Importer:NoRecognized Trader Suporter:NoSpent Lead Acid Battery Exporter:NoSpent Lead Acid Battery Exporter:No	
Current Record:NoNon Storage Recycler Activity:Not reportedElectronic Manifest Broker:Not reportedReceive Date:20180321Handler Name:MI DEPT/TRANSPORTATION BLUE WATFederal Waste Generator Description:Small QuantState District Owner:Not reportedLarge Quantity Handler of Universal Waste:NoRecognized Trader Importer:NoRecognized Trader Exporter:NoSpent Lead Acid Battery Importer:NoSpent Lead Acid Battery Exporter:NoNon Storage Recycler Activity:Not reportedElectronic Manifest Broker:Not reportedReceive Date:20181031Handler Name:MI DEPT/TRANSPORTATION BLUE WATFederal Waste Generator Description:ConditionalState District Owner:Not reportedLarge Quantity Handler of Universal Waste:NoRecognized Trader Importer:NoRecognized Trader Importer:NoRecognized Trader Suporter:NoSpent Lead Acid Battery Importer:NoSpent Lead Acid Battery Exporter:NoSpent Lead Acid Battery Exporter:No	
Non Storage Recycler Activity:Not reportedElectronic Manifest Broker:Not reportedReceive Date:20180321Handler Name:MI DEPT/TRANSPORTATION BLUE WATFederal Waste Generator Description:Small QuantState District Owner:Not reportedLarge Quantity Handler of Universal Waste:NoRecognized Trader Importer:NoRecognized Trader Exporter:NoSpent Lead Acid Battery Importer:NoSpent Lead Acid Battery Exporter:NoNon Storage Recycler Activity:Not reportedElectronic Manifest Broker:Not reportedReceive Date:20181031Handler Name:MI DEPT/TRANSPORTATION BLUE WATFederal Waste Generator Description:ConditionalState District Owner:NoReceine Date:NoReceine Date:No <td></td>	
Electronic Manifest Broker:Not reportedReceive Date:20180321Handler Name:MI DEPT/TRANSPORTATION BLUE WATFederal Waste Generator Description:Small QuantState District Owner:Not reportedLarge Quantity Handler of Universal Waste:NoRecognized Trader Importer:NoRecognized Trader Exporter:NoSpent Lead Acid Battery Importer:NoSpent Lead Acid Battery Exporter:NoCurrent Record:NoNon Storage Recycler Activity:Not reportedElectronic Manifest Broker:20181031Handler Name:MI DEPT/TRANSPORTATION BLUE WATFederal Waste Generator Description:ConditionalState District Owner:NoLarge Quantity Handler of Universal Waste:NoRecognized Trader Exporter:NoRecognized Trader Exporter:NoRecognized Trader Exporter:NoSpent Lead Acid Battery Importer:NoRecognized Trader Exporter:NoSpent Lead Acid Battery Importer:NoSpent Lead Acid Battery Importer:NoSpent Lead Acid Battery Exporter:NoSpent Lead Acid Battery Exporter:NoSpent Lead Acid Battery Exporter:NoStorage Recycler Activity:Not reportedElectronic Manifest Broker:Not reportedStorage Recycler Activity:Not reportedStorage Recycler Activity:Not reportedStorage Recycler Activity:Not reportedStorage Recycler Activity:Not re	
Receive Date:20180321Handler Name:MI DEPT/TRANSPORTATION BLUE WATFederal Waste Generator Description:Small QuanState District Owner:Not reportedLarge Quantity Handler of Universal Waste:NoRecognized Trader Importer:NoRecognized Trader Exporter:NoSpent Lead Acid Battery Importer:NoSpent Lead Acid Battery Exporter:NoSpent Lead Acid Battery Exporter:NoSpent Lead Acid Battery Exporter:NoSoft Record:NoNon Storage Recycler Activity:Not reportedElectronic Manifest Broker:Not reportedReceive Date:20181031Handler Name:MI DEPT/TRANSPORTATION BLUE WATFederal Waste Generator Description:ConditionalState District Owner:Not reportedLarge Quantity Handler of Universal Waste:NoRecognized Trader Importer:NoRecognized Trader Importer:NoSpent Lead Acid Battery Exporter:NoSpent Lead Acid Battery Exporter:No <td></td>	
Handler Name:MI DEPT/TRANSPORTATION BLUE WATFederal Waste Generator Description:Small QuanState District Owner:Not reportedLarge Quantity Handler of Universal Waste:NoRecognized Trader Importer:NoRecognized Trader Exporter:NoSpent Lead Acid Battery Importer:NoSpent Lead Acid Battery Exporter:NoSpent Lead Acid Battery Exporter:NoSpent Lead Acid Battery Exporter:NoSpent Lead Acid Battery Exporter:NoNon Storage Recycler Activity:Not reportedElectronic Manifest Broker:20181031Handler Name:MI DEPT/TRANSPORTATION BLUE WATFederal Waste Generator Description:ConditionalState District Owner:Not reportedLarge Quantity Handler of Universal Waste:NoRecognized Trader Importer:NoRecognized Trader Importer:NoRecognized Trader Sporter:NoRecognized Trader Exporter:NoSpent Lead Acid Battery Importer:NoSpent Lead Acid Battery Exporter:NoSpent Lead Acid Battery Exporter:NoSpent Lead Acid Battery Exporter:NoSpent Lead Acid Battery Exporter:NoSpent Lead Acid Battery Exporter:NoSist of NAICS Codes and Descriptions:Not reportedNAICS Description:HIGHWAY, STREET, AND BR	d
Federal Waste Generator Description:Small QuanState District Owner:Not reportedLarge Quantity Handler of Universal Waste:NoRecognized Trader Importer:NoRecognized Trader Exporter:NoSpent Lead Acid Battery Importer:NoSpent Lead Acid Battery Exporter:NoSpent Lead Acid Battery Exporter:NoNon Storage Recycler Activity:Not reportedElectronic Manifest Broker:20181031Handler Name:MI DEPT/TRANSPORTATION BLUE WATFederal Waste Generator Description:ConditionalState District Owner:NoLarge Quantity Handler of Universal Waste:NoRecognized Trader Importer:NoRecognized Trader Importer:NoRecognized Trader Sporter:NoRecognized Trader Sporter:NoSpent Lead Acid Battery Importer:NoSpent Lead Acid Battery Sporter:NoSpent Lead Acid Battery Exporter:NoSpent Lead Acid Battery Exporter:NoSpent Lead Acid Battery Exporter:NoSpent Lead Acid Battery Exporter:NoSpent Lead Acid Battery Exporter:NoSurrent Record:YesNon Storage Recycler Activity:Not reportedElectronic Manifest Broker:Not reportedStor of NAICS Codes and Descriptions:Not reportedNAICS Description:HIGHWAY, STREET, AND BR	
State District Owner:Not reportedLarge Quantity Handler of Universal Waste:NoRecognized Trader Importer:NoRecognized Trader Exporter:NoSpent Lead Acid Battery Importer:NoSpent Lead Acid Battery Exporter:NoCurrent Record:NoNon Storage Recycler Activity:Not reportedElectronic Manifest Broker:Not reportedReceive Date:20181031Handler Name:MI DEPT/TRANSPORTATION BLUE WATFederal Waste Generator Description:ConditionalState District Owner:NoLarge Quantity Handler of Universal Waste:NoRecognized Trader Importer:NoRecognized Trader Exporter:NoSpent Lead Acid Battery Importer:NoSpent Lead Acid Battery Exporter:NoSpent Lead Acid Battery Exporter:NoStorage Recycler Activity:Not reportedElectronic Manifest Broker:Not reportedStorage Recycler Activity:Not reportedElectronic Manifest Broker:Not reportedStorage Recycler Activity:Not reportedElectronic Manifest Broker:Not reportedStorage Recycler Activity:Not reportedStorage Recycler Activity:Not reportedStorage Recycler Activity:Not	
Large Quantity Handler of Universal Waste:NoRecognized Trader Importer:NoRecognized Trader Exporter:NoSpent Lead Acid Battery Importer:NoSpent Lead Acid Battery Exporter:NoCurrent Record:NoNon Storage Recycler Activity:Not reportedElectronic Manifest Broker:Not reportedReceive Date:20181031Handler Name:MI DEPT/TRANSPORTATION BLUE WATFederal Waste Generator Description:ConditionalState District Owner:NoLarge Quantity Handler of Universal Waste:NoRecognized Trader Importer:NoRecognized Trader Exporter:NoSpent Lead Acid Battery Exporter:NoStorage Recycler Activity:Not reportedElectronic Manifest Broker:Not reportedStorage Recycler Activity:Not reportedElectronic Manifest Broker:Not reportedNAICS Code:23731NAICS Description:HIGHWAY, STREET, AND BR	tity Generator
Recognized Trader Importer:NoRecognized Trader Exporter:NoSpent Lead Acid Battery Importer:NoSpent Lead Acid Battery Exporter:NoCurrent Record:NoNon Storage Recycler Activity:Not reporterElectronic Manifest Broker:Not reporterReceive Date:20181031Handler Name:MI DEPT/TRANSPORTATION BLUE WATFederal Waste Generator Description:ConditionalState District Owner:NoLarge Quantity Handler of Universal Waste:NoRecognized Trader Importer:NoSpent Lead Acid Battery Importer:NoSpent Lead Acid Battery Exporter:NoSpent Lead Acid Battery Exporter:NoSpent Lead Acid Battery Exporter:NoSpent Lead Acid Battery Exporter:NoSpent Lead Acid Battery Exporter:NoSist of NAICS Codes and Descriptions:Not reporterNAICS Code:23731NAICS Description:HIGHWAY, STREET, AND BR	d
Recognized Trader Exporter:NoSpent Lead Acid Battery Importer:NoSpent Lead Acid Battery Exporter:NoCurrent Record:NoNon Storage Recycler Activity:Not reporterElectronic Manifest Broker:Not reporterReceive Date:20181031Handler Name:MI DEPT/TRANSPORTATION BLUE WATFederal Waste Generator Description:ConditionalState District Owner:NoLarge Quantity Handler of Universal Waste:NoRecognized Trader Importer:NoSpent Lead Acid Battery Importer:NoSpent Lead Acid Battery Exporter:NoSpent Lead Acid Battery Exporter:NoSpent Lead Acid Battery Exporter:NoSpent Lead Acid Battery Exporter:NoStorage Recycler Activity:Not reporterElectronic Manifest Broker:Not reporterSist of NAICS Codes and Descriptions:Not reporterNAICS Description:23731NAICS Description:HIGHWAY, STREET, AND BR	
Spent Lead Acid Battery Importer:NoSpent Lead Acid Battery Exporter:NoCurrent Record:NoNon Storage Recycler Activity:Not reporterElectronic Manifest Broker:Not reporterReceive Date:20181031Handler Name:MI DEPT/TRANSPORTATION BLUE WATFederal Waste Generator Description:ConditionalState District Owner:NoLarge Quantity Handler of Universal Waste:NoReceognized Trader Importer:NoRecognized Trader Exporter:NoSpent Lead Acid Battery Importer:NoSpent Lead Acid Battery Exporter:NoSpent Lead Acid Battery Exporter:NoSpent Lead Acid Battery Exporter:NoSpent Lead Acid Battery Exporter:NoSit of NAICS Codes and Descriptions:Not reporterNAICS Description:23731NAICS Description:HIGHWAY, STREET, AND BR	
Spent Lead Acid Battery Exporter:NoCurrent Record:NoNon Storage Recycler Activity:Not reporterElectronic Manifest Broker:Not reporterReceive Date:20181031Handler Name:MI DEPT/TRANSPORTATION BLUE WATFederal Waste Generator Description:ConditionalState District Owner:Not reporterLarge Quantity Handler of Universal Waste:NoRecognized Trader Importer:NoRecognized Trader Exporter:NoSpent Lead Acid Battery Importer:NoSpent Lead Acid Battery Exporter:NoSpent Lead Acid Battery Exporter:NoStorage Recycler Activity:Not reporterElectronic Manifest Broker:Not reporterist of NAICS Codes and Descriptions:Not reporterNAICS Description:HIGHWAY, STREET, AND BR	
Current Record:NoNon Storage Recycler Activity:Not reporterElectronic Manifest Broker:Not reporterReceive Date:20181031Handler Name:MI DEPT/TRANSPORTATION BLUE WATFederal Waste Generator Description:ConditionalState District Owner:Not reporterLarge Quantity Handler of Universal Waste:NoRecognized Trader Importer:NoRecognized Trader Exporter:NoSpent Lead Acid Battery Importer:NoSpent Lead Acid Battery Exporter:NoSpent Lead Acid Battery Exporter:NoSurrent Record:YesNon Storage Recycler Activity:Not reporterElectronic Manifest Broker:Not reporterist of NAICS Codes and Descriptions:NaICS Description:NAICS Description:HIGHWAY, STREET, AND BR	
Non Storage Recycler Activity:Not reporterElectronic Manifest Broker:Not reporterReceive Date:20181031Handler Name:MI DEPT/TRANSPORTATION BLUE WATFederal Waste Generator Description:ConditionalState District Owner:Not reporterLarge Quantity Handler of Universal Waste:NoRecognized Trader Importer:NoRecognized Trader Exporter:NoSpent Lead Acid Battery Importer:NoSpent Lead Acid Battery Exporter:NoCurrent Record:YesNon Storage Recycler Activity:Not reporterElectronic Manifest Broker:Not reporterist of NAICS Codes and Descriptions:NAICS Code:NAICS Description:23731NAICS Description:HIGHWAY, STREET, AND BR	
Electronic Manifest Broker:Not reporterReceive Date:20181031Handler Name:MI DEPT/TRANSPORTATION BLUE WATFederal Waste Generator Description:ConditionalState District Owner:Not reporterLarge Quantity Handler of Universal Waste:NoRecognized Trader Importer:NoRecognized Trader Exporter:NoSpent Lead Acid Battery Importer:NoSpent Lead Acid Battery Exporter:NoSpent Lead Acid Battery Exporter:NoSurrent Record:YesNon Storage Recycler Activity:Not reporterElectronic Manifest Broker:Not reporterist of NAICS Codes and Descriptions:NAICS Code:NAICS Description:23731NAICS Description:HIGHWAY, STREET, AND BR	
Receive Date:20181031Handler Name:MI DEPT/TRANSPORTATION BLUE WATFederal Waste Generator Description:ConditionalState District Owner:Not reportedLarge Quantity Handler of Universal Waste:NoRecognized Trader Importer:NoRecognized Trader Exporter:NoSpent Lead Acid Battery Importer:NoSpent Lead Acid Battery Exporter:NoCurrent Record:YesNon Storage Recycler Activity:Not reportedElectronic Manifest Broker:Not reportedist of NAICS Codes and Descriptions:XAICS Code:NAICS Description:HIGHWAY, STREET, AND BR	
Handler Name: MI DEPT/TRANSPORTATION BLUE WAT Federal Waste Generator Description: Conditional State District Owner: Not reporter Large Quantity Handler of Universal Waste: No Recognized Trader Importer: No Recognized Trader Exporter: No Spent Lead Acid Battery Importer: No Spent Lead Acid Battery Exporter: No Current Record: Yes Non Storage Recycler Activity: Not reporter Electronic Manifest Broker: Not reporter ist of NAICS Codes and Descriptions: NAICS Code: NAICS Description: 23731 NAICS Description: HIGHWAY, STREET, AND BR	a
Federal Waste Generator Description:ConditionalState District Owner:Not reporterLarge Quantity Handler of Universal Waste:NoRecognized Trader Importer:NoRecognized Trader Exporter:NoSpent Lead Acid Battery Importer:NoSpent Lead Acid Battery Exporter:NoCurrent Record:YesNon Storage Recycler Activity:Not reporterElectronic Manifest Broker:Not reporterist of NAICS Codes and Descriptions:23731NAICS Description:HIGHWAY, STREET, AND BR	
State District Owner:Not reportedLarge Quantity Handler of Universal Waste:NoRecognized Trader Importer:NoRecognized Trader Exporter:NoSpent Lead Acid Battery Importer:NoSpent Lead Acid Battery Exporter:NoCurrent Record:YesNon Storage Recycler Activity:Not reportedElectronic Manifest Broker:Not reportedist of NAICS Codes and Descriptions:23731NAICS Description:HIGHWAY, STREET, AND BR	
Large Quantity Handler of Universal Waste:NoRecognized Trader Importer:NoRecognized Trader Exporter:NoSpent Lead Acid Battery Importer:NoSpent Lead Acid Battery Exporter:NoCurrent Record:YesNon Storage Recycler Activity:Not reporterElectronic Manifest Broker:Not reporterist of NAICS Codes and Descriptions:23731NAICS Description:HIGHWAY, STREET, AND BR	ly Exempt Small Quantity Generator
Recognized Trader Importer: No Recognized Trader Exporter: No Spent Lead Acid Battery Importer: No Spent Lead Acid Battery Exporter: No Current Record: Yes Non Storage Recycler Activity: Not reporter Electronic Manifest Broker: Not reporter ist of NAICS Codes and Descriptions: NAICS Code: NAICS Description: 23731 HIGHWAY, STREET, AND BR	d
Recognized Trader Exporter: No Spent Lead Acid Battery Importer: No Spent Lead Acid Battery Exporter: No Current Record: Yes Non Storage Recycler Activity: Not reporter Electronic Manifest Broker: Not reporter ist of NAICS Codes and Descriptions: 23731 NAICS Description: HIGHWAY, STREET, AND BR	
Spent Lead Acid Battery Importer: No Spent Lead Acid Battery Exporter: No Current Record: Yes Non Storage Recycler Activity: Not reporter Electronic Manifest Broker: Not reporter ist of NAICS Codes and Descriptions: NAICS Code: NAICS Description: 23731 HIGHWAY, STREET, AND BR	
Spent Lead Acid Battery Exporter: No Current Record: Yes Non Storage Recycler Activity: Not reporter Electronic Manifest Broker: Not reporter ist of NAICS Codes and Descriptions: NAICS Code: NAICS Description: 23731 HIGHWAY, STREET, AND BR	
Current Record: Yes Non Storage Recycler Activity: Not reporter Electronic Manifest Broker: Not reporter ist of NAICS Codes and Descriptions: 23731 NAICS Description: HIGHWAY, STREET, AND BR	
Non Storage Recycler Activity:Not reporterElectronic Manifest Broker:Not reporterist of NAICS Codes and Descriptions:NAICS Code:NAICS Code:23731NAICS Description:HIGHWAY, STREET, AND BR	
Electronic Manifest Broker: Not reporter ist of NAICS Codes and Descriptions: NAICS Code: 23731 NAICS Description: HIGHWAY, STREET, AND BR	
ist of NAICS Codes and Descriptions: NAICS Code: 23731 NAICS Description: HIGHWAY, STREET, AND BR	
NAICS Code: 23731 NAICS Description: HIGHWAY, STREET, AND BR	a
NAICS Code: 23731 NAICS Description: HIGHWAY, STREET, AND BR	
NAICS Description: HIGHWAY, STREET, AND BR	
NAICS Code: 237310	IDGE CONSTRUCTION
NAICS Description: HIGHWAY, STREET, AND BR	IDGE CONSTRUCTION
acility Has Received Notices of Violations:	

Map ID		ſ	MAP FIN	IDINGS			
Direction Distance Elevation	Site	-				Database(s)	EDR ID Number EPA ID Number
	MI DEPT/TRANSPOR	TATION	BLUE WATER BRIDGE (Continued)			1000237942
	Evaluation Action Se Evaluations:	ummary		No Evaluation	s Found		
	FINDS: Registry ID:		10003625916				
	Click Here:						
	Environmental Intere	RCRA Conse events and tre progra correc	nation System: nfo is a national information vation and Recovery Act (F and activities related to faci at, store, or dispose of haza n staff to track the notification ve action activities required <u>is hyperlink</u> while viewing of hal FINDS: detail in the EDF	RCRA) program th ilities that generat ardous waste. RC on, permit, compli d under RCRA. on your computer	rough the tr e, transport RAInfo allov iance, and	acking of	
	ECHO: Envid: Registry ID: DFR URL: Name: Address: City,State,Zip:		MI DEPT/TR 1410 ELMW	916 pa.gov/detailed-fa ANSPORTATION	acility-report	?fid=110003625916 TER BRIDGE	
A2 Target Property	BLUE WATER BRIDG 1410 ELMWOOD ST. ST. CLAIR, MI	E MAIN	TENANCE GARAGE			MI BROWNFIELDS	S110532018 N/A
	Site 2 of 5 in cluster A	4					
Actual: 601 ft.	BROWNFIELDS: Facility ID: Region: Status: Properry Use: BEA: Ernie Id Number:		00020381 1 Not reported maintenance garag No Not reported	ge			
A3 Target Property	BLUE WATER BRIDG 1410 ELMWOOD ST PORT HURON, MI	E MAIN	T GARAGE			MI RGA LUST	S115667106 N/A
	Site 3 of 5 in cluster A	4					
Actual: 601 ft.	RGA LUST:	2012 2011 2010 2009 2008 2007 2006	BLUE WATER BRIDGE M BLUE WATER BRIDGE M	IAINT GARAGE IAINT GARAGE IAINT GARAGE IAINT GARAGE IAINT GARAGE	1410 ELN 1410 ELN 1410 ELN 1410 ELN 1410 ELN	IWOOD ST IWOOD ST IWOOD ST IWOOD ST IWOOD ST IWOOD ST	

Map ID		MAP FINDINGS		
Direction	Ч_			
Distance	-			EDR ID Num
Elevation	Site		Database(s)	EPA ID Numb
	BLUE WATER BRIDGE MAINT	GARAGE (Continued)		S115667106
	2005	BLUE WATER BRIDGE MAINT GARAGE	1410 ELMWOOD ST	
		BLUE WATER BRIDGE MAINT GARAGE	1410 ELMWOOD ST	
		BLUE WATER BRIDGE MAINT GARAGE	1410 ELMWOOD ST	
		BLUE WATER BRIDGE MAINT GARAGE BLUE WATER BRIDGE MAINT GARAGE	1410 ELMWOOD ST 1410 ELMWOOD ST	
		BLUE WATER BRIDGE MAINT GARAGE	1410 ELMWOOD ST	
		BLUE WATER BRIDGE MAINT GARAGE	1410 ELMWOOD ST	
		BLUE WATER BRIDGE MAINT GARAGE	1410 ELMWOOD ST	
A4 Torgot	BLUE WATER BRIDGE MAINT 1410 ELMWOOD ST	GARAGE	MI LUST MI UST	U000265140 N/A
Target Property	PORT HURON, MI 48060		MIUSI	N/A
			MI PART 201	
	Site 4 of 5 in cluster A		MIAIRS	
Actual:			MIWDS	
601 ft.	LUST:			
	Name:	BLUE WATER BRIDGE MAINT GARAGE		
	Address:	1410 ELMWOOD ST		
	City,State,Zip:	PORT HURON, MI 48060-		
	Facility ID:	00020381		
	Source:	STATE OF MICHIGAN		
	Owner Name:	MDOT- Department of Transportation		
	Owner Address:	Not reported		
	Owner City,St,Zip:	UNKNOWN, MI		
	Owner Contact:	Not reported		
	Owner Phone:	Not reported		
	Country:	USA		
	District: Site Name:	Warren		
	Latitude:	Mdot- Blue Water Bridge 42.99929		
	Longitude:	-82.43503		
	Date of Collection:	01/11/2001		
	Method of Collection:	Address Matching-House Number		
	Accuracy:	100		
	Accuracy Value Unit:	FEET		
	Horizontal Data:	NAD83		
	Point Line Area:	POINT		
	Desc Category:	Plant Entrance (Freight)		
	Regulatory Program:	Not reported		
	Risk Condition:	Not reported		
	Project Manager:	Not reported		
	Senate District:	Not reported		
	House District: US Congressional District:	Not reported		
	Leak Number:	C-1548-93		
	Release Date:	12/13/1993		
	Substance Released:	Gasoline		
	Release Status:	Closed		
	Release Closed Date:	10/07/1997		
	Leak Number:	C-1975-91		
	Release Date:	09/25/1991		
	Substance Released:	Unknown		
	Release Status:	Open		
	Release Closed Date:	Not reported		

Database(s)

EDR ID Number EPA ID Number

BLUE WA

U000265140

E WATER BRIDGE MAINT GARAGE (Continued)				
Name:	BLUE WATER BRIDGE MAINT GARAGE			
Address:	1410 ELMWOOD ST			
City,State,Zip:	PORT HURON 48060-3000			
Facility Type:	CLOSED			
Facility ID:	00020381			
Owner Name:	MDOT - DEPARTMENT OF TRANSPORTATION			
Owner Address:	1410 ELMWOOD ST			
Owner City:	PORT HURON			
Owner State:	MI			
Owner Zip:	48060			
Owner Contact:	Not reported			
Owner Phone:	3139843131			
Contact:	ROBERT TARSI			
Contact Phone:	(313) 984-3131			
Date of Collection:	01/11/2001			
Accuracy:	100			
Horizontal Datum:	NAD83			
Accuracy Value Unit:	FEET			
Source:	STATE OF MICHIGAN			
Point Line Area:	POINT			
Desc Category: Method of Collection:	Plant Entrance (Freight) Address Matching-House Number			
District:	Region 1 - SE Michigan District Office			
Tank ID:	3			
Capacity:	1000			
Tank Status:	Removed from Ground			
Substance:	Gasoline			
Install Date:	Not reported			
Remove Date:	12/17/1993			
Tank Number:	Not reported			
Tank Details Compartments:	Not reported			
Tank Release Detection:	Not reported			
Pipe Release Detection:	Not reported			
Piping Material:	Not reported			
Piping Type:	Not reported			
Tank Construction:	Not reported			
Impressed Device:	Not reported			
Latitude:	42.99929			
Longitude:	-82.43503			
Name:	BLUE WATER BRIDGE MAINT GARAGE			
Address:	1410 ELMWOOD ST			
City,State,Zip:	PORT HURON 48060-3000			
Facility Type:	CLOSED			
Facility ID:	00020381			
Owner Name:	MDOT - DEPARTMENT OF TRANSPORTATION			
Owner Address:	1410 ELMWOOD ST			
Owner City:	PORT HURON			
Owner State:	MI			
Owner Zip:	48060			
Owner Contact: Owner Phone:	Not reported 3139843131			
Contact:	ROBERT TARSI			
Contact Phone:	(313) 984-3131			
Date of Collection:	01/11/2001			
Accuracy:	100			
Horizontal Datum:	NAD83			

FEET

POINT

2

2000

Gasoline

42.99929

-82.43503

Not reported

Database(s)

EDR ID Number **EPA ID Number**

U000265140

BLUE WATER BRIDGE MAINT GARAGE (Continued)

Accuracy Value Unit:

Method of Collection:

Point Line Area: Desc Category:

Source:

District: Tank ID:

Capacity:

Tank Status:

Substance:

Install Date:

Remove Date: Tank Number:

Piping Material:

Tank Construction:

Impressed Device:

Piping Type:

Latitude:

Name:

Address:

Facility ID:

City,State,Zip: Facility Type:

Owner Name: Owner Address:

Owner City: **Owner State:**

Owner Zip:

Contact: Contact Phone:

Accuracy:

Source: Point Line Area:

District: Tank ID:

Capacity:

Tank Status:

Substance:

Install Date: Remove Date:

Tank Number:

Piping Material:

Tank Details Compartments:

Tank Release Detection:

Pipe Release Detection:

Owner Contact:

Owner Phone:

Date of Collection:

Horizontal Datum:

Desc Category:

Accuracy Value Unit:

Method of Collection:

Longitude:

Tank Details Compartments:

Tank Release Detection:

Pipe Release Detection:

STATE OF MICHIGAN Plant Entrance (Freight) Address Matching-House Number Region 1 - SE Michigan District Office Removed from Ground 11/26/1981 09/26/1991 Not reported BLUE WATER BRIDGE MAINT GARAGE

1410 ELMWOOD ST PORT HURON 48060-3000 CLOSED 00020381 **MDOT - DEPARTMENT OF TRANSPORTATION** 1410 ELMWOOD ST PORT HURON MI 48060 Not reported 3139843131 ROBERT TARSI (313) 984-3131 01/11/2001 100 NAD83 FEET STATE OF MICHIGAN POINT Plant Entrance (Freight) Address Matching-House Number Region 1 - SE Michigan District Office 1 2000 Removed from Ground Gasoline 11/26/1981 09/26/1991 Not reported Not reported Not reported Not reported

Database(s)

EDR ID Number **EPA ID Number**

BLUE WATER BRIDGE MAINT GARAGE (Continued)

Piping Type:	Not reported		
Tank Construction:	Not reported		
Impressed Device:	Not reported		
Latitude:	42.99929		
Longitude:	-82.43503		

INVENTORY:

v	VENIORI.	
	Name:	BLUE WATER BRIDGE MAINT GARAGE
	Address:	1410 ELMWOOD ST
	City,State,Zip:	PORT HURON, MI 48060
	Township:	Port Huron
	District:	Warren
	Data Source:	Not reported
	Location ID:	59763
	Lust Name:	Mdot- Blue Water Bridge
	Regulatory Progra	alant 3
	Release Status:	Closed
	Project Manager:	Mitchell, Faye
	Latitude:	42.999299
	Longitude:	-82.435036
	Name:	MDOT- BLUE WATER BRIDGE
	Address:	1410 ELMWOOD ST.
	City,State,Zip:	PORT HURON, MI 48060
	Township:	Port Huron (City of)
	District:	Warren
	Data Source:	Risks Not Determined
	Location ID:	7451
	Lust Name:	Not reported
	Regulatory Progra	a201
	Release Status:	Not reported
	Project Manager:	Barrows, Gregory
	Latitude:	42.999324

-82.425701

PART 201:

Longitude:

Facility ID:

SAM Score:

Township:

Range:

Section:

Quarter:

Pollutants:

Source:

74000097 Facility Status: Inactive - no actions taken to address contamination **Transportation Services** 18 SAM Score Date: 05/14/2004 Not reported Not reported Not reported Not reported Quarter/Quarter: Not reported Not reported

AIRS:

Name: Address: City,State,Zip: State Registration Number: Naics Code: Contact Email: Contact Name:

MICHIGAN DEPT OF TRANSPORTATION 1410 ELMWOOD STREET PORT HURON, MI 48060 N3587 Not reported Not reported CHARLES JENNETT

U000265140

Database(s)

EDR ID Number **EPA ID Number**

BLUE WATER BRIDGE MAINT GARAGE (Continued)

Contact Phone: 5173732235 P.O. BOX 30050 Contact Address: Contact City,St,Zip: LANSING, MI 48909 Permit Number: 198-92 Date Received: 02/21/1992 Application Reason: GAS COLLECT SYSTEM Record Type: Not reported State County FIPS: Not reported Facility Category: Not reported SIC Primary: Not reported Tribal Code: Not reported Facility Status Code: Not reported Facility Status: Active Supplemental Location Text: Not reported **Business Name:** Not reported Principal Product: Not reported Principal Product Description: Not reported UTM Zone (Geo Coordinates Universal Transverse Mercator System): Not reported UTM Horizontal Coord: Not reported Not reported UTM Vertical Coord: Mailing Name: Not reported Mailing Contact Person: Not reported Mailing Street: Not reported Mailing City: Not reported Mailing State: Not reported Mailing Zip: Not reported Mailing Zip 4 Extension: Not reported Compliance Person: Not reported Compliance Area Code: Not reported Compliance Phone Number: Not reported Emission Inventory Contact Person: Not reported El Contact Area Code: Not reported El Contact Phone Number: Not reported Permit Contact Person: Not reported Not reported Permit Contact Person Area Code: Permit Contact Person Phone Number: Not reported Federal Employer Id Number: Not reported # Of Employees: Not reported Reporting Year: Not reported Date Record Was Created: Not reported

WDS:

Name:	MI DEPT/TRANSPORTATION BLUE WATER BRIDGE
Address:	1410 ELMWOOD ST
City,State,Zip:	PORT HURON, MI 48060
Site Id:	MID981954738
WMD Id:	400562
Site Specific Name:	MI DEPT/TRANSPORTATON B04-377111 - I-94 EB OVER ST CLAIR RIVER CN RR
Mailing Address:	1410 ELMWOOD ST
Mailing City/State/Zip:	48060
Mailing County:	ST CLAIR

Map ID		ſ	MAP FINDINGS		
Direction Distance Elevation	Site	L	Da	atabase(s)	EDR ID Number EPA ID Number
A5 Target Property	MDOT- BLUE WATEF 1410 ELMWOOD ST. PORT HURON, MI	R BRIDG	E MIRGA	PART 201	S115659645 N/A
	Site 5 of 5 in cluster	A			
Actual: 601 ft.	RGA PART 201:	2012 2011 2010 2009 2008	MDOT- BLUE WATER BRIDGE1410 ELMWOOD ST.MDOT- BLUE WATER BRIDGE1410 ELMWOOD ST.	-	
B6 < 1/8 1 ft.	PETES CAR CARE 2402 PINE GROVE H PORT HURON, MI 48		EDR	Hist Auto	1022236115 N/A
111.	Site 1 of 5 in cluster	В			
Relative: Lower	EDR Hist Auto				
Actual: 600 ft.	Year: Name: 1979 PETES 1980 PETES 1982 PETES	CAR CA	RE Gasoline Service Stations		
B7 < 1/8 1 ft.	DUTY FREE AMERIC 2425 PINE GROVE A PORT HURON, MI 48	VE 3060		MI UST	U003325669 N/A
Relative:	Site 2 of 5 in cluster	В			
Relative: Lower Actual: 600 ft.	UST: Name: Address: City,State,Zip: Facility Type: Facility ID: Owner Name: Owner Address: Owner City: Owner State: Owner Zip: Owner Contact: Owner Phone: Contact Phone: Date of Collectio Accuracy: Horizontal Datun Accuracy Value Source: Point Line Area: Desc Category: Method of Collect District: Tank ID: Capacity: Tank Status:	n: n: Unit:	DUTY FREE AMERICAS 2425 PINE GROVE AVE PORT HURON 48060-2866 CLOSED 00035568 DUTY FREE AMERICAS 2425 PINEGROVE AVE PORT HURON MI 48060-2866 Not reported 9549867603 Donald Stoeckel (810) 987-7676 07/05/2009 10 NAD83 METERS STATE OF MICHIGAN POINT Not reported GPS Code Meas. Standard Positioning Service SA Off Region 1 - SE Michigan District Office 1 4000 Removed from Ground		

Database(s)

EDR ID Number **EPA ID Number**

U003325669

Substance: Install Date: Remove Date: Tank Number: Tank Details Compartments: Tank Release Detection: Pipe Release Detection: Piping Material: Piping Type: Tank Construction: Impressed Device: Latitude: Longitude:

Diesel 04/05/1990 05/11/2018 Not reported 42.99971 -82.43868

C8 PETES MARATHON CAR CARE

- 2308 PINE GROVE AVE < 1/8 PORT HURON, MI 48060
- 1 ft.

Site 1 of 3 in cluster C

Name:

Relative:	EDR Hist Auto
Lower	

Year: Actual: 1969 599 ft. 1970

1970	JIMS MARATHON SERVICE CENTER
1971	PETES MARATHON CAR CARE
1972	PETES MARATHON CAR CARE
1973	PETES MARATHON CAR CARE
1974	PETES MARATHON CAR CARE
1976	PETES MARATHON CAR CARE
1977	PETES MARATHON CAR CARE
1978	PETES MARATHON CAR CARE

JIMS MARATHON SERVICE CENTER

Type:

Gasoline Service Stations Gasoline Service Stations Gasoline Service Stations **Gasoline Service Stations Gasoline Service Stations**

UNITED 4006 TULSA OIL CORP B9 2401 PINE GROVE AVE

PORT HURON, MI 48060 < 1/8

1 ft.

Site 3 of 5 in cluster B

Relative:	UST:	
Lower	Name:	UNITED 4006 TULSA OIL CORP
Actual:	Address:	2401 PINE GROVE AVE
600 ft.	City,State,Zip:	PORT HURON 48060-2866
	Facility Type:	CLOSED
	Facility ID:	00011866
	Owner Name:	EMRO MARKETING CO
	Owner Address:	PO BOX 1500
	Owner City:	SPRINGFIELD
	Owner State:	ОН
	Owner Zip:	45501-1500
	Owner Contact:	Not reported
	Owner Phone:	9378643000
	Contact:	GARY CAMPBELL
	Contact Phone:	(317) 875-8500
	Date of Collection:	01/11/2001
	Accuracy:	100

1021636915 EDR Hist Auto N/A

MI UST U003322336 N/A

Database(s)

EDR ID Number EPA ID Number

UNITED 4006 TULSA OIL CORP (Continued)

Horizontal Datum: NAD83 Accuracy Value Unit: FEET Source: Point Line Area: POINT Desc Category: Method of Collection: District: Tank ID: 4 Capacity: 6000 Tank Status: Substance: Diesel Install Date: Remove Date: Tank Number: Tank Details Compartments: Tank Release Detection: Pipe Release Detection: **Piping Material:** Piping Type: Tank Construction: Impressed Device: Latitude: Longitude: Name: Address: City,State,Zip: Facility Type: Facility ID: **Owner Name:** Owner Address: Owner City: **Owner State:** OH Owner Zip: **Owner Contact:** Owner Phone: Contact: Contact Phone: Date of Collection: Accuracy: 100 Horizontal Datum: NAD83 Accuracy Value Unit: FEET Source: POINT Point Line Area: Desc Category: Method of Collection: District: Tank ID: 3 Capacity: 20000 Tank Status: Substance: Install Date: Remove Date: Tank Number: Tank Details Compartments: Tank Release Detection: Pipe Release Detection: Not reported

STATE OF MICHIGAN Plant Entrance (Freight) Address Matching-House Number Region 1 - SE Michigan District Office Removed from Ground 05/02/1968 01/01/1988 Not reported 43.00119 -82.43926 UNITED 4006 TULSA OIL CORP 2401 PINE GROVE AVE PORT HURON 48060-2866 CLOSED 00011866 EMRO MARKETING CO PO BOX 1500 SPRINGFIELD 45501-1500 Not reported 9378643000 GARY CAMPBELL (317) 875-8500 01/11/2001 STATE OF MICHIGAN Plant Entrance (Freight) Address Matching-House Number Region 1 - SE Michigan District Office Removed from Ground Gasoline, Other (UNLEADED) 05/02/1968 01/01/1988 Not reported Not reported Not reported

U003322336

Database(s)

EDR ID Number EPA ID Number

UNITED 4006 TULSA OIL CORP (Continued)

Piping Material: Not reported Not reported Piping Type: Tank Construction: Not reported Impressed Device: Not reported Latitude: 43.00119 -82.43926 Longitude: UNITED 4006 TULSA OIL CORP Name: Address: 2401 PINE GROVE AVE City,State,Zip: PORT HURON 48060-2866 Facility Type: CLOSED Facility ID: 00011866 Owner Name: EMRO MARKETING CO Owner Address: PO BOX 1500 Owner City: SPRINGFIELD Owner State: OH 45501-1500 Owner Zip: **Owner Contact:** Not reported Owner Phone: 9378643000 GARY CAMPBELL Contact: Contact Phone: (317) 875-8500 Date of Collection: 01/11/2001 Accuracy: 100 Horizontal Datum: NAD83 Accuracy Value Unit: FEET STATE OF MICHIGAN Source: Point Line Area: POINT Desc Category: Plant Entrance (Freight) Method of Collection: Address Matching-House Number District: Region 1 - SE Michigan District Office Tank ID: 2 Capacity: 20000 Tank Status: Removed from Ground Substance: Gasoline, Other (REGULAR) 05/02/1968 Install Date: 01/01/1988 Remove Date: Not reported Tank Number: Tank Details Compartments: Not reported Tank Release Detection: Not reported Pipe Release Detection: Not reported Not reported Piping Material: Piping Type: Not reported Tank Construction: Not reported Impressed Device: Not reported 43.00119 Latitude: -82.43926 Longitude: UNITED 4006 TULSA OIL CORP Name: 2401 PINE GROVE AVE Address: City,State,Zip: PORT HURON 48060-2866 Facility Type: CLOSED Facility ID: 00011866 EMRO MARKETING CO **Owner Name:** Owner Address: PO BOX 1500 Owner City: SPRINGFIELD **Owner State:** OH Owner Zip: 45501-1500

U003322336

Database(s)

EDR ID Number EPA ID Number

UNITED 4006 TULSA OIL CORP (Continued)

Owner Contact: Not reported 9378643000 Owner Phone: GARY CAMPBELL Contact: Contact Phone: (317) 875-8500 Date of Collection: 01/11/2001 Accuracy 100 Horizontal Datum: NAD83 Accuracy Value Unit: FEET Source: STATE OF MICHIGAN Point Line Area: POINT Desc Category: Plant Entrance (Freight) Method of Collection: Address Matching-House Number Region 1 - SE Michigan District Office District: Tank ID: 1 Capacity: 8000 Tank Status: Removed from Ground Gasoline, Other (PREMIUM) Substance: 05/02/1968 Install Date: Remove Date: 01/01/1988 Tank Number: Not reported Tank Details Compartments: Not reported Tank Release Detection: Not reported Pipe Release Detection: Not reported **Piping Material:** Not reported Not reported Piping Type: Tank Construction: Not reported Impressed Device: Not reported Latitude: 43.00119 Longitude: -82.43926

D10 AMOCO OIL CO

2539 PINE GROVE AVE

< 1/8 PORT HURON, MI 48060

1 ft.

Site 1 of 6 in cluster D

Relative:	RCRA NonGen / NLR:		
Lower	Date Form Received by Agen	cy:	1
Actual:	Handler Name:	AMOCO OIL CO	
600 ft.	Handler Address:		:
	Handler City,State,Zip:		
	EPA ID:		
	Contact Name:		
	Contact Address:		1
	Contact City,State,Zip:		
	Contact Telephone:		
	Contact Fax:		
	Contact Email:		
	Contact Title:		
	EPA Region:		
	Land Type:		
	Federal Waste Generator Des	scription:	
	Non-Notifier:		
	Biennial Report Cycle:		
	Accessibility:		
	Active Site Indicator:		
	State District Owner:		
	State District:		

U003322336

RCRA NonGen / NLR	
FINDS	
ECHO	

1000466098 MID985608249

20011101

2539 PINE GROVE AVE PORT HURON, MI 48060 MID985608249 **KEVIN ENDRISS** 2539 PINE GROVE AVE PORT HURON, MI 48060 419-842-1553 Not reported Not reported Not reported 05 Private Not a generator, verified Not reported Not reported Not reported Not reported Not reported Not reported

Database(s)

EDR ID Number EPA ID Number

AMOCO OIL CO (Continued)

Mailing Address	
Mailing Address:	P O BOX 352917
Mailing City,State,Zip:	TOLEDO, OH 43635
Owner Name:	AMOCO OIL CO
Owner Type:	Private
Operator Name:	AMOCO OIL CO
Operator Type:	Private
Short-Term Generator Activity:	No
Importer Activity:	No
Mixed Waste Generator:	No
Transporter Activity:	No
Transfer Facility Activity:	No
Recycler Activity with Storage:	No
Small Quantity On-Site Burner Exemption:	No
Smelting Melting and Refining Furnace Exemption:	No
Underground Injection Control:	No
Off-Site Waste Receipt:	No
Universal Waste Indicator:	No
	No
Universal Waste Destination Facility:	
Federal Universal Waste:	No
Active Site Fed-Reg Treatment Storage and Disposal Facility:	Not reported
Active Site Converter Treatment storage and Disposal Facility:	Not reported
Active Site State-Reg Treatment Storage and Disposal Facility:	Not reported
Active Site State-Reg Handler:	
Federal Facility Indicator:	Not reported
Hazardous Secondary Material Indicator:	NN
Sub-Part K Indicator:	Not reported
Commercial TSD Indicator:	No
Treatment Storage and Disposal Type:	Not reported
2018 GPRA Permit Baseline:	Not on the Baseline
2018 GPRA Renewals Baseline:	Not on the Baseline
Permit Renewals Workload Universe:	Not reported
Permit Workload Universe:	Not reported
Permit Progress Universe:	Not reported
Post-Closure Workload Universe:	Not reported
Closure Workload Universe:	Not reported
202 GPRA Corrective Action Baseline:	No
Corrective Action Workload Universe:	No
Subject to Corrective Action Universe:	No
Non-TSDFs Where RCRA CA has Been Imposed Universe:	No
TSDFs Potentially Subject to CA Under 3004 (u)/(v) Universe:	No
TSDFs Only Subject to CA under Discretionary Auth Universe:	No
Corrective Action Priority Ranking:	No NCAPS ranking
Environmental Control Indicator:	No
Institutional Control Indicator:	No
Human Exposure Controls Indicator:	N/A
Groundwater Controls Indicator:	N/A
Operating TSDF Universe:	Not reported
Full Enforcement Universe:	Not reported
Significant Non-Complier Universe:	No
Unaddressed Significant Non-Complier Universe:	No
Addressed Significant Non-Complier Universe:	No
Significant Non-Complier With a Compliance Schedule Universe:	No
Financial Assurance Required:	Not reported
Handler Date of Last Change:	20110303
Recognized Trader-Importer:	No
Recognized Trader-Exporter:	No
Importer of Spent Lead Acid Batteries:	No
· · ·	

1000466098

Database(s)

EDR ID Number EPA ID Number

Exporter of Spent Lead Acid Batter Recycler Activity Without Storage:	Not reported	
Manifest Broker: Sub-Part P Indicator:	Not reported No	
Hazardous Waste Summary:		
Waste Code:	D001	
Waste Description:	IGNITABLE WASTE	
Handler - Owner Operator:		
Owner/Operator Indicator:	Owner	
Owner/Operator Name:	AMOCO OIL CO	
Legal Status:	Private	
Date Became Current:	19700101	
Date Ended Current:	Not reported	
Owner/Operator Address:	Not reported	
Owner/Operator City,State,Zip:	Not reported	
Owner/Operator Telephone:	Not reported	
Owner/Operator Telephone Ext:	Not reported	
Owner/Operator Fax:	Not reported	
Owner/Operator Email:	Not reported	
Owner/Operator Indicator:	Operator	
Owner/Operator Name:	BP PRODUCTS NORTH AMERICA	
Legal Status:	Private	
Date Became Current:	20021101	
Date Ended Current:	Not reported	
Owner/Operator Address:	Not reported	
Owner/Operator City,State,Zip:	Not reported	
Owner/Operator Telephone:	Not reported	
Owner/Operator Telephone Ext:	Not reported	
Owner/Operator Fax:	Not reported	
Owner/Operator Email:	Not reported	
Owner/Operator Indicator:	Owner	
Owner/Operator Name:	AMOCO OIL CO	
Legal Status:	Private	
Date Became Current:	19700101 Not reported	
Date Ended Current:	Not reported	
Owner/Operator Address: Owner/Operator City,State,Zip:	Not reported Not reported	
Owner/Operator Telephone:	Not reported	
Owner/Operator Telephone Ext:	Not reported	
Owner/Operator Fax:	Not reported	
Owner/Operator Email:	Not reported	
Owner/Operator Indicator:	Operator	
Owner/Operator Name:	BP PRODUCTS NORTH AMERICA	
Legal Status:	Private	
Date Became Current:	20021101	
Date Ended Current:	Not reported	
Owner/Operator Address:	Not reported	
Owner/Operator City,State,Zip:	Not reported	
Owner/Operator Telephone:	Not reported	

Database(s)

EDR ID Number EPA ID Number

AMOCO OIL CO (Continued)

Owner/Operator Fax: Owner/Operator Email:

Owner/Operator Indicator: Owner/Operator Name: Legal Status: Date Became Current: Date Ended Current: Owner/Operator Address: Owner/Operator City,State,Zip: Owner/Operator Telephone: Owner/Operator Telephone Ext: Owner/Operator Fax: Owner/Operator Email:

Owner/Operator Indicator: Owner/Operator Name: Legal Status: Date Became Current: Date Ended Current: Owner/Operator Address: Owner/Operator City,State,Zip: Owner/Operator Telephone: Owner/Operator Telephone Ext: Owner/Operator Fax: Owner/Operator Email:

Owner/Operator Indicator: Owner/Operator Name: Legal Status: Date Became Current: Date Ended Current: Owner/Operator Address: Owner/Operator Telephone: Owner/Operator Telephone Ext: Owner/Operator Fax: Owner/Operator Email:

Owner/Operator Indicator: Owner/Operator Name: Legal Status: Date Became Current: Date Ended Current: Owner/Operator Address: Owner/Operator City,State,Zip: Owner/Operator Telephone: Owner/Operator Telephone Ext: Owner/Operator Fax: Owner/Operator Email:

Historic Generators: Receive Date: Handler Name: AMOCO OIL CO Federal Waste Generator Description: State District Owner: Large Quantity Handler of Universal Waste: Not reported Not reported

Owner BP PRODUCTS NORTH AMERICA Private 20021101 Not reported Not reported

Owner BP PRODUCTS NORTH AMERICA Private 20021101 Not reported Operator

AMOCO OIL CO Private 19700101 Not reported Not reported Not reported Not reported Not reported Not reported Not reported

Operator AMOCO OIL CO Private 19700101 Not reported Not reported Not reported Not reported Not reported Not reported Not reported

19910305

Small Quantity Generator Not reported No

Database(s)

EDR ID Number EPA ID Number

1000466098

AMOCO OIL CO (Continued)

Recognized Trader Recognized Trader Spent Lead Acid Ba Spent Lead Acid Ba Current Record: Non Storage Recycl Electronic Manifest I	Exporter: ttery Importer: ttery Exporter: er Activity:		No No No Not reported Not reported
Receive Date: Handler Name:	AMOCO OIL C		20011101
Federal Waste Gene	erator Description:		Not a generator, verified
State District Owner			Not reported
Large Quantity Hand			No
Recognized Trader	•		No No
Spent Lead Acid Ba			No
Spent Lead Acid Ba			No
Current Record:			Yes
Non Storage Recycl	er Activity:		Not reported
Electronic Manifest I	Broker:		Not reported
List of NAICS Codes an NAICS Code: NAICS Description:	. 44	4711 ASOLINE STATI	ONS WITH CONVENIENCE STORES
Facility Has Received N Violations:	Notices of Violations		No Violations Found
Evaluation Action Sum	marv		
Evaluations:			No Evaluations Found
FINDS: Registry ID:	110003654242	2	
Click Here:			
C ev ar pr cc <u>C</u>	CRAInfo is a nation onservation and Re vents and activities nd treat, store, or di- ogram staff to track prrective action activi- lick this hyperlink w	nal information sy ecovery Act (RCF related to facilitie spose of hazardo the notification, vities required ur while viewing on y	our computer to access
	dditional FINDS: de	tail in the EDR S	ite Report.
ECHO: 1000466098 Envid: 10003654242 DFR URL: http://echo.epa Name: AMOCO OIL C Address: 2539 PINE GR City,State,Zip: PORT HURON			OVE AVE

Database(s)

EDR ID Number EPA ID Number

D11	DROUILLAI 2539 PINEG	RDS STANDARD SERVICE	EDR Hist Auto	1020665785 N/A
< 1/8 1 ft.		ON, MI 48060		
111.	Site 2 of 6 i	n cluster D		
Relative: Lower	EDR Hist	Auto		
Actual: 600 ft.	Year: 1977 1978 1979 1980 1982 1983 1986 1987 1988 1989 1990 1991 1992 1993 1994 1996 2005 2006 2007 2008 2009 2010 2011 2011 2011 2011 2012 2012	Name: DROUILLARDS STANDARD SERVICE DROUILLARDS STANDARD SERVICE DROUILLARDS STANDARD SERVICE DROUILLARDS STANDARD SERVICE DROUILLARDS STANDARD SERVICE DROUILLARDS STANDARD SERVICE MATHIS STANDARD INC MATHIS STANDARD INC BRIDGE SIDE AMOCO SUNRISE CONVENIENCE STORES SUNRISE CONVENIENCE STORES AMOCO SERVICE STATION SUNRISE CONVENIENCE STORES AMOCO SERVICE STATION FOSTER BLUE WATER OIL LLC AMOCO SERVICE STATION FOSTER BLUE WATER OIL LLC SUNRISE CONVENIENCE STORES AMOCO SERVICE STATION SUNRISE CONVENIENCE STORES AMOCO SERVICE S	Type: Gasoline Service Stations Gasoline Service Stations, NEC Gasoline Service Stations, NEC Convenience Stores Gasoline Service Stations, NEC Gasoline Service Stations, NEC	

2014 FOSTER BLUE WATER OIL LLC

E12 ECOLAB

1720 HANCOCK STREET 1/8 PORT HURON, MI 48060

< 1/8 1 ft.

Site 1 of 5 in cluster E

Relative: Lower	RCRA-VSQG: Date Form Received by Agency:	
Actual: 600 ft.	Handler Name: Handler Address: Handler City,State,Zip: EPA ID: Contact Name: Contact Address: Contact City,State,Zip: Contact Telephone:	ECOLAB

RCRA-VSQG 1018276120 FINDS MIK212631139 ECHO

20151202

Gasoline Service Stations, NEC

1720 HANCOCK STREET PORT HURON, MI 48060 MIK212631139 ROBERT J PERKINS Not reported Not reported 360-991-0117

EDR ID Number Database(s) EPA ID Number

ECOLAB (Continued)

Contact Fax: Contact Email: Contact Title: EPA Region: Land Type: Federal Waste Generator Description: Non-Notifier: **Biennial Report Cycle:** Accessibility: Active Site Indicator: State District Owner: State District: Mailing Address: Mailing City, State, Zip: Owner Name: Owner Type: **Operator Name:** Operator Type: Short-Term Generator Activity: Importer Activity: Mixed Waste Generator: Transporter Activity: Transfer Facility Activity: Recycler Activity with Storage: Small Quantity On-Site Burner Exemption: Smelting Melting and Refining Furnace Exemption: **Underground Injection Control:** Off-Site Waste Receipt: Universal Waste Indicator: Universal Waste Destination Facility: Federal Universal Waste: Active Site Fed-Reg Treatment Storage and Disposal Facility: Active Site Converter Treatment storage and Disposal Facility: Active Site State-Reg Treatment Storage and Disposal Facility: Active Site State-Reg Handler: Federal Facility Indicator: Hazardous Secondary Material Indicator: Sub-Part K Indicator: Commercial TSD Indicator: Treatment Storage and Disposal Type: 2018 GPRA Permit Baseline: 2018 GPRA Renewals Baseline: Permit Renewals Workload Universe: Permit Workload Universe: Permit Progress Universe: Post-Closure Workload Universe: Closure Workload Universe: 202 GPRA Corrective Action Baseline: Corrective Action Workload Universe: Subject to Corrective Action Universe: Non-TSDFs Where RCRA CA has Been Imposed Universe: TSDFs Potentially Subject to CA Under 3004 (u)/(v) Universe: TSDFs Only Subject to CA under Discretionary Auth Universe: Corrective Action Priority Ranking: Environmental Control Indicator: Institutional Control Indicator: Human Exposure Controls Indicator:

1018276120

636-680-2596 R.PERKINS@ERLLC.COM Not reported 05 Private Conditionally Exempt Small Quantity Generator Not reported Not reported Not reported Handler Activities Not reported Not reported 371 WABASHA STREET SAINT PAUL, MN 55102 ECOLAB Private ECOLAB Private No Not reported Not reported Not reported Not reported NN Not reported No Not reported Not on the Baseline Not on the Baseline Not reported Not reported Not reported Not reported Not reported No No No No No No No NCAPS ranking No No

N/A

Database(s)

EDR ID Number EPA ID Number

1018276120

ECOLAB (Continued)

Groundwater Controls Indicator: Operating TSDF Universe: Full Enforcement Universe: Significant Non-Complier Universe: Unaddressed Significant Non-Complier Significant Non-Complier With a Cor Financial Assurance Required: Handler Date of Last Change: Recognized Trader-Importer: Recognized Trader-Exporter: Importer of Spent Lead Acid Batterie Exporter of Spent Lead Acid Batterie Recycler Activity Without Storage: Manifest Broker: Sub-Part P Indicator:	· Universe: npliance Schedule Universe: s:	N/A Not reported No No No No Not reported 20151209 No No No No No No No No t reported Not reported Not reported No
Hazardous Waste Summary:		
Waste Code:	D001	
Waste Description:	IGNITABLE WASTE	
Handler - Owner Operator:	0	
Owner/Operator Indicator:	Operator	
Owner/Operator Name:	ECOLAB	
Legal Status: Date Became Current:	Private 2015112	5
Date Ended Current:		
Owner/Operator Address:	Not repor	
Owner/Operator City,State,Zip:	Not repor Not repor	
Owner/Operator Telephone:	Not repor	
Owner/Operator Telephone Ext:	Not repor	
Owner/Operator Fax:	Not repor	
Owner/Operator Email:	Not repor	
Owner/Operator Indicator:	Owner	
Owner/Operator Name:	ECOLAB	
Legal Status:	Private	
Date Became Current:	2015112	5
Date Ended Current:	Not repor	
Owner/Operator Address:	Not repor	
Owner/Operator City,State,Zip:	Not repor	
Owner/Operator Telephone:	Not repor	rted
Owner/Operator Telephone Ext:	Not repor	rted
Owner/Operator Fax:	Not repor	rted
Owner/Operator Email:	Not repor	rted
Historic Generators:		
Receive Date:	20151202	2
Handler Name: ECOLAB	20131202	-
Federal Waste Generator Descriptio	n: Condition	ally Exempt Small Quantity Generator
State District Owner:	Not repor	
Large Quantity Handler of Universal	•	
Recognized Trader Importer:	No	
Recognized Trader Exporter:	No	
Spent Lead Acid Battery Importer:	No	

Map ID Direction			MAP FIND	NINGS			
Distance Elevation	Site				Da	tabase(s)	EDR ID Number EPA ID Number
	ECOLAB (Continued)						1018276120
	Spent Lead Acid Bat	tory Exporter		No			10102/0120
	Current Record: Non Storage Recycle Electronic Manifest E	er Activity:		Yes Not reported Not reported			
		Slokei.		Not reported			
	List of NAICS Codes ar NAICS Code: NAICS Description:	nd Descriptions:	325998	CELLANEOUS CHEMICAL	L PRODUCT	- AND PRE	PARATION MANUFACTURING
	Facility Has Received N Violations:	lotices of Violat	tions:	No Violations Found			
	Evaluation Action Sumr Evaluations:	nary:		No Evaluations Found			
	FINDS: Registry ID:	110067206	6589				
	Click Here:						
	Environmental Interest/	Information Sys	stem:				
	Co ev an pro	onservation and vents and activit nd treat, store, c ogram staff to t	d Recovery Act (RC ties related to facilit or dispose of hazard	system that supports the Re CRA) program through the tr ties that generate, transport dous waste. RCRAInfo allow n, permit, compliance, and under RCRA.	racking of t,		
			nk while viewing on a detail in the EDR	your computer to access Site Report.			
	ECHO:		1010070400				
	Envid: Registry ID:		1018276120 110067206589	9			
	DFR URL:		http://echo.epa	a.gov/detailed-facility-report	t?fid=11006	7206589	
	Name: Address:		ECOLAB 1720 HANCO	OV OTDEET			
	City,State,Zip:		PORT HURON				
							· · · · · · · · · · · · · · · · · · ·
D13	AMOCO OIL CO 124 FRANKLIN RD					MI UST	U003324832 N/A
< 1/8	PORT HURON, MI 48060)					
1 ft.	Site 3 of 6 in cluster D						
Relative:	UST:						
Lower	Name:		AMOCO OIL CO				
Actual:	Address:		124 FRANKLIN R				
600 ft.	City,State,Zip: Facility Type:		PORT HURON 48 CLOSED	8060			
	Facility ID:		00021293				
	Owner Name:		AMOCO PETRO	LEUM PRODUCTS			
	Owner Address:		17187 N LAUREL	_ PARK STE 365			
	Owner City: Owner State:		LIVONIA MI				
	Owner Zip:		48152-3954				

Database(s)

EDR ID Number EPA ID Number

U003324832

AMOCO OIL CO (Continued)

Owner Contact: Not reported 7349537013 Owner Phone: Contact: J.E. WESTON Contact Phone: (313) 855-8388 Date of Collection: Not reported Accuracy: 15 Horizontal Datum: NAD83 METERS Accuracy Value Unit: Source: STATE OF MICHIGAN Point Line Area: POINT Desc Category: Not reported Method of Collection: Interpolation-Map District: Region 1 - SE Michigan District Office Tank ID: 1 2000 Capacity: Closed in Ground Tank Status: Not reported Substance: Install Date: 06/02/1975 Remove Date: 01/01/1975 Not reported Tank Number: Not reported Tank Details Compartments: Tank Release Detection: Not reported Not reported Pipe Release Detection: Not reported Piping Material: Not reported Piping Type: Tank Construction: Not reported Impressed Device: Not reported 43.00084 Latitude: -82.43795 Longitude:

D14 SUNRISE STORE #56 2539 PINE GROVE AVE

< 1/8	PORT HURON, MI 48060
1 ft.	

Site 4 of 6 in cluster D

Relative:	LUST:		
Lower	Name:	SUNRISE STORE #56	
Actual:	Address:	2539 PINE GROVE AVE	
600 ft.	City,State,Zip:	PORT HURON, MI 48060-	
	Facility ID:	00005750	
	Source:	STATE OF MICHIGAN	
	Owner Name:	SunriseStores LLC	
	Owner Address:	Not reported	
	Owner City,St,Zip:	UNKNOWN, MI	
	Owner Contact:	Not reported	
	Owner Phone:	Not reported	
	Country:	USA	
	District:	Warren	
	Site Name:	Amoco #5396	
	Latitude:	43.00117	
	Longitude:	-82.43918	
	Date of Collection:	08/06/2005	
	Method of Collection:	GPS Code Meas. Standard Positioning Service SA Off	
	Accuracy:	100	
	Accuracy Value Unit:	FEET	
	Horizontal Data:	NAD83	
	Point Line Area:	POINT	

MI LUST U003329844 MI UST N/A MI INVENTORY MI Financial Assurance MI WDS

Database(s)

EDR ID Number EPA ID Number

SUNRISE STORE #56 (Continued)

UST:

Desc Category: Plant Entrance (Freight) Regulatory Program: Not reported **Risk Condition:** Not reported Project Manager: Not reported Senate District: Not reported Not reported House District: US Congressional District: Not reported Leak Number: C-0187-89 Release Date: 05/17/1989 Substance Released: Not reported **Release Status:** Closed 09/26/1996 Release Closed Date: SUNRISE STORE #56 Name: Address: 2539 PINE GROVE AVE PORT HURON 48060-2868 City,State,Zip: Facility Type: ACTIVE Facility ID: 00005750 SUNRISE STORES LLC **Owner Name:** Owner Address: 69245 BURKE DR Owner City: RICHMOND Owner State: MI 48062-1551 Owner Zip: Not reported **Owner Contact: Owner Phone:** 5867273996 Contact: Joe Gurzick Contact Phone: (586) 248-7139 Date of Collection: 08/06/2005 100 Accuracy: Horizontal Datum: NAD83 Accuracy Value Unit: FEET STATE OF MICHIGAN Source: POINT Point Line Area: Desc Category: Plant Entrance (Freight) Method of Collection: GPS Code Meas. Standard Positioning Service SA Off District: Region 1 - SE Michigan District Office Tank ID: 8 Capacity: 12000 Tank Status: Currently In Use Gasoline Substance: Install Date: 04/28/1986 Remove Date: Not reported Tank Number: Not reported Not reported Tank Details Compartments: Tank Release Detection: Not reported Pipe Release Detection: Not reported Piping Material: Not reported Piping Type: Not reported Tank Construction: Not reported Impressed Device: Not reported Latitude: 43.00117 Longitude: -82.43918 SUNRISE STORE #56 Name: Address: 2539 PINE GROVE AVE PORT HURON 48060-2868 City,State,Zip:

U003329844

Database(s)

EDR ID Number EPA ID Number

U003329844

SUNRISE STORE #56 (Continued)

Facility Type: Facility ID: Owner Name: Owner Address: Owner City: Owner State: Owner Zip: Owner Contact: Owner Phone: Contact: Contact Phone: Date of Collection: Accuracy: Horizontal Datum: Accuracy Value Unit: Source: Point Line Area: Desc Category: Method of Collection: District: Tank ID: Capacity: Tank Status: Substance: Install Date: Remove Date: Tank Number: Tank Details Compartments: Tank Release Detection: Pipe Release Detection: Piping Material: Piping Type: Tank Construction: Impressed Device: Latitude: Longitude: Name: Address: City,State,Zip: Facility Type: Facility ID: Owner Name: Owner Address: Owner City: **Owner State:** Owner Zip: **Owner Contact: Owner Phone:** Contact: Contact Phone: Date of Collection: Accuracy: Horizontal Datum: Accuracy Value Unit:

Source: Point Line Area: ACTIVE 00005750 SUNRISE STORES LLC 69245 BURKE DR RICHMOND MI 48062-1551 Not reported 5867273996 Joe Gurzick (586) 248-7139 08/06/2005 100 NAD83 FEET STATE OF MICHIGAN POINT Plant Entrance (Freight) GPS Code Meas. Standard Positioning Service SA Off Region 1 - SE Michigan District Office 7 12000 Currently In Use Gasoline 01/01/1989 Not reported 43.00117 -82.43918 SUNRISE STORE #56 2539 PINE GROVE AVE PORT HURON 48060-2868 ACTIVE 00005750 SUNRISE STORES LLC 69245 BURKE DR RICHMOND MI 48062-1551 Not reported 5867273996 Joe Gurzick (586) 248-7139 08/06/2005 100 NAD83 FEET STATE OF MICHIGAN POINT

TC6947026.2s Page 38

Database(s) EPA ID

EDR ID Number EPA ID Number

SUNRISE STORE #56 (Continued)

U003329844

Desc Category: Plant Entrance (Freight) Method of Collection: GPS Code Meas. Standard Positioning Service SA Off District: Region 1 - SE Michigan District Office Tank ID: 6 Capacity: 12000 Currently In Use Tank Status: Gasoline Substance: Install Date: 01/01/1989 Not reported Remove Date: Tank Number: Not reported Tank Details Compartments: Not reported Tank Release Detection: Not reported Pipe Release Detection: Not reported Piping Material: Not reported Piping Type: Not reported Tank Construction: Not reported Impressed Device: Not reported Latitude: 43.00117 Longitude: -82.43918 Name: SUNRISE STORE #56 Address: 2539 PINE GROVE AVE PORT HURON 48060-2868 City,State,Zip: Facility Type: ACTIVE Facility ID: 00005750 Owner Name: SUNRISE STORES LLC Owner Address: 69245 BURKE DR Owner City: RICHMOND **Owner State:** MI 48062-1551 Owner Zip: **Owner Contact:** Not reported **Owner Phone:** 5867273996 Contact: Joe Gurzick Contact Phone: (586) 248-7139 08/06/2005 Date of Collection: 100 Accuracy: Horizontal Datum: NAD83 Accuracy Value Unit: FEET STATE OF MICHIGAN Source: Point Line Area: POINT Desc Category: Plant Entrance (Freight) Method of Collection: GPS Code Meas. Standard Positioning Service SA Off District: Region 1 - SE Michigan District Office Tank ID: 5 8000 Capacity: Tank Status: Removed from Ground Substance: Gasoline Install Date: 04/29/1971 Remove Date: 08/09/1990 Tank Number: Not reported Tank Details Compartments: Not reported Tank Release Detection: Not reported Not reported Pipe Release Detection: **Piping Material:** Not reported Piping Type: Not reported Tank Construction: Not reported Impressed Device: Not reported

Database(s)

EDR ID Number EPA ID Number

U003329844

SUNRISE STORE #56 (Continued)

Latitude: 43.00117 -82.43918 Longitude: Name: Address: City,State,Zip: Facility Type: ACTIVE Facility ID: 00005750 Owner Name: Owner Address: Owner City: Owner State: MI Owner Zip: **Owner Contact:** Owner Phone: Contact: Contact Phone: Date of Collection: Accuracy: 100 NAD83 Horizontal Datum: Accuracy Value Unit: FEET Source: Point Line Area: POINT Desc Category: Method of Collection: District: Tank ID: 4 Capacity: 8000 Tank Status: Substance: Gasoline Install Date: Remove Date: Tank Number: Tank Details Compartments: Tank Release Detection: Pipe Release Detection: Piping Material: Piping Type: Tank Construction: Impressed Device: Latitude: 43.00117 Longitude: -82.43918 Name: Address: City,State,Zip: Facility Type: ACTIVE Facility ID: 00005750 **Owner Name:** Owner Address: Owner City: Owner State: MI Owner Zip: **Owner Contact:** Owner Phone: Contact: Joe Gurzick Contact Phone: (586) 248-7139

SUNRISE STORE #56 2539 PINE GROVE AVE PORT HURON 48060-2868 SUNRISE STORES LLC 69245 BURKE DR RICHMOND 48062-1551 Not reported 5867273996 Joe Gurzick (586) 248-7139 08/06/2005 STATE OF MICHIGAN Plant Entrance (Freight) GPS Code Meas. Standard Positioning Service SA Off Region 1 - SE Michigan District Office Removed from Ground 04/28/1965 08/09/1990 Not reported SUNRISE STORE #56 2539 PINE GROVE AVE PORT HURON 48060-2868 SUNRISE STORES LLC 69245 BURKE DR RICHMOND 48062-1551 Not reported 5867273996

TC6947026.2s Page 40

Database(s)

EDR ID Number EPA ID Number

SUNRISE STORE #56 (Continued)

U003329844

Date of Collection: 08/06/2005 100 Accuracy: Horizontal Datum: NAD83 Accuracy Value Unit: FEET STATE OF MICHIGAN Source: POINT Point Line Area: Desc Category: Plant Entrance (Freight) Method of Collection: GPS Code Meas. Standard Positioning Service SA Off District: Region 1 - SE Michigan District Office Tank ID: 3 8000 Capacity: Removed from Ground Tank Status: Substance: Gasoline Install Date: 04/28/1965 Remove Date: 08/09/1990 Tank Number: Not reported Tank Details Compartments: Not reported Tank Release Detection: Not reported Pipe Release Detection: Not reported **Piping Material:** Not reported Piping Type: Not reported Tank Construction: Not reported Impressed Device: Not reported Latitude: 43.00117 Longitude: -82.43918 Name: SUNRISE STORE #56 Address: 2539 PINE GROVE AVE City,State,Zip: PORT HURON 48060-2868 Facility Type: ACTIVE Facility ID: 00005750 SUNRISE STORES LLC Owner Name: **Owner Address:** 69245 BURKE DR Owner City: RICHMOND Owner State: MI 48062-1551 Owner Zip: Owner Contact: Not reported **Owner Phone:** 5867273996 Contact: Joe Gurzick Contact Phone: (586) 248-7139 Date of Collection: 08/06/2005 Accuracy: 100 Horizontal Datum: NAD83 Accuracy Value Unit: FEET STATE OF MICHIGAN Source: POINT Point Line Area: Desc Category: Plant Entrance (Freight) Method of Collection: GPS Code Meas. Standard Positioning Service SA Off District: Region 1 - SE Michigan District Office Tank ID: 2 Capacity: 8000 Tank Status: Removed from Ground Substance: Gasoline Install Date: 04/28/1965 Remove Date: 08/09/1990 Not reported Tank Number: Tank Details Compartments: Not reported

Map ID Direction Distance Elevation Site MAP FINDINGS

Database(s)

EDR ID Number **EPA ID Number**

SUNRISE STORE #56 (Continued)

Name:

Name:

Township:

Data Source:

Location ID:

District:

Port Huron

Not reported

Warren

50622

Tank Release Detection: Not reported Not reported Pipe Release Detection: Piping Material: Not reported Piping Type: Not reported Tank Construction: Not reported Impressed Device: Not reported 43.00117 Latitude: -82.43918 Longitude: SUNRISE STORE #56 Address: 2539 PINE GROVE AVE City,State,Zip: PORT HURON 48060-2868 Facility Type: ACTIVE Facility ID: 00005750 SUNRISE STORES LLC **Owner Name:** Owner Address: 69245 BURKE DR Owner City: RICHMOND **Owner State:** MI Owner Zip: 48062-1551 Not reported **Owner Contact:** 5867273996 Owner Phone: Contact: Joe Gurzick Contact Phone: (586) 248-7139 Date of Collection: 08/06/2005 Accuracy: 100 Horizontal Datum: NAD83 Accuracy Value Unit: FEET Source: STATE OF MICHIGAN Point Line Area: POINT Desc Category: Plant Entrance (Freight) Method of Collection: GPS Code Meas. Standard Positioning Service SA Off District: Region 1 - SE Michigan District Office Tank ID: 1 Capacity: 500 Removed from Ground Tank Status: Used Oil Substance: Install Date: 04/28/1984 Remove Date: 08/09/1990 Tank Number: Not reported Tank Details Compartments: Not reported Tank Release Detection: Not reported Pipe Release Detection: Not reported **Piping Material:** Not reported Not reported Piping Type: Tank Construction: Not reported Impressed Device: Not reported Latitude: 43.00117 Longitude: -82.43918 INVENTORY: SUNRISE STORE #56 Address: 2539 PINE GROVE AVE PORT HURON, MI 48060 City,State,Zip:

U003329844

.....

Database(s)

EDR ID Number **EPA ID Number**

U003329844

SUNRISE STORE #56 (Continued)

Lust Name: Amoco #5396 Regulatory Program13 Release Status: Closed Project Manager: Owens, Paul Latitude: 43.00117 Longitude: -82.43918

FINANCIAL ASSURANCE 3:

Name:	SUNRISE STORE #56	
Address:	2539 PINE GROVE AVE	
City,State,Zip:	PORT HURON, MI 48060-2868	
Facility ID:	00005750	
Exempt:	No	
Expiration Date:	10/01/2020	
Bond Rating Tests:	Not reported	
Commerical Insurance:	Not reported	
Guarantee:	Not reported	
Letter of Credit:	Not reported	
Risk Retention Group:	Not reported	
Self Insurance:	Not reported	
State Funds:	CHECKED	
Surety Bond:	Not reported	
Trust Funds:	Not reported	
Year:	2019	

WDS:

VD0.	
Name:	AMOCO OIL CO
Address:	2539 PINE GROVE AVE
City,State,Zip:	PORT HURON, MI 48060
Site Id:	MID985608249
WMD Id:	404716
Site Specific Name:	AMOCO OIL CO 5396
Mailing Address:	P O BOX 352917
Mailing City/State/Zip:	43635
Mailing County:	Not reported

B15 **USA PETROLEUM CORPORATION** 2432 PINE GROVE AVE

< 1/8 PORT HURON, MI 48060

1 ft.

Site 4 of 5 in cluster B

Relative: Lower	EDR Hist	Auto
Actual:	Year:	Name:
599 ft.	1992	USA PETROLEUM CORPORATION
	1993	USA PETROLEUM CORPORATION
	1994	USA PETROLEUM CORPORATION
	1995	USA PETROLEUM CORPORATION
	1996	USA PETROLEUM CORPORATION
	1997	USA PETROLEUM CORPORATION
	1998	USA PETROLEUM CORPORATION
	1999	USA PETROLEUM CORPORATION
	2000	USA PETROLEUM CORPORATION
	2001	USA PETROLEUM CORPORATION
	2002	USA PETROLEUM CORPORATION
	2003	USA PETROLEUM CORPORATION

Type:

Gasoline Service Stations, NEC Gasoline Service Stations, NEC

EDR Hist Auto 1020933668 N/A

Map ID	MAP FINDINGS	
Direction Distance Elevation	Site	EDR ID Number Database(s) EPA ID Number
	USA PETROLEUM CORPORATION (Continued)	1020933668
		e Service Stations, NEC e Service Stations, NEC
B16	USA STATION #315	RCRA-VSQG 1004722484
< 1/8	2432 PINE GROVE AVE PORT HURON, MI 48060	MI LUST MI0000992917 MI UST
1 ft.	Site 5 of 5 in cluster B	MI INVENTORY FINDS ECHO
Relative: Lower		MIWDS
Actual: 599 ft.	RCRA-VSQG: Date Form Received by Agency:	19941227
	Handler Name: USA STATION #315 Handler Address:	2432 PINE GROVE AVE
	Handler City,State,Zip:	PORT HURON, MI 48060
	EPA ID:	MI0000992917
	Contact Name: Contact Address:	SRIKANTH DASAPPA 2432 PINE GROVE AVE
	Contact City,State,Zip:	PORT HURON, MI 48060
	Contact Telephone:	818-865-9200
	Contact Fax:	Not reported
	Contact Email: Contact Title:	Not reported Not reported
	EPA Region:	05
	Land Type:	Private
	Federal Waste Generator Description:	Conditionally Exempt Small Quantity Generator
	Non-Notifier: Biennial Report Cycle:	Not reported Not reported
	Accessibility:	Not reported
	Active Site Indicator:	Handler Activities
	State District Owner:	Not reported
	State District: Mailing Address:	Not reported 30101 AGOURA COURT SUITE 200
	Mailing City, State, Zip:	AGOURA HILLS, CA 91301
	Owner Name:	USA PETROLEUM CORPORATION MI0000992917
	Owner Type:	
	Operator Name: Operator Type:	USA PETROLEUM CORPORATION MI0000992917 Private
	Short-Term Generator Activity:	No
	Importer Activity:	No
	Mixed Waste Generator: Transporter Activity:	No No
	Transfer Facility Activity:	No
	Recycler Activity with Storage:	No
	Small Quantity On-Site Burner Exemption:	No
	Smelting Melting and Refining Furnace Exemption: Underground Injection Control:	No No
	Off-Site Waste Receipt:	No
	Universal Waste Indicator:	No
	Universal Waste Destination Facility:	No
	Federal Universal Waste: Active Site Fed-Reg Treatment Storage and Disposal Facility:	No Not reported
	Active Site Converter Treatment storage and Disposal Facility:	Not reported
	Active Site State-Reg Treatment Storage and Disposal Facility:	Not reported
	Active Site State-Reg Handler:	 Nations extend
	Federal Facility Indicator: Hazardous Secondary Material Indicator:	Not reported NN

Database(s)

EDR ID Number EPA ID Number

1004722484

USA STATION #315 (Continued)

Hazardous Waste Summary: Waste Code:

Waste Description:

D001 IGNITABLE WASTE

Handler - Owner Operator: Owner/Operator Indicator: Owner/Operator Name: Legal Status: Date Became Current: Date Ended Current: Owner/Operator Address: Owner/Operator City,State,Zip: Owner/Operator Telephone: Owner/Operator Telephone Ext: Owner/Operator Fax: Owner/Operator Email:

Owner/Operator Indicator:

Owner USA PETROLEUM CORPORATION MI0000992917 Private 19700101 Not reported Not reported

Database(s)

EDR ID Number EPA ID Number

USA STATION #315 (Continued)

Owner/Operator Name: Legal Status: Date Became Current: Date Ended Current: Owner/Operator Address: Owner/Operator City,State,Zip: Owner/Operator Telephone: Owner/Operator Telephone Ext: Owner/Operator Fax: Owner/Operator Email:

Owner/Operator Indicator: Owner/Operator Name: Legal Status: Date Became Current: Date Ended Current: Owner/Operator Address: Owner/Operator City,State,Zip: Owner/Operator Telephone: Owner/Operator Telephone Ext: Owner/Operator Fax: Owner/Operator Email:

Owner/Operator Indicator: Owner/Operator Name: Legal Status: Date Became Current: Date Ended Current: Owner/Operator Address: Owner/Operator City,State,Zip: Owner/Operator Telephone: Owner/Operator Telephone Ext: Owner/Operator Fax: Owner/Operator Email:

Historic Generators: Receive Date: Handler Name: USA STATION #315 Federal Waste Generator Description: State District Owner: Large Quantity Handler of Universal Waste: Recognized Trader Importer: Recognized Trader Exporter: Spent Lead Acid Battery Importer: Spent Lead Acid Battery Exporter: Current Record: Non Storage Recycler Activity: Electronic Manifest Broker:

Receive Date: Handler Name: USA STATION #315 Federal Waste Generator Description: State District Owner: Large Quantity Handler of Universal Waste: Recognized Trader Importer: Recognized Trader Exporter: Spent Lead Acid Battery Importer:

1004722484

USA PETROLEUM CORPORATION MI0000992917 Private 19700101 Not reported Operator USA PETROLEUM CORPORATION MI0000992917 Private 19700101 Not reported Owner USA PETROLEUM CORPORATION MI0000992917 Private 19700101 Not reported 19800101 Not a generator, verified Not reported No No No No No No Not reported Not reported 19941227 Conditionally Exempt Small Quantity Generator Not reported

No No

No

No

Database(s)

EDR ID Number EPA ID Number

USA STATION #315 (Continue		
Spent Lead Acid Battery Exporter: Current Record: Non Storage Recycler Activity:		No
		Yes Not reported
Electronic Manifest Broker:		Not reported Not reported
		Notreported
List of NAICS Codes and Des	criptions:	
NAICS Code:	44711	
NAICS Description:	GASOLINE STAT	IONS WITH CONVENIENCE STORES
Facility Has Received Notices	of Violations:	
Violations:		No Violations Found
Evaluation Action Summary:		
Evaluations:		No Evaluations Found
LUST:		
Name:	USA MINI MART #315	
Address:	2432 PINE GROVE AVE	
City,State,Zip: Facility ID:	PORT HURON, MI 48060- 00035934	
Source:	STATE OF MICHIGAN	
Owner Name:	USAPetroleum Corp	
Owner Address:	Not reported	
Owner City,St,Zip:	UNKNOWN, MI	
Owner Contact:	Not reported	
Owner Phone:	Not reported	
Country:	USA	
District:	Warren	
Site Name:	USA Mini Mart #315	
Latitude: Longitude:	43.00039 -82.43746	
Date of Collection:	06/04/2006	
Method of Collection:	GPS Code Meas. Standard	Positioning Service SA Off
Accuracy:	100	
Accuracy Value Unit:	FEET	
Horizontal Data:	NAD83	
Point Line Area:	POINT	
Desc Category:	Plant Entrance (Freight)	
Regulatory Program:	Not reported	
Risk Condition:	Not reported	
Project Manager: Senate District:	Not reported Not reported	
House District:	Not reported	
US Congressional District:	•	
Leak Number:	C-0053-10	
Release Date:	05/25/2010	
Substance Released:	Gasoline, Gasoline, Gasoline	9
Release Status:	Open	
Release Closed Date:	Not reported	
UST:		
Name:	USA MINI MART	
Address:	2432 PINE GROV	
City,State,Zip:	PORT HURON 48	3060-2867

Database(s)

EDR ID Number EPA ID Number

USA STATION #315 (Continued)

Facility Type: Facility ID: Owner Name: Owner Address: Owner City: Owner State: Owner Zip: Owner Contact: Owner Phone: Contact: Contact Phone: Date of Collection: Accuracy: Horizontal Datum: Accuracy Value Unit: Source: Point Line Area: Desc Category: Method of Collection: District: Tank ID: Capacity: Tank Status: Substance: Install Date: Remove Date: Tank Number: Tank Details Compartments: Tank Release Detection: Pipe Release Detection: Piping Material: Piping Type: Tank Construction: Impressed Device: Latitude: Longitude: Name: Address: City,State,Zip: Facility Type: Facility ID: Owner Name: Owner Address: Owner City: Owner State: Owner Zip: **Owner Contact: Owner Phone:** Contact: Contact Phone: Date of Collection: Accuracy:

Horizontal Datum:

Source: Point Line Area:

Accuracy Value Unit:

CLOSED 00035934 USA PETROLEUM CORP 6591 COLLINS DR STE E11 MOORPARK CA 93021-1493 Not reported 8052149200 Joe Calcaterra (906) 643-9948 06/04/2006 100 NAD83 FEET STATE OF MICHIGAN POINT Plant Entrance (Freight) GPS Code Meas. Standard Positioning Service SA Off Region 1 - SE Michigan District Office 3 15000 Closed in Ground Diesel, Gasoline 07/01/1991 05/26/2010 Not reported 43.00039 -82.43746 USA MINI MART #315 2432 PINE GROVE AVE PORT HURON 48060-2867 CLOSED 00035934 USA PETROLEUM CORP 6591 COLLINS DR STE E11 MOORPARK CA 93021-1493 Not reported 8052149200 Joe Calcaterra (906) 643-9948 06/04/2006 100 NAD83 FEET STATE OF MICHIGAN POINT

EDR ID Number Database(s) EPA ID Number

USA STATION #315 (Continued)

1004722484

Desc Category: Plant Entrance (Freight) Method of Collection: GPS Code Meas. Standard Positioning Service SA Off Region 1 - SE Michigan District Office District: Tank ID: 2 Capacity: 15000 Removed from Ground Tank Status: Gasoline Substance: Install Date: 07/01/1991 05/26/2010 Remove Date: Tank Number: Not reported Tank Details Compartments: Not reported Tank Release Detection: Not reported Pipe Release Detection: Not reported Piping Material: Not reported Piping Type: Not reported Tank Construction: Not reported Impressed Device: Not reported Latitude: 43.00039 Longitude: -82.43746 Name: USA MINI MART #315 Address: 2432 PINE GROVE AVE PORT HURON 48060-2867 City,State,Zip: Facility Type: CLOSED Facility ID: 00035934 USA PETROLEUM CORP Owner Name: Owner Address: 6591 COLLINS DR STE E11 Owner City: MOORPARK **Owner State:** CA 93021-1493 Owner Zip: **Owner Contact:** Not reported **Owner Phone:** 8052149200 Contact: Joe Calcaterra Contact Phone: (906) 643-9948 06/04/2006 Date of Collection: 100 Accuracy: Horizontal Datum: NAD83 Accuracy Value Unit: FEET STATE OF MICHIGAN Source: Point Line Area: POINT Desc Category: Plant Entrance (Freight) Method of Collection: GPS Code Meas. Standard Positioning Service SA Off District: Region 1 - SE Michigan District Office Tank ID: 1 15000 Capacity: Tank Status: Removed from Ground Substance: Gasoline Install Date: 07/01/1991 Remove Date: 05/26/2010 Tank Number: Not reported Tank Details Compartments: Not reported Tank Release Detection: Not reported Not reported Pipe Release Detection: **Piping Material:** Not reported Piping Type: Not reported Tank Construction: Not reported Impressed Device: Not reported

USA STATION #315 (Continued)

MAP FINDINGS

Database(s)

EDR ID Number EPA ID Number

Latitude: Longitude:	43.000 -82.437	
INVENTORY:		
Name:	USA MINI MART #315	
Address:	2432 PINE GROVE AVE	
City,State,Zip:	PORT HURON, MI 48060	
Township:	Port Huron	
District:	Warren	
Data Source:	Not reported	
Location ID:	63927	
Lust Name:	USA Mini Mart #315	
Regulatory Progra		
	Open	
Project Manager:	-	
Latitude: Longitude:	43.000392 -82.437468	
Longitude.	-02.437400	
FINDS:		
Registry ID:	110003570626	
Click Here:		
Environmental Intere	st/Information System:	
		formation system that supports the Resource
		ery Act (RCRA) program through the tracking of
		ed to facilities that generate, transport, e of hazardous waste. RCRAInfo allows RCRA
		notification, permit, compliance, and
	corrective action activities	
	Click this hyperlink while v	viewing on your computer to access
	additional FINDS: detail in	the EDR Site Report.
ECHO:		
Envid:		4722484
Registry ID:		003570626
DFR URL:		://echo.epa.gov/detailed-facility-report?fid=110003570626
Name:		A STATION #315
Address:		
City,State,Zip:	POI	RT HURON, MI 48060
WDS:		
Name:	USA STATIO	
Address:	2432 PINE G	
City,State,Zip:	PORT HURC	•
Site Id:	MI000099291	17
WMD Id:	391715	
Site Specific Nam		
Mailing Address: Mailing City/State		JRA COURT SUITE 200
Mailing County:	Not reported	
maning County.	Not reported	

Database(s)

EDR ID Number EPA ID Number

D17 < 1/8 1 ft.	CA WOOD AUTO CO 2516 PINE GROVE AVE PORT HURON, MI 48060 Site 5 of 6 in cluster D		MI LUST MI UST MI INVENTORY MI DEL PART 201 MI BEA	U000715038 N/A
Relative: Lower Actual: 600 ft.	Site 5 of 6 in cluster D LUST: Name: Address: City,State,Zip: Facility ID: Source: Owner Name: Owner Address: Owner Cottact: Owner Contact: Owner Phone: Country: District: Site Name: Latitude: Longitude: Date of Collection: Accuracy: Accuracy Value Unit: Horizontal Data: Point Line Area: Desc Category: Regulatory Program: Risk Condition: Project Manager: Senate District: US Congressional District: Leak Number:	CA WOOD AUTO CO 2516 PINE GROVE AVE PORT HURON, MI 48060- 00035342 STATE OF MICHIGAN ExxonMobil-Oil Corporation Not reported UNKNOWN, MI Not reported USA Warren Cawood Auto Company 43.00288 -82.44015 01/11/2001 Address Matching-House Number 100 FEET NAD83 POINT Plant Entrance (Freight) Not reported Not reported	MI BEA MI WDS	
	Release Date: Substance Released: Release Status: Release Closed Date: UST: Name: Address: City,State,Zip: Facility Type: Facility Type: Facility ID: Owner Name: Owner Address: Owner City: Owner City: Owner State: Owner Zip: Owner Zip: Owner Contact: Owner Phone: Contact Phone: Date of Collection: Accuracy:	06/27/1991 Unknown Closed 08/22/1991 CA WOOD AUTO CO 2516 PINE GROVE AVE PORT HURON 48060-2869 CLOSED 00035342 EXXONMOBIL -OIL CORPORATION 3225 GALLOWS RD ROOM 5B-1734 FAIRFAX VA 22037 Not reported 7038465735 Not reported () - 01/11/2001 100		

Database(s)

EDR ID Number EPA ID Number

CA WOOD AUTO CO (Continued)

Horizontal Datum: Accuracy Value Unit: Source: Point Line Area: Desc Category: Method of Collection: District: Tank ID: 5 Capacity: Tank Status: Substance: Install Date: Remove Date: Tank Number: Tank Details Compartments: Tank Release Detection: Pipe Release Detection: **Piping Material:** Piping Type: Tank Construction: Impressed Device: Latitude: Longitude: Name: Address: City,State,Zip: Facility Type: Facility ID: **Owner Name:** Owner Address: Owner City: **Owner State:** VA Owner Zip: **Owner Contact: Owner Phone:** Contact: Contact Phone: Date of Collection: Accuracy: Horizontal Datum: Accuracy Value Unit: Source: Point Line Area: Desc Category: Method of Collection: District: Tank ID: 4 Capacity: Tank Status: Substance: Install Date: Remove Date: Tank Number: Tank Details Compartments: Tank Release Detection: Pipe Release Detection:

NAD83 FEET STATE OF MICHIGAN POINT Plant Entrance (Freight) Address Matching-House Number Region 1 - SE Michigan District Office 550 Removed from Ground Other(MOTOR OIL) 01/01/1970 06/01/1991 Not reported 43.00288 -82.44015 CA WOOD AUTO CO 2516 PINE GROVE AVE PORT HURON 48060-2869 CLOSED 00035342 **EXXONMOBIL -OIL CORPORATION** 3225 GALLOWS RD ROOM 5B-1734 FAIRFAX 22037 Not reported 7038465735 Not reported ()-01/11/2001 100 NAD83 FEET STATE OF MICHIGAN POINT Plant Entrance (Freight) Address Matching-House Number Region 1 - SE Michigan District Office 550 Removed from Ground Other(TRANS FLUID) 01/01/1970 06/01/1991 Not reported Not reported Not reported Not reported

Database(s)

EDR ID Number EPA ID Number

CA WOOD AUTO CO (Continued)

Piping Material: Not reported Not reported Piping Type: Tank Construction: Not reported Impressed Device: Not reported Latitude: 43.00288 -82.44015 Longitude: CA WOOD AUTO CO Name: Address: 2516 PINE GROVE AVE City,State,Zip: PORT HURON 48060-2869 Facility Type: CLOSED Facility ID: 00035342 Owner Name: **EXXONMOBIL -OIL CORPORATION** Owner Address: 3225 GALLOWS RD ROOM 5B-1734 Owner City: FAIRFAX Owner State: VA 22037 Owner Zip: **Owner Contact:** Not reported Owner Phone: 7038465735 Contact: Not reported Contact Phone: ()-01/11/2001 Date of Collection: 100 Accuracy: Horizontal Datum: NAD83 Accuracy Value Unit: FEET Source: STATE OF MICHIGAN Point Line Area: POINT Desc Category: Plant Entrance (Freight) Method of Collection: Address Matching-House Number District: Region 1 - SE Michigan District Office Tank ID: 3 Capacity: 1000 Tank Status: Removed from Ground Substance: Used Oil 01/01/1970 Install Date: 06/01/1991 Remove Date: Not reported Tank Number: Tank Details Compartments: Not reported Tank Release Detection: Not reported Pipe Release Detection: Not reported Piping Material: Not reported Piping Type: Not reported Tank Construction: Not reported Impressed Device: Not reported 43.00288 Latitude: -82.44015 Longitude: CA WOOD AUTO CO Name: 2516 PINE GROVE AVE Address: City,State,Zip: PORT HURON 48060-2869 Facility Type: CLOSED Facility ID: 00035342 **EXXONMOBIL -OIL CORPORATION Owner Name:** Owner Address: 3225 GALLOWS RD ROOM 5B-1734 Owner City: FAIRFAX **Owner State:** VA Owner Zip: 22037

Database(s)

EDR ID Number EPA ID Number

U000715038

CA WOOD AUTO CO (Continued)

Owner Contact: Not reported Owner Phone: 7038465735 Not reported Contact: Contact Phone: ()-01/11/2001 Date of Collection: Accuracy 100 Horizontal Datum: NAD83 Accuracy Value Unit: FEET STATE OF MICHIGAN Source: Point Line Area: POINT Desc Category: Plant Entrance (Freight) Address Matching-House Number Method of Collection: Region 1 - SE Michigan District Office District: Tank ID: 2 Capacity: 1500 Tank Status: Removed from Ground Other(MOTOR OIL) Substance: 01/01/1970 Install Date: Remove Date: 06/01/1991 Tank Number: Not reported Tank Details Compartments: Not reported Tank Release Detection: Not reported Pipe Release Detection: Not reported **Piping Material:** Not reported Not reported Piping Type: Tank Construction: Not reported Impressed Device: Not reported Latitude: 43.00288 -82.44015 Longitude: CA WOOD AUTO CO Name: Address: 2516 PINE GROVE AVE City.State.Zip: PORT HURON 48060-2869 Facility Type: CLOSED Facility ID: 00035342 Owner Name: **EXXONMOBIL -OIL CORPORATION** Owner Address: 3225 GALLOWS RD ROOM 5B-1734 Owner City: FAIRFAX Owner State: VA Owner Zip: 22037 **Owner Contact:** Not reported Owner Phone: 7038465735 Contact: Not reported Contact Phone: () -01/11/2001 Date of Collection: Accuracy: 100 Horizontal Datum: NAD83 Accuracy Value Unit: FEET STATE OF MICHIGAN Source: Point Line Area: POINT Desc Category: Plant Entrance (Freight) Method of Collection: Address Matching-House Number Region 1 - SE Michigan District Office District: Tank ID: Capacity: 5000 Tank Status: Removed from Ground Substance: Gasoline

Database(s)

EDR ID Number EPA ID Number

CA WOOD AUTO CO (Continued)

Install Date:	01/01/1970
Remove Date:	06/01/1991
Tank Number:	Not reported
Tank Details Compartments:	Not reported
Tank Release Detection:	Not reported
Pipe Release Detection:	Not reported
Piping Material:	Not reported
Piping Type:	Not reported
Tank Construction:	Not reported
Impressed Device:	Not reported
Latitude:	43.00288
Longitude:	-82.44015

INVENTORY:

Name:	CA WOOD AUTO CO		
Address:	2516 PINE GROVE AVE		
City,State,Zip:	PORT HURON, MI 48060		
Township:	Port Huron		
District:	Warren		
Data Source:	Not reported		
Location ID:	55922		
Lust Name:	Cawood Auto Company		
Regulatory Progra@t3			
Release Status:	Closed		
Project Manager:	Macuga, Michelle		
Latitude:	43.002886		
Longitude:	-82.440158		

DEL_PART201:

Facility ID:	74000049
Status:	Delisted - no longer meets criteria specified in rules

BEA:

Name: Address: City,State,Zip: Secondary Address: **BEA Number:** District: Date Received: Submitter Name: Petition Determination: Petition Disclosure: Category: Determination 20107A: Reviewer: **Division Assigned:** Location ID: Submittal Type: Submittal Number: Approval Status: Workflow Status: Date Submitted: Date Completed: Township: Work Unit:

CAWOOD AUTO COMPANY 2516 PINE GROVE PORT HURON, MI 48060 Not reported Not reported Not reported 10/11/2019 Not reported 74000049 **Baseline Environmental Assessment** 74000049-BEA-1 **RRD** Received Submitted 2019-10-24 11:15:53 7/10/2019 Port Huron (City of) Warren

Database(s)

EDR ID Number **EPA ID Number**

U000715038

CA WOOD AUTO CO (Continued)

Comments: Organization: Contact: Contact Type:

WDS:

Name: Address: City,State,Zip: Site Id: WMD Id: Site Specific Name: Mailing Address: Mailing City/State/Zip: Mailing County:

Small Quantity On-Site Burner Exemption:

Not reported Tethan LLC Barrett, Ted Prospective Owner/Operator

CAWOOD PONTIAC BUICK HONDA 2516 PINE GROVE AVE PORT HURON, MI 48060 MID017324906 395001 CAWOOD PONTIAC BUICK HONDA 2516 PINE GROVE AVE 48060 ST CLAIR

D18 **CAWOOD PONTIAC BUICK HONDA 2516 PINE GROVE AVE**

PORT HURON, MI 48060 < 1/8 1 ft.

Site 6 of 6 in cluster D

Relative: RCRA-VSQG: Lower Date Form Received by Agency: 20100331 Handler Name: CAWOOD PONTIAC BUICK HONDA Actual: Handler Address: 2516 PINE GROVE AVE 600 ft. Handler City, State, Zip: PORT HURON, MI 48060 EPA ID: MID017324906 Contact Name: TOM BARRETT Contact Address: 2516 PINE GROVE AVE Contact City, State, Zip: PORT HURON, MI 48060 Contact Telephone: 810-987-3030 Contact Fax: Not reported Contact Email: Not reported Contact Title: Not reported EPA Region: 05 Land Type: Private Federal Waste Generator Description: Conditionally Exempt Small Quantity Generator Non-Notifier: Not reported **Biennial Report Cycle:** Not reported Accessibility: Not reported Active Site Indicator: Handler Activities State District Owner: Not reported State District: Not reported Mailing Address: 2516 PINE GROVE AVE Mailing City, State, Zip: PORT HURON, MI 48060 **Owner Name:** CHARLES E BARRETT Owner Type: Private **Operator Name:** CHARLES E BARRETT Operator Type: Private Short-Term Generator Activity: No Importer Activity: No Mixed Waste Generator: No Transporter Activity: No Transfer Facility Activity: No Recycler Activity with Storage: No

No

RCRA-VSQG FINDS **ECHO**

1000339873 MID017324906

Database(s)

EDR ID Number EPA ID Number

CAWOOD PONTIAC BUICK HONDA (Continued)

Smelting Melting and Refining Furnace Exemption:	No
Underground Injection Control:	No
Off-Site Waste Receipt:	No
Universal Waste Indicator:	No
Universal Waste Destination Facility:	No
Federal Universal Waste:	No
Active Site Fed-Reg Treatment Storage and Disposal Facility:	Not reported
Active Site Converter Treatment storage and Disposal Facility:	Not reported
Active Site State-Reg Treatment Storage and Disposal Facility:	Not reported
Active Site State-Reg Handler:	
Federal Facility Indicator:	Not reported
Hazardous Secondary Material Indicator:	NN
Sub-Part K Indicator:	Not reported
Commercial TSD Indicator:	No
Treatment Storage and Disposal Type:	Not reported
2018 GPRA Permit Baseline:	Not on the Baseline
2018 GPRA Renewals Baseline:	Not on the Baseline
Permit Renewals Workload Universe:	Not reported
Permit Workload Universe:	Not reported
Permit Progress Universe:	Not reported
Post-Closure Workload Universe:	Not reported
Closure Workload Universe:	Not reported
202 GPRA Corrective Action Baseline:	No
Corrective Action Workload Universe:	No
Subject to Corrective Action Universe:	No
Non-TSDFs Where RCRA CA has Been Imposed Universe:	No
TSDFs Potentially Subject to CA Under 3004 (u)/(v) Universe:	No
TSDFs Only Subject to CA under Discretionary Auth Universe:	No No NCARS realized
Corrective Action Priority Ranking: Environmental Control Indicator:	No NCAPS ranking No
Institutional Control Indicator:	No
Human Exposure Controls Indicator:	N/A
Groundwater Controls Indicator:	N/A N/A
Operating TSDF Universe:	Not reported
Full Enforcement Universe:	Not reported
Significant Non-Complier Universe:	No
Unaddressed Significant Non-Complier Universe:	No
Addressed Significant Non-Complier Universe:	No
Significant Non-Complier With a Compliance Schedule Universe:	No
Financial Assurance Required:	Not reported
Handler Date of Last Change:	20110303
Recognized Trader-Importer:	No
Recognized Trader-Exporter:	No
Importer of Spent Lead Acid Batteries:	No
Exporter of Spent Lead Acid Batteries:	No
Recycler Activity Without Storage:	Not reported
Manifest Broker:	Not reported
Sub-Part P Indicator:	No
lezerdeue Weste Summeru	

Hazardous Waste Summary: Waste Code: Waste Description:

D001 IGNITABLE WASTE

Handler - Owner Operator: Owner/Operator Indicator:

Owner

1000339873

TC6947026.2s Page 57

Database(s)

EDR ID Number EPA ID Number

CAWOOD PONTIAC BUICK HONDA (Continued)

Owner/Operator Name: Legal Status: Date Became Current: Date Ended Current: Owner/Operator Address: Owner/Operator City,State,Zip: Owner/Operator Telephone: Owner/Operator Telephone Ext: Owner/Operator Fax: Owner/Operator Email:

Owner/Operator Indicator: Owner/Operator Name: Legal Status: Date Became Current: Date Ended Current: Owner/Operator Address: Owner/Operator City,State,Zip: Owner/Operator Telephone: Owner/Operator Telephone Ext: Owner/Operator Fax: Owner/Operator Email:

Owner/Operator Indicator: Owner/Operator Name: Legal Status: Date Became Current: Date Ended Current: Owner/Operator Address: Owner/Operator City,State,Zip: Owner/Operator Telephone: Owner/Operator Telephone Ext: Owner/Operator Fax: Owner/Operator Email:

Owner/Operator Indicator: Owner/Operator Name: Legal Status: Date Became Current: Date Ended Current: Owner/Operator Address: Owner/Operator City,State,Zip: Owner/Operator Telephone: Owner/Operator Telephone Ext: Owner/Operator Fax: Owner/Operator Email:

Owner/Operator Indicator: Owner/Operator Name: Legal Status: Date Became Current: Date Ended Current: Owner/Operator Address: Owner/Operator City,State,Zip: Owner/Operator Telephone: Owner/Operator Telephone Ext: Owner/Operator Fax:

CHARLES E BARRETT Private 19190101 Not reported Owner CHARLES E BARRETT Private 19190101 Not reported Not reported Not reported Not reported Not reported Not reported Not reported

Operator CHARLES E BARRETT Private 19190101 Not reported Not reported

Owner CHARLES E BARRETT Private 19190101 Not reported Not reported

Owner THOMAS C BARRETT Private 19190101 Not reported Not reported Not reported Not reported Not reported Not reported Not reported

Database(s)

EDR ID Number EPA ID Number

CAWOOD PONTIAC BUICK HONDA (Continued)

Owner/Operator Email: Owner/Operator Indicator: Owner/Operator Name: Legal Status: Date Became Current: Date Ended Current: Owner/Operator Address: Owner/Operator City,State,Zip: Owner/Operator Telephone: Owner/Operator Telephone Ext: Owner/Operator Fax: Owner/Operator Email: Owner/Operator Indicator: Owner/Operator Name: Legal Status: Date Became Current: Date Ended Current: Owner/Operator Address: Owner/Operator City,State,Zip: Owner/Operator Telephone: Owner/Operator Telephone Ext: Owner/Operator Fax: Owner/Operator Email: Owner/Operator Indicator: Owner/Operator Name: Legal Status: Date Became Current: Date Ended Current:

Owner/Operator Address: Owner/Operator City,State,Zip: Owner/Operator Telephone: Owner/Operator Telephone Ext: Owner/Operator Fax: Owner/Operator Email:

Owner/Operator Indicator: Owner/Operator Name: Legal Status: Date Became Current: Date Ended Current: Owner/Operator Address: Owner/Operator City,State,Zip: Owner/Operator Telephone: Owner/Operator Telephone Ext: Owner/Operator Fax: Owner/Operator Email:

Owner/Operator Indicator: Owner/Operator Name: Legal Status: Date Became Current: Date Ended Current: Owner/Operator Address: Owner/Operator City,State,Zip: Not reported

Owner THOMAS C BARRETT Private 19190101 Not reported Not reported

Operator THOMAS C BARRETT Private 19190101 Not reported Not reported

Operator CHARLES E BARRETT Private 19190101 Not reported Not reported

Operator THOMAS C BARRETT Private 19190101 Not reported Not reported

Owner THOMAS C BARRETT Private 19190101 Not reported Not reported Not reported

Database(s)

EDR ID Number EPA ID Number

CAWOOD PONTIAC BUICK HONDA (Continued)

Owner/Operator Telephone: Owner/Operator Telephone Ext: Owner/Operator Fax: Owner/Operator Email:

Owner/Operator Indicator: Owner/Operator Name: Legal Status: Date Became Current: Date Ended Current: Owner/Operator Address: Owner/Operator City,State,Zip: Owner/Operator Telephone: Owner/Operator Telephone Ext: Owner/Operator Fax: Owner/Operator Email:

Owner/Operator Indicator: Owner/Operator Name: Legal Status: Date Became Current: Date Ended Current: Owner/Operator Address: Owner/Operator City,State,Zip: Owner/Operator Telephone: Owner/Operator Telephone Ext: Owner/Operator Fax: Owner/Operator Email:

Owner/Operator Indicator: Owner/Operator Name: Legal Status: Date Became Current: Date Ended Current: Owner/Operator Address: Owner/Operator City,State,Zip: Owner/Operator Telephone: Owner/Operator Telephone Ext: Owner/Operator Fax: Owner/Operator Email:

Owner/Operator Indicator: Owner/Operator Name: Legal Status: Date Became Current: Date Ended Current: Owner/Operator Address: Owner/Operator City,State,Zip: Owner/Operator Telephone: Owner/Operator Telephone Ext: Owner/Operator Fax: Owner/Operator Email:

Owner/Operator Indicator: Owner/Operator Name: Legal Status: Date Became Current: Not reported Not reported Not reported Not reported Owner CHARLES E BARRETT

Private 19190101 Not reported Not reported Not reported Not reported Not reported Not reported Not reported

Operator THOMAS C BARRETT Private 19190101 Not reported Not reported

Operator CHARLES E BARRETT Private 19190101 Not reported Not reported

Owner THOMAS C BARRETT Private 19190101 Not reported Not reported

Operator THOMAS C BARRETT Private 19190101

Database(s)

EDR ID Number EPA ID Number

1000339873

CAWOOD PONTIAC BUICK HONDA (Continued)

Date Ended Current: Owner/Operator Address: Owner/Operator City,State,Zip: Owner/Operator Telephone: Owner/Operator Telephone Ext: Owner/Operator Fax: Owner/Operator Email:

Owner/Operator Indicator: Owner/Operator Name: Legal Status: Date Became Current: Date Ended Current: Owner/Operator Address: Owner/Operator Telephone: Owner/Operator Telephone Ext: Owner/Operator Fax: Owner/Operator Email:

Owner/Operator Indicator: Owner/Operator Name: Legal Status: Date Became Current: Date Ended Current: Owner/Operator Address: Owner/Operator City,State,Zip: Owner/Operator Telephone: Owner/Operator Telephone Ext: Owner/Operator Fax: Owner/Operator Email:

Owner/Operator Indicator: Owner/Operator Name: Legal Status: Date Became Current: Date Ended Current: Owner/Operator Address: Owner/Operator City,State,Zip: Owner/Operator Telephone: Owner/Operator Telephone Ext: Owner/Operator Fax: Owner/Operator Email:

Owner/Operator Indicator: Owner/Operator Name: Legal Status: Date Became Current: Date Ended Current: Owner/Operator Address: Owner/Operator City,State,Zip: Owner/Operator Telephone: Owner/Operator Telephone Ext: Owner/Operator Fax: Owner/Operator Email:

Owner/Operator Indicator:

Not reported Operator CHARLES E BARRETT Private 19190101 Not reported Operator CHARLES E BARRETT Private 19190101 Not reported Owner THOMAS C BARRETT Private 19190101 Not reported Not reported Not reported Not reported Not reported Not reported Not reported

Owner CHARLES E BARRETT Private 19190101 Not reported Not reported

Operator

Map ID Direction Distance Elevation Site

MAP FINDINGS

Database(s)

EDR ID Number EPA ID Number

CAWOOD PONTIAC BUICK HONDA (Continued)	
Owner/Operator Name:	THOMAS C BARRETT
Legal Status:	Private
Date Became Current:	19190101
Date Ended Current:	
	Not reported
Owner/Operator Address:	Not reported
Owner/Operator City,State,Zip:	Not reported
Owner/Operator Telephone:	Not reported
Owner/Operator Telephone Ext:	Not reported
Owner/Operator Fax:	Not reported
Owner/Operator Email:	Not reported
Historic Generators:	40000440
Receive Date:	19860113
Handler Name: CAWOOD PONTIAC BUICK	
Federal Waste Generator Description:	Small Quantity Generator
State District Owner:	Not reported
Large Quantity Handler of Universal Waste:	No
Recognized Trader Importer:	No
Recognized Trader Exporter:	No
Spent Lead Acid Battery Importer:	No
Spent Lead Acid Battery Exporter:	No
Current Record:	No
Non Storage Recycler Activity:	Not reported
Electronic Manifest Broker:	Not reported
Receive Date:	20040224
Handler Name: CAWOOD PONTIAC BUICK	
Federal Waste Generator Description:	Small Quantity Generator
State District Owner:	Not reported
Large Quantity Handler of Universal Waste:	No
Recognized Trader Importer:	No
Recognized Trader Exporter:	No
Spent Lead Acid Battery Importer:	No
Spent Lead Acid Battery Exporter:	No
Current Record:	No
Non Storage Recycler Activity:	Not reported
Electronic Manifest Broker:	Not reported
	20050222
Handler Name: CAWOOD PONTIAC BUICK	
Federal Waste Generator Description:	Small Quantity Generator
State District Owner:	Not reported
Large Quantity Handler of Universal Waste:	No
Recognized Trader Importer:	No
Recognized Trader Exporter:	No
Spent Lead Acid Battery Importer:	No
Spent Lead Acid Battery Exporter:	No
Current Record:	No
Non Storage Recycler Activity:	Not reported
Electronic Manifest Broker:	Not reported
Receive Date:	20090321
Handler Name: CAWOOD PONTIAC BUICK	(HONDA
Federal Waste Generator Description:	Small Quantity Generator
State District Owner:	Not reported
Large Quantity Handler of Universal Waste:	No
Recognized Trader Importer:	No

TC6947026.2s Page 62

Database(s)

EDR ID Number EPA ID Number

AWOOD PONTIAC BUICK HONDA (Co	ontinued)	
Recognized Trader Exporter:		No
Spent Lead Acid Battery Importer:		No
Spent Lead Acid Battery Exporter:		No
Current Record:		No
Non Storage Recycler Activity:		Not reported
Electronic Manifest Broker:		Not reported
Receive Date:		20100331
	PONTIAC BUICK F	-
Federal Waste Generator Description	n:	Conditionally Exempt Small Quantity Generator
State District Owner:		Not reported
Large Quantity Handler of Universal	Waste:	No
Recognized Trader Importer:		No
Recognized Trader Exporter:		No
Spent Lead Acid Battery Importer:		No
Spent Lead Acid Battery Exporter:		No
Current Record:		Yes
Non Storage Recycler Activity:		Not reported
Electronic Manifest Broker:		Not reported
List of NAICS Codes and Descriptions:		
NAICS Code:	44111	
NAICS Description:	NEW CAR DEAL	ERS
Facility Has Received Notices of Violati	on:	
Found Violation:		Yes
Agency Which Determined Violation:		State
Violation Short Description:		Generators - General
Date Violation was Determined:		19990729
Actual Return to Compliance Date:		19991012
Return to Compliance Qualifier:		Observed
Violation Responsible Agency:		State
Scheduled Compliance Date:		19990923
Enforcement Identifier:		002
Date of Enforcement Action:		19990923
Enforcement Responsible Agency:		State
Enforcement Docket Number:		Not reported
Enforcement Attorney:		Not reported
Corrective Action Component:		No
Appeal Initiated Date:		Not reported
Appeal Resolution Date:		Not reported
Disposition Status Date:		Not reported
Disposition Status:		Not reported
Disposition Status Description:	h an Niat name anta d	Not reported
Consent/Final Order Sequence Num		Net any esteril
Consent/Final Order Respondent Na	ime:	Not reported
Consent/Final Order Lead Agency:		Not reported
Enforcement Type:	WRITTEN INFOR	
Enforcement Responsible Person:		Not reported
Enforcement Responsible Sub-Orga		Not reported
SEP Sequence Number:	Not reported	Not reported
SEP Expenditure Amount:		Not reported
CED Cohodulad Completion Date:		•
SEP Scheduled Completion Date:		Not reported
SEP Actual Date:		Not reported Not reported
1		Not reported

Database(s)

EDR ID Number EPA ID Number

CAWOOD PONTIAC BUICK HONDA (Continued)

SEP Type Description:	Not reported
Proposed Amount:	Not reported
Final Monetary Amount:	Not reported
Paid Amount:	Not reported
Final Count:	Not reported
Final Amount:	Not reported
	Not reported
	Mar
Found Violation:	Yes
Agency Which Determined Violation:	State
Violation Short Description:	Generators - General
Date Violation was Determined:	20080909
Actual Return to Compliance Date:	20090716
Return to Compliance Qualifier:	Documented
Violation Responsible Agency:	State
Scheduled Compliance Date:	20091110
Enforcement Identifier:	001
Date of Enforcement Action:	20081003
Enforcement Responsible Agency:	State
Enforcement Docket Number:	Not reported
Enforcement Attorney:	Not reported
Corrective Action Component:	No
Appeal Initiated Date:	Not reported
Appeal Resolution Date:	Not reported
Disposition Status Date:	Not reported
Disposition Status:	Not reported
Disposition Status Description:	Not reported
Consent/Final Order Sequence Number:Not reported	·
Consent/Final Order Respondent Name:	Not reported
•	
Consent/Final Order Lead Agency	Not reported
Consent/Final Order Lead Agency:	Not reported
Enforcement Type: WRITTEN INFOR	RMAL
Enforcement Type: WRITTEN INFOR Enforcement Responsible Person:	RMAL Not reported
Enforcement Type: WRITTEN INFOR Enforcement Responsible Person: Enforcement Responsible Sub-Organization:	RMAL
Enforcement Type: WRITTEN INFOR Enforcement Responsible Person: Enforcement Responsible Sub-Organization: SEP Sequence Number: Not reported	RMAL Not reported Not reported
Enforcement Type: WRITTEN INFOR Enforcement Responsible Person: Enforcement Responsible Sub-Organization: SEP Sequence Number: Not reported SEP Expenditure Amount:	RMAL Not reported Not reported Not reported
Enforcement Type: WRITTEN INFOF Enforcement Responsible Person: Enforcement Responsible Sub-Organization: SEP Sequence Number: Not reported SEP Expenditure Amount: SEP Scheduled Completion Date:	RMAL Not reported Not reported Not reported Not reported
Enforcement Type: WRITTEN INFOR Enforcement Responsible Person: Enforcement Responsible Sub-Organization: SEP Sequence Number: Not reported SEP Expenditure Amount: SEP Scheduled Completion Date: SEP Actual Date:	RMAL Not reported Not reported Not reported Not reported Not reported
Enforcement Type: WRITTEN INFOR Enforcement Responsible Person: Enforcement Responsible Sub-Organization: SEP Sequence Number: Not reported SEP Expenditure Amount: SEP Scheduled Completion Date: SEP Actual Date: SEP Defaulted Date:	RMAL Not reported Not reported Not reported Not reported Not reported Not reported
Enforcement Type: WRITTEN INFOR Enforcement Responsible Person: Enforcement Responsible Sub-Organization: SEP Sequence Number: Not reported SEP Expenditure Amount: SEP Scheduled Completion Date: SEP Actual Date:	RMAL Not reported Not reported Not reported Not reported Not reported
Enforcement Type: WRITTEN INFOR Enforcement Responsible Person: Enforcement Responsible Sub-Organization: SEP Sequence Number: Not reported SEP Expenditure Amount: SEP Scheduled Completion Date: SEP Actual Date: SEP Defaulted Date:	RMAL Not reported Not reported Not reported Not reported Not reported Not reported
Enforcement Type: WRITTEN INFOR Enforcement Responsible Person: Enforcement Responsible Sub-Organization: SEP Sequence Number: Not reported SEP Expenditure Amount: SEP Scheduled Completion Date: SEP Actual Date: SEP Defaulted Date: SEP Type:	RMAL Not reported Not reported Not reported Not reported Not reported Not reported Not reported Not reported
Enforcement Type: WRITTEN INFOR Enforcement Responsible Person: Enforcement Responsible Sub-Organization: SEP Sequence Number: Not reported SEP Expenditure Amount: SEP Scheduled Completion Date: SEP Actual Date: SEP Defaulted Date: SEP Type: SEP Type Description:	RMAL Not reported Not reported Not reported Not reported Not reported Not reported Not reported Not reported Not reported
Enforcement Type: WRITTEN INFOR Enforcement Responsible Person: Enforcement Responsible Sub-Organization: SEP Sequence Number: Not reported SEP Expenditure Amount: SEP Scheduled Completion Date: SEP Actual Date: SEP Defaulted Date: SEP Type: SEP Type Description: Proposed Amount:	RMAL Not reported Not reported
Enforcement Type: WRITTEN INFOR Enforcement Responsible Person: Enforcement Responsible Sub-Organization: SEP Sequence Number: Not reported SEP Expenditure Amount: SEP Scheduled Completion Date: SEP Actual Date: SEP Defaulted Date: SEP Type: SEP Type Description: Proposed Amount: Final Monetary Amount:	RMAL Not reported
Enforcement Type: WRITTEN INFOR Enforcement Responsible Person: Enforcement Responsible Sub-Organization: SEP Sequence Number: Not reported SEP Expenditure Amount: SEP Scheduled Completion Date: SEP Actual Date: SEP Defaulted Date: SEP Type: SEP Type Description: Proposed Amount: Final Monetary Amount: Paid Amount: Final Count:	RMAL Not reported
Enforcement Type: WRITTEN INFOR Enforcement Responsible Person: Enforcement Responsible Sub-Organization: SEP Sequence Number: Not reported SEP Expenditure Amount: SEP Scheduled Completion Date: SEP Actual Date: SEP Defaulted Date: SEP Type: SEP Type Description: Proposed Amount: Final Monetary Amount: Paid Amount:	RMAL Not reported Not reported
Enforcement Type: WRITTEN INFOR Enforcement Responsible Person: Enforcement Responsible Sub-Organization: SEP Sequence Number: Not reported SEP Expenditure Amount: SEP Scheduled Completion Date: SEP Actual Date: SEP Defaulted Date: SEP Type: SEP Type Description: Proposed Amount: Final Monetary Amount: Paid Amount: Final Count: Final Amount:	RMAL Not reported Not reported
Enforcement Type: WRITTEN INFOR Enforcement Responsible Person: Enforcement Responsible Sub-Organization: SEP Sequence Number: Not reported SEP Expenditure Amount: SEP Scheduled Completion Date: SEP Actual Date: SEP Defaulted Date: SEP Type: SEP Type Description: Proposed Amount: Final Monetary Amount: Paid Amount: Final Count: Final Amount: Final Amount:	RMAL Not reported Not reported
Enforcement Type: WRITTEN INFOR Enforcement Responsible Person: Enforcement Responsible Sub-Organization: SEP Sequence Number: Not reported SEP Expenditure Amount: SEP Scheduled Completion Date: SEP Actual Date: SEP Defaulted Date: SEP Type: SEP Type Description: Proposed Amount: Final Monetary Amount: Paid Amount: Final Count: Final Amount: Final Amount: Found Violation: Agency Which Determined Violation:	RMAL Not reported State
Enforcement Type: WRITTEN INFOR Enforcement Responsible Person: Enforcement Responsible Sub-Organization: SEP Sequence Number: Not reported SEP Expenditure Amount: SEP Scheduled Completion Date: SEP Actual Date: SEP Defaulted Date: SEP Type: SEP Type Description: Proposed Amount: Final Monetary Amount: Paid Amount: Final Count: Final Amount: Final Amount: Violation: Agency Which Determined Violation: Violation Short Description:	RMAL Not reported State Generators - Pre-transport
Enforcement Type: WRITTEN INFOR Enforcement Responsible Person: Enforcement Responsible Sub-Organization: SEP Sequence Number: Not reported SEP Expenditure Amount: SEP Scheduled Completion Date: SEP Actual Date: SEP Defaulted Date: SEP Type: SEP Type Description: Proposed Amount: Final Monetary Amount: Paid Amount: Final Count: Final Count: Final Amount: Found Violation: Agency Which Determined Violation: Violation Short Description: Date Violation was Determined:	RMAL Not reported Not generators - Pre-transport 20080909
Enforcement Type: WRITTEN INFOR Enforcement Responsible Person: Enforcement Responsible Sub-Organization: SEP Sequence Number: Not reported SEP Expenditure Amount: SEP Scheduled Completion Date: SEP Actual Date: SEP Defaulted Date: SEP Defaulted Date: SEP Type: SEP Type Description: Proposed Amount: Final Monetary Amount: Paid Amount: Final Count: Final Count: Final Amount: Found Violation: Agency Which Determined Violation: Violation Short Description: Date Violation was Determined: Actual Return to Compliance Date:	RMAL Not reported Not generators - Pre-transport 20080909 20090319
Enforcement Type: WRITTEN INFOR Enforcement Responsible Person: Enforcement Responsible Sub-Organization: SEP Sequence Number: Not reported SEP Expenditure Amount: SEP Scheduled Completion Date: SEP Actual Date: SEP Defaulted Date: SEP Type: SEP Type Description: Proposed Amount: Final Monetary Amount: Paid Amount: Final Count: Final Count: Final Amount: Found Violation: Agency Which Determined Violation: Violation Short Description: Date Violation was Determined: Actual Return to Compliance Date: Return to Compliance Qualifier:	RMAL Not reported Not generators - Pre-transport 20080909 20090319 Documented
Enforcement Type: WRITTEN INFOR Enforcement Responsible Person: Enforcement Responsible Sub-Organization: SEP Sequence Number: Not reported SEP Expenditure Amount: SEP Scheduled Completion Date: SEP Actual Date: SEP Defaulted Date: SEP Type: SEP Type Description: Proposed Amount: Final Monetary Amount: Paid Amount: Final Count: Final Count: Final Amount: Found Violation: Agency Which Determined Violation: Violation Short Description: Date Violation was Determined: Actual Return to Compliance Date: Return to Compliance Qualifier: Violation Responsible Agency:	RMAL Not reported Not generators - Pre-transport 20080909 20090319
Enforcement Type: WRITTEN INFOR Enforcement Responsible Person: Enforcement Responsible Sub-Organization: SEP Sequence Number: Not reported SEP Expenditure Amount: SEP Scheduled Completion Date: SEP Actual Date: SEP Defaulted Date: SEP Type: SEP Type Description: Proposed Amount: Final Monetary Amount: Paid Amount: Final Count: Final Count: Final Amount: Found Violation: Agency Which Determined Violation: Violation Short Description: Date Violation was Determined: Actual Return to Compliance Date: Return to Compliance Qualifier: Violation Responsible Agency: Scheduled Compliance Date:	RMAL Not reported Not generators - Pre-transport 20080909 20090319 Documented
Enforcement Type: WRITTEN INFOR Enforcement Responsible Person: Enforcement Responsible Sub-Organization: SEP Sequence Number: Not reported SEP Expenditure Amount: SEP Scheduled Completion Date: SEP Actual Date: SEP Defaulted Date: SEP Type: SEP Type Description: Proposed Amount: Final Monetary Amount: Paid Amount: Final Count: Final Count: Final Amount: Found Violation: Agency Which Determined Violation: Violation Short Description: Date Violation was Determined: Actual Return to Compliance Date: Return to Compliance Qualifier: Violation Responsible Agency:	RMAL Not reported Not pointed Yes State Generators - Pre-transport 20080909 20090319 Documented
Enforcement Type: WRITTEN INFOR Enforcement Responsible Person: Enforcement Responsible Sub-Organization: SEP Sequence Number: Not reported SEP Expenditure Amount: SEP Scheduled Completion Date: SEP Actual Date: SEP Defaulted Date: SEP Defaulted Date: SEP Type: SEP Type Description: Proposed Amount: Final Monetary Amount: Paid Amount: Final Count: Final Count: Final Amount: Found Violation: Agency Which Determined Violation: Violation Short Description: Date Violation was Determined: Actual Return to Compliance Date: Return to Compliance Date: Enforcement Identifier: Date of Enforcement Action:	RMAL Not reported Not seported Not seported Not seported Not seported Not seported Not seported No
Enforcement Type: WRITTEN INFOR Enforcement Responsible Person: Enforcement Responsible Sub-Organization: SEP Sequence Number: Not reported SEP Expenditure Amount: SEP Scheduled Completion Date: SEP Actual Date: SEP Defaulted Date: SEP Defaulted Date: SEP Type: SEP Type Description: Proposed Amount: Final Monetary Amount: Paid Amount: Final Count: Final Count: Final Amount: Found Violation: Agency Which Determined Violation: Violation Short Description: Date Violation was Determined: Actual Return to Compliance Date: Return to Compliance Date: Return to Compliance Date: Enforcement Identifier:	RMAL Not reported State Generators - Pre-transport 20090319 Documented State 20091110
Enforcement Type: WRITTEN INFOR Enforcement Responsible Person: Enforcement Responsible Sub-Organization: SEP Sequence Number: Not reported SEP Expenditure Amount: SEP Scheduled Completion Date: SEP Actual Date: SEP Defaulted Date: SEP Defaulted Date: SEP Type: SEP Type Description: Proposed Amount: Final Monetary Amount: Paid Amount: Final Count: Final Count: Final Amount: Found Violation: Agency Which Determined Violation: Violation Short Description: Date Violation was Determined: Actual Return to Compliance Date: Return to Compliance Date: Enforcement Identifier: Date of Enforcement Action:	RMALNot reportedNot reportedStateGenerators - Pre-transport2008090920090319DocumentedState2009111000120081003

Database(s)

EDR ID Number EPA ID Number

CAWOOD PONTIAC BUICK HONDA (Continued)

Corrective Action Component:NoAppeal Initiated Date:Not reportedAppeal Resolution Date:Not reportedDisposition Status Date:Not reportedDisposition Status:Not reportedDisposition Status:Not reportedConsent/Final Order Sequence Number:Not reportedNot reportedConsent/Final Order Respondent Name:Not reportedConsent/Final Order Lead Agency:Not reportedEnforcement Type:WRITTEN INFORMALEnforcement Responsible Person:Not reportedSEP Sequence Number:Not reportedSEP Sequence Number:Not reportedSEP Expenditure Amount:Not reportedSEP Sependud Completion Date:Not reported	
Appeal Initiated Date:Not reportedAppeal Resolution Date:Not reportedDisposition Status Date:Not reportedDisposition Status:Not reportedDisposition Status:Not reportedConsent/Final Order Sequence Number:Not reportedNot reportedConsent/Final Order Respondent Name:Not reportedConsent/Final Order Lead Agency:Not reportedEnforcement Type:WRITTEN INFORMALEnforcement Responsible Person:Not reportedSEP Sequence Number:Not reportedSEP Expenditure Amount:Not reported	
Appeal Resolution Date:Not reportedDisposition Status Date:Not reportedDisposition Status:Not reportedDisposition Status:Not reportedConsent/Final Order Sequence Number:Not reportedConsent/Final Order Respondent Name:Consent/Final Order Lead Agency:Not reportedEnforcement Type:WRITTEN INFORMALEnforcement Responsible Person:Not reportedEnforcement Responsible Sub-Organization:Not reportedSEP Sequence Number:Not reportedSEP Expenditure Amount:Not reported	
Disposition Status:Not reportedDisposition Status Description:Not reportedConsent/Final Order Sequence Number:Not reportedConsent/Final Order Respondent Name:Not reportedConsent/Final Order Lead Agency:Not reportedEnforcement Type:WRITTEN INFORMALEnforcement Responsible Person:Not reportedEnforcement Responsible Sub-Organization:Not reportedSEP Sequence Number:Not reportedSEP Expenditure Amount:Not reported	
Disposition Status:Not reportedDisposition Status Description:Not reportedConsent/Final Order Sequence Number:Not reportedConsent/Final Order Respondent Name:Not reportedConsent/Final Order Lead Agency:Not reportedEnforcement Type:WRITTEN INFORMALEnforcement Responsible Person:Not reportedEnforcement Responsible Sub-Organization:Not reportedSEP Sequence Number:Not reportedSEP Expenditure Amount:Not reported	
Consent/Final Order Sequence Number:Not reported Consent/Final Order Respondent Name: Not reported Consent/Final Order Lead Agency: Not reported Enforcement Type: WRITTEN INFORMAL Enforcement Responsible Person: Not reported Enforcement Responsible Sub-Organization: Not reported SEP Sequence Number: Not reported SEP Expenditure Amount: Not reported	
Consent/Final Order Respondent Name:Not reportedConsent/Final Order Lead Agency:Not reportedEnforcement Type:WRITTEN INFORMALEnforcement Responsible Person:Not reportedEnforcement Responsible Sub-Organization:Not reportedSEP Sequence Number:Not reportedSEP Expenditure Amount:Not reported	
Consent/Final Order Respondent Name:Not reportedConsent/Final Order Lead Agency:Not reportedEnforcement Type:WRITTEN INFORMALEnforcement Responsible Person:Not reportedEnforcement Responsible Sub-Organization:Not reportedSEP Sequence Number:Not reportedSEP Expenditure Amount:Not reported	
Enforcement Type: WRITTEN INFORMAL Enforcement Responsible Person: Not reported Enforcement Responsible Sub-Organization: Not reported SEP Sequence Number: Not reported SEP Expenditure Amount: Not reported	
Enforcement Responsible Person: Not reported Enforcement Responsible Sub-Organization: Not reported SEP Sequence Number: Not reported SEP Expenditure Amount: Not reported	
Enforcement Responsible Sub-Organization: Not reported SEP Sequence Number: Not reported SEP Expenditure Amount: Not reported	
SEP Sequence Number: Not reported SEP Expenditure Amount: Not reported	
SEP Expenditure Amount: Not reported	
SED Schodulad Completion Date: Net reported	
SEP Scheduled Completion Date: Not reported	
SEP Actual Date: Not reported	
SEP Defaulted Date: Not reported	
SEP Type: Not reported	
SEP Type Description: Not reported	
Proposed Amount: Not reported	
Final Monetary Amount: Not reported	
Paid Amount: Not reported	
Final Count: Not reported	
Final Amount: Not reported	
Found Violation: Yes	
Agency Which Determined Violation: State	
Violation Short Description: Generators - Records/Reporting	r
Date Violation was Determined: 20080909	,
Actual Return to Compliance Date: 20090716	
Return to Compliance Qualifier: Documented	
Violation Responsible Agency: State	
Scheduled Compliance Date: 20100420	
Enforcement Identifier: 001	
Date of Enforcement Action: 20090319	
Enforcement Responsible Agency: State	
Enforcement Docket Number: Not reported	
Enforcement Attorney: Not reported	
Corrective Action Component: No	
Appeal Initiated Date: Not reported	
Appeal Resolution Date: Not reported	
Disposition Status Date: Not reported	
Disposition Status: Not reported	
Disposition Status Description: Not reported	
Consent/Final Order Sequence Number:Not reported	
Consent/Final Order Respondent Name: Not reported	
Consent/Final Order Lead Agency: Not reported	
Enforcement Type: WRITTEN INFORMAL	
Enforcement Responsible Person: Not reported	
Enforcement Responsible Sub-Organization: Not reported	
SEP Sequence Number: Not reported	
SEP Expenditure Amount: Not reported	
SEP Scheduled Completion Date: Not reported	
SEP Actual Date: Not reported	
SEP Defaulted Date: Not reported	
SEP Type: Not reported	

Database(s)

EDR ID Number EPA ID Number

CAWOOD PONTIAC BUICK HONDA (Continued)

SEP Type Description:	Not reported
Proposed Amount:	Not reported
Final Monetary Amount:	Not reported
Paid Amount:	Not reported
Final Count:	Not reported
Final Amount:	Not reported
	Not reported
Found Violation:	Yes
Found Violation:	
Agency Which Determined Violation:	State
Violation Short Description:	Generators - General
Date Violation was Determined:	19990729
Actual Return to Compliance Date:	19991012
Return to Compliance Qualifier:	Observed
Violation Responsible Agency:	State
Scheduled Compliance Date:	Not reported
Enforcement Identifier:	001
Date of Enforcement Action:	19990729
Enforcement Responsible Agency:	State
Enforcement Docket Number:	Not reported
Enforcement Attorney:	Not reported
Corrective Action Component:	No
Appeal Initiated Date:	Not reported
Appeal Resolution Date:	Not reported
Disposition Status Date:	Not reported
Disposition Status Date.	Not reported
•	Not reported
Disposition Status Description:	Not reported
Consent/Final Order Sequence Number:Not reported	Not non-out-oil
Consent/Final Order Respondent Name:	Not reported
•	Nature entral
Consent/Final Order Lead Agency:	Not reported
Consent/Final Order Lead Agency: Enforcement Type: WRITTEN INFO	RMAL
Consent/Final Order Lead Agency: Enforcement Type: WRITTEN INFO Enforcement Responsible Person:	RMAL Not reported
Consent/Final Order Lead Agency: Enforcement Type: WRITTEN INFO Enforcement Responsible Person: Enforcement Responsible Sub-Organization:	RMAL
Consent/Final Order Lead Agency: Enforcement Type: WRITTEN INFO Enforcement Responsible Person: Enforcement Responsible Sub-Organization: SEP Sequence Number: Not reported	RMAL Not reported
Consent/Final Order Lead Agency: Enforcement Type: WRITTEN INFOR Enforcement Responsible Person: Enforcement Responsible Sub-Organization: SEP Sequence Number: Not reported SEP Expenditure Amount:	RMAL Not reported
Consent/Final Order Lead Agency: Enforcement Type: WRITTEN INFO Enforcement Responsible Person: Enforcement Responsible Sub-Organization: SEP Sequence Number: Not reported	RMAL Not reported Not reported
Consent/Final Order Lead Agency: Enforcement Type: WRITTEN INFOR Enforcement Responsible Person: Enforcement Responsible Sub-Organization: SEP Sequence Number: Not reported SEP Expenditure Amount:	RMAL Not reported Not reported Not reported
Consent/Final Order Lead Agency: Enforcement Type: WRITTEN INFO Enforcement Responsible Person: Enforcement Responsible Sub-Organization: SEP Sequence Number: Not reported SEP Expenditure Amount: SEP Scheduled Completion Date:	RMAL Not reported Not reported Not reported Not reported
Consent/Final Order Lead Agency: Enforcement Type: WRITTEN INFO Enforcement Responsible Person: Enforcement Responsible Sub-Organization: SEP Sequence Number: Not reported SEP Expenditure Amount: SEP Scheduled Completion Date: SEP Actual Date:	RMAL Not reported Not reported Not reported Not reported Not reported
Consent/Final Order Lead Agency: Enforcement Type: WRITTEN INFO Enforcement Responsible Person: Enforcement Responsible Sub-Organization: SEP Sequence Number: Not reported SEP Expenditure Amount: SEP Scheduled Completion Date: SEP Actual Date: SEP Defaulted Date: SEP Type:	RMAL Not reported Not reported Not reported Not reported Not reported Not reported
Consent/Final Order Lead Agency: Enforcement Type: WRITTEN INFO Enforcement Responsible Person: Enforcement Responsible Sub-Organization: SEP Sequence Number: Not reported SEP Expenditure Amount: SEP Scheduled Completion Date: SEP Actual Date: SEP Defaulted Date: SEP Type: SEP Type Description:	RMAL Not reported Not reported Not reported Not reported Not reported Not reported Not reported
Consent/Final Order Lead Agency: Enforcement Type: WRITTEN INFO Enforcement Responsible Person: Enforcement Responsible Sub-Organization: SEP Sequence Number: Not reported SEP Expenditure Amount: SEP Scheduled Completion Date: SEP Actual Date: SEP Defaulted Date: SEP Type:	RMAL Not reported Not reported Not reported Not reported Not reported Not reported Not reported Not reported Not reported Not reported
Consent/Final Order Lead Agency: Enforcement Type: WRITTEN INFO Enforcement Responsible Person: Enforcement Responsible Sub-Organization: SEP Sequence Number: Not reported SEP Expenditure Amount: SEP Scheduled Completion Date: SEP Actual Date: SEP Defaulted Date: SEP Type: SEP Type Description: Proposed Amount:	RMAL Not reported Not reported
Consent/Final Order Lead Agency: Enforcement Type: WRITTEN INFO Enforcement Responsible Person: Enforcement Responsible Sub-Organization: SEP Sequence Number: Not reported SEP Expenditure Amount: SEP Scheduled Completion Date: SEP Actual Date: SEP Defaulted Date: SEP Type: SEP Type Description: Proposed Amount: Final Monetary Amount: Paid Amount:	RMAL Not reported Not reported
Consent/Final Order Lead Agency: Enforcement Type: WRITTEN INFO Enforcement Responsible Person: Enforcement Responsible Sub-Organization: SEP Sequence Number: Not reported SEP Expenditure Amount: SEP Scheduled Completion Date: SEP Actual Date: SEP Defaulted Date: SEP Type: SEP Type Description: Proposed Amount: Final Monetary Amount: Paid Amount: Final Count:	RMAL Not reported Not reported
Consent/Final Order Lead Agency: Enforcement Type: WRITTEN INFO Enforcement Responsible Person: Enforcement Responsible Sub-Organization: SEP Sequence Number: Not reported SEP Expenditure Amount: SEP Scheduled Completion Date: SEP Actual Date: SEP Defaulted Date: SEP Type: SEP Type Description: Proposed Amount: Final Monetary Amount: Paid Amount:	RMAL Not reported Not reported
Consent/Final Order Lead Agency: Enforcement Type: WRITTEN INFOR Enforcement Responsible Person: Enforcement Responsible Sub-Organization: SEP Sequence Number: Not reported SEP Expenditure Amount: SEP Scheduled Completion Date: SEP Actual Date: SEP Defaulted Date: SEP Type: SEP Type Description: Proposed Amount: Final Monetary Amount: Paid Amount: Final Count: Final Amount:	RMAL Not reported Not reported
Consent/Final Order Lead Agency: Enforcement Type: WRITTEN INFOR Enforcement Responsible Person: Enforcement Responsible Sub-Organization: SEP Sequence Number: Not reported SEP Expenditure Amount: SEP Scheduled Completion Date: SEP Actual Date: SEP Defaulted Date: SEP Type: SEP Type Description: Proposed Amount: Final Monetary Amount: Paid Amount: Final Count: Final Amount: Found Violation:	RMAL Not reported Not reported
Consent/Final Order Lead Agency: Enforcement Type: WRITTEN INFOR Enforcement Responsible Person: Enforcement Responsible Sub-Organization: SEP Sequence Number: Not reported SEP Expenditure Amount: SEP Scheduled Completion Date: SEP Actual Date: SEP Defaulted Date: SEP Type: SEP Type Description: Proposed Amount: Final Monetary Amount: Paid Amount: Final Count: Final Amount: Found Violation: Agency Which Determined Violation:	RMAL Not reported Not reported State
Consent/Final Order Lead Agency: Enforcement Type: WRITTEN INFOR Enforcement Responsible Person: Enforcement Responsible Sub-Organization: SEP Sequence Number: Not reported SEP Expenditure Amount: SEP Scheduled Completion Date: SEP Actual Date: SEP Defaulted Date: SEP Type: SEP Type Description: Proposed Amount: Final Monetary Amount: Paid Amount: Final Count: Final Amount: Found Violation: Agency Which Determined Violation: Violation Short Description:	RMAL Not reported Not reported State Generators - General
Consent/Final Order Lead Agency: Enforcement Type: WRITTEN INFOR Enforcement Responsible Person: Enforcement Responsible Sub-Organization: SEP Sequence Number: Not reported SEP Expenditure Amount: SEP Scheduled Completion Date: SEP Actual Date: SEP Defaulted Date: SEP Type: SEP Type Description: Proposed Amount: Final Monetary Amount: Paid Amount: Final Count: Final Amount: Found Violation: Agency Which Determined Violation: Violation Short Description: Date Violation was Determined:	RMAL Not reported Not reported
Consent/Final Order Lead Agency: Enforcement Type: WRITTEN INFOR Enforcement Responsible Person: Enforcement Responsible Sub-Organization: SEP Sequence Number: Not reported SEP Expenditure Amount: SEP Scheduled Completion Date: SEP Actual Date: SEP Defaulted Date: SEP Type: SEP Type Description: Proposed Amount: Final Monetary Amount: Final Count: Final Amount: Final Amount: Found Violation: Agency Which Determined Violation: Violation Short Description: Date Violation was Determined: Actual Return to Compliance Date:	RMAL Not reported Not reported
Consent/Final Order Lead Agency: Enforcement Type: WRITTEN INFOR Enforcement Responsible Person: Enforcement Responsible Sub-Organization: SEP Sequence Number: Not reported SEP Expenditure Amount: SEP Scheduled Completion Date: SEP Actual Date: SEP Defaulted Date: SEP Type: SEP Type Description: Proposed Amount: Final Monetary Amount: Paid Amount: Final Count: Final Amount: Final Amount: Found Violation: Agency Which Determined Violation: Violation Short Description: Date Violation was Determined: Actual Return to Compliance Date: Return to Compliance Qualifier:	RMAL Not reported Not reported
Consent/Final Order Lead Agency: Enforcement Type: WRITTEN INFOR Enforcement Responsible Person: Enforcement Responsible Sub-Organization: SEP Sequence Number: Not reported SEP Expenditure Amount: SEP Scheduled Completion Date: SEP Actual Date: SEP Defaulted Date: SEP Type: SEP Type Description: Proposed Amount: Final Monetary Amount: Paid Amount: Final Count: Final Amount: Final Amount: Found Violation: Agency Which Determined Violation: Violation Short Description: Date Violation was Determined: Actual Return to Compliance Date: Return to Compliance Qualifier: Violation Responsible Agency:	RMAL Not reported Not reported
Consent/Final Order Lead Agency: Enforcement Type: WRITTEN INFOR Enforcement Responsible Person: Enforcement Responsible Sub-Organization: SEP Sequence Number: Not reported SEP Expenditure Amount: SEP Scheduled Completion Date: SEP Actual Date: SEP Defaulted Date: SEP Type: SEP Type Description: Proposed Amount: Final Monetary Amount: Paid Amount: Final Count: Final Count: Final Amount: Found Violation: Agency Which Determined Violation: Violation Short Description: Date Violation was Determined: Actual Return to Compliance Date: Return to Compliance Qualifier: Violation Responsible Agency: Scheduled Compliance Date:	RMAL Not reported Documented State 20090716 Documented State 20100420
Consent/Final Order Lead Agency: Enforcement Type: WRITTEN INFOR Enforcement Responsible Person: Enforcement Responsible Sub-Organization: SEP Sequence Number: Not reported SEP Expenditure Amount: SEP Scheduled Completion Date: SEP Actual Date: SEP Defaulted Date: SEP Type: SEP Type Description: Proposed Amount: Final Monetary Amount: Paid Amount: Final Count: Final Count: Final Amount: Found Violation: Agency Which Determined Violation: Violation Short Description: Date Violation was Determined: Actual Return to Compliance Date: Return to Compliance Date: Return to Compliance Date: Enforcement Identifier:	RMAL Not reported Documented State 20100420 001
Consent/Final Order Lead Agency: Enforcement Type: WRITTEN INFOR Enforcement Responsible Person: Enforcement Responsible Sub-Organization: SEP Sequence Number: Not reported SEP Expenditure Amount: SEP Scheduled Completion Date: SEP Actual Date: SEP Defaulted Date: SEP Type: SEP Type Description: Proposed Amount: Final Monetary Amount: Paid Amount: Final Count: Final Count: Final Amount: Found Violation: Agency Which Determined Violation: Violation Short Description: Date Violation was Determined: Actual Return to Compliance Date: Return to Compliance Qualifier: Violation Responsible Agency: Scheduled Compliance Date:	RMAL Not reported Documented State 20090716 Documented State 20100420
Consent/Final Order Lead Agency: Enforcement Type: WRITTEN INFO Enforcement Responsible Person: Enforcement Responsible Sub-Organization: SEP Sequence Number: Not reported SEP Expenditure Amount: SEP Scheduled Completion Date: SEP Actual Date: SEP Defaulted Date: SEP Defaulted Date: SEP Type: SEP Type Description: Proposed Amount: Final Monetary Amount: Paid Amount: Final Count: Final Amount: Found Violation: Agency Which Determined Violation: Violation Short Description: Date Violation was Determined: Actual Return to Compliance Date: Return to Compliance Date: Return to Compliance Date: Enforcement Identifier: Date of Enforcement Action: Enforcement Responsible Agency:	RMAL Not reported Documented State 20100420 001
Consent/Final Order Lead Agency: Enforcement Type: WRITTEN INFO Enforcement Responsible Person: Enforcement Responsible Sub-Organization: SEP Sequence Number: Not reported SEP Expenditure Amount: SEP Scheduled Completion Date: SEP Actual Date: SEP Defaulted Date: SEP Defaulted Date: SEP Type: SEP Type Description: Proposed Amount: Final Monetary Amount: Paid Amount: Final Count: Final Count: Final Amount: Found Violation: Agency Which Determined Violation: Violation Short Description: Date Violation was Determined: Actual Return to Compliance Date: Return to Compliance Date: Return to Compliance Date: Enforcement Identifier: Date of Enforcement Action:	RMALNot reportedNot reportedDocumentedState20090716DocumentedState2010042000120090319

Database(s)

EDR ID Number EPA ID Number

CAWOOD PONTIAC BUICK HONDA (Continued)

Enforcement Attorney:	Not reported
Corrective Action Component:	No
Appeal Initiated Date:	Not reported
Appeal Resolution Date:	Not reported
Disposition Status Date:	Not reported
Disposition Status:	Not reported
Disposition Status Description:	Not reported
Consent/Final Order Sequence Number:Not reported	
Consent/Final Order Respondent Name:	Not reported
Consent/Final Order Lead Agency:	Not reported
Enforcement Type: WRITTEN INFOR	RMAL
Enforcement Responsible Person:	Not reported
Enforcement Responsible Sub-Organization:	Not reported
SEP Sequence Number: Not reported	
SEP Expenditure Amount:	Not reported
SEP Scheduled Completion Date:	Not reported
SEP Actual Date:	Not reported
SEP Defaulted Date:	Not reported
SEP Type:	Not reported
SEP Type Description:	Not reported
Proposed Amount:	Not reported
Final Monetary Amount:	Not reported
Paid Amount:	Not reported
Final Count:	Not reported
Final Amount:	Not reported
Found Violation:	Yes
Agency Which Determined Violation:	State
Violation Short Description:	LDR - General
Date Violation was Determined:	20080909
Actual Return to Compliance Date:	20090716
Return to Compliance Qualifier:	Documented
Violation Responsible Agency:	State
Scheduled Compliance Date:	20091110
Enforcement Identifier:	001
Date of Enforcement Action:	20081003
Enforcement Responsible Agency:	State
Enforcement Docket Number:	Not reported
Enforcement Attorney:	Not reported
Corrective Action Component:	No
Appeal Initiated Date:	Not reported
Appeal Resolution Date:	Not reported
Disposition Status Date:	Not reported
Disposition Status:	Notreponeu
	Not reported
	Not reported
Disposition Status Description:	
	Not reported
Disposition Status Description: Consent/Final Order Sequence Number:Not reported	Not reported Not reported
Disposition Status Description: Consent/Final Order Sequence Number:Not reported Consent/Final Order Respondent Name:	Not reported Not reported Not reported Not reported
Disposition Status Description: Consent/Final Order Sequence Number:Not reported Consent/Final Order Respondent Name: Consent/Final Order Lead Agency: Enforcement Type: WRITTEN INFOR	Not reported Not reported Not reported Not reported
Disposition Status Description: Consent/Final Order Sequence Number:Not reported Consent/Final Order Respondent Name: Consent/Final Order Lead Agency: Enforcement Type: WRITTEN INFOF Enforcement Responsible Person:	Not reported Not reported Not reported Not reported RMAL
Disposition Status Description: Consent/Final Order Sequence Number:Not reported Consent/Final Order Respondent Name: Consent/Final Order Lead Agency: Enforcement Type: WRITTEN INFOF Enforcement Responsible Person: Enforcement Responsible Sub-Organization:	Not reported Not reported Not reported Not reported RMAL Not reported
Disposition Status Description: Consent/Final Order Sequence Number:Not reported Consent/Final Order Respondent Name: Consent/Final Order Lead Agency: Enforcement Type: WRITTEN INFOF Enforcement Responsible Person: Enforcement Responsible Sub-Organization: SEP Sequence Number: Not reported	Not reported Not reported Not reported Not reported RMAL Not reported Not reported
Disposition Status Description: Consent/Final Order Sequence Number:Not reported Consent/Final Order Respondent Name: Consent/Final Order Lead Agency: Enforcement Type: WRITTEN INFOF Enforcement Responsible Person: Enforcement Responsible Sub-Organization: SEP Sequence Number: Not reported SEP Expenditure Amount:	Not reported Not reported Not reported Not reported Not reported Not reported Not reported
Disposition Status Description: Consent/Final Order Sequence Number:Not reported Consent/Final Order Respondent Name: Consent/Final Order Lead Agency: Enforcement Type: WRITTEN INFOF Enforcement Responsible Person: Enforcement Responsible Sub-Organization: SEP Sequence Number: Not reported	Not reported Not reported Not reported Not reported RMAL Not reported Not reported Not reported Not reported
Disposition Status Description: Consent/Final Order Sequence Number:Not reported Consent/Final Order Respondent Name: Consent/Final Order Lead Agency: Enforcement Type: WRITTEN INFOF Enforcement Responsible Person: Enforcement Responsible Sub-Organization: SEP Sequence Number: Not reported SEP Expenditure Amount: SEP Scheduled Completion Date:	Not reported Not reported Not reported Not reported RMAL Not reported Not reported Not reported Not reported Not reported Not reported
Disposition Status Description: Consent/Final Order Sequence Number:Not reported Consent/Final Order Respondent Name: Consent/Final Order Lead Agency: Enforcement Type: WRITTEN INFOF Enforcement Responsible Person: Enforcement Responsible Sub-Organization: SEP Sequence Number: Not reported SEP Expenditure Amount: SEP Scheduled Completion Date: SEP Actual Date:	Not reported Not reported Not reported Not reported RMAL Not reported Not reported Not reported Not reported

Database(s)

EDR ID Number EPA ID Number

CAWOOD PONTIAC BUICK HONDA (Continued)

SEP Type Description:	Not reported
Proposed Amount:	Not reported
Final Monetary Amount:	Not reported
Paid Amount:	Not reported
Final Count:	Not reported
Final Amount:	Not reported
Found Violation:	Yes
Agency Which Determined Violation:	State
Violation Short Description:	State Statute or Regulation
Date Violation was Determined:	20080909
Actual Return to Compliance Date:	20090716
Return to Compliance Qualifier:	Documented
Violation Responsible Agency:	State
Scheduled Compliance Date:	20100420
Enforcement Identifier:	001
Date of Enforcement Action:	20090319
Enforcement Responsible Agency:	State
Enforcement Docket Number:	Not reported
Enforcement Attorney: Corrective Action Component: Appeal Initiated Date: Appeal Resolution Date: Disposition Status Date: Disposition Status: Disposition Status Description: Consent/Final Order Sequence Number:Not reported Consent/Final Order Respondent Name: Consent/Final Order Lead Agency:	Not reported No Not reported Not reported Not reported Not reported Not reported Not reported Not reported
Enforcement Type: WRITTEN INFOR Enforcement Responsible Person: Enforcement Responsible Sub-Organization:	
SEP Sequence Number:Not reportedSEP Expenditure Amount:SEP Expenditure Amount:SEP Scheduled Completion Date:SEP Actual Date:SEP Actual Date:SEP Type:SEP Type:SEP Type Description:Proposed Amount:Final Monetary Amount:Paid Amount:Final Count:Final Amount:Final Amount:	Not reported Not reported
Found Violation:	Yes
Agency Which Determined Violation:	State
Violation Short Description:	LDR - General
Date Violation was Determined:	20080909
Actual Return to Compliance Date:	20090716
Return to Compliance Qualifier:	Documented
Violation Responsible Agency:	State
Scheduled Compliance Date:	20100420
Enforcement Identifier:	001
Date of Enforcement Action:	20090319
Enforcement Responsible Agency:	State
Enforcement Docket Number:	Not reported

Database(s)

EDR ID Number EPA ID Number

CAWOOD PONTIAC BUICK HONDA (Continued)

Enforcement Attorney:	Not reported
Corrective Action Component:	No
Appeal Initiated Date:	Not reported
Appeal Resolution Date:	Not reported
Disposition Status Date:	Not reported
Disposition Status:	Not reported
Disposition Status Description:	Not reported
Consent/Final Order Sequence Number:Not reported	Notreported
Consent/Final Order Respondent Name:	Not reported
•	Not reported
Consent/Final Order Lead Agency: Enforcement Type: WRITTEN INFOR	Not reported
Enforcement Type: WRITTEN INFOF Enforcement Responsible Person:	
•	Not reported
Enforcement Responsible Sub-Organization: SEP Sequence Number: Not reported	Not reported
	Not reported
SEP Expenditure Amount:	Not reported
SEP Scheduled Completion Date:	Not reported
SEP Actual Date:	Not reported
SEP Defaulted Date:	Not reported
SEP Type:	Not reported
SEP Type Description:	Not reported
Proposed Amount:	Not reported
Final Monetary Amount:	Not reported
Paid Amount:	Not reported
Final Count:	Not reported
Final Amount:	Not reported
Found Violation:	Yes
Agency Which Determined Violation:	State
Violation Short Description:	State Statute or Regulation
Date Violation was Determined:	20080909
Actual Return to Compliance Date:	20090716
Return to Compliance Qualifier:	Decumented
	Documented
•	State
Violation Responsible Agency:	
•	State
Violation Responsible Agency: Scheduled Compliance Date:	State 20091110 001
Violation Responsible Agency: Scheduled Compliance Date: Enforcement Identifier: Date of Enforcement Action:	State 20091110 001 20081003
Violation Responsible Agency: Scheduled Compliance Date: Enforcement Identifier: Date of Enforcement Action: Enforcement Responsible Agency:	State 20091110 001 20081003 State
Violation Responsible Agency: Scheduled Compliance Date: Enforcement Identifier: Date of Enforcement Action: Enforcement Responsible Agency: Enforcement Docket Number:	State 20091110 001 20081003 State Not reported
Violation Responsible Agency: Scheduled Compliance Date: Enforcement Identifier: Date of Enforcement Action: Enforcement Responsible Agency: Enforcement Docket Number: Enforcement Attorney:	State 20091110 001 20081003 State
Violation Responsible Agency: Scheduled Compliance Date: Enforcement Identifier: Date of Enforcement Action: Enforcement Responsible Agency: Enforcement Docket Number: Enforcement Attorney: Corrective Action Component:	State 20091110 001 20081003 State Not reported Not reported No
Violation Responsible Agency: Scheduled Compliance Date: Enforcement Identifier: Date of Enforcement Action: Enforcement Responsible Agency: Enforcement Docket Number: Enforcement Attorney: Corrective Action Component: Appeal Initiated Date:	State 20091110 001 20081003 State Not reported Not reported No Not reported
Violation Responsible Agency: Scheduled Compliance Date: Enforcement Identifier: Date of Enforcement Action: Enforcement Responsible Agency: Enforcement Docket Number: Enforcement Attorney: Corrective Action Component: Appeal Initiated Date: Appeal Resolution Date:	State 20091110 001 20081003 State Not reported Not reported Not reported Not reported Not reported
Violation Responsible Agency: Scheduled Compliance Date: Enforcement Identifier: Date of Enforcement Action: Enforcement Responsible Agency: Enforcement Docket Number: Enforcement Attorney: Corrective Action Component: Appeal Initiated Date: Appeal Resolution Date: Disposition Status Date:	State 20091110 001 20081003 State Not reported Not reported Not reported Not reported Not reported Not reported
Violation Responsible Agency: Scheduled Compliance Date: Enforcement Identifier: Date of Enforcement Action: Enforcement Responsible Agency: Enforcement Docket Number: Enforcement Attorney: Corrective Action Component: Appeal Initiated Date: Appeal Resolution Date: Disposition Status Date: Disposition Status:	State 20091110 001 20081003 State Not reported Not reported Not reported Not reported Not reported Not reported Not reported
Violation Responsible Agency: Scheduled Compliance Date: Enforcement Identifier: Date of Enforcement Action: Enforcement Responsible Agency: Enforcement Docket Number: Enforcement Attorney: Corrective Action Component: Appeal Initiated Date: Appeal Resolution Date: Disposition Status Date: Disposition Status: Disposition Status Description:	State 20091110 001 20081003 State Not reported Not reported Not reported Not reported Not reported Not reported
Violation Responsible Agency: Scheduled Compliance Date: Enforcement Identifier: Date of Enforcement Action: Enforcement Responsible Agency: Enforcement Docket Number: Enforcement Attorney: Corrective Action Component: Appeal Initiated Date: Appeal Resolution Date: Disposition Status Date: Disposition Status: Disposition Status: Disposition Status Description: Consent/Final Order Sequence Number:Not reported	State 20091110 001 20081003 State Not reported Not reported Not reported Not reported Not reported Not reported Not reported Not reported
Violation Responsible Agency: Scheduled Compliance Date: Enforcement Identifier: Date of Enforcement Action: Enforcement Responsible Agency: Enforcement Docket Number: Enforcement Attorney: Corrective Action Component: Appeal Initiated Date: Appeal Resolution Date: Disposition Status Date: Disposition Status Date: Disposition Status: Disposition Status Description: Consent/Final Order Sequence Number:Not reported Consent/Final Order Respondent Name:	State 20091110 001 20081003 State Not reported Not reported Not reported Not reported Not reported Not reported Not reported Not reported
Violation Responsible Agency: Scheduled Compliance Date: Enforcement Identifier: Date of Enforcement Action: Enforcement Responsible Agency: Enforcement Docket Number: Enforcement Docket Number: Enforcement Attorney: Corrective Action Component: Appeal Initiated Date: Appeal Initiated Date: Appeal Resolution Date: Disposition Status Date: Disposition Status Date: Disposition Status: Disposition Status Description: Consent/Final Order Sequence Number:Not reported Consent/Final Order Respondent Name: Consent/Final Order Lead Agency:	State 20091110 001 20081003 State Not reported Not reported
Violation Responsible Agency: Scheduled Compliance Date: Enforcement Identifier: Date of Enforcement Action: Enforcement Responsible Agency: Enforcement Docket Number: Enforcement Attorney: Corrective Action Component: Appeal Initiated Date: Appeal Resolution Date: Disposition Status Date: Disposition Status Date: Disposition Status: Disposition Status Description: Consent/Final Order Sequence Number:Not reported Consent/Final Order Respondent Name: Consent/Final Order Lead Agency: Enforcement Type: WRITTEN INFOR	State 20091110 001 20081003 State Not reported Not reported Not reported Not reported Not reported Not reported Not reported Not reported Not reported RMAL
Violation Responsible Agency: Scheduled Compliance Date: Enforcement Identifier: Date of Enforcement Action: Enforcement Responsible Agency: Enforcement Docket Number: Enforcement Attorney: Corrective Action Component: Appeal Initiated Date: Appeal Resolution Date: Disposition Status Date: Disposition Status Date: Disposition Status Description: Consent/Final Order Sequence Number:Not reported Consent/Final Order Respondent Name: Consent/Final Order Lead Agency: Enforcement Type: WRITTEN INFOR Enforcement Responsible Person:	State 20091110 001 20081003 State Not reported Not reported
Violation Responsible Agency: Scheduled Compliance Date: Enforcement Identifier: Date of Enforcement Action: Enforcement Responsible Agency: Enforcement Docket Number: Enforcement Docket Number: Enforcement Attorney: Corrective Action Component: Appeal Initiated Date: Appeal Resolution Date: Disposition Status Date: Disposition Status Date: Disposition Status Description: Consent/Final Order Sequence Number:Not reported Consent/Final Order Respondent Name: Consent/Final Order Lead Agency: Enforcement Type: WRITTEN INFOR Enforcement Responsible Person: Enforcement Responsible Sub-Organization:	State 20091110 001 20081003 State Not reported Not reported Not reported Not reported Not reported Not reported Not reported Not reported Not reported RMAL
Violation Responsible Agency: Scheduled Compliance Date: Enforcement Identifier: Date of Enforcement Action: Enforcement Responsible Agency: Enforcement Docket Number: Enforcement Attorney: Corrective Action Component: Appeal Initiated Date: Appeal Resolution Date: Disposition Status Date: Disposition Status Date: Disposition Status Description: Consent/Final Order Sequence Number:Not reported Consent/Final Order Respondent Name: Consent/Final Order Lead Agency: Enforcement Type: WRITTEN INFOR Enforcement Responsible Person: Enforcement Responsible Sub-Organization: SEP Sequence Number: Not reported	State 20091110 001 20081003 State Not reported Not reported
Violation Responsible Agency: Scheduled Compliance Date: Enforcement Identifier: Date of Enforcement Action: Enforcement Responsible Agency: Enforcement Docket Number: Enforcement Attorney: Corrective Action Component: Appeal Initiated Date: Appeal Resolution Date: Disposition Status Date: Disposition Status Date: Disposition Status Date: Disposition Status Description: Consent/Final Order Sequence Number:Not reported Consent/Final Order Respondent Name: Consent/Final Order Lead Agency: Enforcement Type: WRITTEN INFOR Enforcement Responsible Person: Enforcement Responsible Sub-Organization: SEP Sequence Number: Not reported SEP Expenditure Amount:	State 20091110 001 20081003 State Not reported Not reported
Violation Responsible Agency: Scheduled Compliance Date: Enforcement Identifier: Date of Enforcement Action: Enforcement Responsible Agency: Enforcement Docket Number: Enforcement Attorney: Corrective Action Component: Appeal Initiated Date: Appeal Resolution Date: Disposition Status Date: Disposition Status Date: Disposition Status Date: Disposition Status Description: Consent/Final Order Sequence Number:Not reported Consent/Final Order Respondent Name: Consent/Final Order Lead Agency: Enforcement Type: Enforcement Responsible Person: Enforcement Responsible Sub-Organization: SEP Sequence Number: Not reported SEP Expenditure Amount: SEP Scheduled Completion Date:	State 20091110 001 20081003 State Not reported Not reported
Violation Responsible Agency: Scheduled Compliance Date: Enforcement Identifier: Date of Enforcement Action: Enforcement Responsible Agency: Enforcement Docket Number: Enforcement Docket Number: Enforcement Attorney: Corrective Action Component: Appeal Initiated Date: Appeal Resolution Date: Disposition Status Date: Disposition Status Date: Disposition Status Description: Consent/Final Order Sequence Number:Not reported Consent/Final Order Respondent Name: Consent/Final Order Lead Agency: Enforcement Type: WRITTEN INFOR Enforcement Responsible Person: Enforcement Responsible Sub-Organization: SEP Sequence Number: Not reported SEP Expenditure Amount: SEP Scheduled Completion Date: SEP Actual Date:	State 20091110 001 20081003 State Not reported Not reported
Violation Responsible Agency: Scheduled Compliance Date: Enforcement Identifier: Date of Enforcement Action: Enforcement Responsible Agency: Enforcement Docket Number: Enforcement Attorney: Corrective Action Component: Appeal Initiated Date: Appeal Resolution Date: Disposition Status Date: Disposition Status Date: Disposition Status Date: Disposition Status Description: Consent/Final Order Sequence Number:Not reported Consent/Final Order Respondent Name: Consent/Final Order Lead Agency: Enforcement Type: Enforcement Responsible Person: Enforcement Responsible Sub-Organization: SEP Sequence Number: Not reported SEP Expenditure Amount: SEP Scheduled Completion Date:	State 20091110 001 20081003 State Not reported Not reported

Database(s)

EDR ID Number EPA ID Number

1000339873

CAWOOD PONTIAC BUICK HONDA (Continued)

(••••••••••••••••••••••••••••••••••••••	
SEP Type Description:	Not reported
Proposed Amount:	Not reported
Final Monetary Amount:	Not reported
Paid Amount:	Not reported
Final Count:	Not reported
Final Amount:	Not reported
Found Violation:	Yes
Agency Which Determined Violation:	State
Violation Short Description:	Generators - Records/Reporting
Date Violation was Determined:	20080909
Actual Return to Compliance Date:	20090716
Return to Compliance Qualifier:	Documented
Violation Responsible Agency:	State
Scheduled Compliance Date:	20091110
Enforcement Identifier:	001
Date of Enforcement Action:	20081003
Enforcement Responsible Agency:	State
Enforcement Docket Number:	Not reported
Enforcement Attorney:	Not reported
Corrective Action Component:	No
Appeal Initiated Date:	Not reported
Appeal Resolution Date:	Not reported
Disposition Status Date:	Not reported
Disposition Status:	Not reported
Disposition Status Description: Consent/Final Order Sequence Number:Not reported	Not reported
Consent/Final Order Respondent Name:	Not reported
Consent/Final Order Lead Agency:	Not reported
Enforcement Type: WRITTEN INFOR	
Enforcement Responsible Person:	Not reported
Enforcement Responsible Sub-Organization:	Not reported
SEP Sequence Number: Not reported	
SEP Expenditure Amount:	Not reported
SEP Scheduled Completion Date:	Not reported
SEP Actual Date:	Not reported
SEP Defaulted Date:	Not reported
SEP Type:	Not reported
SEP Type Description:	Not reported
Proposed Amount:	Not reported
Final Monetary Amount:	Not reported
Paid Amount:	Not reported
Final Count:	Not reported
Final Amount:	Not reported
Evaluation Action Summary:	
Evaluation Date:	19990721
Evaluation Responsible Agency:	State
Found Violation:	Yes
Evaluation Type Description:	COMPLIANCE EVALUATION INSPECTION ON-SITE
Evaluation Responsible Person Identifier:	Not reported
Evaluation Responsible Sub-Organization:	Not reported
Actual Return to Compliance Date:	19991012
Scheduled Compliance Date:	19990923
Date of Request:	Not reported
Date Response Received:	Not reported
Request Agency:	Not reported

Database(s) E

EDR ID Number EPA ID Number

CAWOOD PONTIAC BUICK HONDA (Continued)

WOOD PONTIAC BUICK HONDA (Continued)	100033
Former Citation:	Not reported
Evaluation Date:	20080909
Evaluation Responsible Agency:	State
Found Violation:	Yes
Evaluation Type Description:	COMPLIANCE EVALUATION INSPECTION ON-SITE
Evaluation Responsible Person Identifier:	Not reported
Evaluation Responsible Sub-Organization:	Not reported
Actual Return to Compliance Date:	20090716
Scheduled Compliance Date:	20091110
Date of Request:	Not reported
Date Response Received:	Not reported
Request Agency:	Not reported
Former Citation:	Not reported
Evaluation Date:	20080909
Evaluation Responsible Agency:	State
Found Violation:	Yes
Evaluation Type Description:	COMPLIANCE EVALUATION INSPECTION ON-SITE
Evaluation Responsible Person Identifier:	Not reported
Evaluation Responsible Sub-Organization:	Not reported
Actual Return to Compliance Date:	20090319
Scheduled Compliance Date:	20091110
Date of Request:	Not reported
Date Response Received:	Not reported
Request Agency:	Not reported
Former Citation:	Not reported
Evaluation Date:	20080909
Evaluation Responsible Agency:	State
Found Violation:	Yes
Evaluation Type Description:	COMPLIANCE EVALUATION INSPECTION ON-SITE
Evaluation Responsible Person Identifier:	Not reported
Evaluation Responsible Sub-Organization:	Not reported
Actual Return to Compliance Date:	20090716
Scheduled Compliance Date: Date of Request:	20100420 Not reported
Date Response Received:	Not reported Not reported
Request Agency:	Not reported
Former Citation:	Not reported
Evaluation Date:	19990721
Evaluation Responsible Agency:	State
Found Violation:	Yes
Evaluation Type Description:	COMPLIANCE EVALUATION INSPECTION ON-SITE
Evaluation Responsible Person Identifier:	Not reported
Evaluation Responsible Sub-Organization:	Not reported
Actual Return to Compliance Date:	19991012
Scheduled Compliance Date:	Not reported
Date of Request:	Not reported
Date Response Received:	Not reported
Request Agency:	Not reported
Former Citation:	Not reported
Evaluation Date:	20080909
Evaluation Responsible Agency:	State
Found Violation:	Yes

EDR ID Number Database(s) **EPA ID Number**

CAWOOD PONTIAC BUICK HONDA (Continued)

Evaluation Type Description: Evaluation Responsible Person Identifier: Evaluation Responsible Sub-Organization: Actual Return to Compliance Date: Scheduled Compliance Date: Date of Request: Date Response Received: Request Agency: Former Citation:

Evaluation Date: Evaluation Responsible Agency: Found Violation: Evaluation Type Description: Evaluation Responsible Person Identifier: Evaluation Responsible Sub-Organization: Actual Return to Compliance Date: Scheduled Compliance Date: Date of Request: Date Response Received: Request Agency: Former Citation:

Evaluation Date: Evaluation Responsible Agency: Found Violation: Evaluation Type Description: Evaluation Responsible Person Identifier: Evaluation Responsible Sub-Organization: Actual Return to Compliance Date: Scheduled Compliance Date: Date of Request: Date Response Received: Request Agency: Former Citation:

Evaluation Date: Evaluation Responsible Agency: Found Violation: **Evaluation Type Description:** Evaluation Responsible Person Identifier: Evaluation Responsible Sub-Organization: Actual Return to Compliance Date: Scheduled Compliance Date: Date of Request: Date Response Received: Request Agency: Former Citation:

Evaluation Date: Evaluation Responsible Agency: Found Violation: Evaluation Type Description: Evaluation Responsible Person Identifier: Evaluation Responsible Sub-Organization: Actual Return to Compliance Date: Scheduled Compliance Date:

COMPLIANCE EVALUATION INSPECTION ON-SITE Not reported Not reported 20090716 20100420 Not reported Not reported Not reported Not reported 20080909 State Yes COMPLIANCE EVALUATION INSPECTION ON-SITE Not reported Not reported 20090716 20091110 Not reported Not reported Not reported Not reported 20080909 State Yes COMPLIANCE EVALUATION INSPECTION ON-SITE Not reported Not reported 20090716 20100420 Not reported Not reported Not reported Not reported 20080909 State Yes COMPLIANCE EVALUATION INSPECTION ON-SITE Not reported Not reported 20090716 20100420 Not reported Not reported Not reported Not reported 20080909 State Yes COMPLIANCE EVALUATION INSPECTION ON-SITE Not reported Not reported 20090716

C19

< 1/8 1 ft.

MAP FINDINGS

Database(s)

EDR ID Number EPA ID Number

1000339873

CAWOOD PONTIAC BUICK HONDA (Continued)

Not reported Not reported Not reported 20080909 State Yes COMPLIANCE EVALUATION INSPECTION ON-SITE Not reported Not reported 20090716 20091110 Not reported Not reported Not reported Not reported Not reported Not reported
Not reported Not reported 20080909 State Yes COMPLIANCE EVALUATION INSPECTION ON-SITE Not reported Not reported 20090716 20091110 Not reported Not reported Not reported Not reported Not reported Not reported
Not reported 20080909 State Yes COMPLIANCE EVALUATION INSPECTION ON-SITE Not reported 20090716 20091110 Not reported Not reported Not reported Not reported Not reported
20080909 State Yes COMPLIANCE EVALUATION INSPECTION ON-SITE Not reported 20090716 20091110 Not reported Not reported Not reported Not reported Not reported
State Yes COMPLIANCE EVALUATION INSPECTION ON-SITE Not reported 20090716 20091110 Not reported Not reported Not reported Not reported
Yes COMPLIANCE EVALUATION INSPECTION ON-SITE Not reported 20090716 20091110 Not reported Not reported Not reported Not reported Not reported
COMPLIANCE EVALUATION INSPECTION ON-SITE Not reported 20090716 20091110 Not reported Not reported Not reported Not reported Not reported
Not reported Not reported 20090716 20091110 Not reported Not reported Not reported Not reported
Not reported 20090716 20091110 Not reported Not reported Not reported Not reported
20090716 20091110 Not reported Not reported Not reported Not reported
20091110 Not reported Not reported Not reported
Not reported Not reported Not reported Not reported
Not reported Not reported Not reported
Not reported Not reported
Not reported
motion system that supports the Resource
motion system that supports the Resource
motion system that supports the Possures
motion system that supports the Resource
rmation system that supports the Resource / Act (RCRA) program through the tracking of I to facilities that generate, transport, of hazardous waste. RCRAInfo allows RCRA otification, permit, compliance, and equired under RCRA.
ewing on your computer to access he EDR Site Report.
339873
42280117
echo.epa.gov/detailed-facility-report?fid=110042280117
OOD PONTIAC BUICK HONDA
PINE GROVE AVE
T HURON, MI 48060
MI INVENTORY S11403011 N/A
;

Relative: INVENTORY: Lower Name: Actual: Address: 599 ft. City,State,Zip: District: District: Data Source: Location ID: Lower Lust Name:	MDOT 2308 PINE GROVE AVE. PORT HURON, MI 48060 Port Huron (City of) Warren Risks Not Determined 7427 Not reported
--	--

Database(s)

EDR ID Number EPA ID Number

	MDOT (Continued)			S114030112
	Regulatory Progra@01			
	Release Status: Not repo			
	Project Manager: Barrows Latitude: 42.9979			
	Longitude: -82.4359			
F20	SHELL PORT HURON #3		MILUST	U004192815
< 1/8			MI UST	N/A
< 1/o 1 ft.	PORT HURON, MI 48060			
1 10	Site 1 of 7 in cluster F			
Relative:	LUST:			
Lower	Name:	SHELL PORT HURON #3		
Actual:	Address:	2014 PINE GROVE AVE		
595 ft.	City,State,Zip:	PORT HURON, MI 48060-		
	Facility ID:	00010347		
	Source:	STATE OF MICHIGAN		
	Owner Name:	OWNERADDRESS UNKNOWN		
	Owner Address:	Not Recorded		
	Owner City,St,Zip:	Not Recorded, MI 99999-		
	Owner Contact:	Not reported		
	Owner Phone:	Not reported		
	Country:	USA		
	District:	Warren		
	Site Name: Latitude:	Location #1231 42.99637		
	Longitude:	-82.43467		
	Date of Collection:	02/25/2009		
	Method of Collection:	GPS Code Meas. Standard Positioning Service SA Off		
	Accuracy:	40		
	Accuracy Value Unit:	FEET		
	Horizontal Data:	NAD83		
	Point Line Area:	POINT		
	Desc Category:	Plant Entrance (Freight)		
	Regulatory Program:	Not reported		
	Risk Condition:	Not reported		
	Project Manager:	Not reported		
	Senate District:	Not reported		
	House District:	Not reported		
	US Congressional District:	Not reported		
	Leak Number:	C-0663-00		
	Release Date:	07/12/2000		
	Substance Released:	Gasoline		
	Release Status:	Open		
	Release Closed Date:	Not reported		
	UST:			
	Name:	SHELL PORT HURON #3		
	Address:	2014 PINE GROVE AVE		
	City,State,Zip:	PORT HURON 48060-3243		
	Facility Type:	ACTIVE		
	Facility ID:	00010347		
	Owner Name:	OWNER ADDRESS UNKNOWN		
	Owner Address:	NOT RECORDED		
	Owner City:	NOT RECORDED		
	Owner State:	XX		

Database(s)

EDR ID Number EPA ID Number

U004192815

SHELL PORT HURON #3 (Continued)

Owner Zip: **Owner Contact:** Owner Phone: Contact: Contact Phone: Date of Collection: Accuracy: Horizontal Datum: Accuracy Value Unit: Source: Point Line Area: Desc Category: Method of Collection: District: Tank ID: Capacity: Tank Status: Substance: Install Date: Remove Date: Tank Number: Tank Details Compartments: Tank Release Detection: Pipe Release Detection: Piping Material: Piping Type: Tank Construction: Impressed Device: Latitude: Longitude: Name: Address: City,State,Zip: Facility Type: Facility ID: Owner Name: **Owner Address:** Owner City: Owner State: Owner Zip: **Owner Contact:** Owner Phone: Contact: Contact Phone: Date of Collection: Accuracy: Horizontal Datum: Accuracy Value Unit: Source: Point Line Area: Desc Category: Method of Collection: District: Tank ID: Capacity: Tank Status:

99999 Not reported 4 1000 Removed from Ground Used Oil 05/01/1972 09/07/1994 Not reported SHELL PORT HURON #3 2014 PINE GROVE AVE PORT HURON 48060-3243 ACTIVE 00010347 OWNER ADDRESS UNKNOWN NOT RECORDED NOT RECORDED ΧХ 99999 Not reported 3 8000 Currently In Use

Database(s)

EDR ID Number EPA ID Number

SHELL PORT HURON #3 (Continued)

Substance: Gasoline 05/01/1972 Install Date: Not reported Remove Date: Tank Number: Not reported Tank Details Compartments: Not reported Tank Release Detection: Not reported Not reported Pipe Release Detection: Piping Material: Not reported Piping Type: Not reported Tank Construction: Not reported Impressed Device: Not reported Latitude: Not reported Longitude: Not reported SHELL PORT HURON #3 Name: Address: 2014 PINE GROVE AVE City,State,Zip: PORT HURON 48060-3243 Facility Type: ACTIVE Facility ID: 00010347 OWNER ADDRESS UNKNOWN Owner Name: Owner Address: NOT RECORDED NOT RECORDED Owner City: **Owner State:** ΧХ Owner Zip: 99999 Owner Contact: Not reported Owner Phone: Not reported Contact: Not reported Contact Phone: Not reported Date of Collection: Not reported Not reported Accuracy: Not reported Horizontal Datum: Accuracy Value Unit: Not reported Source: Not reported Point Line Area: Not reported Not reported Desc Category: Method of Collection: Not reported District: Not reported Tank ID: 2 Capacity: 8000 Currently In Use Tank Status: Substance: Gasoline Install Date: 05/01/1972 Remove Date: Not reported Not reported Tank Number: Not reported Tank Details Compartments: Tank Release Detection: Not reported Pipe Release Detection: Not reported Piping Material: Not reported Piping Type: Not reported Tank Construction: Not reported Impressed Device: Not reported Latitude: Not reported Not reported Longitude: SHELL PORT HURON #3 Name: Address: 2014 PINE GROVE AVE City,State,Zip: PORT HURON 48060-3243

Database(s)

EDR ID Number EPA ID Number

SHELL PORT HURON #3 (Continued)

ACTIVE Facility Type: Facility ID: 00010347 Owner Name: OWNER ADDRESS UNKNOWN Owner Address: NOT RECORDED NOT RECORDED Owner City: Owner State: ΧХ Owner Zip: 99999 Owner Contact: Not reported Owner Phone: Not reported Contact: Not reported Not reported Contact Phone: Date of Collection: Not reported Not reported Accuracy: Horizontal Datum: Not reported Not reported Accuracy Value Unit: Not reported Source: Point Line Area: Not reported Desc Category: Not reported Method of Collection: Not reported District: Not reported Tank ID: 1 Capacity: 8000 Tank Status: Currently In Use Substance: Gasoline 05/01/1972 Install Date: Remove Date: Not reported Not reported Tank Number: Tank Details Compartments: Not reported Tank Release Detection: Not reported Pipe Release Detection: Not reported Piping Material: Not reported Not reported Piping Type: Tank Construction: Not reported Impressed Device: Not reported Latitude: Not reported Not reported Longitude: UST 2: SHELL PORT HURON #3 Name: Address: 2014 PINE GROVE AVE City,State,Zip: PORT HURON, MI 48060-3243 F WN

o,,o,p.	
Region:	Not reported
Owner Name:	OWNER ADDRESS UNKNOW
Owner Address:	Not Recorded
Owner City:	Not reported
Owner State:	Not reported
Owner Zip:	99999
Owner Phone:	Not reported
Record ID:	UTK-034762-15
Facility Status:	Not reported
Tank ID:	Not reported
Tank Status:	Removed from Ground
Tank Capacity:	Not reported
Tank Content:	Not reported
Install Date:	01/01/1900
Removal Date:	01/01/1900
Tank Release De	etect: Not reported

Database(s)

EDR ID Number EPA ID Number

SHELL PORT HURON #3 (Continued)

	•	•
Pipe Release De	tect:	Not reported
Tank Piping Mate		Not reported
Tank Constr. Ma		Not reported
Name:	SHEI	LL PORT HURON #3
Address:	2014	PINE GROVE AVE
City,State,Zip:	POR	T HURON, MI 48060-3243
Region:		Not reported
Owner Name:		OWNER ADDRESS UNKNOWN
Owner Address:		Not Recorded
Owner City:		Not reported
Owner State:		Not reported
Owner Zip:		99999
Owner Phone:		Not reported
Record ID:		UTK-069788-15
Facility Status:		Not reported
Tank ID:		Not reported
Tank Status:		Currently In Use
Tank Capacity:		Not reported
Tank Content:		Not reported
Install Date:		01/01/1900
Removal Date:		01/01/1900
Tank Release De	etect:	Not reported
Pipe Release De	tect:	Not reported
Tank Piping Mate		Not reported
Tank Constr. Ma	terial:	Not reported
Name:	SHEI	LL PORT HURON #3
Address:	2014	PINE GROVE AVE
City,State,Zip:	POR	T HURON, MI 48060-3243
Region:		Not reported
Owner Name:		OWNER ADDRESS UNKNOWN
Owner Address:		Not Recorded
Owner City:		Not reported
Owner State:		Not reported
Owner Zip:		99999
Owner Phone:		Not reported
Record ID:		UTK-069792-15
Facility Status:		Not reported
Tank ID:		Not reported
Tank Status:		Currently In Use
Tank Capacity:		Not reported
Tank Content:		Not reported
Install Date:		01/01/1900
Removal Date:		01/01/1900
Tank Release De		Not reported
Pipe Release De		Not reported
Tank Piping Mate		Not reported
Tank Constr. Ma	terial:	Not reported
	<u> </u>	
Name:		LL PORT HURON #3
Address:		
City,State,Zip:	POR	T HURON, MI 48060-3243
Pogion.		
Region:		

OWNER ADDRESS UNKNOWN

Not Recorded

Not reported

Owner Name:

Owner City:

Owner Address:

Database(s)

EDR ID Number EPA ID Number

SHELL PORT HURON #3 (Continued)

Owner State: Owner Zip: Owner Phone: Record ID: Facility Status: Tank ID: Tank Status: Tank Capacity: Tank Content: Install Date: Removal Date: Tank Release De Pipe Release De Tank Piping Mate Tank Constr. Mate	tect: erial:	Not reported 99999 Not reported UTK-069797-15 Not reported Not reported Currently In Use Not reported Not reported 01/01/1900 01/01/1900 Not reported Not reported Not reported Not reported Not reported Not reported Not reported
Name: Address: City,State,Zip: Region: Owner Name: Owner Address: Owner City: Owner State: Owner Zip: Owner Phone: Record ID: Facility Status: Tank ID: Tank Status: Tank Capacity: Tank Capacity: Tank Content: Install Date: Removal Date: Tank Release Dee Pipe Release Dee Tank Piping Mate Tank Constr. Mate	2014 POR etect: tect: tect: prial:	LL PORT HURON #3 PINE GROVE AVE T HURON, MI 48060-3243 2 Not reported Not reported Not reported Not reported Not reported UTK-069788-15 Active - Expired 1 Currently In Use 8000 Gasoline 05/01/1972 Not reported Inventory Control, Tank Tightness Testing Automatic Line Leak Detectors, Line Tightness Testing Double Walled, Fiberglass Reinforced Plastic Asphalt Coated or Bare Steel, Lined Interior
Name: Address: City,State,Zip: Region: Owner Name: Owner Address: Owner City: Owner State: Owner Zip: Owner Phone: Record ID: Facility Status: Tank ID: Tank Status: Tank Capacity: Tank Content: Install Date: Removal Date:	2014	LL PORT HURON #3 PINE GROVE AVE T HURON, MI 48060-3243 2 Not reported Not reported Not reported Not reported Not reported UTK-069792-15 Active - Expired 2 Currently In Use 8000 Gasoline 05/01/1972 Not reported

Database(s)

EDR ID Number EPA ID Number

SHELL PORT HURON #3 (Continued)

Tank Release Dete Pipe Release Deteo Tank Piping Materia Tank Constr. Mater	Automatic Line Leak Detectors,Line Tightness Testing Double Walled,Fiberglass Reinforced Plastic	
Address: 2	Automatic Line Leak Detectors, Line Tightness Testing	
Tank Piping Materia	Double Walled, Fiberglass Reinforced Plastic	
Tank Constr. Mater	: Asphalt Coated or Bare Steel, Lined Interior	
Tank Constr. Mater	: Asphalt Coated or Bare Steel,Lined Interior ELL PORT HURON #3	
Tank Constr. MaterName:SAddress:2	: Asphalt Coated or Bare Steel,Lined Interior ELL PORT HURON #3 14 PINE GROVE AVE	
Tank Constr. MaterName:SAddress:2City,State,Zip:F	: Asphalt Coated or Bare Steel,Lined Interior ELL PORT HURON #3 4 PINE GROVE AVE RT HURON, MI 48060-3243	
Tank Constr. MaterName:SAddress:2City,State,Zip:FRegion:	: Asphalt Coated or Bare Steel,Lined Interior ELL PORT HURON #3 4 PINE GROVE AVE RT HURON, MI 48060-3243 2	
Tank Constr. MaterName:SAddress:2City,State,Zip:FRegion:Owner Name:	: Asphalt Coated or Bare Steel,Lined Interior ELL PORT HURON #3 4 PINE GROVE AVE RT HURON, MI 48060-3243 2 Not reported	
Tank Constr. MaterName:SAddress:2City,State,Zip:FRegion:Owner Name:Owner Address:	: Asphalt Coated or Bare Steel,Lined Interior ELL PORT HURON #3 4 PINE GROVE AVE RT HURON, MI 48060-3243 2 Not reported Not reported	
Tank Constr. MaterName:SAddress:2City,State,Zip:FRegion:Owner Name:	: Asphalt Coated or Bare Steel,Lined Interior ELL PORT HURON #3 4 PINE GROVE AVE RT HURON, MI 48060-3243 2 Not reported	
Tank Constr. MaterName:SAddress:2City,State,Zip:FRegion:Owner Name:Owner Name:Owner Address:Owner City:	: Asphalt Coated or Bare Steel,Lined Interior ELL PORT HURON #3 4 PINE GROVE AVE RT HURON, MI 48060-3243 2 Not reported Not reported Not reported	
Tank Constr. MaterName:SAddress:2City,State,Zip:FRegion:Owner Name:Owner Name:Owner Address:Owner Address:Owner City:Owner State:Owner State:Owner Zip:Owner Phone:	: Asphalt Coated or Bare Steel,Lined Interior ELL PORT HURON #3 4 PINE GROVE AVE RT HURON, MI 48060-3243 2 Not reported Not reported Not reported Not reported Not reported Not reported Not reported Not reported Not reported	
Tank Constr. Mater Name: S Address: 2 City,State,Zip: F Region: Owner Name: Owner Address: Owner City: Owner City: Owner State: Owner Zip: Owner Phone: Record ID:	: Asphalt Coated or Bare Steel,Lined Interior ELL PORT HURON #3 4 PINE GROVE AVE RT HURON, MI 48060-3243 2 Not reported Not reported Not reported Not reported Not reported Not reported Not reported Not reported UTK-034762-15	
Tank Constr. MaterName:SAddress:2City,State,Zip:FRegion:Owner Name:Owner Name:Owner Address:Owner Address:Owner City:Owner State:Owner State:Owner Zip:Owner Phone:Record ID:Facility Status:	: Asphalt Coated or Bare Steel,Lined Interior ELL PORT HURON #3 4 PINE GROVE AVE RT HURON, MI 48060-3243 2 Not reported Not reported Not reported Not reported Not reported Not reported Not reported UTK-034762-15 Active - Expired	
Tank Constr. Mater Name: S Address: 2 City,State,Zip: F Region: Owner Name: Owner Address: Owner City: Owner City: Owner State: Owner Zip: Owner Zip: Owner Phone: Record ID: Facility Status: Tank ID:	: Asphalt Coated or Bare Steel,Lined Interior ELL PORT HURON #3 4 PINE GROVE AVE RT HURON, MI 48060-3243 2 Not reported Not reported Not reported Not reported Not reported Not reported UTK-034762-15 Active - Expired 4	
Tank Constr. Mater Name: S Address: 2 City,State,Zip: F Region: Owner Name: Owner Address: Owner Address: Owner City: Owner City: Owner State: Owner Zip: Owner Zip: Owner Phone: Record ID: Facility Status: Tank ID: Tank Status:	: Asphalt Coated or Bare Steel,Lined Interior ELL PORT HURON #3 4 PINE GROVE AVE RT HURON, MI 48060-3243 2 Not reported Not reported Not reported Not reported Not reported Not reported UTK-034762-15 Active - Expired 4 Removed from Ground	
Tank Constr. Mater Name: S Address: 2 City,State,Zip: F Region: Owner Name: Owner Address: Owner City: Owner City: Owner State: Owner Zip: Owner Zip: Owner Phone: Record ID: Facility Status: Tank ID:	: Asphalt Coated or Bare Steel,Lined Interior ELL PORT HURON #3 4 PINE GROVE AVE RT HURON, MI 48060-3243 2 Not reported Not reported Not reported Not reported Not reported Not reported UTK-034762-15 Active - Expired 4	
Tank Constr. MaterName:SAddress:2City,State,Zip:FRegion:Owner Name:Owner Name:Owner Address:Owner Address:Owner City:Owner State:Owner State:Owner Zip:Owner Zip:Owner Phone:Record ID:Facility Status:Tank ID:Tank Status:Tank Status:Tank Capacity:Construction	: Asphalt Coated or Bare Steel,Lined Interior ELL PORT HURON #3 4 PINE GROVE AVE RT HURON, MI 48060-3243 2 Not reported Not reported Not reported Not reported Not reported UTK-034762-15 Active - Expired 4 Removed from Ground 1000	
Tank Constr. MaterName:SAddress:2City,State,Zip:FRegion:Owner Name:Owner Name:Owner Address:Owner Address:Owner City:Owner State:Owner Zip:Owner Zip:Owner Phone:Record ID:Facility Status:Tank ID:Tank Status:Tank Capacity:Tank Content:	: Asphalt Coated or Bare Steel,Lined Interior ELL PORT HURON #3 4 PINE GROVE AVE RT HURON, MI 48060-3243 2 Not reported Not reported Not reported Not reported Not reported UTK-034762-15 Active - Expired 4 Removed from Ground 1000 Used Oil	
Tank Constr. MaterName:SAddress:2City,State,Zip:FRegion:Owner Name:Owner Name:Owner Address:Owner Address:Owner City:Owner State:Owner Zip:Owner Zip:Owner Phone:Record ID:Facility Status:Tank ID:Tank Status:Tank Capacity:Tank Content:Install Date:Removal Date:Tank Release Deter	: Asphalt Coated or Bare Steel,Lined Interior ELL PORT HURON #3 4 PINE GROVE AVE RT HURON, MI 48060-3243 2 Not reported Not reported Not reported Not reported Not reported UTK-034762-15 Active - Expired 4 Removed from Ground 1000 Used Oil 05/01/1972 09/07/1994 Not reported	
Tank Constr. MaterName:SAddress:2City,State,Zip:FRegion:Owner Name:Owner Name:Owner Address:Owner Address:Owner City:Owner City:Owner State:Owner Zip:Owner Zip:Owner Phone:Record ID:Facility Status:Tank ID:Tank Status:Tank Capacity:Tank Content:Install Date:Removal Date:Tank Release DeteePipe Release DeteePipe Release Detee	: Asphalt Coated or Bare Steel,Lined Interior ELL PORT HURON #3 4 PINE GROVE AVE RT HURON, MI 48060-3243 2 Not reported Not reported Not reported Not reported Not reported UTK-034762-15 Active - Expired 4 Removed from Ground 1000 Used Oil 05/01/1972 09/07/1994 Not reported Not reported	
Tank Constr. MaterName:SAddress:2City,State,Zip:FRegion:Owner Name:Owner Name:Owner Address:Owner Address:Owner City:Owner State:Owner Zip:Owner Zip:Owner Phone:Record ID:Facility Status:Tank ID:Tank Status:Tank Capacity:Tank Content:Install Date:Removal Date:Tank Release Deter	: Asphalt Coated or Bare Steel,Lined Interior ELL PORT HURON #3 4 PINE GROVE AVE RT HURON, MI 48060-3243 2 Not reported Not reported Not reported Not reported Not reported UTK-034762-15 Active - Expired 4 Removed from Ground 1000 Used Oil 05/01/1972 09/07/1994 Not reported Not reported Ot reported Not reported Ot reported Ot reported Ot reported Ot reported Ot reported Ot reported Not reported Ot reported Ot reported Ot reported Ot reported Ot reported Ot reported Not reported No	

Database(s)

EDR ID Number EPA ID Number

G21 < 1/8	FORMER LONDON FARM DAII 2119 12TH AVE PORT HURON, MI 48060	RY	MI LUST MI UST MI INVENTORY	1000528809 N/A
1 ft.			MIWDS	
	Site 1 of 3 in cluster G			
-	2119 12TH AVE	FORMER LONDON FARM DAIRY 2119 12TH AVE PORT HURON, MI 48060- 00034469 STATE OF MICHIGAN MDOTBlue Water Bridge Not reported UNKNOWN, MI Not reported Not reported USA Warren London's Farm Dairy (realease #1 42.99754 -82.43794 03/22/2004 GPS Code Meas. Standard Positioning Service SA Off 100 FEET NAD83 POINT Plant Entrance (Freight) Not reported Not reported Not reported Not reported Not reported Not reported Not reported Not reported Not reported Not reported	MI UST	
	Release Date:	08/29/1991		
	Substance Released:	Unknown		
	Release Status:	Closed		
	Release Closed Date:	04/15/1992		
	UST: Name: Address: City,State,Zip: Facility Type: Facility ID:	FORMER LONDON FARM DAIRY 2119 12TH AVE PORT HURON 48060-3263 CLOSED 00034469		

Database(s)

EDR ID Number EPA ID Number

FORMER LONDON FARM DAIRY (Continued)

Owner Name: Owner Address: Owner City: Owner State: Owner Zip: **Owner Contact:** Owner Phone: Contact: Contact Phone: Date of Collection: Accuracy: Horizontal Datum: Accuracy Value Unit: Source: Point Line Area: Desc Category: Method of Collection: District: Tank ID: Capacity: Tank Status: Substance: Install Date: Remove Date: Tank Number: Tank Details Compartments: Tank Release Detection: Pipe Release Detection: Piping Material: Piping Type: Tank Construction: Impressed Device: Latitude: Longitude: Name: Address: City,State,Zip: Facility Type: Facility ID: **Owner Name:** Owner Address: Owner City: **Owner State:** Owner Zip: Owner Contact: Owner Phone: Contact: Contact Phone: Date of Collection: Accuracy: Horizontal Datum: Accuracy Value Unit: Source: Point Line Area: Desc Category:

Method of Collection:

MDOT BLUE WATER BRIDGE 1410 ELMWOOD ST PORT HURON MI 48060 Not reported 2484835182 James Woodruff (517) 322-1205 03/22/2004 100 NAD83 FEET STATE OF MICHIGAN POINT Plant Entrance (Freight) GPS Code Meas. Standard Positioning Service SA Off Region 1 - SE Michigan District Office 3 12000 Removed from Ground Diesel 09/04/1967 09/01/1991 Not reported 42.99754 -82.43794 FORMER LONDON FARM DAIRY 2119 12TH AVE PORT HURON 48060-3263 CLOSED 00034469 MDOT BLUE WATER BRIDGE 1410 ELMWOOD ST PORT HURON MI 48060 Not reported 2484835182 James Woodruff (517) 322-1205 03/22/2004 100 NAD83 FEET STATE OF MICHIGAN POINT Plant Entrance (Freight) GPS Code Meas. Standard Positioning Service SA Off

Database(s)

EDR ID Number EPA ID Number

FORMER LONDON FARM DAIRY (Continued)

District: Region 1 - SE Michigan District Office Tank ID: 2 Capacity: 12000 Tank Status: Removed from Ground Substance: Diesel 09/04/1967 Install Date: 09/01/1991 Remove Date: Tank Number: Not reported Tank Details Compartments: Not reported Tank Release Detection: Not reported Pipe Release Detection: Not reported Not reported Piping Material: Not reported Piping Type: Tank Construction: Not reported Impressed Device: Not reported Latitude: 42.99754 Longitude: -82.43794 Name: FORMER LONDON FARM DAIRY Address: 2119 12TH AVE City,State,Zip: PORT HURON 48060-3263 Facility Type: CLOSED Facility ID: 00034469 Owner Name: MDOT BLUE WATER BRIDGE Owner Address: 1410 ELMWOOD ST Owner City: PORT HURON **Owner State:** MI Owner Zip: 48060 **Owner Contact:** Not reported Owner Phone: 2484835182 James Woodruff Contact: Contact Phone: (517) 322-1205 Date of Collection: 03/22/2004 Accuracy 100 NAD83 Horizontal Datum: Accuracy Value Unit: FEET STATE OF MICHIGAN Source: Point Line Area: POINT Plant Entrance (Freight) Desc Category: Method of Collection: GPS Code Meas. Standard Positioning Service SA Off District: Region 1 - SE Michigan District Office Tank ID: 1 Capacity: 12000 Removed from Ground Tank Status: Substance: Diesel 06/04/1990 Install Date: Remove Date: 03/22/2004 Tank Number: Not reported Tank Details Compartments: Not reported Not reported Tank Release Detection: Pipe Release Detection: Not reported **Piping Material:** Not reported Piping Type: Not reported Tank Construction: Not reported Impressed Device: Not reported Latitude: 42.99754 Longitude: -82.43794

Database(s)

EDR ID Number **EPA ID Number**

FORMER LONDON FARM DAIRY (Continued)

INVENTORY:

٩		
	Name:	FORMER LONDON FARM DAIRY
	Address:	2119 12TH AVE
	City,State,Zip:	PORT HURON, MI 48060
	Township:	Port Huron
	District:	Warren
	Data Source:	Not reported
	Location ID:	55328
	Lust Name:	London's Farm Dairy (realease #1
	Regulatory Progra	alant3
	Release Status:	Closed
	Project Manager:	Mitchell, Faye
	Latitude:	42.997543
	Longitude:	-82.437947

WDS:

G22

< 1/8

1 ft.

Lower

595 ft.

Name: Address: City,State,Zip: Site Id: WMD Id: Site Specific Name: Mailing Address: Mailing City/State/Zip: Mailing County	LONDONS FARM DAIRY INC 2119 12TH AVE PORT HURON, MI 48060 MID985612365 405124 LONDONS FARM DAIRY INC GARAGE PO BOX 610887 48061
Mailing County:	ST CLAIR
Name: Address: City,State,Zip:	RYDER TRANSPORTATION SERVICES 2119 12TH AVE PORT HURON, MI 48060

A City,State,Zip: Site Id: MIK649428570 WMD Id: 425101 Site Specific Name: RYDER TRANSPORTATION SERVICES Mailing Address: 2119 12TH AVE Mailing City/State/Zip: 48060 Mailing County: ST CLAIR

Contact Fax:

Contact Email:

Contact Title:

EPA Region:

Land Type:

RYDER TRANSPORTATION SERVICES RCRA NonGen / NLR 1007099299 FINDS MIK649428570 2119 12TH AVE PORT HURON, MI 48060 ECHO Site 2 of 3 in cluster G **Relative:** RCRA NonGen / NLR: Date Form Received by Agency: 20021231 RYDER TRANSPORTATION SERVICES Handler Name: Actual: Handler Address: 2119 12TH AVE Handler City, State, Zip: PORT HURON, MI 48060 EPA ID: MIK649428570 Contact Name: MIKE MCEVOY Contact Address: 2119 12TH AVE Contact City,State,Zip: PORT HURON, MI 48060 Contact Telephone: 248-373-4854

Not reported

Not reported

Not reported

05

Other

Database(s) E

EDR ID Number EPA ID Number

1007099299

RYDER TRANSPORTATION SERVICES (Continued)

Federal Waste Generator Description: Not a generator, verified Non-Notifier: Not reported Biennial Report Cycle: Not reported Accessibility: Not reported Active Site Indicator: Not reported State District Owner: Not reported State District: Not reported Mailing Address: 2119 12TH AVE Mailing City, State, Zip: PORT HURON, MI 48060 **Owner Name:** NO ACTIVE O/OP AS NOT GENERATING WASTE Owner Type: Private **Operator Name:** NO ACTIVE O/OP AS NOT GENERATING WASTE Operator Type: Private Short-Term Generator Activity: No Importer Activity: No Mixed Waste Generator: No Transporter Activity: No Transfer Facility Activity: No Recycler Activity with Storage: No Small Quantity On-Site Burner Exemption: No Smelting Melting and Refining Furnace Exemption: No **Underground Injection Control:** No Off-Site Waste Receipt: No Universal Waste Indicator: No Universal Waste Destination Facility: No Federal Universal Waste: No Active Site Fed-Reg Treatment Storage and Disposal Facility: Not reported Active Site Converter Treatment storage and Disposal Facility: Not reported Active Site State-Reg Treatment Storage and Disposal Facility: Not reported Active Site State-Reg Handler: Federal Facility Indicator: Not reported Hazardous Secondary Material Indicator: NN Sub-Part K Indicator: Not reported Commercial TSD Indicator: No Treatment Storage and Disposal Type: Not reported 2018 GPRA Permit Baseline: Not on the Baseline 2018 GPRA Renewals Baseline: Not on the Baseline Permit Renewals Workload Universe: Not reported Permit Workload Universe: Not reported Permit Progress Universe: Not reported Not reported Post-Closure Workload Universe: Closure Workload Universe: Not reported 202 GPRA Corrective Action Baseline: No Corrective Action Workload Universe: No Subject to Corrective Action Universe: No Non-TSDFs Where RCRA CA has Been Imposed Universe: No TSDFs Potentially Subject to CA Under 3004 (u)/(v) Universe: No TSDFs Only Subject to CA under Discretionary Auth Universe: No Corrective Action Priority Ranking: No NCAPS ranking Environmental Control Indicator: No Institutional Control Indicator: No Human Exposure Controls Indicator: N/A Groundwater Controls Indicator: N/A Operating TSDF Universe: Not reported Full Enforcement Universe: Not reported Significant Non-Complier Universe: No Unaddressed Significant Non-Complier Universe: No

Map ID Direction		MAP FINDI	NGS			
Distance Elevation	Site				Database(s)	EDR ID Number EPA ID Number
	RYDER TRANSPORTATION SERVICES	6 (Continued)				1007099299
	Addressed Significant Non-Complie	er Universe:		No		
	Significant Non-Complier With a Co	mpliance Schedule	Universe:	No		
	Financial Assurance Required: Handler Date of Last Change:			Not reported 20110303		
	Recognized Trader-Importer:			No		
	Recognized Trader-Exporter:			No		
	Importer of Spent Lead Acid Batteri	es:		No		
	Exporter of Spent Lead Acid Batteri	es:		No		
	Recycler Activity Without Storage:			Not reported		
	Manifest Broker: Sub-Part P Indicator:			Not reported		
	Sub-Part P Indicator.			No		
	Hazardous Waste Summary:					
	Waste Code:	D001				
	Waste Description:	IGNITABLE WAST	IE			
	Handler - Owner Operator:					
	Owner/Operator Indicator:		Operator			
	Owner/Operator Name:		NO ACTIV	E O/OP AS NOT GE	NERATING WAS	STE
	Legal Status:		Private			
	Date Became Current:		20020101			
	Date Ended Current:		Not reporte			
	Owner/Operator Address: Owner/Operator City,State,Zip:		Not reporte Not reporte			
	Owner/Operator Telephone:		Not reporte			
	Owner/Operator Telephone Ext:		Not reporte			
	Owner/Operator Fax:		Not reporte	ed		
	Owner/Operator Email:		Not reporte	ed		
	Owner/Operator Indicator:		Owner			
	Owner/Operator Name:			E O/OP AS NOT GE	NERATING WAS	STE
	Legal Status:		Private			
	Date Became Current: Date Ended Current:		20020101	.d		
	Owner/Operator Address:		Not reporte Not reporte			
	Owner/Operator City,State,Zip:		Not reporte			
	Owner/Operator Telephone:		Not reporte			
	Owner/Operator Telephone Ext:		Not reporte			
	Owner/Operator Fax:		Not reporte			
	Owner/Operator Email:		Not reporte	d		
	Owner/Operator Indicator:		Owner			
	Owner/Operator Name:			E O/OP AS NOT GE	NERATING WAS	STE
	Legal Status: Date Became Current:		Private 20020101			
	Date Ended Current:		Not reporte	ed		
	Owner/Operator Address:		Not reporte			
	Owner/Operator City,State,Zip:		Not reporte			
	Owner/Operator Telephone:		Not reporte			
	Owner/Operator Telephone Ext:		Not reporte			
	Owner/Operator Fax: Owner/Operator Email:		Not reporte			
			Not reporte			
	Owner/Operator Indicator:		Operator			
	Owner/Operator Name:		NO ACTIV	E O/OP AS NOT GE	NERATING WAS	STE

TC6947026.2s Page 86

Database(s)

EDR ID Number EPA ID Number

RYDER TRANSPORTATION SERVICES (Continued)

RYDER TRANSPORTATION SERVICES (Continued)	1007099299
Legal Status:	Private
Date Became Current:	20020101
Date Ended Current:	Not reported
Owner/Operator Address:	Not reported
Owner/Operator City,State,Zip:	Not reported
Owner/Operator Telephone:	Not reported
Owner/Operator Telephone Ext:	Not reported
Owner/Operator Fax:	Not reported
Owner/Operator Email:	Not reported
Owner/Operator Indicator:	Owner
Owner/Operator Name:	NO ACTIVE O/OP AS NOT GENERATING WASTE
Legal Status:	Private
Date Became Current:	20020101
Date Ended Current:	Not reported
Owner/Operator Address:	Not reported
Owner/Operator City,State,Zip:	Not reported
Owner/Operator Telephone:	•
Owner/Operator Telephone Ext:	Not reported Not reported
Owner/Operator Fax:	•
•	Not reported
Owner/Operator Email:	Not reported
Owner/Operator Indicator:	Operator
Owner/Operator Name:	NO ACTIVE O/OP AS NOT GENERATING WASTE
Legal Status:	Private
Date Became Current:	20020101
Date Ended Current:	Not reported
Owner/Operator Address:	Not reported
Owner/Operator City,State,Zip:	Not reported
Owner/Operator Telephone:	Not reported
Owner/Operator Telephone Ext:	Not reported
Owner/Operator Fax:	Not reported
Owner/Operator Email:	Not reported
Historic Generators:	
Receive Date:	19800101
Handler Name: RYDER TRANSPORTATION	
Federal Waste Generator Description:	Not a generator, verified
State District Owner:	Not reported
Large Quantity Handler of Universal Waste:	No
Recognized Trader Importer:	No
Recognized Trader Exporter:	No
Spent Lead Acid Battery Importer:	No
Spent Lead Acid Battery Exporter:	No
Current Record:	No
Non Storage Recycler Activity:	Not reported
Electronic Manifest Broker:	Not reported
Receive Date:	20021231
Handler Name: RYDER TRANSPORTATION	
Federal Waste Generator Description:	Not a generator, verified
State District Owner:	Not a generator, vernied Not reported
State District Owner: Large Quantity Handler of Universal Waste:	Not reported
o i	NO
Recognized Trader Importer:	
Recognized Trader Exporter:	No
Spent Lead Acid Battery Importer:	No
Spent Lead Acid Battery Exporter:	No

Direction Distance Elevation Site Database(s) RYDER TRANSPORTATION SERVICES (Continued) Current Record: Yes	EDR ID Number EPA ID Number 1007099299
	1007099299
	1007099299
Current Record: Yes	
Non Storage Recycler Activity: Not reported	
Electronic Manifest Broker: Not reported	
Receive Date: 20011201	
Handler Name: RYDER TRANSPORTATION SERVICES	
Federal Waste Generator Description: Small Quantity Generator	
State District Owner: Not reported	
Large Quantity Handler of Universal Waste: No	
Recognized Trader Importer: No	
Recognized Trader Exporter: No	
Spent Lead Acid Battery Importer: No Spent Lead Acid Battery Exporter: No	
Current Record: No	
Non Storage Recycler Activity: Not reported	
Electronic Manifest Broker: Not reported	
List of NAICS Codes and Descriptions:	
NAICS Code: 53212	
NAICS Description: TRUCK, UTILITY TRAILER, AND RV (RECREATIONAL VEHICLE) RENTAL AND
LEASING	
Facility Has Received Notices of Violations: Violations: No Violations Found	
Evaluation Action Summary:	
Evaluation Section Sec	
FINDS:	
Registry ID: 110003657070	
Click Here:	
Environmental Interest/Information System:	
RCRAInfo is a national information system that supports the Resource	
Conservation and Recovery Act (RCRA) program through the tracking of	
events and activities related to facilities that generate, transport,	
and treat, store, or dispose of hazardous waste. RCRAInfo allows RCRA	
program staff to track the notification, permit, compliance, and corrective action activities required under RCRA.	
corrective action activities required under RCRA.	
Click this hyperlink while viewing on your computer to access	
additional FINDS: detail in the EDR Site Report.	
ECHO:	
Envid: 1007099299	
Registry ID: 110003657070	
DFR URL: http://echo.epa.gov/detailed-facility-report?fid=110003657070	
Name: LONDONS FARM DAIRY INC	
Address: 2119 12TH AVE	
City,State,Zip: PORT HURON, MI 48060	

Database(s)

EDR ID Number EPA ID Number

F23	SHELL OIL COMPANY 2014 PINE GROVE AVE	RCRA NonGen / NLR 1004723950 FINDS MID985652890
< 1/8	PORT HURON, MI 48060	ECHO
1 ft.	Site 2 of 7 in cluster F	
Relative: Lower	RCRA NonGen / NLR: Date Form Received by Agency:	20051231
Actual:	Handler Name: SHELL OIL COMPANY	20031231
595 ft.	Handler Address:	2014 PINE GROVE AVE
	Handler City,State,Zip:	PORT HURON, MI 48060
	EPA ID:	MID985652890
	Contact Name:	RICHARD PERPIGNON
	Contact Address:	2014 PINE GROVE AVE PORT HURON, MI 48060
	Contact City,State,Zip: Contact Telephone:	313-985-9586
	Contact Fax:	Not reported
	Contact Email:	Not reported
	Contact Title:	Not reported
	EPA Region:	05
	Land Type:	Other
	Federal Waste Generator Description:	Not a generator, verified
	Non-Notifier: Biennial Report Cycle:	Not reported Not reported
	Accessibility:	Not reported
	Active Site Indicator:	Not reported
	State District Owner:	Not reported
	State District:	Not reported
	Mailing Address:	2929 LAPEER RD
	Mailing City, State, Zip:	
	Owner Name:	NO ACTIVE O/OP AS NOT GENERATING WASTE Private
	Owner Type: Operator Name:	NO ACTIVE O/OP AS NOT GENERATING WASTE
	Operator Type:	Private
	Short-Term Generator Activity:	No
	Importer Activity:	No
	Mixed Waste Generator:	No
	Transporter Activity:	No
	Transfer Facility Activity:	No
	Recycler Activity with Storage: Small Quantity On-Site Burner Exemption:	No No
	Smelting Melting and Refining Furnace Exemption:	No
	Underground Injection Control:	No
	Off-Site Waste Receipt:	No
	Universal Waste Indicator:	No
	Universal Waste Destination Facility:	No
	Federal Universal Waste:	No Not reported
	Active Site Fed-Reg Treatment Storage and Disposal Facility: Active Site Converter Treatment storage and Disposal Facility:	Not reported Not reported
	Active Site State-Reg Treatment Storage and Disposal Facility:	Not reported
	Active Site State-Reg Handler:	
	Federal Facility Indicator:	Not reported
	Hazardous Secondary Material Indicator:	NN
	Sub-Part K Indicator:	Not reported
	Commercial TSD Indicator:	No
	Treatment Storage and Disposal Type: 2018 GPRA Permit Baseline:	Not reported Not on the Baseline
	2018 GPRA Permit Baseline: 2018 GPRA Renewals Baseline:	Not on the Baseline Not on the Baseline
	Permit Renewals Workload Universe:	Not reported

Database(s)

EDR ID Number EPA ID Number

SHELL OIL COMPANY (Continued)

Permit Workload Universe:	Not reported
Permit Progress Universe:	Not reported
Post-Closure Workload Universe:	Not reported
Closure Workload Universe:	Not reported
202 GPRA Corrective Action Baseline:	No
Corrective Action Workload Universe:	No
Subject to Corrective Action Universe:	No
Non-TSDFs Where RCRA CA has Been Imposed Universe:	No
TSDFs Potentially Subject to CA Under 3004 (u)/(v) Universe:	No
TSDFs Only Subject to CA under Discretionary Auth Universe:	No
Corrective Action Priority Ranking:	No NCAPS ranking
Environmental Control Indicator:	No
Institutional Control Indicator:	No
Human Exposure Controls Indicator:	N/A
Groundwater Controls Indicator:	N/A
Operating TSDF Universe:	Not reported
Full Enforcement Universe:	Not reported
Significant Non-Complier Universe:	No
Unaddressed Significant Non-Complier Universe:	No
Addressed Significant Non-Complier Universe:	No
Significant Non-Complier With a Compliance Schedule Universe:	No
Financial Assurance Required:	Not reported
Handler Date of Last Change:	20110303
Recognized Trader-Importer:	No
Recognized Trader-Exporter:	No
Importer of Spent Lead Acid Batteries:	No
Exporter of Spent Lead Acid Batteries:	No
Recycler Activity Without Storage:	Not reported
Manifest Broker:	Not reported
Sub-Part P Indicator:	No

Hazardous Waste Summary: Waste Code: Waste Description:

D001 IGNITABLE WASTE

Handler - Owner Operator: Owner/Operator Indicator: Owner/Operator Name: Legal Status: Date Became Current: Date Ended Current: Owner/Operator Address: Owner/Operator City,State,Zip: Owner/Operator Telephone: Owner/Operator Telephone Ext: Owner/Operator Fax: Owner/Operator Email:

Owner/Operator Indicator: Owner/Operator Name: Legal Status: Date Became Current: Date Ended Current: Owner/Operator Address: Owner/Operator City,State,Zip: Operator NO ACTIVE O/OP AS NOT GENERATING WASTE Private 20050101 Not reported Not reported

Owner NO ACTIVE O/OP AS NOT GENERATING WASTE Private 20050101 Not reported Not reported Not reported

Database(s)

EDR ID Number EPA ID Number

1004723950

SHELL OIL COMPANY (Continued)

Owner/Operator Telephone: Owner/Operator Telephone Ext: Owner/Operator Fax: Owner/Operator Email:

Owner/Operator Indicator: Owner/Operator Name: Legal Status: Date Became Current: Date Ended Current: Owner/Operator Address: Owner/Operator City,State,Zip: Owner/Operator Telephone: Owner/Operator Telephone Ext: Owner/Operator Fax: Owner/Operator Email:

Owner/Operator Indicator: Owner/Operator Name: Legal Status: Date Became Current: Date Ended Current: Owner/Operator Address: Owner/Operator Telephone: Owner/Operator Telephone Ext: Owner/Operator Fax: Owner/Operator Email:

Historic Generators: Receive Date: Handler Name: SHELL OIL COMPANY Federal Waste Generator Description: State District Owner: Large Quantity Handler of Universal Waste: Recognized Trader Importer: Recognized Trader Exporter: Spent Lead Acid Battery Importer: Spent Lead Acid Battery Exporter: Current Record: Non Storage Recycler Activity: Electronic Manifest Broker:

Receive Date: Handler Name: SHELL OIL COMPANY Federal Waste Generator Description: State District Owner: Large Quantity Handler of Universal Waste: Recognized Trader Importer: Recognized Trader Exporter: Spent Lead Acid Battery Importer: Spent Lead Acid Battery Exporter: Current Record: Non Storage Recycler Activity: Electronic Manifest Broker: Not reported Not reported Not reported Not reported

Owner NO ACTIVE O/OP AS NOT GENERATING WASTE Private 20050101 Not reported Not reported

Operator NO ACTIVE O/OP AS NOT GENERATING WASTE Private 20050101 Not reported Not reported

20051231

Not a generator, verified Not reported No No No No Yes Not reported Not reported

19921026

Conditionally Exempt Small Quantity Generator Not reported No No No No No No Not reported Not reported Not reported

F24

1 ft.

Latitude:

Longitude:

42.99637447

-82.43467426

MAP FINDINGS

EDR ID Number Site Database(s) **EPA ID Number** SHELL OIL COMPANY (Continued) 1004723950 List of NAICS Codes and Descriptions: NAICS Code: 11131 NAICS Description: **ORANGE GROVES** Facility Has Received Notices of Violations: Violations: No Violations Found **Evaluation Action Summary: Evaluations:** No Evaluations Found FINDS: Registry ID: 110003676040 Click Here: Environmental Interest/Information System: RCRAInfo is a national information system that supports the Resource Conservation and Recovery Act (RCRA) program through the tracking of events and activities related to facilities that generate, transport, and treat, store, or dispose of hazardous waste. RCRAInfo allows RCRA program staff to track the notification, permit, compliance, and corrective action activities required under RCRA. Click this hyperlink while viewing on your computer to access additional FINDS: detail in the EDR Site Report. ECHO: 1004723950 Envid: Registry ID: 110003676040 DFR URL: http://echo.epa.gov/detailed-facility-report?fid=110003676040 Name: SHELL OIL COMPANY Address: 2014 PINE GROVE AVE PORT HURON, MI 48060 City,State,Zip: SHELL OIL COMPANY **MI INVENTORY** U003832932 **2014 PINE GROVE AVE** MI WDS N/A < 1/8 PORT HURON, MI 48060 Site 3 of 7 in cluster F INVENTORY: **Relative:** Lower SHELL PORT HURON #3 Name: 2014 PINE GROVE AVE Address: Actual: 595 ft. City,State,Zip: PORT HURON, MI 48060 Township: Not reported Warren District: Data Source: **Risks Present but Not Immediate** Location ID: 10156 Lust Name: Location #1231 Regulatory Program13 Release Status: Open Project Manager: Barrows, Gregory

Map ID		MAP FINE	DINGS		
Direction Distance Elevation	Site			Database(s)	EDR ID Number EPA ID Number
	SHELL OIL COMPANY (Continue WDS: Name: Address: City,State,Zip: Site Id: WMD Id:	SHELL OIL COMPANY 2014 PINE GROVE AV PORT HURON, MI 480 MID985652890 407849	Έ		U003832932
	Site Specific Name: Mailing Address: Mailing City/State/Zip: Mailing County:	SHELL OIL CO 1231-S 2929 LAPEER RD 48061 ST CLAIR	STAR SHELL SVC		
F25 < 1/8	DIMONS SHELL SVC 2014 PINE GROVE AVE PORT HURON, MI 48060			EDR Hist Auto	1020177480 N/A
1 ft.	Site 4 of 7 in cluster F				
Relative: Lower	EDR Hist Auto				
Actual: 595 ft.	Year: Name: 1971 DROUILLARDS SHE 1972 DROUILLARDS SHE 1973 DROUILLARDS SHE 1974 DROUILLARDS SHE 1976 DROUILLARDS SHE 1994 DIMONS SHELL SVO 1995 DIMONS SHELL SVO 1996 PINE GROVE PLUMS	LL SERVICE LL SERVICE LL SERVICE LL SERVICE C S	Type: Gasoline Service Stations Gasoline Service Stations		
G26 < 1/8 1 ft.	LONDONS FARM DAIRY INC 2119 12TH AVE PORT HURON, MI 48060			RCRA-VSQG	1004723383 MID985612365
	Site 3 of 3 in cluster G				
Relative: Lower Actual: 595 ft.	RCRA-VSQG: Date Form Received by Agen Handler Name: Handler Address: Handler City,State,Zip: EPA ID: Contact Name: Contact Address: Contact City,State,Zip: Contact City,State,Zip: Contact Telephone: Contact Telephone: Contact Fax: Contact Fax: Contact Email: Contact Title: EPA Region: Land Type: Federal Waste Generator Des Non-Notifier: Biennial Report Cycle: Accessibility: Active Site Indicator:	LONDONS FAR	2119 12TH AVE PORT HURON MID985612365 BRIAN HARRIN 2119 12TH AVE PORT HURON 810-984-5111 Not reported Not reported Not reported 05 Private	, MI 48060 NGTON E , MI 48060 xempt Small Quantit	y Generator

Database(s)

EDR ID Number EPA ID Number

LONDONS FARM DAIRY INC (Continued)

State District Owner:	Not reported
State District:	Not reported
Mailing Address:	PO BOX 610887
Mailing City, State, Zip:	PORT HURON, MI 48061
Owner Name:	LONDONS FARM DAIRY INC
Owner Type:	Private LONDONS FARM DAIRY INC
Operator Name:	
Operator Type:	Private
Short-Term Generator Activity:	No
Importer Activity:	No
Mixed Waste Generator:	No
Transporter Activity:	No
Transfer Facility Activity:	No
Recycler Activity with Storage:	No
Small Quantity On-Site Burner Exemption:	No
Smelting Melting and Refining Furnace Exemption:	No
Underground Injection Control:	No
Off-Site Waste Receipt:	No
Universal Waste Indicator:	No
Universal Waste Destination Facility:	No
Federal Universal Waste:	No
Active Site Fed-Reg Treatment Storage and Disposal Facility:	Not reported
Active Site Converter Treatment storage and Disposal Facility:	Not reported
Active Site State-Reg Treatment Storage and Disposal Facility:	Not reported
Active Site State-Reg Handler:	
Federal Facility Indicator:	Not reported
Hazardous Secondary Material Indicator:	NN
Sub-Part K Indicator:	Not reported
Commercial TSD Indicator:	No
Treatment Storage and Disposal Type:	Not reported
2018 GPRA Permit Baseline:	Not on the Baseline
2018 GPRA Renewals Baseline:	Not on the Baseline
Permit Renewals Workload Universe:	Not reported
Permit Workload Universe:	Not reported
Permit Progress Universe:	Not reported
Post-Closure Workload Universe:	Not reported
Closure Workload Universe:	Not reported
202 GPRA Corrective Action Baseline:	No
Corrective Action Workload Universe:	No
Subject to Corrective Action Universe:	No
Non-TSDFs Where RCRA CA has Been Imposed Universe:	No
TSDFs Potentially Subject to CA Under 3004 (u)/(v) Universe:	No
TSDFs Only Subject to CA under Discretionary Auth Universe:	No
Corrective Action Priority Ranking:	No NCAPS ranking
Environmental Control Indicator:	No
Institutional Control Indicator:	No
Human Exposure Controls Indicator:	N/A
Groundwater Controls Indicator:	N/A
Operating TSDF Universe:	Not reported
Full Enforcement Universe:	Not reported
Significant Non-Complier Universe:	No
Unaddressed Significant Non-Complier Universe:	No
Addressed Significant Non-Complier Universe:	No
Significant Non-Complier With a Compliance Schedule Universe:	No
Financial Assurance Required:	Not reported
Handler Date of Last Change:	20110303
Recognized Trader-Importer:	No
Noooginzeu Hauer-Impoliei.	

Map ID	
Direction	
Distance	
Elevation	Site

Database(s)

EDR ID Number EPA ID Number

Recognized Trader-Exporter:	No
Importer of Spent Lead Acid Batteries	
Exporter of Spent Lead Acid Batterie Recycler Activity Without Storage:	Not reported
Manifest Broker:	Not reported
Sub-Part P Indicator:	No
Hazardous Waste Summary:	
Waste Code:	D001
Waste Description:	IGNITABLE WASTE
Handler - Owner Operator:	
Owner/Operator Indicator:	Operator
Owner/Operator Name:	LONDONS FARM DAIRY INC
Legal Status:	Private
Date Became Current:	19700101
Date Ended Current:	Not reported
Owner/Operator Address:	Not reported
Owner/Operator City,State,Zip:	Not reported
Owner/Operator Telephone:	Not reported
Owner/Operator Telephone Ext:	Not reported
Owner/Operator Fax:	Not reported
Owner/Operator Email:	Not reported
Owner/Operator Indicator:	Owner
Owner/Operator Name:	LONDONS FARM DAIRY INC
Legal Status:	Private
Date Became Current:	19700101
Date Ended Current:	Not reported
Owner/Operator Address:	Not reported
Owner/Operator City,State,Zip:	Not reported
Owner/Operator Telephone:	Not reported
Owner/Operator Telephone Ext:	Not reported
Owner/Operator Fax:	Not reported
Owner/Operator Email:	Not reported
Historic Generators:	
Receive Date:	19910507
	FARM DAIRY INC
Federal Waste Generator Description	
State District Owner:	Not reported
Large Quantity Handler of Universal	
Recognized Trader Importer:	No
Recognized Trader Exporter:	No
Spent Lead Acid Battery Importer:	No
Spent Lead Acid Battery Exporter:	No
Current Record:	Yes
Non Storage Recycler Activity:	Not reported
Electronic Manifest Broker:	Not reported
List of NAICS Codes and Descriptions:	
NAICS Code:	42443
	DAIRY PRODUCT (EXCEPT DRIED OR CANNED) MERCHANT WHOLE

Map ID		MAP FINDINGS	
Direction Distance Elevation	Site	Database(s)	EDR ID Number EPA ID Number
	LONDONS FARM DAIRY INC (Continued)		1004723383
	Facility Has Received Notices of Violations: Violations:	No Violations Found	
	Evaluation Action Summary: Evaluations:	No Evaluations Found	
H27 < 1/8 1 ft.	AYOTTE DUGAL B 2108 PINE GROVE PORT HURON, MI 48060	EDR Hist Auto	1020986056 N/A
	Site 1 of 2 in cluster H		
Relative: Lower	EDR Hist Auto		
Actual: 595 ft.	Year: Name: 1972 AYOTTE DUGAL B 1973 AYOTTE DUGAL B 1974 AYOTTE DUGAL B 1975 AYOTTE DUGAL B 1976 AYOTTE DUGAL B	Type: Gasoline Service Stations Gasoline Service Stations Gasoline Service Stations Gasoline Service Stations Gasoline Service Stations	
H28 < 1/8 1 ft.	MI DEPT/TRANSPORTATION 2136 PINE GROVE AVE PORT HURON, MI 48060	RCRA NonGen / NLR	1000191214 MID020102505
	Site 2 of 2 in cluster H		
Relative:	RCRA NonGen / NLR:	000500/5	
Lower	Date Form Received by Agency: Handler Name [:] MI DEP	20050215 PT/TRANSPORTATION	
Actual: 595 ft.		PT/TRANSPORTATION 2136 PINE GROVE AVE PORT HURON, MI 48060 MID020102505 JIM SILER 2136 PINE GROVE AVE PORT HURON, MI 48060 810-985-5011 Not reported Not PORT HURON, MI 48060 MICH DEPARTMENT OF TRANSPO	

Database(s)

EDR ID Number EPA ID Number

MI DEPT/TRANSPORTATION (Continued)

On exercise Transie	Chata
Operator Type:	State
Short-Term Generator Activity:	No
Importer Activity:	No
Mixed Waste Generator:	No
Transporter Activity:	No
Transfer Facility Activity:	No
Recycler Activity with Storage:	No
Small Quantity On-Site Burner Exemption:	No
Smelting Melting and Refining Furnace Exemption:	No
Underground Injection Control:	No
Off-Site Waste Receipt:	No
Universal Waste Indicator:	No
Universal Waste Destination Facility:	No
Federal Universal Waste:	No
Active Site Fed-Reg Treatment Storage and Disposal Facility:	Not reported
Active Site Converter Treatment storage and Disposal Facility:	Not reported
Active Site State-Reg Treatment Storage and Disposal Facility:	Not reported
Active Site State-Reg Handler:	
Federal Facility Indicator:	Not reported
Hazardous Secondary Material Indicator:	NN
Sub-Part K Indicator:	Not reported
Commercial TSD Indicator:	No
Treatment Storage and Disposal Type:	Not reported
2018 GPRA Permit Baseline:	Not on the Baseline
2018 GPRA Renewals Baseline:	Not on the Baseline
Permit Renewals Workload Universe:	Not reported
Permit Workload Universe:	Not reported
Permit Progress Universe:	Not reported
Post-Closure Workload Universe:	Not reported
Closure Workload Universe:	Not reported
202 GPRA Corrective Action Baseline:	No
Corrective Action Workload Universe:	No
Subject to Corrective Action Universe:	No
Non-TSDFs Where RCRA CA has Been Imposed Universe:	No
TSDFs Potentially Subject to CA Under 3004 (u)/(v) Universe:	No
TSDFs Only Subject to CA under Discretionary Auth Universe:	No
Corrective Action Priority Ranking:	No NCAPS ranking
Environmental Control Indicator:	No
Institutional Control Indicator:	No
Human Exposure Controls Indicator:	N/A
Groundwater Controls Indicator:	N/A
Operating TSDF Universe:	Not reported
Full Enforcement Universe:	Not reported
Significant Non-Complier Universe:	No
Unaddressed Significant Non-Complier Universe:	No
Addressed Significant Non-Complier Universe:	No
Significant Non-Complier With a Compliance Schedule Universe:	No
Financial Assurance Required:	Not reported
Handler Date of Last Change:	20110303
Recognized Trader-Importer:	No
Recognized Trader-Exporter:	No
Importer of Spent Lead Acid Batteries:	No
Exporter of Spent Lead Acid Batteries:	No
Recycler Activity Without Storage:	Not reported
Manifest Broker:	Not reported
Sub-Part P Indicator:	No

Database(s)

EDR ID Number EPA ID Number

1000191214

MI DEPT/TRANSPORTATION (Continued)

Hazardous Waste Summary: Waste Code: Waste Description:

D001 IGNITABLE WASTE

Handler - Owner Operator: Owner/Operator Indicator: Owner/Operator Name: Legal Status: Date Became Current: Date Ended Current: Owner/Operator Address: Owner/Operator City,State,Zip: Owner/Operator Telephone: Owner/Operator Telephone Ext: Owner/Operator Fax: Owner/Operator Email:

Owner/Operator Indicator: Owner/Operator Name: Legal Status: Date Became Current: Date Ended Current: Owner/Operator Address: Owner/Operator Telephone: Owner/Operator Telephone Ext: Owner/Operator Fax: Owner/Operator Email:

Owner/Operator Indicator: Owner/Operator Name: Legal Status: Date Became Current: Date Ended Current: Owner/Operator Address: Owner/Operator City,State,Zip: Owner/Operator Telephone: Owner/Operator Telephone Ext: Owner/Operator Fax: Owner/Operator Email:

Owner/Operator Indicator: Owner/Operator Name: Legal Status: Date Became Current: Date Ended Current: Owner/Operator Address: Owner/Operator City,State,Zip: Owner/Operator Telephone: Owner/Operator Telephone Ext: Owner/Operator Fax: Owner/Operator Email:

Owner/Operator Indicator: Owner/Operator Name: Legal Status:

Operator MICH DEPARTMENT OF TRANSPORTTION State 20050215 Not reported Operator MICH DEPARTMENT OF TRANSPORTTION State 20050215 Not reported Operator MICH DEPARTMENT OF TRANSPORTTION State 20050215 Not reported Owner MICH DEPARTMENT OF TRANSPORTTION State 20050215 Not reported Not reported Not reported Not reported Not reported

Owner MICH DEPARTMENT OF TRANSPORTTION State

Not reported

Not reported

Database(s)

EDR ID Number EPA ID Number

1000191214

MI DEPT/TRANSPORTATION (Continued)

II DEPT/TRANSPORTATION (Continued)	
Date Became Current:	20050215
Date Ended Current:	Not reported
Owner/Operator Address:	Not reported
Owner/Operator City,State,Zip:	Not reported
Owner/Operator Telephone:	Not reported
Owner/Operator Telephone Ext:	Not reported
Owner/Operator Fax:	Not reported
Owner/Operator Email:	Not reported
Owner/Operator Indicator:	Owner
Owner/Operator Name:	MICH DEPARTMENT OF TRANSPORTTION
Legal Status:	State
Date Became Current:	20050215
Date Ended Current:	Not reported
Owner/Operator Address:	Not reported
Owner/Operator City,State,Zip:	Not reported
Owner/Operator Telephone:	Not reported
Owner/Operator Telephone Ext:	Not reported
Owner/Operator Fax:	Not reported
Owner/Operator Email:	Not reported
Uistoria Conceptore	
Historic Generators:	00050045
	20050215
Handler Name: MI DEPT/TRANSPORTATION	
Federal Waste Generator Description:	Not a generator, verified
State District Owner:	Not reported
Large Quantity Handler of Universal Waste:	No
Recognized Trader Importer:	No
Recognized Trader Exporter:	No
Spent Lead Acid Battery Importer:	No
Spent Lead Acid Battery Exporter:	No
Current Record:	Yes
Non Storage Recycler Activity:	Not reported
Electronic Manifest Broker:	Not reported
Receive Date:	19881128
Handler Name: MI DEPT/TRANSPORTATION	
Federal Waste Generator Description:	Small Quantity Generator
State District Owner:	Not reported
Large Quantity Handler of Universal Waste:	No
Recognized Trader Importer:	No
Recognized Trader Exporter:	No
Spent Lead Acid Battery Importer:	No
Spent Lead Acid Battery Exporter:	No
Current Record:	No
Non Storage Recycler Activity:	Not reported
Electronic Manifest Broker:	Not reported
Receive Date:	20021231
Handler Name: MI DEPT/TRANSPORTATION	
Federal Waste Generator Description:	Not a generator, verified
State District Owner:	Not reported
Large Quantity Handler of Universal Waste:	No
Recognized Trader Importer:	No
Recognized Trader Exporter:	No
Spent Lead Acid Battery Importer:	No
Spent Lead Acid Battery Exporter:	No
•	

Database(s)

EDR ID Number EPA ID Number

	MI DEPT/TRANSPORTATION	Continued)		1000191214
	Current Record: Non Storage Recycler Activ Electronic Manifest Broker:			
	List of NAICS Codes and Des NAICS Code: NAICS Description:	criptions: 11212 DAIRY CATTLE AND MILK PRODUCTION		
	NAICS Code: NAICS Description:	23731 HIGHWAY, STREET, AND BRIDGE CONSTRU	UCTION	
	Facility Has Received Notices Violations:	of Violations: No Violations Found		
	Evaluation Action Summary: Evaluations:	No Evaluations Found		
C29 < 1/8	BAKERS DOZEN/CAN AM 502 2308 PINE GROVE AVE PORT HURON, MI 48060	7	MI LUST MI UST MI INVENTORY	U003329824 N/A
1 ft.	Site 2 of 2 in objector C			
Relative:	Site 3 of 3 in cluster C LUST:			
Actual: 599 ft.	Name: Address: City,State,Zip: Facility ID: Source: Owner Name: Owner Address: Owner Cottact: Owner Contact: Owner Phone: Country: District: Site Name: Latitude: Longitude: Date of Collection: Method of Collection: Accuracy: Accuracy Value Unit: Horizontal Data: Point Line Area: Desc Category: Regulatory Program: Risk Condition: Project Manager: Senate District: House District: US Congressional District:			
	Leak Number: Release Date:	C-0854-91 05/02/1991		

Database(s)

EDR ID Number EPA ID Number

BAKERS DOZEN/CAN AM 5027 (Continued)

Substance Released:	Not reported
Release Status:	Open
Release Closed Date:	Not reported
UST:	
Name:	BAKERS DOZEN/CAN AM 5027
Address:	2308 PINE GROVE AVE
City,State,Zip:	PORT HURON 48060-2803
Facility Type:	CLOSED
Facility ID:	00005027
Owner Name:	MDOT - DEPARTMENT OF TRANSPORTATION
Owner Address:	425 OTTAWA P.O.BOX 30050
Owner City:	LANSING
Owner State:	MI
Owner Zip:	48910
Owner Contact:	Not reported
Owner Phone:	5173732132
Contact:	ROBERT TARSI
Contact Phone:	(313) 984-3131
Date of Collection:	01/11/2001
Accuracy:	100
Horizontal Datum:	NAD83
Accuracy Value Unit:	FEET
Source:	STATE OF MICHIGAN
Point Line Area:	POINT
Desc Category:	Plant Entrance (Freight)
Method of Collection: District:	Address Matching-House Number
Tank ID:	Region 1 - SE Michigan District Office 5
Capacity:	5 4000
Tank Status:	Removed from Ground
Substance:	Not reported
Install Date:	Not reported
Remove Date:	05/22/1991
Tank Number:	Not reported
Tank Details Compartmer	•
Tank Release Detection:	Not reported
Pipe Release Detection:	Not reported
Piping Material:	Not reported
Piping Type:	Not reported
Tank Construction:	Not reported
Impressed Device:	Not reported
Latitude:	43.00022
Longitude:	-82.43799
Name:	BAKERS DOZEN/CAN AM 5027
Address:	2308 PINE GROVE AVE
City,State,Zip:	PORT HURON 48060-2803
Facility Type:	CLOSED
Facility ID:	00005027
Owner Name:	MDOT - DEPARTMENT OF TRANSPORTATION
Owner Address:	425 OTTAWA P.O.BOX 30050
Owner City:	LANSING
Owner State:	MI
Owner Zip:	48910
Owner Contact:	Not reported
Owner Phone:	5173732132
Contact:	ROBERT TARSI

Database(s)

EDR ID Number EPA ID Number

BAKERS DOZEN/CAN AM 5027 (Continued)

Contact Phone: Date of Collection: Accuracy: Horizontal Datum: Accuracy Value Unit: Source: Point Line Area: Desc Category: Method of Collection: District: Tank ID: Capacity: Tank Status: Substance: Install Date: Remove Date: Tank Number: Tank Details Compartments: Tank Release Detection: Pipe Release Detection: **Piping Material:** Piping Type: Tank Construction: Impressed Device: Latitude: Longitude: Name: Address: City,State,Zip: Facility Type: Facility ID: **Owner Name:** Owner Address: Owner City: Owner State: Owner Zip: **Owner Contact:** Owner Phone: Contact: Contact Phone: Date of Collection: Accuracy: Horizontal Datum: Accuracy Value Unit: Source: Point Line Area: Desc Category: Method of Collection: District: Tank ID: Capacity: Tank Status: Substance: Install Date: Remove Date: Tank Number:

(313) 984-3131 01/11/2001 100 NAD83 FEET STATE OF MICHIGAN POINT Plant Entrance (Freight) Address Matching-House Number Region 1 - SE Michigan District Office 4 4000 Removed from Ground Not reported Not reported 05/22/1991 Not reported 43.00022 -82.43799 BAKERS DOZEN/CAN AM 5027 2308 PINE GROVE AVE PORT HURON 48060-2803 CLOSED 00005027 **MDOT - DEPARTMENT OF TRANSPORTATION** 425 OTTAWA P.O.BOX 30050 LANSING MI 48910 Not reported 5173732132 ROBERT TARSI (313) 984-3131 01/11/2001 100 NAD83 FEET STATE OF MICHIGAN POINT Plant Entrance (Freight) Address Matching-House Number Region 1 - SE Michigan District Office 3 4000 Removed from Ground Not reported Not reported 05/22/1991 Not reported

Database(s)

EDR ID Number EPA ID Number

BAKERS DOZEN/CAN AM 5027 (Continued)

KERS DOZEN/CAN AM 5027 (Contin	nued)
Tank Details Compartments: Tank Release Detection: Pipe Release Detection: Piping Material: Piping Type: Tank Construction: Impressed Device: Latitude: Longitude:	Not reported Not reported Not reported Not reported Not reported Not reported 43.00022 -82.43799
Name: Address: City,State,Zip: Facility Type: Facility ID: Owner Name: Owner Address: Owner City: Owner Atdress: Owner City: Owner State: Owner Zip: Owner Contact: Owner Phone: Contact: Contact Phone: Date of Collection: Accuracy: Horizontal Datum: Accuracy Value Unit: Source: Point Line Area: Desc Category: Method of Collection: District: Tank ID: Capacity: Tank Status: Substance: Install Date: Remove Date: Tank Number: Tank Number: Tank Release Detection: Pipe Release Detection: Piping Material: Piping Type: Tank Construction: Impressed Device: Latitude: Longitude:	BAKERS DOZEN/CAN AM 5027 2308 PINE GROVE AVE PORT HURON 48060-2803 CLOSED 00005027 MDOT - DEPARTMENT OF TRANSPORTATION 425 OTTAWA P.O.BOX 30050 LANSING MI 48910 Not reported 5173732132 ROBERT TARSI (313) 984-3131 01/11/2001 100 NAD83 FEET STATE OF MICHIGAN POINT Plant Entrance (Freight) Address Matching-House Number Region 1 - SE Michigan District Office 2 4000 Removed from Ground Not reported Not reported
Name: Address: City,State,Zip: Facility Type: Facility ID: Owner Name: Owner Address:	BAKERS DOZEN/CAN AM 5027 2308 PINE GROVE AVE PORT HURON 48060-2803 CLOSED 00005027 MDOT - DEPARTMENT OF TRANSPORTATION 425 OTTAWA P.O.BOX 30050

Database(s)

EDR ID Number EPA ID Number

BAKERS DOZEN/CAN AM 5027 (Continued)

LANSING Owner City: Owner State: MI Owner Zip: 48910 Owner Contact: Not reported 5173732132 Owner Phone: Contact: ROBERT TARSI Contact Phone: (313) 984-3131 Date of Collection: 01/11/2001 Accuracy: 100 Horizontal Datum: NAD83 FEET Accuracy Value Unit: Source: STATE OF MICHIGAN Point Line Area: POINT Desc Category: Plant Entrance (Freight) Address Matching-House Number Method of Collection: Region 1 - SE Michigan District Office District: Tank ID: 1 4000 Capacity: Removed from Ground Tank Status: Not reported Substance: Not reported Install Date: 05/22/1991 Remove Date: Tank Number: Not reported Not reported Tank Details Compartments: Not reported Tank Release Detection: Pipe Release Detection: Not reported Piping Material: Not reported Piping Type: Not reported Tank Construction: Not reported Not reported Impressed Device: Latitude: 43.00022 Longitude: -82.43799

INVENTORY:

IVENTORY:	
Name:	BAKERS DOZEN/CAN AM 5027
Address:	2308 PINE GROVE AVE
City,State,Zip:	PORT HURON, MI 48060
Township:	Port Huron
District:	Warren
Data Source:	Not reported
Location ID:	44977
Lust Name:	MDOT
Regulatory Progra	alant3
Release Status:	Open
Project Manager:	Kohloff, Courtney
Latitude:	43.000223
Longitude:	-82.437999

Database(s)

EDR ID Number **EPA ID Number**

F30 < 1/8 1 ft.	2037 PINE (CLEANERS GROVE AVE DN, MI 48060	EDR Hist Cleaner	1018547015 N/A
110.	Site 5 of 7 in	n cluster F		
Relative: Lower	EDR Hist	Cleaner		
Actual: 595 ft.	Year: 1969 1969 1970 1971 1972 1973 1974 1975 1976 1977 1978 1979 1980 1982 1983 1985 1986 1987 1988 1989 1990 1991 1992 1993 1994 1995 1996 1997 1998 1999 2000	Name: PORT HURON ONE HR MARTINIZING* PORT HURON ONE HR MRTNZG* PORT HRN ONE HR MRTNZG* PORT HURON ONE HR MARTINIZING PORT HURON	Type: Drycleaning Plants, Except Rugs Drycleaning Plants, Except Rugs	
	2000		Drycleaning Planta, Except Ruga	

ONE HOUR CLEANERS 2000 2001 ONE HOUR CLEANERS

ONE HOUR MARTINIZING F31

2037 PINE GROVE AVE

< 1/8 PORT HURON, MI 48060

1 ft.

Site 6 of 7 in cluster F

Relative: Lower	DRYCLEANERS: Name:	-
Actual: 595 ft.	Address: City,State,Zip: fadd2: Facility Status: Establishment#: DCM #: DCM Type: Total lb: Inspector: Last Insp Date:	

TROY CLEANERS 2037 PINE GROVE AVENUE PORT HURON, MI 48060 Not reported Closed 7400004 Not reported Commercial Not reported Not reported Not reported

MI DRYCLEANERS S111936867 MI WDS N/A

Drycleaning Plants, Except Rugs

Operator Type:

MAP FINDINGS

Database(s)

EDR ID Number EPA ID Number

	ONE HOUR MARTINIZING (Con	tinued)		S111936867
	Name: Address: City,State,Zip: fadd2: Facility Status: Establishment#: DCM #: DCM Type: Total lb: Inspector:	PORT HURON 1 HOUR CLEANER 2037 PINE GROVE AVENUE PORT HURON, MI 48060 Not reported Closed 7400008 Not reported Commercial Not reported Not reported	ξS	
	Last Insp Date:	Not reported		
	WDS: Name: Address: City,State,Zip: Site Id: WMD Id: Site Specific Name: Mailing Address: Mailing City/State/Zip: Mailing County:	ONE HOUR MARTINIZING 2037 PINE GROVE AVE PORT HURON, MI 48060 MID981796535 400306 ONE HOUR MARTINIZING 2037 PINE GROVE AVE 48060 ST CLAIR		
F32 < 1/8 1 ft.	ONE HOUR MARTINIZING 2037 PINE GROVE AVE PORT HURON, MI 48060 Site 7 of 7 in cluster F		RCRA NonGen / NLF FINDS ECHC	MID981796535
Relative: Lower Actual: 595 ft.	RCRA NonGen / NLR: Date Form Received by Age Handler Name: Handler Address: Handler City,State,Zip: EPA ID: Contact Name: Contact Address: Contact City,State,Zip: Contact Telephone: Contact Fax: Contact Email: Contact Title: EPA Region: Land Type: Federal Waste Generator De Non-Notifier: Biennial Report Cycle: Accessibility: Active Site Indicator: State District Owner: State District: Mailing Address:	ONE HOUR MARTINIZING	20021231 2037 PINE GROVE AVE PORT HURON, MI 48060 MID981796535 JOHN ELLIS 2037 PINE GROVE AVE PORT HURON, MI 48060 313-984-1090 Not reported Not reported	
	Mailing City,State,Zip: Owner Name: Owner Type: Operator Name:		PORT HURON, MI 48060 NO ACTIVE O/OP AS NOT GENE Private NO ACTIVE O/OP AS NOT GENE	

Private

Database(s)

EDR ID Number EPA ID Number

ONE HOUR MARTINIZING (Continued)

Short-Term Generator Activity:	No
Importer Activity:	No
Mixed Waste Generator:	No
Transporter Activity:	No
Transfer Facility Activity:	No
Recycler Activity with Storage:	No
Small Quantity On-Site Burner Exemption:	No
Smelting Melting and Refining Furnace Exemption:	No
Underground Injection Control:	No
Off-Site Waste Receipt:	No
Universal Waste Indicator:	No
Universal Waste Destination Facility:	No
Federal Universal Waste:	No
Active Site Fed-Reg Treatment Storage and Disposal Facility:	Not reported
Active Site Converter Treatment storage and Disposal Facility:	Not reported
Active Site State-Reg Treatment Storage and Disposal Facility:	Not reported
Active Site State-Reg Handler:	
Federal Facility Indicator:	Not reported
Hazardous Secondary Material Indicator:	NN
Sub-Part K Indicator:	Not reported
Commercial TSD Indicator:	No
Treatment Storage and Disposal Type:	Not reported
2018 GPRA Permit Baseline:	Not on the Baseline
2018 GPRA Renewals Baseline:	Not on the Baseline
Permit Renewals Workload Universe:	Not reported
Permit Workload Universe:	Not reported
Permit Progress Universe:	Not reported
Post-Closure Workload Universe:	Not reported
Closure Workload Universe:	Not reported
202 GPRA Corrective Action Baseline:	No No
Corrective Action Workload Universe: Subject to Corrective Action Universe:	No
Non-TSDFs Where RCRA CA has Been Imposed Universe:	No
TSDFs Potentially Subject to CA Under 3004 (u)/(v) Universe:	No
TSDFs Only Subject to CA under Discretionary Auth Universe:	No
Corrective Action Priority Ranking:	No NCAPS ranking
Environmental Control Indicator:	No
Institutional Control Indicator:	No
Human Exposure Controls Indicator:	N/A
Groundwater Controls Indicator:	N/A
Operating TSDF Universe:	Not reported
Full Enforcement Universe:	Not reported
Significant Non-Complier Universe:	No
Unaddressed Significant Non-Complier Universe:	No
Addressed Significant Non-Complier Universe:	No
Significant Non-Complier With a Compliance Schedule Universe:	No
Financial Assurance Required:	Not reported
Handler Date of Last Change:	20110303
Recognized Trader-Importer:	No
Recognized Trader-Exporter:	No
Importer of Spent Lead Acid Batteries:	No
Exporter of Spent Lead Acid Batteries:	No
Recycler Activity Without Storage:	Not reported
Manifest Broker:	Not reported
Sub-Part P Indicator:	No

Database(s)

EDR ID Number EPA ID Number

1000117705

ONE HOUR MARTINIZING (Continued)

Hazardous Waste Summary: Waste Code: Waste Description:

D001 IGNITABLE WASTE

Owner

Handler - Owner Operator: Owner/Operator Indicator: Owner/Operator Name: Legal Status: Date Became Current: Date Ended Current: Owner/Operator Address: Owner/Operator City,State,Zip: Owner/Operator Telephone: Owner/Operator Telephone Ext: Owner/Operator Fax: Owner/Operator Email:

Owner/Operator Indicator: Owner/Operator Name: Legal Status: Date Became Current: Date Ended Current: Owner/Operator Address: Owner/Operator City,State,Zip: Owner/Operator Telephone: Owner/Operator Telephone Ext: Owner/Operator Fax: Owner/Operator Email:

Owner/Operator Indicator: Owner/Operator Name: Legal Status: Date Became Current: Date Ended Current: Owner/Operator Address: Owner/Operator City,State,Zip: Owner/Operator Telephone: Owner/Operator Telephone Ext: Owner/Operator Fax: Owner/Operator Email:

Owner/Operator Indicator: Owner/Operator Name: Legal Status: Date Became Current: Date Ended Current: Owner/Operator Address: Owner/Operator City,State,Zip: Owner/Operator Telephone: Owner/Operator Telephone Ext: Owner/Operator Fax: Owner/Operator Email:

Historic Generators: Receive Date: Handler Name:

ONE HOUR MARTINIZING

NO ACTIVE O/OP AS NOT GENERATING WASTE Private 20020101 Not reported Operator NO ACTIVE O/OP AS NOT GENERATING WASTE Private 20020101 Not reported Operator NO ACTIVE O/OP AS NOT GENERATING WASTE Private 20020101 Not reported

Not reported Not reported Not reported Not reported Not reported Not reported

20021231

Owner NO ACTIVE O/OP AS NOT GENERATING WASTE Private 20020101 Not reported Not reported

Map ID Direction Distance Elevation Site

MAP FINDINGS

Database(s)

EDR ID Number EPA ID Number

IE HOUR MARTIN	IZING (Continued)	1000117
Federal Waste	Generator Description:	Not a generator, verified
State District Ov	vner:	Not reported
Large Quantity I	Handler of Universal Waste:	No
Recognized Tra	der Importer:	No
Recognized Tra	der Exporter:	No
Spent Lead Acid	d Battery Importer:	No
	d Battery Exporter:	No
Current Record:		Yes
Non Storage Re		Not reported
Electronic Manif		Not reported
Receive Date:		19861117
Handler Name:	ONE HOUR MARTINIZI	NG
Federal Waste (Generator Description:	Small Quantity Generator
State District Ov	•	Not reported
	Handler of Universal Waste:	No
Recognized Tra		No
Recognized Tra	•	No
	d Battery Importer:	No
	d Battery Exporter:	No
Current Record:		No
Non Storage Re		Not reported
Electronic Manif	est Broker:	Not reported
NAICS Code: NAICS Descript Facility Has Receiv	ion: B1232 DRYCLEAN ved Notices of Violations:	NING AND LAUNDRY SERVICES (EXCEPT COIN-OPERATED)
NAICS Descript	ion: DRYCLEAN	NING AND LAUNDRY SERVICES (EXCEPT COIN-OPERATED) No Violations Found
NAICS Descript Facility Has Receiv Violations:	ion: DRYCLEAN	
NAICS Descript Facility Has Receiv	ion: DRYCLEAN	
NAICS Descript Facility Has Receiv Violations: Evaluation Action S Evaluations:	ion: DRYCLEAN	No Violations Found
NAICS Descript Facility Has Receiv Violations: Evaluation Action S Evaluations:	ion: DRYCLEAN	No Violations Found
NAICS Descript Facility Has Receiv Violations: Evaluation Action S Evaluations: FINDS:	ion: DRYCLEAN	No Violations Found
NAICS Descript Facility Has Receiv Violations: Evaluation Action S Evaluations: FINDS: Registry ID: Click Here:	ion: DRYCLEAN	No Violations Found
NAICS Descript Facility Has Receiv Violations: Evaluation Action S Evaluations: FINDS: Registry ID: Click Here:	ion: DRYCLEAN ved Notices of Violations: Summary: 110003624123 rest/Information System:	No Violations Found No Evaluations Found
NAICS Descript Facility Has Receiv Violations: Evaluation Action S Evaluations: FINDS: Registry ID: Click Here:	ion: DRYCLEAN ved Notices of Violations: Summary: 110003624123 rest/Information System: RCRAInfo is a national informa	No Violations Found No Evaluations Found
NAICS Descript Facility Has Receiv Violations: Evaluation Action S Evaluations: FINDS: Registry ID: Click Here:	ion: DRYCLEAN ved Notices of Violations: Summary: 110003624123 rest/Information System: RCRAInfo is a national informa Conservation and Recovery Ad	No Violations Found No Evaluations Found ation system that supports the Resource ct (RCRA) program through the tracking of
NAICS Descript Facility Has Receiv Violations: Evaluation Action S Evaluations: FINDS: Registry ID: Click Here:	ion: DRYCLEAN ved Notices of Violations: Summary: 110003624123 rest/Information System: RCRAInfo is a national informa Conservation and Recovery Ac events and activities related to	No Violations Found No Evaluations Found ation system that supports the Resource ct (RCRA) program through the tracking of facilities that generate, transport,
NAICS Descript Facility Has Receiv Violations: Evaluation Action S Evaluations: FINDS: Registry ID: Click Here:	ion: DRYCLEAN ved Notices of Violations: Summary: 110003624123 rest/Information System: RCRAInfo is a national informa Conservation and Recovery Ac events and activities related to and treat, store, or dispose of h	No Violations Found No Evaluations Found ation system that supports the Resource ct (RCRA) program through the tracking of facilities that generate, transport, hazardous waste. RCRAInfo allows RCRA
NAICS Descript Facility Has Receiv Violations: Evaluation Action S Evaluations: FINDS: Registry ID: Click Here:	ion: DRYCLEAN ved Notices of Violations: Summary: 110003624123 rest/Information System: RCRAInfo is a national informa Conservation and Recovery Ac events and activities related to and treat, store, or dispose of h	No Violations Found No Evaluations Found ation system that supports the Resource ct (RCRA) program through the tracking of facilities that generate, transport, hazardous waste. RCRAInfo allows RCRA ication, permit, compliance, and
NAICS Descript Facility Has Receiv Violations: Evaluation Action S Evaluations: FINDS: Registry ID: Click Here:	ion: DRYCLEAN ved Notices of Violations: Summary: 110003624123 rest/Information System: RCRAInfo is a national informa Conservation and Recovery Ad events and activities related to and treat, store, or dispose of h program staff to track the notifi corrective action activities requ	No Violations Found No Evaluations Found ation system that supports the Resource ct (RCRA) program through the tracking of facilities that generate, transport, hazardous waste. RCRAInfo allows RCRA ication, permit, compliance, and uired under RCRA.
NAICS Descript Facility Has Receiv Violations: Evaluation Action S Evaluations: FINDS: Registry ID: Click Here: Environmental Inte	ion: DRYCLEAN ved Notices of Violations: Summary: 110003624123 rest/Information System: RCRAInfo is a national informa Conservation and Recovery Ad events and activities related to and treat, store, or dispose of h program staff to track the notifi corrective action activities requ	No Violations Found No Evaluations Found ation system that supports the Resource ct (RCRA) program through the tracking of facilities that generate, transport, hazardous waste. RCRAInfo allows RCRA ication, permit, compliance, and uired under RCRA.
NAICS Descript Facility Has Receiv Violations: Evaluation Action S Evaluations: FINDS: Registry ID: Click Here: Environmental Inte	ion: DRYCLEAN ved Notices of Violations: Summary: 110003624123 rest/Information System: RCRAInfo is a national informa Conservation and Recovery Ac events and activities related to and treat, store, or dispose of t program staff to track the notifi corrective action activities requ <u>Click this hyperlink</u> while viewin additional FINDS: detail in the	No Violations Found No Evaluations Found ation system that supports the Resource ct (RCRA) program through the tracking of facilities that generate, transport, hazardous waste. RCRAInfo allows RCRA ication, permit, compliance, and uired under RCRA. ng on your computer to access EDR Site Report.
NAICS Descript Facility Has Receiv Violations: Evaluation Action S Evaluations: FINDS: Registry ID: Click Here: Environmental Inte	ion: DRYCLEAN ved Notices of Violations: Summary: 110003624123 rest/Information System: RCRAInfo is a national informa Conservation and Recovery Ac events and activities related to and treat, store, or dispose of H program staff to track the notifi corrective action activities requ Click this hyperlink while viewin additional FINDS: detail in the	No Violations Found No Evaluations Found ation system that supports the Resource ct (RCRA) program through the tracking of facilities that generate, transport, hazardous waste. RCRAInfo allows RCRA ication, permit, compliance, and uired under RCRA. Ing on your computer to access EDR Site Report.
NAICS Descript Facility Has Receiv Violations: Evaluation Action S Evaluations: FINDS: Registry ID: Click Here: Environmental Inte	ion: DRYCLEAN ved Notices of Violations: Summary: 110003624123 rest/Information System: RCRAInfo is a national informa Conservation and Recovery Ac events and activities related to and treat, store, or dispose of h program staff to track the notifi corrective action activities requ Click this hyperlink while viewin additional FINDS: detail in the 1000117 1100036	No Violations Found No Evaluations Found ation system that supports the Resource ct (RCRA) program through the tracking of facilities that generate, transport, hazardous waste. RCRAInfo allows RCRA ication, permit, compliance, and uired under RCRA. Ing on your computer to access EDR Site Report.

Map ID Direction Distance Elevation	Site	MAP FINDINGS		Database(s)	EDR ID Number EPA ID Number
	ONE HOUR MARTINI Address: City,State,Zip:	ZING (Continued) 2037 PINE GROVE AVE PORT HURON, MI 48060)		1000117705
E33 NW < 1/8 0.001 mi. 6 ft.	STAR LOCATION 120 2601 13TH AVE PORT HURON, MI 48 Site 2 of 5 in cluster	060		MI INVENTORY	U000265218 N/A
Relative: Lower Actual: 600 ft.	INVENTORY: Name: Address: City,State,Zip: Township: District: Data Source: Location ID: Lust Name: Regulatory Prog Release Status:	STAR LOCATION 1268 2601 13TH AVE PORT HURON, MI 48060 Port Huron Warren Not reported 68362 Buff's Auto Wash - 13th St. aaat3			
E34 NW	BUFF'S AUTO WASH 2601 THIRTEENTH A				S114030090 N/A

NW 2601 THIRTEENTH AVE HURON, MI 48060

<	1/8		PORT HU
Δ	001	mi	

0.001 mi. 6 ft. Site 3 of 5 in cluster E

Relative: INVE	NTORY:	
Lower Na	ame:	BUFF'S AUTO WASH - 13TH ST.
Actual: Ad	ldress:	2601 THIRTEENTH AVE
600 ft. Cit	ty,State,Zip:	PORT HURON, MI 48060
То	wnship:	Port Huron (City of)
Dis	strict:	Warren
Da	ata Source:	Risks Not Determined
Lo	cation ID:	2802
Lu	st Name:	Not reported
Re	egulatory Progra	a201
Re	elease Status:	Not reported
Pre	oject Manager:	Barrows, Gregory
La	titude:	43.00546
Lo	ngitude:	-82.439944

Database(s)

EDR ID Number EPA ID Number

E35 NW < 1/8 0.001 mi. 6 ft.	STAR LOCATION 1268 2601 13TH AVE PORT HURON, MI 48060 Site 4 of 5 in cluster E		MI LUST MI UST	U004181359 N/A
Polativo:	LUST			
Relative: Lower Actual: 600 ft.	LUST: Name: Address: City,State,Zip: Facility ID: Source: Owner Name: Owner Address: Owner City,St,Zip: Owner Contact: Owner Phone: Country: District: Site Name: Latitude: Longitude: Date of Collection: Method of Collection: Accuracy: Accuracy Value Unit: Horizontal Data: Point Line Area: Desc Category: Regulatory Program: Risk Condition: Project Manager: Senate District: House District: US Congressional District: Leak Number: Release Date: Substance Released:	STAR LOCATION 1268 2601 13TH AVE PORT HURON, MI 48060- 00010334 STATE OF MICHIGAN OWNERADDRESS UNKNOWN Not Recorded Not Recorded, MI 99999- Not reported USA Warren Buff's Auto Wash - 13th St. 43.00151 -82.44039 01/11/2001 Address Matching-House Number 100 FEET NAD83 POINT Plant Entrance (Freight) Not reported Not reported		
	Release Status: Release Closed Date:	Open Not reported		
		Not reported		
	UST: Name: Address: City,State,Zip: Facility Type: Facility ID: Owner Name: Owner Address: Owner City: Owner City: Owner State: Owner Zip: Owner Zip: Owner Contact: Owner Phone: Contact: Contact Phone: Date of Collection: Accuracy: Horizontal Datum:	STAR LOCATION 1268 2601 13TH AVE PORT HURON 48060-2858 CLOSED 00010334 OWNER ADDRESS UNKNOWN NOT RECORDED NOT RECORDED XX 99999 Not reported Not reported		

Database(s)

EDR ID Number EPA ID Number

STAR LOCATION 1268 (Continued)

Accuracy Value Unit: Source: Point Line Area: Desc Category: Method of Collection: District: Tank ID: 4 Capacity: 1000 Tank Status: Substance: Diesel 05/01/1973 Install Date: 06/12/1991 Remove Date: Tank Number: Tank Details Compartments: Tank Release Detection: Pipe Release Detection: **Piping Material:** Piping Type: Tank Construction: Impressed Device: Latitude: Longitude: Name: Address: City,State,Zip: Facility Type: CLOSED Facility ID: 00010334 **Owner Name:** Owner Address: Owner City: **Owner State:** XX Owner Zip: 99999 **Owner Contact:** Owner Phone: Contact: Contact Phone: Date of Collection: Accuracy: Horizontal Datum: Accuracy Value Unit: Source: Point Line Area: Desc Category: Method of Collection: District: Tank ID: 3 Capacity: 8000 Tank Status: Substance: Gasoline Install Date: Remove Date: 06/12/1991 Tank Number: Tank Details Compartments: Tank Release Detection: Pipe Release Detection: **Piping Material:** Not reported

Not reported Not reported Not reported Not reported Not reported Not reported Removed from Ground Not reported **STAR LOCATION 1268** 2601 13TH AVE PORT HURON 48060-2858 OWNER ADDRESS UNKNOWN NOT RECORDED NOT RECORDED Not reported Removed from Ground 05/01/1973 Not reported Not reported Not reported Not reported

Database(s)

EDR ID Number EPA ID Number

STAR LOCATION 1268 (Continued)

Piping Type: Not reported Not reported Tank Construction: Impressed Device: Not reported Latitude: Not reported Longitude: Not reported **STAR LOCATION 1268** Name: Address: 2601 13TH AVE City,State,Zip: PORT HURON 48060-2858 Facility Type: CLOSED Facility ID: 00010334 Owner Name: OWNER ADDRESS UNKNOWN Owner Address: NOT RECORDED Owner City: NOT RECORDED Owner State: ΧХ 99999 Owner Zip: **Owner Contact:** Not reported Owner Phone: Not reported Contact: Not reported Contact Phone: Not reported Date of Collection: Not reported Accuracy: Not reported Horizontal Datum: Not reported Accuracy Value Unit: Not reported Not reported Source: Point Line Area: Not reported Desc Category: Not reported Method of Collection: Not reported District: Not reported Tank ID: 2 8000 Capacity: Tank Status: Removed from Ground Substance: Gasoline Install Date: 05/01/1973 06/12/1991 Remove Date: Not reported Tank Number: Tank Details Compartments: Not reported Tank Release Detection: Not reported Not reported Pipe Release Detection: **Piping Material:** Not reported Piping Type: Not reported Tank Construction: Not reported Impressed Device: Not reported Not reported Latitude: Not reported Longitude: Name: **STAR LOCATION 1268** Address: 2601 13TH AVE City,State,Zip: PORT HURON 48060-2858 Facility Type: CLOSED Facility ID: 00010334 OWNER ADDRESS UNKNOWN **Owner Name:** NOT RECORDED **Owner Address:** Owner City: NOT RECORDED **Owner State:** XX Owner Zip: 99999 **Owner Contact:** Not reported

Database(s)

EDR ID Number EPA ID Number

STAR LOCATION 1268 (Continued)

Owner Phone: Not reported Not reported Contact: Not reported Contact Phone: Date of Collection: Not reported Accuracy: Not reported Horizontal Datum: Not reported Not reported Accuracy Value Unit: Source: Not reported Point Line Area: Not reported Desc Category: Not reported Method of Collection: Not reported District: Not reported Tank ID: 1 Capacity: 8000 Tank Status: Removed from Ground Substance: Gasoline Install Date: 05/01/1973 06/12/1991 Remove Date: Tank Number: Not reported Tank Details Compartments: Not reported Tank Release Detection: Not reported Pipe Release Detection: Not reported **Piping Material:** Not reported Piping Type: Not reported Not reported Tank Construction: Impressed Device: Not reported Latitude: Not reported Longitude: Not reported UST 2: Name: **STAR LOCATION 1268** Address: 2601 13TH AVE PORT HURON, MI 48060-2858 City,State,Zip: Region: Not reported Owner Name: Not reported Owner Address: Not reported Owner City: Not reported Owner State: Not reported Owner Zip: Not reported Owner Phone: Not reported Record ID: UTK-026940-15 Facility Status: Inactive Tank ID: Tank Status: Removed from Ground Tank Capacity: 8000 Tank Content: Gasoline Install Date: 05/01/1973 06/12/1991 Removal Date: Tank Release Detect: Not reported Pipe Release Detect: Not reported Tank Piping Material: Galvanized Steel Tank Constr. Material: Asphalt Coated or Bare Steel STAR | OCATION 1268 Name

Name.	UTAN LOOATION 1200
Address:	2601 13TH AVE
City,State,Zip:	PORT HURON, MI 48060-2858
Region:	Not reported

Database(s)

EDR ID Number EPA ID Number

STAR LOCATION 1268 (Continued)

Owner Name: Owner Address: Owner City: Owner State: Owner Zip: Owner Phone: Record ID: Facility Status: Tank ID: Tank Status: Tank Capacity: Tank Content: Install Date: Removal Date: Tank Release Dete Tank Piping Mater Tank Constr. Mater	N N N U U U U U U U U U U U U U U U U U	Not reported Not reported Not reported Not reported Not reported Not reported JTK-021947-15 nactive Removed from Ground S000 Gasoline 15/01/1973 Not reported Not reported Galvanized Steel Asphalt Coated or Bare Steel
Name: Address: City,State,Zip: Region: Owner Name: Owner Address: Owner City: Owner State: Owner Zip: Owner Phone: Record ID: Facility Status: Tank ID: Tank Status: Tank Capacity: Tank Content: Install Date: Removal Date: Tank Release Dete Tank Release Dete Tank Piping Mater Tank Constr. Mater	2601 1: PORT I N N N N N N N N N N N N N N N N N N N	LOCATION 1268 3TH AVE HURON, MI 48060-2858 Not reported Not reported Not reported Not reported Not reported Not reported Not reported JTK-064866-15 nactive Removed from Ground 000 Diesel 05/01/1973 06/12/1991 Not reported Not reported Salvanized Steel Not reported Salvanized or Bare Steel
Name: Address: City,State,Zip: Region: Owner Name: Owner Address: Owner City: Owner City: Owner State: Owner Zip: Owner Phone: Record ID: Facility Status: Tank ID: Tank Status: Tank Capacity:	2601 1: PORT N N N N U U U I I 2 F	LOCATION 1268 3TH AVE HURON, MI 48060-2858 Not reported Not reported Not reported Not reported Not reported Not reported JTK-064864-15 nactive Removed from Ground 8000

Database(s)

EDR ID Number EPA ID Number

STAR LOCATION 1268 (Continued)

City,State,Zip:

	•	,
Tank Content:		Gasoline
Install Date:		05/01/1973
Removal Date:		06/12/1991
Tank Release De	tect:	Not reported
Pipe Release De		Not reported
Tank Piping Mate		Galvanized Steel
Tank Constr. Mat		
TATIK CONSULTINA	enai.	Asphalt Coated or Bare Steel
	OT A B	
Name:		R LOCATION 1268
Address:		13TH AVE
City,State,Zip:	POR	T HURON, MI 48060-2858
Region:		Not reported
Owner Name:		OWNER ADDRESS UNKNOWN
Owner Address:		Not Recorded
Owner City:		Not reported
Owner State:		Not reported
Owner Zip:		99999
Owner Phone:		Not reported
Record ID:		UTK-021947-15
Facility Status:		Not reported
Tank ID:		Not reported
Tank Status:		Removed from Ground
Tank Capacity:		Not reported
Tank Content:		Not reported
Install Date:		01/01/1900
Removal Date:		01/01/1900
Tank Release De	tect	Not reported
Pipe Release De		Not reported
Tank Piping Mate		Not reported
Tank Constr. Mat		•
TANK CONSULTING	enai.	Not reported
Name:	STAR	R LOCATION 1268
Address:		13TH AVE
City,State,Zip:		T HURON, MI 48060-2858
Region:	1.01	Not reported
0		OWNER ADDRESS UNKNOWN
Owner Name: Owner Address:		Not Recorded
Owner City:		Not reported
Owner State:		Not reported
Owner Zip:		99999 Not reported
Owner Phone:		Not reported
Record ID:		UTK-026940-15
Facility Status:		Not reported
Tank ID:		Not reported
Tank Status:		Removed from Ground
Tank Capacity:		Not reported
Tank Content:		Not reported
Install Date:		01/01/1900
Removal Date:		01/01/1900
Tank Release De		Not reported
Pipe Release De		Not reported
Tank Piping Material:		Not reported
Tank Constr. Mat	erial:	Not reported
	o - · · ·	
Name:		R LOCATION 1268
Address:		

PORT HURON, MI 48060-2858

Database(s)

EDR ID Number EPA ID Number

STAR LOCATION 1268 (Continued)

Region: Owner Name: Owner Address: Owner City: Owner State: Owner Zip: Owner Phone: Record ID: Facility Status:	Not reported OWNER ADDRESS UNKNOWN Not Recorded Not reported 99999 Not reported UTK-064864-15 Not reported
Tank ID:	Not reported
Tank Status:	Removed from Ground
Tank Capacity:	Not reported
Tank Content:	Not reported
Install Date:	01/01/1900
Removal Date:	01/01/1900
Tank Release Detect:	Not reported
Pipe Release Detect:	Not reported
Tank Piping Material:	Not reported
Tank Constr. Material:	Not reported

Name:	STAR LOCATION 1268
Address:	2601 13TH AVE
/ 1441 0001	PORT HURON, MI 48060-2858
City,State,Zip:	
Region:	Not reported
Owner Name:	OWNER ADDRESS UNKNOWN
Owner Address:	Not Recorded
Owner City:	Not reported
Owner State:	Not reported
Owner Zip:	99999
Owner Phone:	Not reported
Record ID:	UTK-064866-15
Facility Status:	Not reported
Tank ID:	Not reported
Tank Status:	Removed from Ground
Tank Capacity:	Not reported
Tank Content:	Not reported
Install Date:	01/01/1900
Removal Date:	01/01/1900
Tank Release De	tect: Not reported
Pipe Release Det	ect: Not reported
Tank Piping Mate	rial: Not reported
Tank Constr. Mat	•
	•

E36 NW < 1/8 0.003 mi. 16 ft.	KOEHNS TEXACO SERVICE 1719 HANCOCK PORT HURON, MI 48060 Site 5 of 5 in cluster E	EDR Hist Auto 1021882028 N/A
Relative: Lower	EDR Hist Auto	
Actual: 600 ft.	Year: Name: 1973 KOEHNS TEXACO SERVICE 1974 KOEHNS TEXACO SERVICE 1975 KOEHNS TEXACO SERVICE 1976 KOEHNS TEXACO SERVICE 1977 KOEHNS TEXACO SERVICE 1978 KOEHNS TEXACO SERVICE	Type: Gasoline Service Stations Gasoline Service Stations Gasoline Service Stations General Automotive Repair Shops General Automotive Repair Shops General Automotive Repair Shops

) Number) Number
1979 KOEHNS TEXACO SERVICE General Automotive Repair Shops 137 SPEEDWAY #8825 MI LUST U00332 NW 2621 PINE GROVE AVE MI UST MI UST N/A < 1/8 PORT HURON, MI 48060 MI Financial Assurance MI WDS N/A 0.008 mi. 44 ft. Site 1 of 5 in cluster I MI WDS MI WDS MI WDS Relative: LUST: Name: SPEEDWAY #8825 MI ddress: 2621 PINE GROVE AVE MI WDS Address: 2621 PINE GROVE AVE 600 ft. City,State,Zip: PORT HURON, MI 48060- Facility ID: 00011591 Source: STATE OF MICHIGAN Owner Name: SpeedwayLLC Owner Name: SpeedwayLLC Owner Address: Not reported Owner Contact: Not reported	
1979 KOEHNS TEXACO SERVICE General Automotive Repair Shops 137 SPEEDWAY #8825 MI LUST U00332 NW 2621 PINE GROVE AVE MI UST MI UST MI UST < 1/8 PORT HURON, MI 48060 MI Financial Assurance MI WDS 0.008 mi. 44 ft. Site 1 of 5 in cluster I MI WDS MI WDS Relative: LUST: MI WDS MI WDS MI WDS Actual: Address: 2621 PINE GROVE AVE MI 48060- 600 ft. City,State,Zip: PORT HURON, MI 48060- Facility ID: 00011591 Source: STATE OF MICHIGAN Owner Name: SpeedwayLLC Owner Address: Not reported Owner City,St,Zip: UNKNOWN, MI Owner Contact: Not reported	
I37 SPEEDWAY #8825 MI LUST U00332 NW 2621 PINE GROVE AVE MI UST N/A <1/8	32028
NW < 1/8 0.008 mi.2621 PINE GROVE AVE PORT HURON, MI 48060MI UST 	
Relative: LUST: Lower Name: SPEEDWAY #8825 Actual: Address: 2621 PINE GROVE AVE 600 ft. City,State,Zip: PORT HURON, MI 48060- Facility ID: 00011591 Source: STATE OF MICHIGAN Owner Name: SpeedwayLLC Owner Address: Not reported Owner City,St,Zip: UNKNOWN, MI Owner Contact: Not reported	22248
LowerName:SPEEDWAY #8825Actual:Address:2621 PINE GROVE AVE600 ft.City,State,Zip:PORT HURON, MI 48060-Facility ID:00011591Source:STATE OF MICHIGANOwner Name:SpeedwayLLCOwner Address:Not reportedOwner City,St,Zip:UNKNOWN, MIOwner Contact:Not reported	
Country:USADistrict:WarrenSite Name:Speedway #8825Latitude:43.00173Longitude:-82.43996Date of Collection:02/25/2009Method of Collection:GPS Code Meas. Standard Positioning Service SA OffAccuracy:40Accuracy Value Unit:FEETHorizontal Data:NAD83Point Line Area:POINTDesc Category:Plant Entrance (Freight)Regulatory Program:Not reportedRisk Condition:Not reportedProject Manager:Not reportedHouse District:Not reportedUS Congressional District:Not reported	
Leak Number: C-0578-99 Release Date: 06/16/1999	
Substance Released: Unknown	
Release Status: Closed Release Closed Date: 08/10/2000	
UST:	
Name:SPEEDWAY #8825Address:2621 PINE GROVE AVE	
City,State,Zip: PORT HURON 48060-2870	
Facility Type: ACTIVE Facility ID: 00011591	
Owner Name: SPEEDWAY LLC	
Owner Address: PO BOX 1500 Owner City: SPRINGFIELD	
Owner City: SPRINGFIELD Owner State: OH	
Owner Zip: 45501	
Owner Contact: Not reported Owner Phone: 9378643000	
Contact: Eric Swaisgood	

Database(s)

EDR ID Number **EPA ID Number**

SPEEDWAY #8825 (Continued)

Contact Phone:

Accuracy: Horizontal Datum:

Source:

District:

Tank ID:

Capacity:

Tank Status: Substance:

Install Date: Remove Date:

Tank Number:

Piping Material:

Tank Construction:

Impressed Device:

Piping Type:

Latitude:

Name:

Address:

City,State,Zip:

Facility Type:

Owner Name:

Owner City:

Owner Zip: **Owner Contact:**

Owner State:

Owner Phone: Contact:

Contact Phone:

Date of Collection: Accuracy:

Horizontal Datum: Accuracy Value Unit:

Desc Category:

Method of Collection:

Source: Point Line Area:

District:

Tank ID:

Capacity:

Tank Status: Substance:

Install Date:

Remove Date: Tank Number:

Owner Address:

Facility ID:

Longitude:

Pipe Release Detection:

Date of Collection:

Accuracy Value Unit:

Method of Collection:

Point Line Area: Desc Category:

(937) 863-6513 02/25/2009 40 NAD83 FEET STATE OF MICHIGAN POINT Plant Entrance (Freight) GPS Code Meas. Standard Positioning Service SA Off Region 1 - SE Michigan District Office 9 10000 Currently In Use Gasoline 04/01/1988 Not reported Not reported Tank Details Compartments: Not reported Tank Release Detection: Not reported Not reported Not reported Not reported Not reported Not reported 43.00173 -82.43996 SPEEDWAY #8825 2621 PINE GROVE AVE PORT HURON 48060-2870 ACTIVE 00011591 SPEEDWAY LLC **PO BOX 1500** SPRINGFIELD ОН 45501 Not reported 9378643000 Eric Swaisgood (937) 863-6513 02/25/2009 40 NAD83 FEET STATE OF MICHIGAN POINT Plant Entrance (Freight) GPS Code Meas. Standard Positioning Service SA Off Region 1 - SE Michigan District Office 8 10000 Currently In Use Gasoline 04/01/1988 Not reported Not reported

Database(s)

EDR ID Number EPA ID Number

SPEEDWAY #8825 (Continued)

Owner Name:

Owner Address:

Tank Details Compartments: Not reported Not reported Tank Release Detection: Pipe Release Detection: Not reported Piping Material: Not reported Piping Type: Not reported Tank Construction: Not reported Impressed Device: Not reported Latitude: 43.00173 -82.43996 Longitude: SPEEDWAY #8825 Name: Address: 2621 PINE GROVE AVE PORT HURON 48060-2870 City,State,Zip: Facility Type: ACTIVE Facility ID: 00011591 **Owner Name:** SPEEDWAY LLC Owner Address: PO BOX 1500 SPRINGFIELD Owner City: Owner State: OH Owner Zip: 45501 **Owner Contact:** Not reported 9378643000 Owner Phone: Contact: Eric Swaisgood Contact Phone: (937) 863-6513 02/25/2009 Date of Collection: 40 Accuracy: Horizontal Datum: NAD83 Accuracy Value Unit: FEET STATE OF MICHIGAN Source: Point Line Area: POINT Plant Entrance (Freight) Desc Category: Method of Collection: GPS Code Meas. Standard Positioning Service SA Off District: Region 1 - SE Michigan District Office Tank ID: 7 500 Capacity: Tank Status: Removed from Ground Substance: Used Oil Install Date: 05/01/1961 01/26/1990 Remove Date: Tank Number: Not reported Not reported Tank Details Compartments: Tank Release Detection: Not reported Pipe Release Detection: Not reported **Piping Material:** Not reported Not reported Piping Type: Tank Construction: Not reported Impressed Device: Not reported Latitude: 43.00173 Longitude: -82.43996 SPEEDWAY #8825 Name: Address: 2621 PINE GROVE AVE PORT HURON 48060-2870 City,State,Zip: Facility Type: ACTIVE Facility ID: 00011591

SPEEDWAY LLC

PO BOX 1500

Database(s)

EDR ID Number EPA ID Number

SPEEDWAY #8825 (Continued)

Owner City: SPRINGFIELD Owner State: OH 45501 Owner Zip: Owner Contact: Not reported 9378643000 **Owner Phone:** Not reported Contact: Contact Phone: Not reported Date of Collection: Not reported Not reported Accuracy: Horizontal Datum: Not reported Accuracy Value Unit: Not reported Not reported Source: Not reported Point Line Area: Desc Category: Not reported Method of Collection: Not reported District: Not reported Tank ID: 6 Capacity: 1000 Tank Status: Removed from Ground Substance: Heating Oil Install Date: 05/01/1961 Remove Date: 01/26/1990 Not reported Tank Number: Tank Details Compartments: Not reported Not reported Tank Release Detection: Not reported Pipe Release Detection: **Piping Material:** Not reported Piping Type: Not reported Tank Construction: Not reported Impressed Device: Not reported Latitude: Not reported Longitude: Not reported Name: SPEEDWAY #8825 2621 PINE GROVE AVE Address: City,State,Zip: PORT HURON 48060-2870 Facility Type: ACTIVE Facility ID: 00011591 SPEEDWAY LLC Owner Name: Owner Address: PO BOX 1500 Owner City: SPRINGFIELD Owner State: ОН Owner Zip: 45501 **Owner Contact:** Not reported Owner Phone: 9378643000 Eric Swaisgood Contact: Contact Phone: (937) 863-6513 Date of Collection: 02/25/2009 Accuracy: 40 Horizontal Datum: NAD83 Accuracy Value Unit: FEET Source: STATE OF MICHIGAN Point Line Area: POINT Desc Category: Plant Entrance (Freight) Method of Collection: GPS Code Meas. Standard Positioning Service SA Off District: Region 1 - SE Michigan District Office Tank ID: 5

Database(s)

EDR ID Number EPA ID Number

SPEEDWAY #8825 (Continued)

Capacity: 3000 Removed from Ground Tank Status: Substance: Diesel Install Date: 05/01/1961 Remove Date: 01/26/1990 Not reported Tank Number: Not reported Tank Details Compartments: Tank Release Detection: Not reported Pipe Release Detection: Not reported Piping Material: Not reported Piping Type: Not reported Not reported Tank Construction: Not reported Impressed Device: Latitude: 43.00173 Longitude: -82.43996 SPEEDWAY #8825 Name: 2621 PINE GROVE AVE Address: City,State,Zip: PORT HURON 48060-2870 Facility Type: ACTIVE Facility ID: 00011591 SPEEDWAY LLC **Owner Name:** Owner Address: PO BOX 1500 Owner City: SPRINGFIELD Owner State: OH Owner Zip: 45501 **Owner Contact:** Not reported **Owner Phone:** 9378643000 Contact: Eric Swaisgood (937) 863-6513 Contact Phone: 02/25/2009 Date of Collection: Accuracy: 40 Horizontal Datum: NAD83 Accuracy Value Unit: FEET STATE OF MICHIGAN Source: POINT Point Line Area: Plant Entrance (Freight) Desc Category: Method of Collection: GPS Code Meas. Standard Positioning Service SA Off Region 1 - SE Michigan District Office District: Tank ID: 4 8000 Capacity: Tank Status: Removed from Ground Substance: Gasoline Install Date: 05/01/1961 01/26/1990 Remove Date: Tank Number: Not reported Tank Details Compartments: Not reported Tank Release Detection: Not reported Pipe Release Detection: Not reported Piping Material: Not reported Not reported Piping Type: Tank Construction: Not reported Not reported Impressed Device: Latitude: 43.00173 Longitude: -82.43996

Name:

SPEEDWAY #8825

Database(s)

EDR ID Number EPA ID Number

U003322248

SPEEDWAY #8825 (Continued)

Address: City,State,Zip: Facility Type: Facility ID: **Owner Name:** Owner Address: Owner City: **Owner State:** Owner Zip: **Owner Contact:** Owner Phone: Contact: Contact Phone: Date of Collection: Accuracy: Horizontal Datum: Accuracy Value Unit: Source: Point Line Area: Desc Category: Method of Collection: District: Tank ID: Capacity: Tank Status: Substance: Install Date: Remove Date: Tank Number: Tank Details Compartments: Tank Release Detection: Pipe Release Detection: **Piping Material:** Piping Type: Tank Construction: Impressed Device: Latitude: Longitude: Name: Address: City,State,Zip: Facility Type: Facility ID: Owner Name: Owner Address: Owner City: Owner State: Owner Zip: Owner Contact: **Owner Phone:** Contact: Contact Phone: Date of Collection:

Accuracy:

Horizontal Datum:

Accuracy Value Unit:

2621 PINE GROVE AVE PORT HURON 48060-2870 ACTIVE 00011591 SPEEDWAY LLC **PO BOX 1500** SPRINGFIELD OH 45501 Not reported 9378643000 Eric Swaisgood (937) 863-6513 02/25/2009 40 NAD83 FEET STATE OF MICHIGAN POINT Plant Entrance (Freight) GPS Code Meas. Standard Positioning Service SA Off Region 1 - SE Michigan District Office 3 12000 Removed from Ground Gasoline 05/01/1982 01/26/1990 Not reported 43.00173 -82.43996 SPEEDWAY #8825 2621 PINE GROVE AVE PORT HURON 48060-2870 ACTIVE 00011591 SPEEDWAY LLC PO BOX 1500 SPRINGFIELD OH 45501 Not reported 9378643000 Eric Swaisgood (937) 863-6513 02/25/2009 40 NAD83 FEET

Database(s)

EDR ID Number EPA ID Number

SPEEDWAY #8825 (Continued)

U003322248

STATE OF MICHIGAN Source: Point Line Area: POINT Desc Category: Plant Entrance (Freight) Method of Collection: GPS Code Meas. Standard Positioning Service SA Off District: Region 1 - SE Michigan District Office Tank ID: 2 6000 Capacity: Tank Status: Removed from Ground Substance: Gasoline 05/01/1961 Install Date: 01/26/1990 Remove Date: Tank Number: Not reported Tank Details Compartments: Not reported Tank Release Detection: Not reported Pipe Release Detection: Not reported Not reported **Piping Material:** Piping Type: Not reported Tank Construction: Not reported Impressed Device: Not reported Latitude: 43.00173 Longitude: -82.43996 Name: SPEEDWAY #8825 Address: 2621 PINE GROVE AVE City,State,Zip: PORT HURON 48060-2870 Facility Type: ACTIVE Facility ID: 00011591 **Owner Name:** SPEEDWAY LLC Owner Address: PO BOX 1500 Owner City: SPRINGFIELD Owner State: OH Owner Zip: 45501 **Owner Contact:** Not reported **Owner Phone:** 9378643000 Eric Swaisgood Contact: Contact Phone: (937) 863-6513 Date of Collection: 02/25/2009 Accuracy: 40 NAD83 Horizontal Datum: Accuracy Value Unit: FEET STATE OF MICHIGAN Source: Point Line Area: POINT Desc Category: Plant Entrance (Freight) GPS Code Meas. Standard Positioning Service SA Off Method of Collection: Region 1 - SE Michigan District Office District: Tank ID: 13 Capacity: 4000 Tank Status: Currently In Use Substance: Diesel Install Date: 01/01/1988 Remove Date: Not reported Tank Number: Not reported Not reported Tank Details Compartments: Tank Release Detection: Not reported Pipe Release Detection: Not reported Piping Material: Not reported Piping Type: Not reported

Database(s)

EDR ID Number EPA ID Number

SPEEDWAY #8825 (Continued)

Tank Construction: Not reported Not reported Impressed Device: 43.00173 Latitude: Longitude: -82.43996 SPEEDWAY #8825 Name: Address: 2621 PINE GROVE AVE City,State,Zip: PORT HURON 48060-2870 Facility Type: ACTIVE Facility ID: 00011591 SPEEDWAY LLC **Owner Name:** Owner Address: PO BOX 1500 SPRINGFIELD Owner City: **Owner State:** ОН Owner Zip: 45501 **Owner Contact:** Not reported **Owner Phone:** 9378643000 Eric Swaisgood Contact: Contact Phone: (937) 863-6513 02/25/2009 Date of Collection: 40 Accuracy: NAD83 Horizontal Datum: Accuracy Value Unit: FEET STATE OF MICHIGAN Source: POINT Point Line Area: Plant Entrance (Freight) Desc Category: Method of Collection: GPS Code Meas. Standard Positioning Service SA Off District: Region 1 - SE Michigan District Office Tank ID: 12 Capacity: 4000 Tank Status: Currently In Use Substance: Kerosene Install Date: 04/01/1988 Remove Date: Not reported Not reported Tank Number: Tank Details Compartments: Not reported Tank Release Detection: Not reported Pipe Release Detection: Not reported **Piping Material:** Not reported Piping Type: Not reported Tank Construction: Not reported Impressed Device: Not reported Latitude: 43.00173 -82.43996 Longitude:

U003322248

<u>Click this hyperlink</u> while viewing on your computer to access 3 additional MI_UST: record(s) in the EDR Site Report.

Name: Address: City,State,Zip: Facility Type: Facility ID: Owner Name: Owner Address: Owner City: Owner State: SPEEDWAY #8825 2621 PINE GROVE AVE PORT HURON 48060-2870 ACTIVE 00011591 SPEEDWAY LLC PO BOX 1500 SPRINGFIELD OH

Database(s)

EDR ID Number EPA ID Number

SPEEDWAY #8825 (Continued)

PEEDWAY #8825 (Continued)	
Owner Zip:	45501
Owner Contact:	Not reported
Owner Phone:	9378643000
Contact:	Eric Swaisgood
Contact Phone:	(937) 863-6513
Date of Collection:	02/25/2009
Accuracy:	40
Horizontal Datum:	NAD83
Accuracy Value Unit:	FEET
Source:	STATE OF MICHIGAN
Point Line Area:	POINT
Desc Category:	Plant Entrance (Freight)
Method of Collection:	GPS Code Meas. Standard Positioning Service SA Off
District:	Region 1 - SE Michigan District Office
Tank ID:	11
Capacity:	8000
Tank Status:	Currently In Use
Substance:	Diesel
Install Date:	01/01/1988
Remove Date:	Not reported
Tank Number:	Not reported
Tank Details Compartments:	Not reported
Tank Release Detection:	Not reported
Pipe Release Detection:	Not reported
Piping Material:	Not reported
Piping Type:	Not reported
Tank Construction:	Not reported
Impressed Device:	Not reported
Latitude:	43.00173
Longitude:	-82.43996
Longitude.	-82.43990
FINANCIAL ASSURANCE 3:	
Name:	SPEEDWAY #8825
Address:	2621 PINE GROVE AVE
City,State,Zip:	PORT HURON, MI 48060-2870
Facility ID:	00011591
Exempt:	No
Expiration Date:	12/18/2021
Bond Rating Tests:	Not reported
Commerical Insurance:	CHECKED
Guarantee:	Not reported
Letter of Credit:	Not reported
Risk Retention Group:	Not reported
Self Insurance:	Not reported
State Funds:	Not reported
Surety Bond:	Not reported
Trust Funds:	Not reported
Year:	2021
WDS:	
Name:	SPEEDWAY LLC
Address:	2621 PINE GROVE AVE
City,State,Zip:	PORT HURON, MI 48060
Site Id:	MI000008177
WMD Id:	390117
Site Specific Name:	SPEEDWAY 8825

Database(s)

EDR ID Number EPA ID Number

	Mailin Mailin	Y #8825 (Continued g Address: g City/State/Zip: g County:	PO BOX 1500 45501 Not reported		U003322248
l38 NW < 1/8 0.008 mi.	2621 PINE	IROLEUM INC GROVE AVE ON, MI 48060		EDR Hist Au	uto 1021617947 N/A
44 ft.	Site 2 of 5 i	n cluster l			
Relative: Lower	EDR Hist	t Auto			
Actual: 600 ft.	Year: 1969 1970 1987 1988 1989 1991 1992 1993 1994 1995 1996 1997 1998 1999 2000 2001 2002 2003 2004 2005 2006 2007 2008 2009 2010 2011 2012 2013 2014	Name: KITCHIN OIL CO* KITCHIN OIL CO* PORT HURON TC PORT HURON TC PORT HURON TC TOTAL PETROLE TOTAL PETR	TTAL TTAL UM INC UM INC <th>Type: Toys And Hobby Goods And Supplies Gasoline Service Stations Gasoline Service Stations Gasoline Service Stations, NEC Gasoline Service Stations, NEC</th> <th></th>	Type: Toys And Hobby Goods And Supplies Gasoline Service Stations Gasoline Service Stations Gasoline Service Stations, NEC Gasoline Service Stations, NEC	
139	SPEEDWA			RCRA-VS0	QG 1004722092

l39 NW < 1/8 0.008 mi.	SPEEDWAY LLC 2621 PINE GROVE AVE PORT HURON, MI 48060		RCRA-VSQG	1004722092 MI0000008177
44 ft.	Site 3 of 5 in cluster I			
Relative: Lower Actual:	RCRA-VSQG: Date Form Received by Agency: Handler Name:	SPEEDWAY LLC	20120705	
600 ft.	Handler Address: Handler City,State,Zip: EPA ID:		2621 PINE GROVE AVE PORT HURON, MI 48060 MI0000008177	

EDR ID Number Database(s) **EPA ID Number**

1004722092

SPEEDWAY LLC (Continued)

Contact Name: Contact Address: Contact City,State,Zip: Contact Telephone: Contact Fax: Contact Email: Contact Title: EPA Region: 05 Land Type: Federal Waste Generator Description: Non-Notifier: **Biennial Report Cycle:** Accessibility: Active Site Indicator: State District Owner: State District: Mailing Address: Mailing City, State, Zip: Owner Name: Owner Type: **Operator Name:** Operator Type: Short-Term Generator Activity: No Importer Activity: No Mixed Waste Generator: No Transporter Activity: No Transfer Facility Activity: No Recycler Activity with Storage: No Small Quantity On-Site Burner Exemption: No Smelting Melting and Refining Furnace Exemption: No Underground Injection Control: No Off-Site Waste Receipt: No Universal Waste Indicator: No Universal Waste Destination Facility: No Federal Universal Waste: No Active Site Fed-Reg Treatment Storage and Disposal Facility: Active Site Converter Treatment storage and Disposal Facility: Active Site State-Reg Treatment Storage and Disposal Facility: Active Site State-Reg Handler: Federal Facility Indicator: Hazardous Secondary Material Indicator: NN Sub-Part K Indicator: Commercial TSD Indicator: No Treatment Storage and Disposal Type: 2018 GPRA Permit Baseline: 2018 GPRA Renewals Baseline: Permit Renewals Workload Universe: Permit Workload Universe: Permit Progress Universe: Post-Closure Workload Universe: Closure Workload Universe: 202 GPRA Corrective Action Baseline: No Corrective Action Workload Universe: No Subject to Corrective Action Universe: No Non-TSDFs Where RCRA CA has Been Imposed Universe: No TSDFs Potentially Subject to CA Under 3004 (u)/(v) Universe: No TSDFs Only Subject to CA under Discretionary Auth Universe: No

CHARLES A BESSE Not reported Not reported 937-863-6272 937-863-6078 CABESSE@SPEEDWAY.COM Not reported Private Conditionally Exempt Small Quantity Generator Not reported Not reported Not reported Handler Activities Not reported Not reported PO BOX 1500 SPRINGFIELD, OH 45501 SPEEDWAY LLC Private SPEEDWAY LLC Private Not reported Not reported Not reported Not reported Not reported Not reported Not on the Baseline Not on the Baseline Not reported Not reported Not reported Not reported Not reported

Database(s)

EDR ID Number EPA ID Number

SPEEDWAY LLC (Continued)

Corrective Action Priority Ranking: Environmental Control Indicator:	No NCAPS ranking No
Institutional Control Indicator:	No
Human Exposure Controls Indicator:	N/A
Groundwater Controls Indicator:	N/A
Operating TSDF Universe:	Not reported
Full Enforcement Universe:	Not reported
Significant Non-Complier Universe:	No
Unaddressed Significant Non-Complier Universe:	No
Addressed Significant Non-Complier Universe:	No
Significant Non-Complier With a Compliance Schedule Universe:	No
Financial Assurance Required:	Not reported
Handler Date of Last Change:	20120706
Recognized Trader-Importer:	No
Recognized Trader-Exporter:	No
Importer of Spent Lead Acid Batteries:	No
Exporter of Spent Lead Acid Batteries:	No
Recycler Activity Without Storage:	Not reported
Manifest Broker:	Not reported
Sub-Part P Indicator:	No

Hazardous Waste Summary: Waste Code: Waste Description:

D001 IGNITABLE WASTE

Handler - Owner Operator: Owner/Operator Indicator: Owner/Operator Name: Legal Status: Date Became Current: Date Ended Current: Owner/Operator Address: Owner/Operator Telephone: Owner/Operator Telephone Ext: Owner/Operator Fax: Owner/Operator Email:

Owner/Operator Indicator: Owner/Operator Name: Legal Status: Date Became Current: Date Ended Current: Owner/Operator Address: Owner/Operator City,State,Zip: Owner/Operator Telephone: Owner/Operator Telephone Ext: Owner/Operator Fax: Owner/Operator Email:

Owner/Operator Indicator: Owner/Operator Name: Legal Status: Date Became Current: Date Ended Current: Operator SPEEDWAY LLC Private 19991206 Not reported Not reported Not reported Not reported Not reported Not reported Not reported

Owner SPEEDWAY SUPERAMERICA LLC Private 19991211 Not reported Not reported

Owner SPEEDWAY SUPERAMERICA LLC Private 19991211 Not reported

Database(s)

EDR ID Number EPA ID Number

1004722092

SPEEDWAY LLC (Continued)

Owner/Operator Address: Owner/Operator City,State,Zip: Owner/Operator Telephone: Owner/Operator Telephone Ext: Owner/Operator Fax: Owner/Operator Email:

Owner/Operator Indicator: Owner/Operator Name: Legal Status: Date Became Current: Date Ended Current: Owner/Operator Address: Owner/Operator City,State,Zip: Owner/Operator Telephone: Owner/Operator Telephone Ext: Owner/Operator Fax: Owner/Operator Email:

Owner/Operator Indicator: Owner/Operator Name: Legal Status: Date Became Current: Date Ended Current: Owner/Operator Address: Owner/Operator City,State,Zip: Owner/Operator Telephone: Owner/Operator Telephone Ext: Owner/Operator Fax: Owner/Operator Email:

Owner/Operator Indicator: Owner/Operator Name: Legal Status: Date Became Current: Date Ended Current: Owner/Operator Address: Owner/Operator City,State,Zip: Owner/Operator Telephone: Owner/Operator Telephone Ext: Owner/Operator Fax: Owner/Operator Email:

Historic Generators:

Not reported Not reported Not reported Not reported Not reported Not reported

Operator SPEEDWAY SUPERAMERICA LLC Private 19991211 Not reported Not reported

Operator SPEEDWAY SUPERAMERICA LLC Private 19991211 Not reported Not reported

Owner SPEEDWAY LLC Private 19991206 Not reported Not reported

Receive Date:		19930927
Handler Name:	SPEEDWAY SUPERAMER	RICA LLC
Federal Waste Generate	or Description:	Conditionally Exempt Small Quantity Generator
State District Owner:		Not reported
Large Quantity Handler	of Universal Waste:	No
Recognized Trader Impo	orter:	No
Recognized Trader Expo	orter:	No
Spent Lead Acid Battery	Importer:	No
Spent Lead Acid Battery	Exporter:	No
Current Record:		No
Non Storage Recycler A	ctivity:	Not reported
Electronic Manifest Brok	er:	Not reported

140

NW

< 1/8

62 ft.

Country:

District:

USA

Warren

SPEEDWAY LLC (Continued)

MAP FINDINGS

EDR ID Number Database(s) **EPA ID Number**

1004722092

Receive Date: 20050621 SPEEDWAY SUPERAMERICA LLC Handler Name: Federal Waste Generator Description: Conditionally Exempt Small Quantity Generator State District Owner: Not reported Large Quantity Handler of Universal Waste: No Recognized Trader Importer: No Recognized Trader Exporter: No Spent Lead Acid Battery Importer: No Spent Lead Acid Battery Exporter: No Current Record: No Non Storage Recycler Activity: Not reported Electronic Manifest Broker: Not reported Receive Date: 20120705 SPEEDWAY LLC Handler Name: Federal Waste Generator Description: Conditionally Exempt Small Quantity Generator State District Owner: Not reported Large Quantity Handler of Universal Waste: No Recognized Trader Importer: No Recognized Trader Exporter: No Spent Lead Acid Battery Importer: No Spent Lead Acid Battery Exporter: No Current Record: Yes Non Storage Recycler Activity: Not reported Electronic Manifest Broker: Not reported List of NAICS Codes and Descriptions: NAICS Code: 44711 NAICS Description: GASOLINE STATIONS WITH CONVENIENCE STORES Facility Has Received Notices of Violations: Violations: No Violations Found **Evaluation Action Summary:** No Evaluations Found Evaluations: SPEEDWAY #7721 **MI LUST** U003835597 2610 PINE GROVE AVE MI UST N/A PORT HURON, MI 48060 **MI INVENTORY MI AIRS** 0.012 mi. MI WDS Site 4 of 5 in cluster I **Relative:** LUST: Lower Name: SPEEDWAY #7721 Address: 2610 PINE GROVE AVE Actual: City,State,Zip: PORT HURON, MI 48060-600 ft. Facility ID: 00009624 Source: STATE OF MICHIGAN NO ACCELA OWNER FOUND Owner Name: Owner Address: UNKNOWN UNKNOWN, MI 00000-0000 Owner City, St, Zip: **Owner Contact:** Not reported Owner Phone: (616) 795-3364

Database(s)

EDR ID Number EPA ID Number

SPEEDWAY #7721 (Continued)

Site Name: Checker #7721 43.00412 Latitude: Longitude: -82.44112 Date of Collection: 01/11/2001 Method of Collection: Address Matching-House Number Accuracy: 100 Accuracy Value Unit: FEET NAD83 Horizontal Data: Point Line Area: POINT Desc Category: Plant Entrance (Freight) Regulatory Program: Not reported Not reported **Risk Condition:** Not reported Project Manager: Senate District: Not reported House District: Not reported US Congressional District: Not reported C-0923-89 Leak Number: Release Date: 11/18/1989 Substance Released: Not reported **Release Status:** Closed Release Closed Date: 10/29/1996 UST: SPEEDWAY #7721 Name: 2610 PINE GROVE AVE Address: City,State,Zip: PORT HURON 48060-2871 Facility Type: CLOSED Facility ID: 00009624 Owner Name: SPEEDWAY LLC PO BOX 1500 **Owner Address:** Owner City: SPRINGFIELD **Owner State:** OH Owner Zip: 45501 **Owner Contact:** Not reported Owner Phone: 9378643000 John M. Helms Contact: Contact Phone: (937) 863-3000 Date of Collection: 01/11/2001 Accuracy: 100 NAD83 Horizontal Datum: Accuracy Value Unit: FEET Source: STATE OF MICHIGAN Point Line Area: POINT Desc Category: Plant Entrance (Freight) Method of Collection: Address Matching-House Number Region 1 - SE Michigan District Office District: Tank ID: 8 4000 Capacity: Removed from Ground Tank Status: Substance: Gasoline Install Date: 09/17/1991 Remove Date: 05/09/2003 Tank Number: Not reported Tank Details Compartments: Not reported Tank Release Detection: Not reported Pipe Release Detection: Not reported **Piping Material:** Not reported

Not reported Not reported Database(s)

EDR ID Number EPA ID Number

SPEEDWAY #7721 (Continued)

Piping Type: Tank Construction: Impressed Device: Latitude: Longitude: Name: Address: City,State,Zip: Facility Type: Facility ID: **Owner Name:** Owner Address: Owner City: Owner State: Owner Zip: **Owner Contact:** Owner Phone: Contact: Contact Phone: Date of Collection: Accuracy: Horizontal Datum: Accuracy Value Unit: Source: Point Line Area: Desc Category: Method of Collection: District: Tank ID: Capacity: Tank Status: Substance: Install Date: Remove Date: Tank Number: Tank Details Compartments: Tank Release Detection: Pipe Release Detection: **Piping Material:** Piping Type: Tank Construction: Impressed Device: Latitude: Longitude: Name: Address: City,State,Zip: Facility Type: Facility ID: **Owner Name:** Owner Address: Owner City: **Owner State:** Owner Zip:

Owner Contact:

Not reported 43.00412 -82.44112 SPEEDWAY #7721 2610 PINE GROVE AVE PORT HURON 48060-2871 CLOSED 00009624 SPEEDWAY LLC PO BOX 1500 SPRINGFIELD OH 45501 Not reported 9378643000 John M. Helms (937) 863-3000 01/11/2001 100 NAD83 FEET STATE OF MICHIGAN POINT Plant Entrance (Freight) Address Matching-House Number Region 1 - SE Michigan District Office 7 12000 Removed from Ground Gasoline 09/17/1991 05/09/2003 Not reported 43.00412 -82.44112 SPEEDWAY #7721 2610 PINE GROVE AVE PORT HURON 48060-2871 CLOSED 00009624 SPEEDWAY LLC PO BOX 1500 SPRINGFIELD OH 45501 Not reported

Database(s)

EDR ID Number EPA ID Number

SPEEDWAY #7721 (Continued)

Owner Phone: Contact: Contact Phone: Date of Collection: Accuracy: Horizontal Datum: Accuracy Value Unit: Source: Point Line Area: Desc Category: Method of Collection: District: Tank ID: Capacity: Tank Status: Substance: Install Date: Remove Date: Tank Number: Tank Details Compartments: Tank Release Detection: Pipe Release Detection: **Piping Material:** Piping Type: Tank Construction: Impressed Device: Latitude: Longitude: Name: Address: City,State,Zip: Facility Type: Facility ID: Owner Name: Owner Address: Owner City: **Owner State:** Owner Zip: **Owner Contact:** Owner Phone: Contact: Contact Phone: Date of Collection: Accuracy: Horizontal Datum: Accuracy Value Unit: Source: Point Line Area: Desc Category: Method of Collection: District: Tank ID: Capacity: Tank Status: Substance: Install Date:

9378643000 John M. Helms (937) 863-3000 01/11/2001 100 NAD83 FEET STATE OF MICHIGAN POINT Plant Entrance (Freight) Address Matching-House Number Region 1 - SE Michigan District Office 6 12000 Removed from Ground Gasoline 09/17/1991 05/09/2003 Not reported 43.00412 -82.44112 SPEEDWAY #7721 2610 PINE GROVE AVE PORT HURON 48060-2871 CLOSED 00009624 SPEEDWAY LLC PO BOX 1500 SPRINGFIELD OH 45501 Not reported 9378643000 John M. Helms (937) 863-3000 01/11/2001 100 NAD83 FEET STATE OF MICHIGAN POINT Plant Entrance (Freight) Address Matching-House Number Region 1 - SE Michigan District Office 5 12000 Removed from Ground Gasoline 09/17/1991

Database(s)

EDR ID Number **EPA ID Number**

SPEEDWAY #7721 (Continued)

Remove Date: 05/09/2003 Not reported Tank Number: Tank Details Compartments: Not reported Tank Release Detection: Not reported Pipe Release Detection: Not reported Piping Material: Not reported Not reported Piping Type: Tank Construction: Not reported Impressed Device: Not reported Latitude: 43.00412 Longitude: -82.44112 SPEEDWAY #7721 Name: Address: 2610 PINE GROVE AVE City,State,Zip: PORT HURON 48060-2871 Facility Type: CLOSED Facility ID: 00009624 SPEEDWAY LLC **Owner Name:** Owner Address: PO BOX 1500 SPRINGFIELD Owner City: Owner State: OH Owner Zip: 45501 **Owner Contact:** Not reported 9378643000 Owner Phone: John M. Helms Contact: Contact Phone: (937) 863-3000 Date of Collection: 01/11/2001 Accuracy: 100 Horizontal Datum: NAD83 FEET Accuracy Value Unit: STATE OF MICHIGAN Source: Point Line Area: POINT Desc Category: Plant Entrance (Freight) Method of Collection: District: Tank ID: 4 Capacity: 8000 Tank Status: Substance: Diesel 09/17/1991 Install Date: Remove Date: 05/09/2003 Not reported Tank Number: Tank Details Compartments: Not reported Not reported Tank Release Detection: Not reported Pipe Release Detection: Piping Material: Not reported Piping Type: Not reported Tank Construction: Not reported Impressed Device: Not reported Latitude: 43.00412 Longitude: -82.44112 Name:

Address: City,State,Zip: Facility Type: Facility ID:

Address Matching-House Number Region 1 - SE Michigan District Office Removed from Ground SPEEDWAY #7721 2610 PINE GROVE AVE PORT HURON 48060-2871 CLOSED

00009624

Database(s)

EDR ID Number EPA ID Number

SPEEDWAY #7721 (Continued)

Owner Name: Owner Address: Owner City: Owner State: Owner Zip: **Owner Contact:** Owner Phone: Contact: Contact Phone: Date of Collection: Accuracy: Horizontal Datum: Accuracy Value Unit: Source: Point Line Area: Desc Category: Method of Collection: District: Tank ID: Capacity: Tank Status: Substance: Install Date: Remove Date: Tank Number: Tank Details Compartments: Tank Release Detection: Pipe Release Detection: Piping Material: Piping Type: Tank Construction: Impressed Device: Latitude: Longitude: Name: Address: City,State,Zip: Facility Type: Facility ID: **Owner Name:** Owner Address: Owner City: **Owner State:** Owner Zip: Owner Contact: Owner Phone: Contact: Contact Phone: Date of Collection: Accuracy: Horizontal Datum: Accuracy Value Unit: Source: Point Line Area: Desc Category:

Method of Collection:

SPEEDWAY LLC PO BOX 1500 SPRINGFIELD ОН 45501 Not reported 9378643000 John M. Helms (937) 863-3000 01/11/2001 100 NAD83 FEET STATE OF MICHIGAN POINT Plant Entrance (Freight) Address Matching-House Number Region 1 - SE Michigan District Office 3 10000 Removed from Ground Gasoline 04/18/1973 09/06/1991 Not reported 43.00412 -82.44112 SPEEDWAY #7721 2610 PINE GROVE AVE PORT HURON 48060-2871 CLOSED 00009624 SPEEDWAY LLC PO BOX 1500 SPRINGFIELD OH 45501 Not reported 9378643000 John M. Helms (937) 863-3000 01/11/2001 100 NAD83 FEET STATE OF MICHIGAN POINT Plant Entrance (Freight) Address Matching-House Number

Database(s)

EDR ID Number EPA ID Number

SPEEDWAY #7721 (Continued)

Tank Details Compartments:

Tank Release Detection:

Pipe Release Detection:

District:

Tank ID:

Capacity:

Tank Status:

Substance:

Install Date:

Remove Date: Tank Number:

Piping Material:

Impressed Device:

Piping Type: Tank Construction:

Latitude:

Name:

Address: City,State,Zip:

Facility Type:

Owner Name:

Owner City:

Owner Zip:

Contact: Contact Phone:

Accuracy

Source:

District:

Tank ID:

Capacity:

Tank Status: Substance:

Install Date: Remove Date:

Tank Number:

Piping Type:

Latitude:

Longitude:

Tank Construction:

Impressed Device:

Tank Details Compartments:

Tank Release Detection:

Pipe Release Detection: Piping Material:

Owner State:

Owner Contact:

Date of Collection:

Horizontal Datum: Accuracy Value Unit:

Point Line Area:

Desc Category: Method of Collection:

Owner Phone:

Owner Address:

Facility ID:

Longitude:

Region 1 - SE Michigan District Office 2 10000 Removed from Ground Gasoline 04/18/1973 09/06/1991 Not reported 43.00412 -82.44112 SPEEDWAY #7721 2610 PINE GROVE AVE PORT HURON 48060-2871 CLOSED 00009624 SPEEDWAY LLC PO BOX 1500 SPRINGFIELD OH 45501 Not reported 9378643000 John M. Helms (937) 863-3000 01/11/2001 100 NAD83 FEET STATE OF MICHIGAN POINT Plant Entrance (Freight) Address Matching-House Number Region 1 - SE Michigan District Office 1 10000 Removed from Ground Gasoline 04/18/1973 09/06/1991 Not reported 43.00412 -82.44112

Database(s)

EDR ID Number EPA ID Number

SPEEDWAY #7721 (Continued)

INVENTORY:

Name:	SPEEDWAY #7721
Address:	2610 PINE GROVE AVE
City,State,Zip:	PORT HURON, MI 48060
Township:	Not reported
District:	Warren
Data Source:	Risks Controlled
Location ID:	77758
Lust Name:	Not reported
Regulatory Progra	alant 3
Release Status:	Closed
Project Manager:	Owens, Paul
Latitude:	43.0018947
Longitude:	-82.43966142

AIRS:

AINO.		
Name:	EMRO MARKETING COMPANY	
Address:	2610 PINE GROVE AVENUE	
City,State,Zip:	PORT HURON, MI 48060	
State Registration Number:	N3551	
Naics Code:	Not reported	
Contact Email:	Not reported	
Contact Name:	RAYMOND SCHULZ	
Contact Phone:	3172437500	
Contact Address:	P.O. BOX 41220	
Contact City,St,Zip:	INDIANAPOLIS, IN 46241	
Permit Number:	453-92	
Date Received:	04/29/1992	
Application Reason:	SOIL VENTING SYSTEM REMEDIATION	
Record Type:	Not reported	
State County FIPS:	Not reported	
Facility Category:	Not reported	
SIC Primary:	Not reported	
Tribal Code:	Not reported	
Facility Status Code:	Not reported	
Facility Status:	Active	
Supplemental Location Text:	SSA #7721	
Business Name:	Not reported	
Principal Product:	Not reported	
Principal Product Description:	Not reported	
UTM Zone (Geo Coordinates Univer	sal Transverse Mercator System):	Not reported
UTM Horizontal Coord:	Not reported	
UTM Vertical Coord:	Not reported	
Mailing Name:	Not reported	
Mailing Contact Person:	Not reported	
Mailing Street:	Not reported	
Mailing City:	Not reported	
Mailing State:	Not reported	
Mailing Zip:	Not reported	
Mailing Zip 4 Extension:	Not reported	
Compliance Person:	Not reported	
Compliance Area Code:	Not reported	
Compliance Phone Number:	Not reported	
Emission Inventory Contact Person:	•	
EI Contact Area Code:	Not reported	
EI Contact Phone Number:	Not reported	

Database(s)

EDR ID Number EPA ID Number

	SPEEDWAY #7721 (Continued) Permit Contact Person: Permit Contact Person Area (Permit Contact Person Phone Federal Employer Id Number # Of Employees: Reporting Year: Date Record Was Created: WDS: Name: Address: City,State,Zip: Site Id: WMD Id: Site Specific Name: Mailing Address: Mailing City/State/Zip: Mailing County:	e Number: Not reported		U003835597
41 NW < 1/8 0.012 mi. 62 ft. Relative: Lower Actual: 600 ft.	MARATHON OIL 2610 PINE GROVE AVE PORT HURON, MI 48060 Site 5 of 5 in cluster I EDR Hist Auto Year: Name: 1987 MARATHON OIL 1988 MARATHON OIL 1989 MARATHON OIL 1990 MARATHON OIL 1992 MARATHON OIL	Type: Gasoline Service Stations Gasoline Service Stations Gasoline Service Stations Gasoline Service Stations Gasoline Service Stations	EDR Hist Auto	1020956458 N/A
42 NNW < 1/8 0.043 mi. 227 ft.	BLUE WATER TRANSIT 1520 HANCOCK ST PORT HURON, MI 48060		MI AST	A100427344 N/A
Relative: Lower Actual: 600 ft.	AST: Name: Address: City: Zip: Facility ID: Owner Name: Owner Address: Owner City,St,Zip: District: Date of Collection: Accuracy: Source: Point Line Area: Description Category: Method of Collection:	BLUE WATER TRANSIT 1520 HANCOCK ST PORT HURON 48060-2829 93084038 BLUE WATER TRANSIT 2021 LAPEER PORT HURON, MI 48060 2 Not reported Not reported		

Database(s)

EDR ID Number EPA ID Number

	BLUE WATER TRANSIT (Cont	inued)		A100427344
	Horizontal Datum: Latitude: Longitude:	Not reported Not reported Not reported		
	Tank Id: Tank Status: Capacity (in gallons): Installation Date: Substance Stored: Removed/Closed Date:	ATK-139332-15 Currently In Use 15000 02/18/2014 CNG Not reported		
J43 SW < 1/8 0.061 mi. 321 ft.	MARINA 1913 RIVERSIDE DR PORT HURON, MI 48060 Site 1 of 2 in cluster J		MI AST	A100318355 N/A
Relative:	AST:			
Higher	Name:	MARINA		
Actual:	Address:	1913 RIVERSIDE DR		
604 ft.	City: Zip:	PORT HURON 48060-3250		
	Facility ID:	91084842		
	Owner Name:	MITCH'S LANDING		
	Owner Address:	44783 MORLEY DR		
	Owner City,St,Zip:	CLINTON TOWNSHIP, MI 48036		
	District:	2		
	Date of Collection:	01/25/2012		
	Accuracy: Source:	10 METERS STATE OF MICHIGAN		
	Point Line Area:	POINT		
	Description Category:	Not reported		
	Method of Collection:	GPS Code Meas. Standard Positioning Service SA Off		
	Horizontal Datum:	NAD83		
	Latitude:	42.9941207		
	Longitude:	-82.443514		
	Tank Id:	ATK-123524-15		
	Tank Status:	Currently In Use		
	Capacity (in gallons):	6000		
	Installation Date:	10/22/2007		
	Substance Stored:	Not reported		
	Removed/Closed Date:	Not reported		
J44 SW < 1/8 0.061 mi.	MITCH'S LANDING 1913 RIVERSIDE DR PORT HURON, MI 48060		MI UST	U003319397 N/A
321 ft.	Site 2 of 2 in cluster J			

Relative: UST: Higher Name: MITCH'S LANDING 1913 RIVERSIDE DR Address: Actual: City,State,Zip: Facility Type: PORT HURON 48060-3250 604 ft. CLOSED Facility ID: 00000878

Database(s)

EDR ID Number EPA ID Number

U003319397

MITCH'S LANDING (Continued)

Owner Name: Owner Address: Owner City: Owner State: Owner Zip: **Owner Contact:** Owner Phone: Contact: Contact Phone: Date of Collection: Accuracy: Horizontal Datum: Accuracy Value Unit: Source: Point Line Area: Desc Category: Method of Collection: District: Tank ID: Capacity: Tank Status: Substance: Install Date: Remove Date: Tank Number: Tank Details Compartments: Tank Release Detection: Pipe Release Detection: Piping Material: Piping Type: Tank Construction: Impressed Device: Latitude: Longitude:

MITCH'S LANDING 44783 MORLEY DR **CLINTON TOWNSHIP** MI 48036 Not reported 8109878010 **Tony Mitcheal** (810) 987-8010 07/07/2008 40 NAD83 FEET STATE OF MICHIGAN POINT Plant Entrance (Freight) GPS Code Meas. Standard Positioning Service SA Off Region 1 - SE Michigan District Office 1 10000 Removed from Ground Gasoline,Kerosene 04/03/1976 10/11/2012 Not reported Yes 42.99418 -82.44359

K45 CLARK OIL #635 SSE 1918 PINE GROVE AVENUE < 1/8</td> PORT HURON (CITY OF), MI 48060 0.072 mi. 0.072 mi.

Site 1 of 6 in cluster K

Relative: Lower Actual: 597 ft.

379 ft.

AUL: Name: Address: City,State,Zip: Status: Site Name: Property: Land Use Restriction Type: Program Type: Program Support Assigned User: Program Support Assigned Date: Legal Description Of Property: Based On The Deg Ref #: MDEQ Reference Number: Property Or Description Restricted Area: Lead Division: File Name Of Hyperlinked Legal Doc:

MI AUL S120847541 N/A

CLARK OIL #635 1918 PINE GROVE AVENUE PORT HURON (CITY OF), MI 48060 Pending Not reported Off-Site NAI Part 213 Not reported Not reported Not reported 13121317002 NAI-RRD-213-17-002 Not reported RRD Not reported

MAP FINDINGS

Database(s)

EDR ID Number EPA ID Number

	CLARK OIL #635 (Continued)				S120847541
	Mapped Polygons Area In Acres:	Not reported			
	Mapped Polygons Area In Square Miles:	Not reported			
	Date Data Entry Started:		Not reported Not reported Not reported		
	Date Data Entry Finished:				
	Individual Or Staff Assoc With The Mapp	ing:			
	Program Used To Map Restricted Features: Date Legal Paperwork Stamped/Filed/Register Of Deeds		Not reported		
			Not reported		
	Commercial I Land Use Restriction:		0		
	Commercial li Land Use Restriction:		0		
	Commercial lii Land Use Restriction:		0		
	Commercial Iv Land Use Restriction:		0		
	Industrial Land Use Restriction:		0		
	Residential Land Use Restriction:		0		
	Recreational Land Use Restriction:		0		
	Multiple Land-Use Restrictions:		0		
	Site Specific Restrictions:		0		
	Groundwater Consumption Restrictions:		0		
	Groundwater Contact Restrictions:		0		
	Special Well Construction Requirements	:	0		
	Special Building Restrictions:		0		
	Excavation And Soil Movement Restrictions: Soil Movement Requirements: There Is A Restriction On All Construction: Monitoring Well Protected, No Tampering Or Removal:		0		
			0		
			0		
			0		
	There Is An Exposure Barrier In Place:		0		
	There Is A Health And Safety Plan:		0		
	There Is A Permanent Marker On The Si	te:	0		
	Comment:	20170612 - Refe	erence number was requeste	d by Adam Richmoi	nd of ARCADIS
		- Nick Ekel			
	Map Comments:	Not reported			
K46	CLARK RETAIL ENTERPRISES INC			EDR Hist Auto	1022150564
SSE	1912 PINE GROVE AVE				N/A
< 1/8	PORT HURON, MI 48060				
0.077 mi.					
405 ft.	Site 2 of 6 in cluster K				
Relative: Lower	EDR Hist Auto				
Actual:	Year: Name:	٦	Гуре:		
597 ft.	1991 CLARK OIL & REFINING CORP	. (Gasoline Service Stations		

Lower		
Actual:	Year:	Name:
597 ft.	1991	CLARK OIL & REFINING CORP
	1992	CLARK OIL & REFINING CORP
	1993	CLARK OIL & REFINING CORP
	1994	CLARK OIL & REFINING CORP
	1995	CLARK REFINING & MARKETING
	1996	CLARK REFINING & MARKETING
	1997	CLARK REFINING & MARKETING
	1998	CLARK REFINING & MARKETING
	1999	CLARK REFINING & MARKETING
	2000	PREMCOR REFINING GROUP INC
	2001	CLARK RETAIL ENTERPRISES INC
	2002	CLARK RETAIL ENTERPRISES INC
	2003	CLARK RETAIL ENTERPRISES INC
	2004	CLARK RETAIL ENTERPRISES INC
	2005	CLARK RETAIL ENTERPRISES INC
	2005	LILLYS GAS STATIONS
	2006	CLARK RETAIL ENTERPRISES INC

2000	
2006	CLARK RETAIL ENTERPRISES INC
2007	CLARK BRANDS LLC

Gasoline Service Stations Gasoline Service Stations **Gasoline Service Stations Gasoline Service Stations Gasoline Service Stations** Gasoline Service Stations **Gasoline Service Stations** Gasoline Service Stations Gasoline Service Stations **Gasoline Service Stations** Gasoline Service Stations **Gasoline Service Stations Gasoline Service Stations** Gasoline Service Stations Gasoline Service Stations **Gasoline Service Stations Gasoline Service Stations Gasoline Service Stations**

K47

SSE

< 1/8 0.077 MAP FINDINGS

Gasoline Service Stations Gasoline Service Stations Gasoline Service Stations **Gasoline Service Stations Gasoline Service Stations** Gasoline Service Stations **Gasoline Service Stations Gasoline Service Stations**

Database(s)

EDR ID Number **EPA ID Number**

CLARK RETAIL ENTERPRISES INC (Continued)

2008	CLARK BRANDS LLC
2009	CLARK BRANDS LLC
2010	WHITE RITA
2010	LILLYS GAS STATIONS
2011	WHITE RITA
2011	LILLYS GAS STATIONS
2012	LILLYS GAS STATIONS
2012	WHITE RITA
2013	LILLYS GAS STATIONS
2013	WHITE RITA
2014	WHITE RITA
2014	LILLYS GAS STATIONS

CLARK STATION #635 (FORMER)

1912 PINE GROVE AVENUE

Date Submitted:

Date Completed:

Township:

Work Unit:

Comments:

Contact:

Organization:

Contact Type:

1022150564

MI BEA S108084363 N/A

< 1/8 0.077 mi.	PORT HURON (CITY OF), MI 48060		
405 ft.	Site 3 of 6 in cluster K		
Relative:	BEA:		
Lower	Name:	CLARK STATION #635 (FORMER)	
Actual:	Address:	1912 PINE GROVE AVENUE	
597 ft.	City,State,Zip:	PORT HURON (CITY OF), MI 48060	
	Secondary Address:	Not reported	
	BEA Number:	3237	
	District:	Southeast MI	
	Date Received:	07/27/2006	
	Submitter Name:	Admiral Petroleum	
	Petition Determination:	No Request	
	Petition Disclosure:	0	
	Category:	S	
	Determination 20107A:	No Request	
	Reviewer:	schlaufj	
	Division Assigned:	STD	
	Location ID:	Not reported	
	Submittal Type:	Not reported	
	Submittal Number:	Not reported	
	Approval Status:	Not reported	
	Workflow Status:	Not reported	

Not reported

Database(s)

EDR ID Number EPA ID Number

Res CLARKUNCAD (2016) CLARKUNCAD (2016) CLARKUNCAD (2016) PORT HURCON, MI 40000 PORT HURCON PORT HURCON POR	K48	CLARK OIL CO		RCRA-VSQ0	G 1000888111
 cha PORT HURON, MI 48060 PORT HURON, MI 48060 Stek 4 of is cluster K Kelativi Stek 4 of is cluster K CRA-VSOG: Date Form Received by Agency: Date form Received by Agency: CLARK OL CO Handler Address: CLARK OL CO Handler Chy, State Zp: PORT HURON, MI 48060 Contact Address: CLARK OL CO Contact Address: Contact Chy, State Zp: Contact Taice Tama: Contact Taice Tama:<th></th><th></th><th></th><th></th><th></th>					
 G.077 mi. Sike 4 of 6 in cluster K Relative: RCRA-VSGG: Lower Date from Received by Agency: 20021231 Actual: Sampa State 20021231 Handler Address: 1912 PINE GROVE AVE Contact Mane: CLARK OIL CO EPA ID: MID000199531 Contact Address: 1912 PINE GROVE AVE Contact ClassiaL20: PORT HURCON, MI 40600 Contact Fielphone: 734-669-6155 Contact Fielphone: 734-669-6155 Contact Ernal: Not reported Contact Classica: Not reported Contact Classica: Not reported Contact Classica: Not reported State District Owner: Not reported Maling Classica: Not Reported Maling Classica: Not Reported Contact Name: CLARK REFINING AND MARKETING Owner Type: Not Pervale Contact Name: Not Not Reported Contact Name: Not Not Not Reported Not Reported Name: Not Not Reported Contact Name: Not Not Not Not Not Not Not Not Not Not					
405 ft.Site / of in cluster KRelativeRCRA-VSOG:CoverDate Form Received by Agency:2021/231Actual:Handler Address:CLARK OLCOS97 ft.Handler City, State, Zip:PORT HURON, MI 406006 Handler City, State, Zip:PORT HURON, MI 406006 Contact City, State, Zip:PORT HURON, MI 406007 Contact Tea:Not reported7 Contact Tea:Not reported8 Contact Titie:Not reported8 Contact TrainNot reported9 Contact City, State, Zip:Not reported9 Contact City, State, Zip:Not reported9 Contact State, Zip:Not reported9 Contact State, Zip:Not reported9 Contact City, State, Zip:Not reported9 Contact City, State, Zip:Not reported9 Contact City, State, Zip:Not reported9				Eone	•
Lower bander Name: CLARK OLL CO soft Hander Advess: CLARK OLL CO or Soft Hander Advess: CLARK OLL CO or Soft Hander Advess: December Advess: PORT HURON, MI 48060 EPA ID: Contact Kane: CLARK OLL CO Contact Advess: December Advess: PORT HURON, MI 48060 EPA ID: Contact Advess: December Advess: PORT HURON, MI 48060 Contact City.State.Zpr: PORT HURON, MI 48060 Contact Fax: Contact Fax: Not reported Contact Fax: Not reported Contact Title: PORT HURON, MI 48060 Contact Title: Not reported Contact Title: Contact Fax: Not reported Contact Title: Contact Fax: Not reported Contact Title: Contact Title: Contact Title: Not reported Contact Title: Contact Title: Not reported Contact State District Owner: Not reported Contact Name: Conditionally Exempt Small Quantity Generator No-Notifier State District Owner: Not reported Mailing City.State.Zpr: Not reported Mailing Advess: Not reported Mailing Advess: Not reported Mailing City.State.Zpr: Not reported Mailing City.State.Zpr: Not reported Contact Name: Conditionally Exempt Small Quantity Generator No-Notifier Contact Name: Conditionally Exempt Small Quantity Generator Not reported Mailing Advess: Not reported Mailing City.State.Zpr: Not reported Mailing City.State.Zpr: Not reported Contact Name: Not reported Not		Site 4 of 6 in cluster K			
Actual: Handler Name: CLARK OIL CO 997 h. Handler Admess: 1912 PINE GROVE AVE 997 h. Handler Admess: 1912 PINE GROVE AVE Contact Name: ERIC LARSON Contact Admess: 1912 PINE GROVE AVE Contact Admess: 1912 PINE GROVE AVE Contact Telephone: 734-669-6155 Contact Telephone: 734-669-6155 Contact Telephone: 05 Contact Telephone: 06 Contact Telephone: 06 Contact Telephone: 05 Federal Waste Generator Description: Conditionally Exempt Small Quantity Generator Non-Notifier: Not reported Biennial Report Cycle: Not reported Active Site Indicator: Hondler Activities State District Not repo	Relative:	RCRA-VSQG:			
Boy Tr. Handler Address: 1912 PINE GROVE AVE Bandler CityState Zip: PORT HURON, MI 4060 EPA ID: PORT HURON, MI 4060 Contact Name: ERC LARSON Contact Name: ERC LARSON Contact Name: PORT HURON, MI 4060 Contact City, State, Zip: PORT HURON, MI 4060 Contact City, State, Zip: PORT HURON, MI 4060 Contact Fax: Not reported Contact Title: Not reported Contact Title: Not reported Contact Title: Soft Contact Title: Conditionally Exempt Small Quantity Generator Non-Notifie: Not reported Active Site Generator Description: Not reported Active Site Indicator: Handler Activities State District Owner: Not reported Active Site Indicator: Handler Activities State District: Not reported Mailing Oddress: 3003 BUTTERFIELD ROAD Mailing Address: 3003 BUTTERFIELD ROAD Mailing Address: Soft Farmered Owner Type: Private Owner Type: Private <t< th=""><th>Lower</th><th>Date Form Received by Agency:</th><th></th><th>20021231</th><th></th></t<>	Lower	Date Form Received by Agency:		20021231	
Handler City State.Zip: EPA ID: Contact Name: Contact Name: Contact Address: Contact Address: Contact City, State.Zip: Contact Address: Contact Telephone: Contact Telephone: Contact Telephone: Contact Telephone: Contact Telephone: Contact Ernail: Contact	Actual:	Handler Name:	CLARK OIL CO		
EPA ID:M0000198531Contact Name:ERC LARSONContact City State.Zip:912 PINE GROVE AVEContact City State.Zip:74-689-6155Contact Fail:74-689-6155Contact Tile:Not reportedContact Tile:Not reportedContact Tile:Not reportedContact Tile:State.Zip:Contact Tile:Not reportedContact City, State.Zip:Not reportedAccessibility:Not reportedAccessibility:Not reportedActive Stee Indicator:Not reportedState District:Not reportedMailing Advirss:State.Zip:Owmer Name:CLARK REFINING AND MARKETINGOwmer Type:PrivateOperator Name:CLARK REFINING AND MARKETINGOperator Name:NoContact Advity:NoMixed Waste Generator. Advity:NoImporter Advity:NoTransporter Advity:NoMixed Waste Generator.NoMixed Waste Generator:NoMixed Waste Generator:NoMixed Waste Generator:NoMixed Waste Generator:NoMixed Waste Generator:No <th>597 ft.</th> <th>Handler Address:</th> <th></th> <th>1912 PINE GROVE AVE</th> <th></th>	597 ft.	Handler Address:		1912 PINE GROVE AVE	
Contact Name:ERIC LARSONContact City,State,Zip:PORT HURON, MI 48060Contact City,State,Zip:PORT HURON, MI 48060Contact Telephone:734-669-6155Contact Tak:Not reportedContact Email:Not reportedContact Title:Not reportedContact Title:OfEPA Region:05Land Type:PrivateFederal Waste Generator Description:Conditionally Exempt Small Quantity GeneratorNon-Notifier:Not reportedBiennial Report Cycle:Not reportedAccessibility:Not reportedAccessibility:Not reportedState District:Not reportedMaling Address:3003 BUTTERFIELD ROADMaling Address:OAR COOK, IL 60523Owner Name:CLARK REFINING AND MARKETINGOperator Type:PrivateOperator Name:CLARK REFINING AND MARKETINGOperator Name:CLARK REFINING AND MARKETINGOperator Name:NoMing Gity, Storage:NoShort-Term Generator Activity:NoMaked Generator:NoMing Gity, Waste Deficitor:NoTransporter Activity:NoMing Calvity with Storage:NoSmall Quantity On-Site Burner Exemption:NoNoNoMinder Gity with Storage and Disposal Facility:NoMinder Activity:NoCharles State-Regit Treatment Storage and Disposal Facility:NoCharles Convert Treatment Storage and Disposal Facility:No <th></th> <th></th> <th></th> <th>-</th> <th></th>				-	
Contact Address:1912 PINE GROVE AVEContact Telephone:734-669-6155Contact Telephone:734-669-6155Contact Tenali:Not reportedContact Tenali:Not reportedContact Tenali:Not reportedContact Tile:StateContact Tile:StateContact Tile:ContactContact Tile:StateContact Tile:StateContact Tile:ContactContact Tile:StateContact Tale:ContactContact Tale:ContactContact Adverse:StateContact Adverse:Not reportedAccessibility:Not reportedAccessibility:Not reportedAccessibility:Not reportedActive Site Indicator:Not reportedState DistrictNot reportedMalling Adverse:State District:Malling Adverse:State DistrictOwner Name:CLARK REFINING AND MARKETINGOwner Name:CLARK REFINING AND MARKETINGOperator Type:PrivateShort-Term Generator Activity:NoImporter Activity:NoTransporter Activity:NoTransporter Activity:NoTransporter Activity:NoMeding adverse:NoMeding adverse:NoMiller Adverse:NoCorrect Type:NoCorrect Type:NoCorrect Type:NoCorrect Type:NoCorrect Type:NoCorrect Ty					
Contact City, State.Zip:PORT HURON, MI 48060Contact Teax:Not reportedContact Fax:Not reportedContact Fax:Not reportedContact Title:Not reportedContact Title:Not reportedEPA Region:05EPA Region:OffvateFederal Waste Generator Description:Conditionally Exempt Small Quantity GeneratorNon-Notiffer:Not reportedBiennial Report Cycle:Not reportedActive Site Indicator:Handler ActivitiesState District Indicator:Not reportedState District:Not reportedMailing Address:3003 BUTTERIELD ROADMailing Cyty, State.Zip:OAK BROOK, IL 60523Owner Name:CLARK REFINING AND MARKETINGOperator Name:CLARK REFINING AND MARKETINGOperator Name:NoOperator Name:NoOperator Name:NoMikel Waste Generator:NoNon-Molfing Functional Exemption:NoNikel Waste Generator:NoTransporter Activity:NoTransporter Activity:NoTransporter Activity:NoNeelling and Refining Funcace Exemption:NoNeelling Address:NoSmall Quantity On-Site Burner Exemption:NoNortegortedNoChrist Waste Receining Funcace Exemption:NoNortegortedNoChrist Waste Receining Funcace Exemption:NoNortegortedNoChrist Waste Receining Funcace Exemption:No<					
Contact Telephone734-669-6155Contact Email:Not reportedContact Title:Not reportedContact Title:Not reportedContact Title:OfEPA Region:OfLand Type:PrivateFederal Waste Generator Description:Contationally Exempt Small Quantity GeneratorNon-Notifier:Not reportedNon-Notifier:Not reportedActive Site Indicator:Handler ActivitiesState District Owner:Not reportedState District Owner:Not reportedMaling Address:303 BUTTERFIELD ROADMaling Address:State District Owner:Maling Address:OAX BROOK, IL 60523Owner Name:CLARK REFINING AND MARKETINGOperator Type:PrivateOperator Type:NoOperator Type:NoTransporter Activity:NoTransporter Activity:NoTransporter Activity:NoTransporter Activity:NoTransporter Activity:NoTransporter Activity:NoTransporter Activity:NoTransporter Activity:NoUniversal Waste Benerator:NoNeeding and Refining Furnace Exemption:NoNoNoUniversal Waste Destination Facility:NoClarks Terenters torage and Disposal Facility:Not reportedActive Site Fed-Reg Treatment Storage and Disposal Facility:Not reportedActive Site State-Reg Treatment Storage and Disposal Facility:Not reported <t< th=""><th></th><th></th><th></th><th></th><th></th></t<>					
Contact Fax:Not reportedContact Title:Not reportedContact Title:Not reportedEPA Region:05Land Type:PrivateFederal Waste Generator Description:Conditionally Exempt Small Quantity GeneratorNon-Notifier:Not reportedBiennial Report Cycle:Not reportedAccessibility:Not reportedAccessibility:Not reportedState District:Not reportedState District:Not reportedMailing Address:3003 BUTTERFIELD ROADMailing Address:3003 BUTTERFIELD ROADMailing Address:3003 BUTTERFIELD ROADMailing Address:CLARK REFINING AND MARKETINGOwner Name:CLARK REFINING AND MARKETINGOperator Type:PrivateOperator Type:PrivateOperator Name:NoCyperator Strive:NoMixed Waste Generator:NoTransporter Activity:NoMixed Waste Generator:NoTransporter Activity:NoTransporter Activity:NoSmelling Metting and Refining Furnace Exemption:NoMixed Waste Generator:NoUniversal Waste Bestrinon Facility:NoNorteground Injection Control:NoUniversal Waste Generator:NoUniversal Waste Bestriantor Facility:NoChrister Waste Reg Treatment Storage and Disposal Facility:Not reportedActive Site State-Reg Treatment Storage and Disposal Facility:Not reportedActive Site State				-	
Contact Title:Not reportedContact Title:OsEPA Region:OsLand Type:PrivateFederal Waste Generator Description:Contitionally Exempt Small Quantity GeneratorNon-Notifier:Not reportedBiennial Report Cycle:Not reportedAccessibility:Not reportedAccessibility:Not reportedState District Owner:Not reportedState District Owner:Not reportedMaiing Address:3003 BUTTERFIELD ROADMaiing Address:OAK BROOK, IL 60523Owner Name:CLARK REFINING AND MARKETINGOperator Type:PrivateOperator Type:PrivateOperator Type:NoImporter Activity:NoImporter Activity:NoImporter Activity:NoTransporter Activity:NoTransporter Activity:NoNamiting Address:NoShort-Term Generator:NoTransporter Activity:NoTransporter Activity:NoTransporter Activity:NoShort-Term Generator:NoTransporter Activity:NoTransporter Activity:NoTransporter Activity:NoNoShare Control:Matting Address:NoControl:NoMixed Waste Generator:NoTransporter Activity:NoTransporter Activity:NoNoNoMixed Waste Generator:NoNoNo <t< th=""><th></th><th></th><th></th><th></th><th></th></t<>					
Contact Title:Not reportedEPA Region:05Land Type:PrivateFederal Waste Generator Description:Conditionally Exempt Small Quantity GeneratorNon-Notifier:Not reportedBiennial Report Cycle:Not reportedAccessibility:Not reportedAccessibility:Not reportedActive Site Indicator:Handler ActivitiesState District:Not reportedMailing Address:3003 BUTTERFIELD ROADMailing Address:3003 BUTTERFIELD ROADMailing Address:3003 BUTTERFIELD ROADMailing City, State, Zip:OK REPOOK, IL GOS23Owner Type:PrivateOperator Type:PrivateOperator Type:PrivateOperator Type:NoMixed Waste Generator:NoTransporter Activity:NoTransporter Activity:NoTransporter Activity:NoRecycler Activity:NoSmall Quantity On-Site Burner Exemption:NoSmelling Melting and Refining Furnace Exemption:NoOff-Site Waste Receipt:NoUniversal Waste Destination Facility:NoActive Site State-Reg Hendler:NoActive Site State-Reg Hendler:PrivateActive Site State-Reg Hendler:PrivateActive Site State-Reg Hendler:NoCommerical Activity:NoTransporter Activity:NoTransporter Activity:NoTransporter Activity:NoTransfer Facility Activity:No <th></th> <th></th> <th></th> <th>•</th> <th></th>				•	
EPA Region:05Land Type:PrivateFederal Waste Generator Description:Conditionally Exempt Small Quantity GeneratorNon-Notifier:Not reportedBiennial Report Cycle:Not reportedAccessibility:Not reportedAccessibility:Not reportedAccessibility:Not reportedState District Owner:Not reportedState District Owner:Not reportedMaiing Address:3003 BUTTERFIELD ROADMaiing Address:3003 BUTTERFIELD ROADMaiing Address:OAK REFINING AND MARKETINGOwner Name:CLARK REFINING AND MARKETINGOperator Name:CLARK REFINING AND MARKETINGOperator Type:PrivateOperator Type:NoImporter Activity:NoImporter Activity:NoImporter Activity:NoTransporter Activity:NoTransporter Activity:NoTransporter Activity:NoTransporter Activity:NoTransporter Activity:NoTransporter Activity:NoSmall Quantity On-Site Burner Exemption:NoOff-Site Waste Receipt:NoUniversal Waste Indicator:NoUniversal Waste Receipt:NoUniversal Waste Receipt:NoUniversal Waste Receipt:NoUniversal Waste Receipt:NoUniversal Waste Receipt:NoUniversal Waste Receipt:NoActive Site Converter Treatment Storage and Disposal Facility:Not reported <th></th> <th></th> <th></th> <th>•</th> <th></th>				•	
Land Type:PrivateFederal Waste Generator Description:Conditionally Exempt Small Quantity GeneratorNon-Notifier:Not reportedBiennial Report Cycle:Not reportedAccessibility:Not reportedAccessibility:Not reportedActive Site Indicator:Handler ActivitiesState District Owner:Not reportedMailing Address:3003 BUTTERFIELD ROADMailing Address:3003 BUTTERFIELD ROADMailing City, State Zip:OAK BROCK, L. 60523Owner Name:CLARK REFINING AND MARKETINGOperator Name:CLARK REFINING AND MARKETINGOperator Name:CLARK REFINING AND MARKETINGOperator Name:NoShort-Tem Generator Activity:NoTransfort Facility Activity:NoTransfort Activity:NoTransfort Activity:NoSmelting Melting and Refining Furnace Exemption:NoMelting and Refining Furnace Exemption:NoUniversal Waste Destination Facility:NoInviersal Waste Destination Facility:Not reportedActive Site Fod-Reg Treatment Storage and Disposal Facility:Not reportedActive Site State-Reg Handler:NoActive Site State-Reg Handler:NoActive Site State-Reg Handler:NoActive Site State-Reg Handler:Not reportedActive Site State-Reg Handler:Not reportedActive Site State-Reg Handler:Not reportedActive Site State-Reg Handler:Not reportedActive Site State-Reg Handler: <t< th=""><th></th><th></th><th></th><th>•</th><th></th></t<>				•	
Federal Waste Generator Description:Conditionally Exempt Small Quantity GeneratorNon-Notifier:Not reportedBiennial Report Cycle:Not reportedAccessibility:Not reportedAccessibility:Not reportedActive Site Indicator:Not reportedState District Owner:Not reportedState District Owner:Not reportedMailing Address:3003 BUTTERFIELD ROADMailing Address:3003 BUTTERFIELD ROADMailing Address:Owner Name:Owner Type:OK REFINING AND MARKETINGOwner Type:PrivateOperator Name:CLARK REFINING AND MARKETINGOperator Vame:NoImporter Activity:NoMixed Waste Generator:NoImporter Activity:NoMixed Waste Generator:NoTransporter Activity:NoTransporter Activity:NoMixed Waste Generator:NoTransporter Activity:NoSmall Quantity On-Site Burner Exemption:NoModerground Injection Control:NoUniversal Waste Destination Facility:NoInderground Injection Control:NoUniversal Waste Destination Facility:Not reportedActive Site Fed-Reg Treatment Storage and Disposal Facility:Not reportedActive Site State-Reg Treatment Storage and Disposal Facility:Not reportedActive Site State-Reg Handler:Federal Universal Waste Indicator:Not reportedActive Site State-Reg Treatment Storage and Disposal Facility		· · · · · · · · · · · · · · · · · · ·			
Non-Notifier:Not reportedBiennial Report Cycle:Not reportedAccessibility:Not reportedAccessibility:Not reportedActive Site Indicator:Handler ActivitiesState District Owner:Not reportedState District Owner:Not reportedMailing Address:3003 BUTTERFIELD ROADMailing City,State,Zp:OAK BRCOK, IL 60523Owner Name:CLARK REFINING AND MARKETINGOwner Type:PrivateOperator Name:CLARK REFINING AND MARKETINGOperator Type:PrivateOperator Type:NoMiked Waste Generator.NoMiked Waste Generator:NoTransporter Activity:NoRecycler Activity With Storage:NoSmell Tige Methag and Refining Funce Exemption:NoMailing Methag and Refining Funce Exemption:NoOff-Site Waste Destination Facility:NoUniversal Waste Destination Facility:NoUniversal Waste Destination Facility:NoUniversal Waste Destination Facility:NoFederal Universal Waste Indicator:NoActive Site Stota-Reg Treatment Storage and Disposal Facility:Not reportedActive Site Stota-Reg Treatme			20.		tity Concrator
Biennial Report Cycle:Not reportedAccessibility:Not reportedActive Site Indicator:Handler ActivitiesState District Owner:Not reportedState District:Not reportedMailing Address:3003 BUTTERFIELD ROADMailing City, State,Zip:OK BROCK, IL 60523Owner Name:CLARK REFINING AND MARKETINGOperator Name:CLARK REFINING AND MARKETINGOperator Type:PrivateOperator Type:PrivateOperator Type:PrivateShort-Term Generator Activity:NoImporter Activity:NoImporter Activity:NoTransporter Activity:NoTransporter Activity:NoRecycler Activity:NoSmall Quantity On-Site Burner Exemption:NoOff Stife Waste Generator:NoUniversal Waste Destination Facility:NoOff Stife Waste Receipt:NoUniversal Waste Destination Facility:NoUniversal Waste Destination Facility:NoActive Site Edd-Reg Treatment Storage and Disposal Facility:Not reportedActive Site State-Reg Treatment Storage and			511.	,	lity Generator
AccessibilityNot reportedActive Site Indicator:Handler ActivitiesState DistrictNot reportedState DistrictNot reportedMailing Address:3003 BUTTERFIELD ROADMailing City, State, Zip:OAK BROCK, LL 60523Owner Name:CLARK REFINING AND MARKETINGOperator Name:CLARK REFINING AND MARKETINGOperator Name:CLARK REFINING AND MARKETINGOperator Type:PrivateOperator Type:PrivateOperator Type:NoImporter Activity:NoMixed Waste Generator.NoMixed Waste Generator:NoTransporter Activity:NoTransporter Activity:NoTransporter Activity:NoTransporter Activity:NoTransporter Activity:NoMixed Waste Generator:NoTransporter Activity:NoTransporter Activity:NoTransporter Activity:NoTransporter Activity:NoMater Facility Activity:NoMater Facility Activity:NoMater Facility Activity:NoMater Facility Activity:NoMater Facility Activity:NoMater Facility Activity:NoMater DifferenceNoUnderground Injection Control:NoUnderground Injection Control:NoMater Facility Active Site Econverter Treatment Storage and Disposal Facility:Not reportedActive Site State-Reg Treatment Storage and Disposal Facility:Not repo				•	
Active Site Indicator:Handler ActivitiesState DistrictNot reportedState District:Not reportedMailing Address:303 BUTTERFIELD ROADMailing Address:OAK BROOK, IL 60523Owner Name:CLARK REFINING AND MARKETINGOperator Name:NoShort-Term Generator Activity:NoImporter Activity:NoImporter Activity:NoTransfer Facility Activity:NoTransfer Facility Activity:NoTransfer Facility Activity:NoSmell Quantity On-Site Burner Exemption:NoUnderground Injection Control:NoUnderground Injection Facility:NoUniversal Waste Indicator:NoActive Site Forker Treatment Storage and Disposal Facility:Not reportedActive Site Converter Treatment Storage and Disposal Facility:Not reportedActive Site State-Reg Treatment Storage and Disposal Facility:Not reportedActive Si				•	
State District Owner:Not reportedState District:Not reportedMailing Address:303 BUTTERFIELD ROADMailing City,State,Zip:OAK BROOK, IL 60523Owner Name:CLARK REFINING AND MARKETINGOperator Name:CLARK REFINING AND MARKETINGOperator Type:PrivateOperator Type:PrivateOperator Type:NoShort-Term Generator Activity:NoImporter Activity:NoMixed Waste Generator:NoTransporter Activity:NoTransfer Facility Activity:NoRecycler Activity with Storage:NoSmelting Melting and Refining Furnace Exemption:NoOff-Site Waste Receipt:NoUniversal Waste Indicator:NoUniversal Waste Receipt:NoUniversal Waste Receipt:NoUniversal Waste Receipt:NoActive Site Ford-Reg Treatment Storage and Disposal Facility:Not reportedActive Site State-Reg Treatment Storage and Disposal Facility:Not reportedActive Site State-Reg Treatment Storage and Disposal Facility:Not reportedActive Site State-Reg Handler:Federal Linicator:Not reportedActive Site State-Reg Treatment Storage and Disposal Facility:Not reportedActive Site State-Reg		2		•	
State District:Not reportedMailing Address:3003 BUTTERFIELD ROADMailing City, State, Zip:OAK BROOK, IL 60523Owner Name:CLARK REFINING AND MARKETINGOperator Name:CLARK REFINING AND MARKETINGOperator Name:CLARK REFINING AND MARKETINGOperator Type:PrivateShort-Term Generator Activity:NoImporter Activity:NoMixed Waste Generator:NoTransporter Activity:NoTransporter Activity:NoRecycler Activity with Storage:NoSmall Quantity On-Site Burner Exemption:NoSmall Quantity On-Site Burner Exemption:NoUnderground Injection Control:NoUniversal Waste Destination Facility:NoViniversal Waste Destination Facility:NoFederal Universal Waste Indicator:NoActive Site Generator:NoActive Site Generator Freatment Storage and Disposal Facility:Not reportedActive Site State-Reg Treatment Storage and Disposal Facility:Not reportedActive Site State-Re					
Mailing Address:3003 BUTTERFIELD ROADMailing City, State,Zip:OAK BROOK, IL 60523Owner Name:CLARK REFINING AND MARKETINGOperator Name:PrivateOperator Name:CLARK REFINING AND MARKETINGOperator Type:PrivateOperator Type:NoShort-Term Generator Activity:NoImporter Activity:NoMixed Waste Generator:NoTransporter Activity:NoTransporter Activity:NoTransporter Activity:NoTransfer Facility Activity:NoSmall Quantity On-Site Burner Exemption:NoSmall Quantity On-Site Burner Exemption:NoUnderground Injection Control:NoUniversal Waste Indicator:NoUniversal Waste Indicator:NoFederal Universal Waste:NoActive Site Fed-Reg Treatment Storage and Disposal Facility:Not reportedActive Site State-Reg Treatment Storage and Disposal Facility:Not reported				•	
Mailing City, State, Zip:OAK BROOK, IL 60523Owner Name:CLARK REFINING AND MARKETINGOperator Type:PrivateOperator Name:CLARK REFINING AND MARKETINGOperator Type:NoShort-Term Generator Activity:NoImporter Activity:NoMixed Waste Generator:NoTransporter Activity:NoTransporter Activity:NoTransfer Facility Activity:NoTransfer Facility Activity:NoSmall Quantity On-Site Burner Exemption:NoSmelting Melting and Refining Furnace Exemption:NoOff-Site Waste Receipt:NoUniversal Waste Indicator:NoUniversal Waste Indicator:NoFederal Universal Waste:NoActive Site Fed-Reg Treatment Storage and Disposal Facility:Not reportedActive Site State-Reg Treatment Storage and Disposal Facility:Not reportedActive Site State-Reg Handler:Federal Facility Indicator:Not reportedActive Site State-Reg Handler:Not reportedActive Site State-Reg Handler:Not reportedHazardous Secondary Material Indicator:Not reportedHazardous Secondary Material Indicator:Not reportedCommercial TSD Indicator:Not reportedCommercial TSD Indicator:Not reported2018 GPRA Permit Baseline:Not on the Baseline2018 GPRA Permetaseline:Not on the Baseline				•	
Owner Name:CLARK REFINING AND MARKETINGOwner Type:PrivateOperator Name:CLARK REFINING AND MARKETINGOperator Type:PrivateOperator Type:PrivateShort-Term Generator Activity:NoImporter Activity:NoMixed Waste Generator:NoTransporter Activity:NoTransporter Activity:NoTransporter Activity:NoTransporter Activity:NoTransfer Facility Activity:NoRecycler Activity with Storage:NoSmall Quantity On-Site Burner Exemption:NoSmelting Melting and Refining Furnace Exemption:NoOff-Site Waste Receipt:NoUniversal Waste Indicator:NoUniversal Waste Indicator:NoVersal Waste Indicator:NoActive Site Ed-Reg Treatment Storage and Disposal Facility:Not reportedActive Site State-Reg Handler:Federal Facility Indicator:Not reportedHazardous Secondary Material Indicator:Not reportedSub-Part K Indicator:Not reportedCommercial TSD Indicator:Not reportedActive Site State-Reg Handler:Not on the Baseline2018 GPRA Pernetit Baseline:Not on the Baseline					
Operator Name:CLARK REFINING AND MARKETINGOperator Type:PrivateShort-Term Generator Activity:NoImporter Activity:NoMixed Waste Generator:NoTransporter Activity:NoTransfer Facility Activity:NoTransfer Facility Activity:NoRecycler Activity with Storage:NoSmall Quantity On-Site Burner Exemption:NoSmall Quantity On-Site Burner Exemption:NoSmelting Melting and Refining Furnace Exemption:NoUnderground Injection Control:NoUniversal Waste Indicator:NoUniversal Waste Indicator:NoVersal Waste Destination Facility:No reportedActive Site Fed-Reg Treatment Storage and Disposal Facility:Not reportedActive Site State-Reg Treatment Storage and Disposal Facility:Not reportedHazardous Secondary Material Indicator:NotKub-Part K Indicator:NotKub-Part K Indicator:Not reportedCommercial TSD Indicator:Not reportedCommercial SD Indicator:Not reported2018 GPRA Penewals Baseline:Not on the Baseline2018 GPRA Penewals Baseline:Not on the Baseline <th></th> <th></th> <th></th> <th>CLARK REFINING AND MARKE</th> <th>ΓING</th>				CLARK REFINING AND MARKE	ΓING
Operator Type:PrivateShort-Term Generator Activity:NoImporter Activity:NoMixed Waste Generator:NoTransporter Activity:NoTransporter Activity:NoTransfer Facility Activity:NoRecycler Activity with Storage:NoSmall Quantity On-Site Burner Exemption:NoSmelting Melting and Refining Furnace Exemption:NoUnderground Injection Control:NoUnderground Injection Control:NoUniversal Waste Indicator:NoUniversal Waste Destination Facility:NoActive Site Fed-Reg Treatment Storage and Disposal Facility:Not reportedActive Site State-Reg Handler:Federal Facility Indicator:Not reportedMise State-Reg Handler:Federal Facility Indicator:Not reportedSub-Part K Indicator:Not reportedCommercial TSD Indicator:Not reportedCommercial TSD Indicator:Not reported <th></th> <th>Owner Type:</th> <th></th> <th>Private</th> <th></th>		Owner Type:		Private	
Short-Term Generator Activity:NoImporter Activity:NoMixed Waste Generator:NoTransporter Activity:NoTransporter Activity:NoTransfer Facility Activity:NoRecycler Activity with Storage:NoSmall Quantity On-Site Burner Exemption:NoSmelting Melting and Refining Furnace Exemption:NoUnderground Injection Control:NoUnderground Injection Control:NoUniversal Waste Receipt:NoUniversal Waste Indicator:NoUniversal Waste Destination Facility:NoFederal Universal Waste:NoActive Site Fod-Reg Treatment Storage and Disposal Facility:Not reportedActive Site State-Reg Treatment Storage and Disposal Facility:Not reportedActive Site State-Reg Handler:Federal Facility Indicator:Not reportedActive Site State-Reg Handler:Federal Facility Indicator:Not reportedActive Site State-Reg Handler:Federal Facility Indicator:Not reportedHazardous Secondary Material Indicator:Not reportedHazardous Secondary Material Indicator:Not reportedCommercial TSD Indicator:Not reported2018 GPRA Permit Baseline:Not on the Baseline2018 GPRA Renewals Baseline:Not on the Baseline				CLARK REFINING AND MARKE	ΓING
Importer Activity:NoMixed Waste Generator:NoTransporter Activity:NoTransfer Facility Activity:NoRecycler Activity with Storage:NoSmall Quantity On-Site Burner Exemption:NoSmelting Melting and Refining Furnace Exemption:NoUnderground Injection Control:NoUnderground Injection Control:NoUniversal Waste Indicator:NoUniversal Waste Indicator:NoFederal Universal Waste Destination Facility:NoActive Site Fed-Reg Treatment Storage and Disposal Facility:Not reportedActive Site State-Reg Treatment Storage and Disposal Facility:Not reportedHazardous Secondary Material Indicator:NNSub-Part K Indicator:NoCommercial TSD Indicator:NoTreatment Storage and Disposal Type:Not on the Baseline2018 GPRA Permit Baseline:Not on the Baseline2018 GPRA Renewals Baseline:Not on the Baseline				Private	
Mixed Waste Generator:NoTransporter Activity:NoTransfer Facility Activity:NoRecycler Activity with Storage:NoSmall Quantity On-Site Burner Exemption:NoSmelting Melting and Refining Furnace Exemption:NoUnderground Injection Control:NoUnderground Injection Control:NoUniversal Waste Destination Facility:NoUniversal Waste Destination Facility:NoFederal Universal Waste:NoActive Site Fed-Reg Treatment Storage and Disposal Facility:Not reportedActive Site State-Reg Treatment StorageNot r		Short-Term Generator Activity:		No	
Transporter Activity:NoTransfer Facility Activity:NoRecycler Activity with Storage:NoSmall Quantity On-Site Burner Exemption:NoSmelting Melting and Refining Furnace Exemption:NoUnderground Injection Control:NoOff-Site Waste Receipt:NoUniversal Waste Indicator:NoUniversal Waste Indicator:NoFederal Universal Waste:NoActive Site Fed-Reg Treatment Storage and Disposal Facility:Not reportedActive Site State-Reg Treatment Storage and Disposal Facility:Not reportedActive Site State-Reg Treatment Storage and Disposal Facility:Not reportedActive Site State-Reg Treatment Storage and Disposal Facility:Not reportedActive Site Istate-Reg Treatment Storage and Disposal Facility:Not reportedActive Site State-Reg Treatment Storage and Disposal Facility:Not reportedActive Site Istate-Reg Treatment Storage and Disposal Facility:Not reportedActive Site State-Reg Treatment Storage and Disposal Facility:Not reportedHazardous Secondary Material Indicator:NNSub-Part K Indicator:Not reportedCommercial TSD Indicator:Not reportedOtreatment Storage and Disposal Type:Not reported2018 GPRA Permit Baseline:Not on the Baseline2018 GPRA Renewals Baseline:Not on the Baseline				No	
Transfer Facility Activity:NoRecycler Activity with Storage:NoSmall Quantity On-Site Burner Exemption:NoSmelting Melting and Refining Furnace Exemption:NoUnderground Injection Control:NoOff-Site Waste Receipt:NoUniversal Waste Indicator:NoUniversal Waste Destination Facility:NoFederal Universal Waste:NoActive Site Fed-Reg Treatment Storage and Disposal Facility:Not reportedActive Site State-Reg Treatment Storage and Disposal Facility:Not reportedHazardous Secondary Material Indicator:NNSub-Part K Indicator:Not reportedCommercial TSD Indicator:NotTreatment Storage and Disposal Type:Not on the Baseline2018 GPRA Permit Baseline:Not on the Baseline		Mixed Waste Generator:		No	
Recycler Activity with Storage:NoSmall Quantity On-Site Burner Exemption:NoSmelling Melting and Refining Furnace Exemption:NoUnderground Injection Control:NoOff-Site Waste Receipt:NoUniversal Waste Indicator:NoUniversal Waste Destination Facility:NoFederal Universal Waste:NoActive Site Fed-Reg Treatment Storage and Disposal Facility:Not reportedActive Site State-Reg Treatment Storage and Disposal Facility:Not reportedBub-Part K Indicator:Not reportedSub-Part K Indicator:NoCommercial TSD Indicator:NoTreatment Storage and Disposal Type:Not on the Baseline2018 GPRA Permit Baseline:Not on the Baseline2018 GPRA Renewals Baseline:Not on the Baseline		· · ·			
Small Quantity On-Site Burner Exemption:NoSmelting Melting and Refining Furnace Exemption:NoUnderground Injection Control:NoOff-Site Waste Receipt:NoUniversal Waste Indicator:NoUniversal Waste Indicator:NoFederal Universal Waste:NoActive Site Fed-Reg Treatment Storage and Disposal Facility:Not reportedActive Site State-Reg Handler:Federal Facility Indicator:Not reportedBub-Part K Indicator:Not reportedCommercial TSD Indicator:NoTreatment Storage and Disposal Type:Not reported2018 GPRA Permit Baseline:Not on the Baseline2018 GPRA Renewals Baseline:Not on the Baseline					
Smelling Melling and Refining Furnace Exemption:NoUnderground Injection Control:NoOff-Site Waste Receipt:NoUniversal Waste Indicator:NoUniversal Waste Destination Facility:NoFederal Universal Waste:NoActive Site Fed-Reg Treatment Storage and Disposal Facility:Not reportedActive Site State-Reg Handler:Federal Facility Indicator:Not reportedHazardous Secondary Material Indicator:NoSub-Part K Indicator:NoCommercial TSD Indicator:NoTreatment Storage and Disposal Type:Not reported2018 GPRA Permit Baseline:Not on the Baseline2018 GPRA Renewals Baseline:Not on the Baseline					
Underground Injection Control:NoOff-Site Waste Receipt:NoUniversal Waste Indicator:NoUniversal Waste Destination Facility:NoFederal Universal Waste:NoActive Site Fed-Reg Treatment Storage and Disposal Facility:Not reportedActive Site State-Reg Handler:Federal Facility Indicator:Not reportedHazardous Secondary Material Indicator:Not reportedSub-Part K Indicator:Not reportedCommercial TSD Indicator:Not reported2018 GPRA Permit Baseline:Not on the Baseline2018 GPRA Renewals Baseline:Not on the Baseline		•	•		
Off-Site Waste Receipt:NoUniversal Waste Indicator:NoUniversal Waste Destination Facility:NoFederal Universal Waste:NoActive Site Fed-Reg Treatment Storage and Disposal Facility:Not reportedActive Site Converter Treatment storage and Disposal Facility:Not reportedActive Site State-Reg Handler:Federal Facility Indicator:Not reportedHazardous Secondary Material Indicator:NNSub-Part K Indicator:Not reportedCommercial TSD Indicator:NoTreatment Storage and Disposal Type:Not reported2018 GPRA Permit Baseline:Not on the Baseline2018 GPRA Renewals Baseline:Not on the Baseline		• • •	ace Exemption:		
Universal Waste Indicator:NoUniversal Waste Destination Facility:NoFederal Universal Waste:NoActive Site Fed-Reg Treatment Storage and Disposal Facility:Not reportedActive Site Converter Treatment storage and Disposal Facility:Not reportedActive Site State-Reg Treatment Storage and Disposal Facility:Not reportedActive Site State-Reg Treatment Storage and Disposal Facility:Not reportedActive Site State-Reg Handler:Federal Facility Indicator:Not reportedHazardous Secondary Material Indicator:NNSub-Part K Indicator:Not reportedCommercial TSD Indicator:Not reportedTreatment Storage and Disposal Type:Not reported2018 GPRA Permit Baseline:Not on the Baseline2018 GPRA Renewals Baseline:Not on the Baseline		o ,			
Universal Waste Destination Facility:NoFederal Universal Waste:NoActive Site Fed-Reg Treatment Storage and Disposal Facility:Not reportedActive Site Converter Treatment storage and Disposal Facility:Not reportedActive Site State-Reg Treatment Storage and Disposal Facility:Not reportedActive Site State-Reg Treatment Storage and Disposal Facility:Not reportedActive Site State-Reg Handler:Federal Facility Indicator:Not reportedHazardous Secondary Material Indicator:NNSub-Part K Indicator:Not reportedCommercial TSD Indicator:NoTreatment Storage and Disposal Type:Not reported2018 GPRA Permit Baseline:Not on the Baseline2018 GPRA Renewals Baseline:Not on the Baseline		•			
Federal Universal Waste:NoActive Site Fed-Reg Treatment Storage and Disposal Facility:Not reportedActive Site Converter Treatment storage and Disposal Facility:Not reportedActive Site State-Reg Treatment Storage and Disposal Facility:Not reportedActive Site State-Reg Handler:Federal Facility Indicator:Not reportedHazardous Secondary Material Indicator:NNSub-Part K Indicator:Not reportedCommercial TSD Indicator:Not reported2018 GPRA Permit Baseline:Not on the Baseline2018 GPRA Renewals Baseline:Not on the Baseline					
Active Site Fed-Reg Treatment Storage and Disposal Facility:Not reportedActive Site Converter Treatment storage and Disposal Facility:Not reportedActive Site State-Reg Treatment Storage and Disposal Facility:Not reportedActive Site State-Reg Handler:Federal Facility Indicator:Not reportedHazardous Secondary Material Indicator:NNSub-Part K Indicator:Not reportedCommercial TSD Indicator:NoTreatment Storage and Disposal Type:Not reported2018 GPRA Permit Baseline:Not on the Baseline2018 GPRA Renewals Baseline:Not on the Baseline		-	y.		
Active Site Converter Treatment storage and Disposal Facility:Not reportedActive Site State-Reg Treatment Storage and Disposal Facility:Not reportedActive Site State-Reg Handler:Federal Facility Indicator:Not reportedHazardous Secondary Material Indicator:NNSub-Part K Indicator:Not reportedCommercial TSD Indicator:NoTreatment Storage and Disposal Type:Not reported2018 GPRA Permit Baseline:Not on the Baseline2018 GPRA Renewals Baseline:Not on the Baseline			rage and Disposal Facility:		
Active Site State-Reg Treatment Storage and Disposal Facility:Not reportedActive Site State-Reg Handler:Federal Facility Indicator:Not reportedHazardous Secondary Material Indicator:NNSub-Part K Indicator:Not reportedCommercial TSD Indicator:NoTreatment Storage and Disposal Type:Not reported2018 GPRA Permit Baseline:Not on the Baseline2018 GPRA Renewals Baseline:Not on the Baseline		•	•	•	
Active Site State-Reg Handler:Federal Facility Indicator:Not reportedHazardous Secondary Material Indicator:NNSub-Part K Indicator:Not reportedCommercial TSD Indicator:NoTreatment Storage and Disposal Type:Not reported2018 GPRA Permit Baseline:Not on the Baseline2018 GPRA Renewals Baseline:Not on the Baseline				•	
Federal Facility Indicator:Not reportedHazardous Secondary Material Indicator:NNSub-Part K Indicator:Not reportedCommercial TSD Indicator:NoTreatment Storage and Disposal Type:Not reported2018 GPRA Permit Baseline:Not on the Baseline2018 GPRA Renewals Baseline:Not on the Baseline					
Hazardous Secondary Material Indicator:NNSub-Part K Indicator:Not reportedCommercial TSD Indicator:NoTreatment Storage and Disposal Type:Not reported2018 GPRA Permit Baseline:Not on the Baseline2018 GPRA Renewals Baseline:Not on the Baseline		•		Not reported	
Sub-Part K Indicator:Not reportedCommercial TSD Indicator:NoTreatment Storage and Disposal Type:Not reported2018 GPRA Permit Baseline:Not on the Baseline2018 GPRA Renewals Baseline:Not on the Baseline			cator:	•	
Commercial TSD Indicator:NoTreatment Storage and Disposal Type:Not reported2018 GPRA Permit Baseline:Not on the Baseline2018 GPRA Renewals Baseline:Not on the Baseline					
2018 GPRA Permit Baseline:Not on the Baseline2018 GPRA Renewals Baseline:Not on the Baseline					
2018 GPRA Permit Baseline:Not on the Baseline2018 GPRA Renewals Baseline:Not on the Baseline		Treatment Storage and Disposal Ty	vpe:	Not reported	
				Not on the Baseline	
Permit Renewals Workload Universe: Not reported		2018 GPRA Renewals Baseline:		Not on the Baseline	
		Permit Renewals Workload Univers	e:	Not reported	

Database(s)

EDR ID Number EPA ID Number

CLARK OIL CO (Continued)

Permit Workload Universe:	Not reported
Permit Progress Universe:	Not reported
Post-Closure Workload Universe:	Not reported
Closure Workload Universe:	Not reported
202 GPRA Corrective Action Baseline:	No
Corrective Action Workload Universe:	No
Subject to Corrective Action Universe:	No
Non-TSDFs Where RCRA CA has Been Imposed Universe:	No
TSDFs Potentially Subject to CA Under 3004 (u)/(v) Universe:	No
TSDFs Only Subject to CA under Discretionary Auth Universe:	No
Corrective Action Priority Ranking:	No NCAPS ranking
Environmental Control Indicator:	No
Institutional Control Indicator:	No
Human Exposure Controls Indicator:	N/A
Groundwater Controls Indicator:	N/A
Operating TSDF Universe:	Not reported
Full Enforcement Universe:	Not reported
Significant Non-Complier Universe:	No
Unaddressed Significant Non-Complier Universe:	No
Addressed Significant Non-Complier Universe:	No
Significant Non-Complier With a Compliance Schedule Universe:	No
Financial Assurance Required:	Not reported
Handler Date of Last Change:	20110303
Recognized Trader-Importer:	No
Recognized Trader-Exporter:	No
Importer of Spent Lead Acid Batteries:	No
Exporter of Spent Lead Acid Batteries:	No
Recycler Activity Without Storage:	Not reported
Manifest Broker:	Not reported
Sub-Part P Indicator:	No

Hazardous Waste Summary: Waste Code: Waste Description:

D001 IGNITABLE WASTE

Handler - Owner Operator: Owner/Operator Indicator: Owner/Operator Name: Legal Status: Date Became Current: Date Ended Current: Owner/Operator Address: Owner/Operator City,State,Zip: Owner/Operator Telephone: Owner/Operator Telephone Ext: Owner/Operator Fax: Owner/Operator Email:

Owner/Operator Indicator: Owner/Operator Name: Legal Status: Date Became Current: Date Ended Current: Owner/Operator Address: Owner/Operator City,State,Zip: Owner CLARK REFINING AND MARKETING Private 19700101 Not reported Not reported

Operator CLARK RETAIL ENTERPRISES, INC Private 20030423 Not reported Not reported Not reported

Database(s)

EDR ID Number EPA ID Number

CLARK OIL CO (Continued)

Owner/Operator Telephone: Owner/Operator Telephone Ext: Owner/Operator Fax: Owner/Operator Email:

Owner/Operator Indicator: Owner/Operator Name: Legal Status: Date Became Current: Date Ended Current: Owner/Operator Address: Owner/Operator City,State,Zip: Owner/Operator Telephone: Owner/Operator Telephone Ext: Owner/Operator Fax: Owner/Operator Email:

Owner/Operator Indicator: Owner/Operator Name: Legal Status: Date Became Current: Date Ended Current: Owner/Operator Address: Owner/Operator City,State,Zip: Owner/Operator Telephone: Owner/Operator Telephone Ext: Owner/Operator Fax: Owner/Operator Email:

Owner/Operator Indicator: Owner/Operator Name: Legal Status: Date Became Current: Date Ended Current: Owner/Operator Address: Owner/Operator City,State,Zip: Owner/Operator Telephone: Owner/Operator Telephone Ext: Owner/Operator Fax: Owner/Operator Email:

Owner/Operator Indicator: Owner/Operator Name: Legal Status: Date Became Current: Date Ended Current: Owner/Operator Address: Owner/Operator Telephone: Owner/Operator Telephone Ext: Owner/Operator Fax: Owner/Operator Email:

Owner/Operator Indicator: Owner/Operator Name: Legal Status: Date Became Current: Not reported Not reported Not reported Not reported

Owner CLARK REFINING AND MARKETING Private 19700101 Not reported Not reported

Owner CLARK RETAIL ENTERPRISES, INC Private 20030423 Not reported Not reported

Operator CLARK REFINING AND MARKETING Private 19700101 Not reported Not reported

Operator CLARK RETAIL ENTERPRISES, INC Private 20030423 Not reported Not reported

Owner CLARK RETAIL ENTERPRISES, INC Private 20030423

1000888111

Database(s)

EDR ID Number EPA ID Number

1000888111

CLARK OIL CO (Continued)

Date Ended Current: Owner/Operator Address: Owner/Operator City,State,Zip: Owner/Operator Telephone: Owner/Operator Telephone Ext: Owner/Operator Fax: Owner/Operator Email:

Owner/Operator Indicator: Owner/Operator Name: Legal Status: Date Became Current: Date Ended Current: Owner/Operator Address: Owner/Operator Telephone: Owner/Operator Telephone Ext: Owner/Operator Fax: Owner/Operator Email:

Owner/Operator Indicator: Owner/Operator Name: Legal Status: Date Became Current: Date Ended Current: Owner/Operator Address: Owner/Operator City,State,Zip: Owner/Operator Telephone: Owner/Operator Telephone Ext: Owner/Operator Fax: Owner/Operator Email:

Owner/Operator Indicator: Owner/Operator Name: Legal Status: Date Became Current: Date Ended Current: Owner/Operator Address: Owner/Operator City,State,Zip: Owner/Operator Telephone: Owner/Operator Telephone Ext: Owner/Operator Fax: Owner/Operator Email:

Owner/Operator Indicator: Owner/Operator Name: Legal Status: Date Became Current: Date Ended Current: Owner/Operator Address: Owner/Operator City,State,Zip: Owner/Operator Telephone: Owner/Operator Telephone Ext: Owner/Operator Fax: Owner/Operator Email:

Owner/Operator Indicator:

Not reported Operator CLARK RETAIL ENTERPRISES, INC Private 20030423 Not reported Operator CLARK REFINING AND MARKETING Private 19700101 Not reported Owner CLARK REFINING AND MARKETING Private 19700101 Not reported

19700101 Not reported Not reported Not reported Not reported Not reported Not reported Not reported

Owner CLARK RETAIL ENTERPRISES, INC Private 20030423 Not reported Not reported

Operator

Database(s)

EDR ID Number EPA ID Number

1000888111

CLARK OIL CO (Continued)

CLARK REFINING AND MARKETING Owner/Operator Name: Legal Status: Private Date Became Current: 19700101 Date Ended Current: Not reported **Owner/Operator Address:** Not reported Owner/Operator City,State,Zip: Not reported Owner/Operator Telephone: Not reported Owner/Operator Telephone Ext: Not reported Owner/Operator Fax: Not reported Owner/Operator Email: Not reported Historic Generators: Receive Date: 19800101 Handler Name: CLARK OIL CO Federal Waste Generator Description: Not a generator, verified Not reported State District Owner: Large Quantity Handler of Universal Waste: No Recognized Trader Importer: No Recognized Trader Exporter: No Spent Lead Acid Battery Importer: No Spent Lead Acid Battery Exporter: No Current Record: No Non Storage Recycler Activity: Not reported Electronic Manifest Broker: Not reported Receive Date: 19940404 CLARK OIL CO Handler Name: Federal Waste Generator Description: Small Quantity Generator State District Owner: Not reported Large Quantity Handler of Universal Waste: No Recognized Trader Importer: No Recognized Trader Exporter: No Spent Lead Acid Battery Importer: No Spent Lead Acid Battery Exporter: No Current Record: No Non Storage Recycler Activity: Not reported Electronic Manifest Broker: Not reported Receive Date: 20021231 Handler Name: CLARK OIL CO Federal Waste Generator Description: Conditionally Exempt Small Quantity Generator State District Owner: Not reported Large Quantity Handler of Universal Waste: No Recognized Trader Importer: No Recognized Trader Exporter: No Spent Lead Acid Battery Importer: No Spent Lead Acid Battery Exporter: No Current Record: Yes Non Storage Recycler Activity: Not reported Electronic Manifest Broker: Not reported

List of NAICS Codes and Descriptions: NAICS Code: 44711 NAICS Description: GASOLINE STATIONS WITH CONVENIENCE STORES

TC6947026.2s Page 148

Database(s)

EDR ID Number EPA ID Number

	CLARK OIL CO (Cor	ntinued)			1000888111
	Facility Has Receiv Violations:	ed Notices of Violations:	No Violations Found		
	Evaluation Action S Evaluations:	Summary:	No Evaluations Found		
	FINDS: Registry ID:	110003563527			
	Click Here:				
	Environmental Inter	Conservation and Rec events and activities re and treat, store, or disp program staff to track t corrective action activit	l information system that supports the Resource overy Act (RCRA) program through the tracking of elated to facilities that generate, transport, pose of hazardous waste. RCRAInfo allows RCRA the notification, permit, compliance, and ties required under RCRA.		
	ECHO: Envid: Registry ID: DFR URL: Name: Address: City,State,Zip:	- - - - -	iil in the EDR Site Report. 1000888111 110003563527 http://echo.epa.gov/detailed-facility-report?fid=1100 CLARK OIL CO 1912 PINE GROVE AVE PORT HURON, MI 48060)03563527	
K49 SSE < 1/8 0.077 mi. 405 ft. Relative: Lower	ADMIRAL PETROLE 1912 PINE GROVE A PORT HURON, MI 48 Site 5 of 6 in cluster	VE 3060	MII	MI LUST MI UST MI AUL NVENTORY MI SPILLS MI BEA MI WDS	U003330005 N/A
Actual: 597 ft.	LUST: Name: Address: City,State,Zip: Facility ID: Source: Owner Name: Owner Address: Owner City,St,Zi Owner Contact: Owner Phone: Country: District: Site Name: Latitude: Longitude: Date of Collection Method of Collection	1912 PINE G PORT HURC 00012362 STATE OF M AdmiralPetro Not reported p: UNKNOWN, Not reported USA Warren Clark Oil #63 42.99450 -82.43337 n: 02/25/2009	DN, MI 48060- IICHIGAN leum II, LLC MI		

Database(s)

EDR ID Number EPA ID Number

ADMIRAL PETROLEUM II LLC #5873 (Continued)

Accuracy:	40
Accuracy Value Unit:	FEET
Horizontal Data:	NAD83
Point Line Area:	POINT
Desc Category:	Plant Entrance (Freight)
0,1	
Regulatory Program:	Not reported
Risk Condition:	Not reported
Project Manager:	Not reported
Senate District:	Not reported
House District:	Not reported
US Congressional District:	Not reported
	0.4004.04
Leak Number:	C-1834-91
Release Date:	09/04/1991
Substance Released:	Unknown
Release Status:	Closed
Release Closed Date:	01/17/2018
UST:	
Name:	ADMIRAL PETROLEUM II LLC #5873
Address:	1912 PINE GROVE AVE
City,State,Zip:	PORT HURON 48060-3122
Facility Type:	ACTIVE
Facility ID:	00012362
Owner Name:	
Owner Address:	8565 MAGELLAN PKWY, STE 400
Owner City:	RICHMOND
Owner State:	VA
Owner Zip:	23227
Owner Contact:	Not reported
Owner Phone:	6168376218
Contact:	Brett Lemmen
Contact Phone:	(616) 640-6339
Date of Collection:	02/25/2009
Accuracy:	40
Horizontal Datum:	NAD83
Accuracy Value Unit:	FEET
Source:	STATE OF MICHIGAN
Point Line Area:	POINT
Desc Category:	-
Method of Collection:	Plant Entrance (Freight)
	GPS Code Meas. Standard Positioning Service SA Off
District:	Region 1 - SE Michigan District Office
Tank ID:	4
Capacity:	12000
Tank Status:	Currently In Use
Substance:	Gasoline
Install Date:	09/09/1991
Remove Date:	Not reported
Tank Number:	Not reported
Tank Details Compartment	
Tank Release Detection:	Not reported
Pipe Release Detection:	Not reported
Piping Material:	Not reported
Piping Type:	Not reported
Tank Construction:	Not reported
Impressed Device:	Not reported
Latitude:	42.99450
Longitude:	-82.43337
Longitude.	-02.40007

Name:

Name:

Owner Contact:

Date of Collection:

Horizontal Datum:

Owner Phone:

Contact: Contact Phone:

Accuracy:

MAP FINDINGS

Database(s)

EDR ID Number **EPA ID Number**

ADMIRAL PETROLEUM II LLC #5873 (Continued)

ADMIRAL PETROLEUM II LLC #5873 1912 PINE GROVE AVE Address: City,State,Zip: PORT HURON 48060-3122 Facility Type: ACTIVE Facility ID: 00012362 **Owner Name:** Not reported Owner Address: Owner City: RICHMOND Owner State: VA Owner Zip: 23227 **Owner Contact:** Not reported 6168376218 Owner Phone: Brett Lemmen Contact: Contact Phone: (616) 640-6339 Date of Collection: 02/25/2009 Accuracy 40 Horizontal Datum: NAD83 Accuracy Value Unit: FEET Source: Point Line Area: POINT Desc Category: Method of Collection: District: Tank ID: 3 12000 Capacity: Currently In Use Tank Status: Gasoline Substance: Install Date: 09/09/1991 Remove Date: Not reported Tank Number: Not reported Tank Details Compartments: Not reported Tank Release Detection: Not reported Pipe Release Detection: Not reported **Piping Material:** Not reported Piping Type: Not reported Tank Construction: Not reported Impressed Device: Not reported Latitude: 42.99450 Longitude: -82.43337 Address: City,State,Zip: ACTIVE Facility Type: Facility ID: 00012362 Owner Name: Not reported Owner Address: Owner City: RICHMOND Owner State: VA Owner Zip: 23227

NAD83

8565 MAGELLAN PKWY, STE 400 STATE OF MICHIGAN Plant Entrance (Freight) GPS Code Meas. Standard Positioning Service SA Off Region 1 - SE Michigan District Office ADMIRAL PETROLEUM II LLC #5873 1912 PINE GROVE AVE PORT HURON 48060-3122 8565 MAGELLAN PKWY, STE 400 Not reported 6168376218 Brett Lemmen (616) 640-6339 02/25/2009 40

Database(s)

EDR ID Number EPA ID Number

ADMIRAL PETROLEUM II LLC #5873 (Continued)

U003330005

Accuracy Value Unit: FEET STATE OF MICHIGAN Source: POINT Point Line Area: Desc Category: Plant Entrance (Freight) GPS Code Meas. Standard Positioning Service SA Off Method of Collection: Region 1 - SE Michigan District Office District: Tank ID: 2 Capacity: 7500 Tank Status: Removed from Ground Substance: Gasoline 05/02/1960 Install Date: 09/03/1991 Remove Date: Tank Number: Not reported Tank Details Compartments: Not reported Tank Release Detection: Not reported Pipe Release Detection: Not reported **Piping Material:** Not reported Piping Type: Not reported Tank Construction: Not reported Impressed Device: Not reported 42.99450 Latitude: Longitude: -82.43337 Name: ADMIRAL PETROLEUM II LLC #5873 Address: 1912 PINE GROVE AVE City,State,Zip: PORT HURON 48060-3122 Facility Type: ACTIVE Facility ID: 00012362 **Owner Name:** Not reported 8565 MAGELLAN PKWY, STE 400 Owner Address: RICHMOND Owner City: **Owner State:** VA Owner Zip: 23227 **Owner Contact:** Not reported Owner Phone: 6168376218 Brett Lemmen Contact: Contact Phone: (616) 640-6339 Date of Collection: 02/25/2009 Accuracy: 40 NAD83 Horizontal Datum: Accuracy Value Unit: FEET STATE OF MICHIGAN Source: Point Line Area: POINT Desc Category: Plant Entrance (Freight) GPS Code Meas. Standard Positioning Service SA Off Method of Collection: Region 1 - SE Michigan District Office District: Tank ID: 1 Capacity: 7500 Tank Status: Removed from Ground Gasoline Substance: Install Date: 05/02/1960 Remove Date: 09/03/1991 Tank Number: Not reported Tank Details Compartments: Not reported Tank Release Detection: Not reported Pipe Release Detection: Not reported **Piping Material:** Not reported

Database(s)

EDR ID Number EPA ID Number

U003330005

ADMIRAL PETROLEUM II LLC #5873 (Continued)

Piping Type:	Not reported
Tank Construction:	Not reported
Impressed Device:	Not reported
Latitude:	42.99450
Longitude:	-82.43337

AUL:

4	JL:		
	Name:		CLARK OIL #635
	Address:		1912 PINE GROVE AVENUE
	City,State,Zip:		PORT HURON (CITY OF), MI 48060
	Status:		Pending
	Site Name:		Not reported
	Property:		Off-Site
	Land Use Restriction Type:		MDOT
	Program Type:		Part 213
	Program Support Assigned User:		Not reported
	Program Support Assigned Date:		Not reported
	Legal Description Of Property:		Not reported
	Based On The Deg Ref #:		19121317010
	MDEQ Reference Number:		MDOT-RRD-213-17-010
	Property Or Description Restricted Area	•	Not reported
	Lead Division:	•	RRD
	File Name Of Hyperlinked Legal Doc:		Not reported
	Mapped Polygons Area In Acres:		Not reported
	Mapped Polygons Area In Square Miles		Not reported
	Date Data Entry Started:		Not reported
	Date Data Entry Finished:		Not reported
	Individual Or Staff Assoc With The Map	ning:	Not reported
	Program Used To Map Restricted Featu		Not reported
	Date Legal Paperwork Stamped/Filed/R		Not reported
	Commercial I Land Use Restriction:	egister Or Deeds.	0
	Commercial li Land Use Restriction:		0
	Commercial li Land Use Restriction:		0
	Commercial IV Land Use Restriction:		0
			-
	Industrial Land Use Restriction:		0
	Residential Land Use Restriction:		0
	Recreational Land Use Restriction:		0
	Multiple Land-Use Restrictions:		0
	Site Specific Restrictions:		0
	Groundwater Consumption Restrictions		0
	Groundwater Contact Restrictions:	_	0
	Special Well Construction Requirement	S:	0
	Special Building Restrictions:	•	0
	Excavation And Soil Movement Restrict	ions:	0
	Soil Movement Requirements:		0
	There Is A Restriction On All Construction		0
	Monitoring Well Protected, No Tamperir	ng Or Removal:	0
	There Is An Exposure Barrier In Place:		0
	There Is A Health And Safety Plan:		0
	There Is A Permanent Marker On The S		0
	Comment:		ence number was requested by Holly Fett of ARCADIS -
		Nick Ekel	
	Map Comments:	Not reported	
	Name:		CLARK OIL #635
	Address:		1912 PINE GROVE AVENUE
	City,State,Zip:		PORT HURON (CITY OF), MI 48060

Database(s)

EDR ID Number EPA ID Number

U003330005

ADMIRAL PETROLEUM II LLC #5873 (Continued)

Township:

Data Source:

Location ID:

Lust Name:

Latitude:

Regulatory Progra@t3 Release Status: Closed

District:

Port Huron

42.99450159

Risks Not Determined

Warren

40279 Clark Oil #635

Project Manager: Kohloff, Courtney

Status: Pending Not reported Site Name: Property: On-Site Land Use Restriction Type: RC Program Type: Part 213 Program Support Assigned User: Not reported Program Support Assigned Date: Not reported Legal Description Of Property: Not reported Based On The Deg Ref #: 11121317101 MDEQ Reference Number: RC-RRD-213-17-101 Property Or Description Restricted Area: Not reported Lead Division: RRD File Name Of Hyperlinked Legal Doc: Not reported Mapped Polygons Area In Acres: Not reported Mapped Polygons Area In Square Miles: Not reported Date Data Entry Started: Not reported Not reported Date Data Entry Finished: Individual Or Staff Assoc With The Mapping: Not reported Program Used To Map Restricted Features: Not reported Date Legal Paperwork Stamped/Filed/Register Of Deeds: Not reported Commercial I Land Use Restriction: 0 Commercial li Land Use Restriction: 0 Commercial Iii Land Use Restriction: 0 Commercial Iv Land Use Restriction: 0 Industrial Land Use Restriction: 0 Residential Land Use Restriction: 0 Recreational Land Use Restriction: 0 Multiple Land-Use Restrictions: 0 0 Site Specific Restrictions: Groundwater Consumption Restrictions: 0 Groundwater Contact Restrictions: 0 Special Well Construction Requirements: 0 Special Building Restrictions: 0 **Excavation And Soil Movement Restrictions:** 0 Soil Movement Requirements: 0 There Is A Restriction On All Construction: 0 Monitoring Well Protected, No Tampering Or Removal: 0 There Is An Exposure Barrier In Place: 0 There Is A Health And Safety Plan: 0 There Is A Permanent Marker On The Site: 0 Comment: 20170608 - Reference number was requested by Adam Richmond of ARCADIS - Nick Ekel Map Comments: Not reported INVENTORY: ADMIRAL PETROLEUM II LLC #5873 Name: Address: 1912 PINE GROVE AVE City,State,Zip: PORT HURON, MI 48060

Database(s)

EDR ID Number EPA ID Number

U003330005

ADMIRAL PETROLEUM II LLC #5873 (Continued)

Longitude: -82.43337044

PEAS:

Name: Not reported 1912 PINE GROVE AVE Address: City,State,Zip: PORT HURON, MI Incident Date: 2010-08-30 00:00:00 Office Status: OFFICE HOURS Initials of Incoming Operator: RMV Time Received by DNRE Staff: Not reported Time Occur: Not reported Date Of PEAS Call: Not reported Complainant / Company: Not reported 1912 PINE GROVE AVE Complainant Address: Company Involved: ADMIRL GAS STATION DEQ Division Involved: Not reported WAS PUTTING GAS AND HAD IT ON AUTOMATIC SHUT OFF AND WAS WASHING Incident Description: WINDOWS AND TURNED AROUND AND IT STARTED OVER FLOWING AND SPILLED ABOUT 2-3 GALLONS Incident Description: Not reported Incident Description: Not reported Incident Description: Not reported Description: Not reported Date Discovered: 8/27/2010 1730 HOURS Time Discovered: Office/After Hours: Not reported Party Involved - Phone 1: Not reported Party Involved - Phone 2: Not reported Ongoing?: Not reported Release Secured: Not reported Source: Not reported Not reported Source decode: Lead Division 2: Not reported Party Involved Type: Not reported Latitude: Not reported Longitude: Not reported Not reported Release/Incident Ctrl: Release/Incident Ctrl Detail: Not reported Not reported Special Referral: BEA: Name: ADMIRAL PETROLEUM II LLC #5873 Address: 1912 PINE GROVE AVE PORT HURON, MI 48060 City,State,Zip: Secondary Address: Not reported **BEA Number:** Not reported District: Not reported Date Received: 07/27/2006 Not reported Submitter Name: Not reported Petition Determination: Petition Disclosure: Not reported Not reported Category:

Not reported

Determination 20107A:

Division Assigned:

Reviewer:

Location ID:

Not reported Not reported 00012362

TC6947026.2s Page 155

Database(s)

EDR ID Number EPA ID Number

ADMIRAL PETROLEUM II LLC #5873 (Continued) U003330005 Submittal Type: **Baseline Environmental Assessment** Submittal Number: B200603237LV Approval Status: **RRD** Received Workflow Status: Submitted Date Submitted: 2006-07-27 14:07:20 Date Completed: Not reported Port Huron Township: Work Unit: Warren Records Manager: Box 243, To Lansing on 7/15/16. BEA was originally Comments: received on July 20, 2006 but the Affidavit and Section 1 were wrong. Consultant resubmitted the Affidavit and Section 1 (along with a new Disclosure form for an unknown reason) on July 27, 2006. Paula Brown Category A3 Part 213 Facility ID #0-0012362 REVIEW CONCLUSION: BEA is entirely of previously identified concerns, and further follow up is required by the liable party. Admiral Petroleum Organization: Contact: Compliance, Inc. Submitter Contact Contact Type: ADMIRAL PETROLEUM II LLC #5873 Name: Address: 1912 PINE GROVE AVE City,State,Zip: PORT HURON, MI 48060 Secondary Address: Not reported **BEA Number:** Not reported Not reported District: 06/07/2019 Date Received: Submitter Name: Not reported Petition Determination: Not reported Petition Disclosure: Not reported Category: Not reported Determination 20107A: Not reported Reviewer: Not reported **Division Assigned:** Not reported Location ID: 00012362 **Baseline Environmental Assessment** Submittal Type: Submittal Number: 00012362-BEA-1 Approval Status: **RRD** Received Workflow Status: Submitted 2019-06-17 11:43:11 Date Submitted: Date Completed: 5/16/2019 Township: Port Huron Work Unit: Warren Comments: Not reported Wadhams Development Co. Organization: Contact: Lawrence, Kyle Contact Type: Owner WDS: CLARK OIL CO Name: Address: 1912 PINE GROVE AVE City,State,Zip: PORT HURON, MI 48060 Site Id: MI0000198531 WMD Id: 390747 Site Specific Name: CLARK OIL CO 0635 Mailing Address: 3003 BUTTERFIELD ROAD Mailing City/State/Zip: 60523 Mailing County: Not reported

TC6947026.2s Page 156

Database(s) EPA

EDR ID Number EPA ID Number

50 NNE < 1/8 0.078 mi. 410 ft.	MI DEPT/STATE POLICE 2510 10TH AVE PORT HURON, MI 48060		RCRA NonGen / NLR	1012180217 MIK265335687
Relative: Lower Actual: 598 ft.	RCRA NonGen / NLR: Date Form Received by Agency: Handler Name: Handler Address:	MI DEPT/STATE POLICE	20090810 2510 10TH AVE	
	Handler City,State,Zip: EPA ID: Contact Name: Contact Address: Contact City,State,Zip:		PORT HURON, MI 48060 MIK265335687 PAT DAUGHERTY 2510 10TH AVE PORT HURON, MI 48060	
	Contact Telephone: Contact Fax: Contact Email: Contact Title:		586-623-2962 Not reported Not reported Not reported	
	EPA Region: Land Type: Federal Waste Generator Descriptio Non-Notifier: Biennial Report Cycle:	n:	05 State Not a generator, verified Not reported Not reported	
	Accessibility: Active Site Indicator: State District Owner: State District:		Not reported Not reported Not reported Not reported	
	Mailing Address: Mailing City,State,Zip: Owner Name: Owner Type: Operator Name:		36725 DIVISION RD RICHMOND, MI 48062 MICHIGAN STATE POLICE State MICHIGAN STATE POLICE	
	Operator Type: Short-Term Generator Activity: Importer Activity: Mixed Waste Generator:		State No No No	
	Transporter Activity: Transfer Facility Activity: Recycler Activity with Storage: Small Quantity On-Site Burner Exen Smelting Melting and Refining Furna		No No No No	
	Underground Injection Control: Off-Site Waste Receipt: Universal Waste Indicator: Universal Waste Destination Facility		No No No	
	Federal Universal Waste: Active Site Fed-Reg Treatment Stor Active Site Converter Treatment sto Active Site State-Reg Treatment Sto	age and Disposal Facility: rage and Disposal Facility:	No Not reported Not reported Not reported	
	Active Site State-Reg Handler: Federal Facility Indicator: Hazardous Secondary Material Indic Sub-Part K Indicator: Commercial TSD Indicator:	cator:	 Not reported NN Not reported No	
	Treatment Storage and Disposal Typ 2018 GPRA Permit Baseline: 2018 GPRA Renewals Baseline: Permit Renewals Workload Universe		Not reported Not on the Baseline Not on the Baseline Not reported	

Database(s)

EDR ID Number EPA ID Number

MI DEPT/STATE POLICE (Continued)

Permit Workload Universe:	Not reported
Permit Progress Universe:	Not reported
Post-Closure Workload Universe:	Not reported
Closure Workload Universe:	Not reported
202 GPRA Corrective Action Baseline:	No
Corrective Action Workload Universe:	No
Subject to Corrective Action Universe:	No
Non-TSDFs Where RCRA CA has Been Imposed Universe:	No
TSDFs Potentially Subject to CA Under 3004 (u)/(v) Universe:	No
TSDFs Only Subject to CA under Discretionary Auth Universe:	No
Corrective Action Priority Ranking:	No NCAPS ranking
Environmental Control Indicator:	No
Institutional Control Indicator:	No
Human Exposure Controls Indicator:	N/A
Groundwater Controls Indicator:	N/A
Operating TSDF Universe:	Not reported
Full Enforcement Universe:	Not reported
Significant Non-Complier Universe:	No
Unaddressed Significant Non-Complier Universe:	No
Addressed Significant Non-Complier Universe:	No
Significant Non-Complier With a Compliance Schedule Universe:	No
Financial Assurance Required:	Not reported
Handler Date of Last Change:	20110303
Recognized Trader-Importer:	No
Recognized Trader-Exporter:	No
Importer of Spent Lead Acid Batteries:	No
Exporter of Spent Lead Acid Batteries:	No
Recycler Activity Without Storage:	Not reported
Manifest Broker:	Not reported
Sub-Part P Indicator:	No

Hazardous Waste Summary: Waste Code: Waste Description:

D001 IGNITABLE WASTE

Handler - Owner Operator: Owner/Operator Indicator: Owner/Operator Name: Legal Status: Date Became Current: Date Ended Current: Owner/Operator Address: Owner/Operator City,State,Zip: Owner/Operator Telephone: Owner/Operator Telephone Ext: Owner/Operator Fax: Owner/Operator Email:

Owner/Operator Indicator: Owner/Operator Name: Legal Status: Date Became Current: Date Ended Current: Owner/Operator Address: Owner/Operator City,State,Zip: Owner MICHIGAN STATE POLICE State 20090810 Not reported Not reported

Operator MICHIGAN STATE POLICE State 20090810 Not reported Not reported Not reported

L51

NW

Contact Fax:

Contact Email:

Contact Title:

EPA Region:

Federal Waste Generator Description:

Land Type:

Non-Notifier:

Accessibility:

Biennial Report Cycle:

Active Site Indicator:

MAP FINDINGS

Database(s)

EDR ID Number **EPA ID Number**

MI DEPT/STATE POLICE (Continued) 1012180217 Owner/Operator Telephone: Not reported Owner/Operator Telephone Ext: Not reported Owner/Operator Fax: Not reported Owner/Operator Email: Not reported Historic Generators: 20090810 Receive Date: **MI DEPT/STATE POLICE** Handler Name: Federal Waste Generator Description: Not a generator, verified State District Owner: Not reported Large Quantity Handler of Universal Waste: No Recognized Trader Importer: No Recognized Trader Exporter: No Spent Lead Acid Battery Importer: No Spent Lead Acid Battery Exporter: No Current Record: Yes Non Storage Recycler Activity: Not reported Electronic Manifest Broker: Not reported List of NAICS Codes and Descriptions: NAICS Code: 56291 NAICS Description: REMEDIATION SERVICES Facility Has Received Notices of Violations: Violations: No Violations Found **Evaluation Action Summary:** No Evaluations Found **Evaluations:** 3846113 CANADA INC RCRA NonGen / NLR 1007096867 **PINE GROVE & RIVERVIEW** MIK263234445 < 1/8 PORT HURON, MI 48060 0.087 mi. Site 1 of 4 in cluster L 461 ft. **Relative:** RCRA NonGen / NLR: Lower 20060728 Date Form Received by Agency: Handler Name: 3846113 CANADA INC Actual: 600 ft. Handler Address: **PINE GROVE & RIVERVIEW** Handler City, State, Zip: PORT HURON, MI 48060 EPA ID: MIK263234445 SANDY JOHNSON Contact Name: Contact Address: **PINE GROVE & RIVERVIEW** PORT HURON, MI 48060 Contact City, State, Zip: Contact Telephone: 403-220-9829

Not reported

Not reported

Not reported

Not reported

Not reported

Not reported

Handler Activities

Not a generator, verified

05

Private

Database(s)

EDR ID Number EPA ID Number

3846113 CANADA INC (Continued)

	NI / / /
State District Owner:	Not reported
State District:	Not reported
Mailing Address:	2815 14TH AVE
Mailing City,State,Zip:	MARKHAM L3P 1H9
Owner Name:	3846113 CANADA INC
Owner Type:	Private
Operator Name:	HIGHLAND TRANSPORT
Operator Type:	Private
Short-Term Generator Activity:	No
Importer Activity:	No
Mixed Waste Generator:	No
Transporter Activity:	No
Transfer Facility Activity:	No
Recycler Activity with Storage:	No
Small Quantity On-Site Burner Exemption:	No
Small adamtry on-Site Burner Exemption: Smelting Melting and Refining Furnace Exemption:	No
Underground Injection Control:	No
Off-Site Waste Receipt:	No
Universal Waste Indicator:	Yes
Universal Waste Destination Facility:	Yes
Federal Universal Waste:	Yes
Active Site Fed-Reg Treatment Storage and Disposal Facility:	Not reported
Active Site Converter Treatment storage and Disposal Facility:	Not reported
Active Site State-Reg Treatment Storage and Disposal Facility:	Not reported
Active Site State-Reg Handler:	
Federal Facility Indicator:	Not reported
Hazardous Secondary Material Indicator:	NN
Sub-Part K Indicator:	Not reported
Commercial TSD Indicator:	No
Treatment Storage and Disposal Type:	Not reported
2018 GPRA Permit Baseline:	Not on the Baseline
2018 GPRA Renewals Baseline:	Not on the Baseline
Permit Renewals Workload Universe:	Not reported
Permit Workload Universe:	Not reported
Permit Progress Universe:	Not reported
Post-Closure Workload Universe:	Not reported
Closure Workload Universe:	Not reported
202 GPRA Corrective Action Baseline:	No
Corrective Action Workload Universe:	No
Subject to Corrective Action Universe:	No
Non-TSDFs Where RCRA CA has Been Imposed Universe:	No
TSDFs Potentially Subject to CA Under 3004 (u)/(v) Universe:	No
TSDFs Only Subject to CA under Discretionary Auth Universe:	No
Corrective Action Priority Ranking:	No NCAPS ranking
Environmental Control Indicator:	No
Institutional Control Indicator:	No
Human Exposure Controls Indicator:	N/A
Groundwater Controls Indicator:	N/A
Operating TSDF Universe:	Not reported
Full Enforcement Universe:	Not reported
Significant Non-Complier Universe:	No
Unaddressed Significant Non-Complier Universe:	No
Addressed Significant Non-Complier Universe:	No
Significant Non-Complier With a Compliance Schedule Universe:	No
Financial Assurance Required:	Not reported
Handler Date of Last Change:	20110303
Recognized Trader-Importer:	No

1007096867

Database(s)

EDR ID Number EPA ID Number

1007096867

3846113 CANADA INC	(Continued)
--------------------	-------------

Recognized Trader-Exporter:
Importer of Spent Lead Acid Batteries:
Exporter of Spent Lead Acid Batteries:
Recycler Activity Without Storage:
Manifest Broker:
Sub-Part P Indicator:

Hazardous Waste Summary: Waste Code: Waste Description:

D001 IGNITABLE WASTE

Handler - Owner Operator: Owner/Operator Indicator: Owner/Operator Name: Legal Status: Date Became Current: Date Ended Current: Owner/Operator Address: Owner/Operator City,State,Zip: Owner/Operator Telephone: Owner/Operator Telephone Ext: Owner/Operator Fax: Owner/Operator Email:

Owner/Operator Indicator: Owner/Operator Name: Legal Status: Date Became Current: Date Ended Current: Owner/Operator Address: Owner/Operator Telephone: Owner/Operator Telephone Ext: Owner/Operator Fax: Owner/Operator Email:

Owner/Operator Indicator: Owner/Operator Name: Legal Status: Date Became Current: Date Ended Current: Owner/Operator Address: Owner/Operator City,State,Zip: Owner/Operator Telephone: Owner/Operator Telephone Ext: Owner/Operator Fax: Owner/Operator Email:

Owner/Operator Indicator: Owner/Operator Name: Legal Status: Date Became Current: Date Ended Current: Owner/Operator Address: Owner/Operator City,State,Zip: Operator HIGHLAND TRANSPORT Private 20010503 Not reported Owner

No No

No Not reported Not reported No

3846113 CANADA INC Private 20010503 Not reported Not reported

Operator HIGHLAND TRANSPORT Private 20010503 Not reported Not reported

Owner 3846113 CANADA INC Private 20010503 Not reported Not reported Not reported

Database(s)

EDR ID Number EPA ID Number

3846113 CANADA INC (Continued)

Owner/Operator Telephone: Owner/Operator Telephone Ext: Owner/Operator Fax: Owner/Operator Email:

Owner/Operator Indicator: Owner/Operator Name: Legal Status: Date Became Current: Date Ended Current: Owner/Operator Address: Owner/Operator City,State,Zip: Owner/Operator Telephone: Owner/Operator Telephone Ext: Owner/Operator Fax: Owner/Operator Email:

Owner/Operator Indicator: Owner/Operator Name: Legal Status: Date Became Current: Date Ended Current: Owner/Operator Address: Owner/Operator Telephone: Owner/Operator Telephone Ext: Owner/Operator Fax: Owner/Operator Email:

Historic Generators: Receive Date: Handler Name: 3846113 CANADA INC Federal Waste Generator Description: State District Owner: Large Quantity Handler of Universal Waste: Recognized Trader Importer: Recognized Trader Exporter: Spent Lead Acid Battery Importer: Spent Lead Acid Battery Exporter: Current Record: Non Storage Recycler Activity: Electronic Manifest Broker:

Receive Date: Handler Name: 3846113 CANADA INC Federal Waste Generator Description: State District Owner: Large Quantity Handler of Universal Waste: Recognized Trader Importer: Recognized Trader Exporter: Spent Lead Acid Battery Importer: Spent Lead Acid Battery Exporter: Current Record: Non Storage Recycler Activity: Electronic Manifest Broker:

Receive Date:

Not reported Not reported Not reported Not reported

Operator HIGHLAND TRANSPORT Private 20010503 Not reported Not reported

Owner 3846113 CANADA INC Private 20010503 Not reported Not reported

20020823

Not a generator, verified Not reported No No No No No Not reported Not reported

20060728

Not a generator, verified Not reported Yes No No No Yes Not reported Not reported

20020910

1007096867

	MAP FIND	DINGS		
Site			Database(s)	EDR ID Number EPA ID Number
3846113 CANADA INC (Continued)				1007096867
Federal Waste Generator Description State District Owner:	n:	Not a generator, verified Not reported Yes No No No No No Not reported Not reported		
List of NAICS Codes and Descriptions: NAICS Code: NAICS Description:	56291 REMEDIATION S	SERVICES		
Facility Has Received Notices of Violati Violations:	ons:	No Violations Found		
Evaluation Action Summary: Evaluations:		No Evaluations Found		
	 3846113 CANADA INC (Continued) Handler Name: 3846113 C/ Federal Waste Generator Descriptio State District Owner: Large Quantity Handler of Universal Recognized Trader Importer: Recognized Trader Exporter: Spent Lead Acid Battery Importer: Spent Lead Acid Battery Exporter: Current Record: Non Storage Recycler Activity: Electronic Manifest Broker: List of NAICS Codes and Descriptions: NAICS Description: Facility Has Received Notices of Violati Violations: Evaluation Action Summary: 	Site State S	3846113 CANADA INC (Continued) Handler Name: 3846113 CANADA INC Federal Waste Generator Description: Not a generator, verified State District Owner: Not reported Large Quantity Handler of Universal Waste: Yes Recognized Trader Importer: No Recognized Trader Exporter: No Spent Lead Acid Battery Importer: No Spent Lead Acid Battery Exporter: No Spent Lead Acid Battery Exporter: No Non Storage Recycler Activity: Not reported Electronic Manifest Broker: Not reported List of NAICS Codes and Descriptions: NAICS Description: NAICS Description: REMEDIATION SERVICES Facility Has Received Notices of Violations: No Violations Found Violations: No Violations Found	Site Database(s) Stock Stock <

L52 NW < 1/8 0.089 mi. 468 ft.	WILTONS TV & APPLIANCE INC 2703 PINE GROVE AVE PORT HURON, MI 48060 Site 2 of 4 in cluster L		MI UST	U003320010 N/A
Relative: Lower Actual: 600 ft.	UST: Name: Address: City,State,Zip: Facility Type: Facility Type: Facility ID: Owner Name: Owner Address: Owner City: Owner City: Owner State: Owner Zip: Owner Zip: Owner Contact: Owner Phone: Contact: Contact Phone: Date of Collection: Accuracy: Horizontal Datum: Accuracy Value Unit: Source: Point Line Area: Desc Category: Method of Collection: District: Tank ID:	WILTONS TV & APPLIANCE INC 2703 PINE GROVE AVE PORT HURON 48060-2872 CLOSED 00003415 WILTONS TV & APPLIANCES INC 2703 PINE GROVE AVE PORT HURON MI 48060-2872 Not reported 3139829549 ERWIN WILTON (313) 982-9549 01/11/2001 100 NAD83 FEET STATE OF MICHIGAN POINT Plant Entrance (Freight) Address Matching-House Number Region 1 - SE Michigan District Office 1		

Map ID		MAP FINDINGS	h		
Direction Distance Elevation	Site			Database(s)	EDR ID Number EPA ID Number
	WILTONS TV & APPLIANCE INC (Conti	inued)			U003320010
	Capacity:	1000			
	Tank Status:	Removed from Ground			
	Substance: Install Date:	Gasoline 04/29/1976			
	Remove Date:	07/06/1990			
	Tank Number:	Not reported			
	Tank Details Compartments:	Not reported			
	Tank Release Detection: Pipe Release Detection:	Not reported Not reported			
	Piping Material:	Not reported			
	Piping Type:	Not reported			
	Tank Construction:	Not reported			
	Impressed Device: Latitude:	Not reported 43.00457			
	Longitude:	-82.44190			
L53	FAMILY DOLLAR STORES			RCRA-VSQG	1018157611
NW	2700 PINE GROVE AVE				MIK464904412
< 1/8 0.090 mi.	PORT HURON, MI 48060				
473 ft.	Site 3 of 4 in cluster L				
Relative:	RCRA-VSQG:		00450504		
Lower	Date Form Received by Agency: Handler Name:	FAMILY DOLLAR STORES	20150521		
Actual: 600 ft.	Handler Address:	TAMIET DOLLAR OTOREO	2700 PINE GRO	/E AVE	
	Handler City,State,Zip:		PORT HURON, N	11 48060	
	EPA ID:		MIK464904412	T	
	Contact Name: Contact Address:		KEVIN STRAIGH Not reported	I	
	Contact City,State,Zip:		Not reported		
	Contact Telephone:		704-708-1909		
	Contact Fax:		Not reported		
	Contact Email: Contact Title:		Not reported	MILYDOLLAR.CC	JIVI
	EPA Region:		05		
	Land Type:		Private		_
	Federal Waste Generator Descriptio Non-Notifier:	n:		mpt Small Quantity	y Generator
	Biennial Report Cycle:		Not reported Not reported		
	Accessibility:		Not reported		
	Active Site Indicator:		Handler Activities		
	State District Owner: State District:		Not reported Not reported		
	Mailing Address:		PO BOX 1017		
	Mailing City,State,Zip:		CHARLOTTE, NO		
	Owner Name:		FAMILY DOLLAR	STORES	
	Owner Type: Operator Name:		Private FAMILY DOLLAR	STORES	
	Operator Type:		Private	_ v	
	Short-Term Generator Activity:		No		
	Importer Activity:		No		
	Mixed Waste Generator: Transporter Activity:		No No		
	Transfer Facility Activity:		No		
	Recycler Activity with Storage:		No		
	Small Quantity On-Site Burner Exem		No		
	Smelting Melting and Refining Furna	ice Exemption:	No		

Elevation Site

Map ID

MAP FINDINGS

Database(s)

EDR ID Number EPA ID Number

FAMILY DOLLAR STORES (Continued)

Underground Injection Control:	No
Off-Site Waste Receipt:	No
Universal Waste Indicator:	No
Universal Waste Destination Facility:	No
Federal Universal Waste:	No
Active Site Fed-Reg Treatment Storage and Disposal Facility:	Not reported
Active Site Converter Treatment storage and Disposal Facility:	Not reported
Active Site State-Reg Treatment Storage and Disposal Facility:	Not reported
Active Site State-Reg Handler:	
Federal Facility Indicator:	Not reported
Hazardous Secondary Material Indicator:	NN .
Sub-Part K Indicator:	Not reported
Commercial TSD Indicator:	No
Treatment Storage and Disposal Type:	Not reported
2018 GPRA Permit Baseline:	Not on the Baseline
2018 GPRA Renewals Baseline:	Not on the Baseline
Permit Renewals Workload Universe:	Not reported
Permit Workload Universe:	Not reported
Permit Progress Universe:	Not reported
Post-Closure Workload Universe:	
	Not reported
Closure Workload Universe:	Not reported
202 GPRA Corrective Action Baseline:	No
Corrective Action Workload Universe:	No
Subject to Corrective Action Universe:	No
Non-TSDFs Where RCRA CA has Been Imposed Universe:	No
TSDFs Potentially Subject to CA Under 3004 (u)/(v) Universe:	No
TSDFs Only Subject to CA under Discretionary Auth Universe:	No
Corrective Action Priority Ranking:	No NCAPS ranking
Environmental Control Indicator:	No
Institutional Control Indicator:	No
Human Exposure Controls Indicator:	N/A
Groundwater Controls Indicator:	N/A
Operating TSDF Universe:	Not reported
Full Enforcement Universe:	Not reported
Significant Non-Complier Universe:	No
Unaddressed Significant Non-Complier Universe:	No
Addressed Significant Non-Complier Universe:	No
Significant Non-Complier With a Compliance Schedule Universe:	No
Financial Assurance Required:	Not reported
Handler Date of Last Change:	20150609
Recognized Trader-Importer:	No
Recognized Trader-Exporter:	No
Importer of Spent Lead Acid Batteries:	No
Exporter of Spent Lead Acid Batteries:	No
Recycler Activity Without Storage:	Not reported
Manifest Broker:	Not reported
Sub-Part P Indicator:	No
oub ran r maiodith.	

Hazardous Waste Summary: Waste Code: Waste Description:

D001 **IGNITABLE WASTE**

Handler - Owner Operator: Owner/Operator Indicator: Owner/Operator Name:

Owner FAMILY DOLLAR STORES

Database(s)

EDR ID Number EPA ID Number

1018157611

FAMILY DOLLAR STORES (Continued)	
Legal Status:	Private
Date Became Current:	19950707
Date Ended Current:	Not reported
Owner/Operator Address:	Not reported
Owner/Operator City,State,Zip:	Not reported
Owner/Operator Telephone:	Not reported
Owner/Operator Telephone Ext:	Not reported
Owner/Operator Fax:	Not reported
Owner/Operator Email:	Not reported
Owner/Operator Indicator:	Operator
Owner/Operator Name:	FAMILY DOLLAR STORES
Legal Status:	Private
Date Became Current:	19950707
Date Ended Current:	Not reported
Owner/Operator Address:	Not reported
Owner/Operator City,State,Zip:	Not reported
Owner/Operator Telephone:	Not reported
Owner/Operator Telephone Ext:	Not reported
Owner/Operator Fax:	Not reported
Owner/Operator Email:	Not reported
	20150521 LAR STORES
Federal Waste Generator Description State District Owner:	Conditionally Exempt Small Quantity Generator Not reported
Large Quantity Handler of Universal	•
Recognized Trader Importer:	No
Recognized Trader Exporter:	No
Spent Lead Acid Battery Importer:	No
Spent Lead Acid Battery Exporter:	No
Current Record:	Yes
Non Storage Recycler Activity:	Not reported
Electronic Manifest Broker:	Not reported
List of NAICS Codes and Descriptions: NAICS Code: NAICS Description:	452990 ALL OTHER GENERAL MERCHANDISE STORES
Facility Has Received Notices of Violati Violations:	ns: No Violations Found
Evaluation Action Summary: Evaluations:	No Evaluations Found

	MAP FINDINGS		
Site		Database(s)	EDR ID Number EPA ID Number
JOES SINCLAIR SERVICE		EDR Hist Auto	1021580480
1310 LYON ST PORT HURON, MI 48060			N/A
Site 6 of 6 in cluster K			
EDR Hist Auto			
1970 JOES SINCLAIR SERVICE	Gasoline Service Stations		
STAR LOCATION #1325 1839 RIVERSIDE DR PORT HURON, MI 48060		MI UST	U004181358 N/A
UST: Name: Address: City,State,Zip: Facility Type: Facility ID: Owner Name: Owner Address: Owner Address: Owner City: Owner Contact: Owner Zip: Owner Contact: Owner Phone: Contact: Contact Phone: Date of Collection: Accuracy: Horizontal Datum: Accuracy Value Unit: Source: Point Line Area: Desc Category: Method of Collection: District: Tank ID: Capacity: Tank Status: Substance: Install Date: Remove Date: Tank Number: Tank Number: Tank Details Compartments: Tank Release Detection: Pipe Release Detection: Piping Material: Piping Type: Tank Construction:	STAR LOCATION #1325 1839 RIVERSIDE DR PORT HURON 48060-3248 CLOSED 00010332 OWNER ADDRESS UNKNOWN NOT RECORDED NOT RECORDED XX 99999 Not reported Not reported		
	JOES SINCLAIR SERVICE 1310 LYON ST PORT HURON, MI 48060 Site 6 of 6 in cluster K EDR Hist Auto Year: Name: 1969 JOES SINCLAIR SERVICE 1970 JOES SINCLAIR SERVICE 1971 JOES SINCLAIR SERVICE 1971 JOES SINCLAIR SERVICE STAR LOCATION #1325 1839 RIVERSIDE DR PORT HURON, MI 48060 UST: Name: Address: City, State, Zip: Facility Type: Facility Type: Facility ID: Owner Address: Owner Address: Owner City: Owner Address: Owner Contact: Owner Address: Owner Contact: Owner Phone: Contact: Contact Phone: Contact: Contact Phone: Contact: Contact Phone: Contact: Contact Phone: Contact: Contact Phone: Contact: Contact Phone: Date of Collection: Accuracy Value Unit: Source: Point Line Area: Desc Category: Method of Collection: District: Tank ID: Capacity: Tank Status: Substance: Install Date: Remove Date: Tank Number: Tank Release Detection: Pipe Release Detection: Piping Material: Piping Type:	Site Site	Site Database() Site Detabase() JOES SINCLAR SERVICE 1310 LYON ST PORT HURON, MI 48060 EDR Hist Auto Site 6 of 6 in cluster K EDR Hist Auto Yes: NICES SINCLAR SERVICE Type: (Second Service Stations 1970) JOES SINCLAR SERVICE Gasoline Service Stations 1971) JOES SINCLAR SERVICE STAR LOCATION #1325 1338 NUTERSIDE DR PORT HURON, MI 48060 MI UST Star Location #1325 1338 NUTERSIDE DR PORT HURON, MI 48060 MI UST Star Location #1325 1338 NUTERSIDE DR PORT HURON, MI 48060 MI UST VST: Name: Star Location #1325 Midness: Owner Name: OWNER ADDRESS UNKNOWN MI UST Owner Adress: OWNER ADDRESS UNKNOWN MI UST Owner Adress: Not reported Address: Not reported Address: Owner Zip: Wite Ported Address: Not reported Address: Owner Zip: Not reported Address: Not reported Address: Owner Zip: Not reported Address: Not reported Address: Address: Not reported Address: Not reported Address: Dead Like Area: Not reported Address: Not reported Address: Dead Like Area: Not reported Address: Not reported A

Database(s)

EDR ID Number EPA ID Number

STAR LOCATION #1325 (Continued)

Name: STAR LOCATION #1325 Address: 1839 RIVERSIDE DR City,State,Zip: PORT HURON 48060-3248 Facility Type: CLOSED Facility ID: 00010332 OWNER ADDRESS UNKNOWN **Owner Name:** Owner Address: NOT RECORDED Owner City: NOT RECORDED Owner State: ΧХ Owner Zip: 99999 Not reported **Owner Contact:** Owner Phone: Not reported Contact: Not reported Contact Phone: Not reported Not reported Date of Collection: Not reported Accuracy Not reported Horizontal Datum: Accuracy Value Unit: Not reported Source: Not reported Point Line Area: Not reported Desc Category: Not reported Method of Collection: Not reported District: Not reported Tank ID: 1 1000 Capacity: Tank Status: Removed from Ground Gasoline Substance: Install Date: 05/01/1965 05/01/1981 Remove Date: Tank Number: Not reported Tank Details Compartments: Not reported Not reported Tank Release Detection: Pipe Release Detection: Not reported **Piping Material:** Not reported Not reported Piping Type: Tank Construction: Not reported Impressed Device: Not reported Latitude: Not reported Longitude: Not reported

UST 2:

51 Z.	
Name:	STAR LOCATION #1325
Address:	1839 RIVERSIDE DR
City,State,Zip:	PORT HURON, MI 48060-3248
Region:	Not reported
Owner Name:	Not reported
Owner Address:	Not reported
Owner City:	Not reported
Owner State:	Not reported
Owner Zip:	Not reported
Owner Phone:	Not reported
Record ID:	UTK-065632-15
Facility Status:	Inactive
Tank ID:	2
Tank Status:	Closed in Ground
Tank Capacity:	550
Tank Content:	Gasoline

Database(s)

EDR ID Number EPA ID Number

STAR LOCATION #1325 (Continued)

Install Date: Removal Date:		05/01/1965 05/01/1981
Tank Release De	tect:	
Pipe Release Det	tect:	Not reported
Tank Piping Mate	erial:	Galvanized Steel
Tank Constr. Mat	erial:	Asphalt Coated or Bare Steel
Name:		R LOCATION #1325
Address:		
City,State,Zip:	POR	T HURON, MI 48060-3248
Region: Owner Name:		Not reported Not reported
Owner Address:		Not reported
Owner City:		Not reported
Owner State:		Not reported
Owner Zip:		Not reported
Owner Phone:		Not reported
Record ID:		UTK-065630-15
Facility Status:		Inactive
Tank ID:		1 Description of the second
Tank Status:		Removed from Ground 1000
Tank Capacity: Tank Content:		Gasoline
Install Date:		05/01/1965
Removal Date:		05/01/1981
Tank Release De	tect:	Not reported
Pipe Release Det	tect:	Not reported
Tank Piping Mate		Galvanized Steel
Tank Constr. Mat	erial:	Asphalt Coated or Bare Steel
Name:		R LOCATION #1325
Address:		R LOCATION #1325 RIVERSIDE DR
Address: City,State,Zip:	1839	RIVERSIDE DR T HURON, MI 48060-3248
Address: City,State,Zip: Region:	1839	RIVERSIDE DR T HURON, MI 48060-3248 Not reported
Address: City,State,Zip: Region: Owner Name:	1839	RIVERSIDE DR T HURON, MI 48060-3248 Not reported OWNER ADDRESS UNKNOWN
Address: City,State,Zip: Region: Owner Name: Owner Address:	1839	RIVERSIDE DR T HURON, MI 48060-3248 Not reported OWNER ADDRESS UNKNOWN Not Recorded
Address: City,State,Zip: Region: Owner Name: Owner Address: Owner City:	1839	RIVERSIDE DR T HURON, MI 48060-3248 Not reported OWNER ADDRESS UNKNOWN Not Recorded Not reported
Address: City,State,Zip: Region: Owner Name: Owner Address: Owner City: Owner State:	1839	RIVERSIDE DR T HURON, MI 48060-3248 Not reported OWNER ADDRESS UNKNOWN Not Recorded Not reported Not reported
Address: City,State,Zip: Region: Owner Name: Owner Address: Owner City:	1839	RIVERSIDE DR T HURON, MI 48060-3248 Not reported OWNER ADDRESS UNKNOWN Not Recorded Not reported Not reported 99999
Address: City,State,Zip: Region: Owner Name: Owner Address: Owner City: Owner State: Owner Zip:	1839	RIVERSIDE DR T HURON, MI 48060-3248 Not reported OWNER ADDRESS UNKNOWN Not Recorded Not reported Not reported
Address: City,State,Zip: Region: Owner Name: Owner Address: Owner City: Owner State: Owner Zip: Owner Phone: Record ID: Facility Status:	1839	RIVERSIDE DR T HURON, MI 48060-3248 Not reported OWNER ADDRESS UNKNOWN Not Recorded Not reported Not reported 99999 Not reported UTK-065630-15 Not reported
Address: City,State,Zip: Region: Owner Name: Owner Address: Owner City: Owner State: Owner Zip: Owner Phone: Record ID: Facility Status: Tank ID:	1839	RIVERSIDE DR T HURON, MI 48060-3248 Not reported OWNER ADDRESS UNKNOWN Not Recorded Not reported Not reported 99999 Not reported UTK-065630-15 Not reported Not reported Not reported
Address: City,State,Zip: Region: Owner Name: Owner Address: Owner City: Owner State: Owner Zip: Owner Phone: Record ID: Facility Status: Tank ID: Tank Status:	1839	RIVERSIDE DR T HURON, MI 48060-3248 Not reported OWNER ADDRESS UNKNOWN Not Recorded Not reported Not reported 99999 Not reported UTK-065630-15 Not reported Not reported Removed from Ground
Address: City,State,Zip: Region: Owner Name: Owner Address: Owner City: Owner State: Owner Zip: Owner Phone: Record ID: Facility Status: Tank ID: Tank Status: Tank Capacity:	1839	RIVERSIDE DR T HURON, MI 48060-3248 Not reported OWNER ADDRESS UNKNOWN Not Recorded Not reported Not reported 99999 Not reported UTK-065630-15 Not reported Not reported Removed from Ground Not reported
Address: City,State,Zip: Region: Owner Name: Owner Address: Owner City: Owner State: Owner Zip: Owner Phone: Record ID: Facility Status: Tank ID: Tank Status: Tank Capacity: Tank Content:	1839	RIVERSIDE DR T HURON, MI 48060-3248 Not reported OWNER ADDRESS UNKNOWN Not Recorded Not reported 99999 Not reported UTK-065630-15 Not reported Not reported Removed from Ground Not reported Not reported Not reported Not reported
Address: City,State,Zip: Region: Owner Name: Owner Address: Owner City: Owner State: Owner Zip: Owner Phone: Record ID: Facility Status: Tank ID: Tank Status: Tank Capacity: Tank Content: Install Date:	1839	RIVERSIDE DR T HURON, MI 48060-3248 Not reported OWNER ADDRESS UNKNOWN Not Recorded Not reported 99999 Not reported UTK-065630-15 Not reported Not reported Removed from Ground Not reported Not reported Not reported Not reported Ot reported Not reported Not reported Not reported
Address: City,State,Zip: Region: Owner Name: Owner Address: Owner City: Owner State: Owner Zip: Owner Phone: Record ID: Facility Status: Tank ID: Tank Status: Tank Capacity: Tank Content: Install Date: Removal Date:	1839 POR	RIVERSIDE DR T HURON, MI 48060-3248 Not reported OWNER ADDRESS UNKNOWN Not Recorded Not reported 99999 Not reported UTK-065630-15 Not reported Not reported Not reported Removed from Ground Not reported Not reported Not reported Ot/01/1900
Address: City,State,Zip: Region: Owner Name: Owner Address: Owner City: Owner State: Owner Zip: Owner Phone: Record ID: Facility Status: Tank ID: Tank Status: Tank Capacity: Tank Content: Install Date:	1839 POR	RIVERSIDE DR T HURON, MI 48060-3248 Not reported OWNER ADDRESS UNKNOWN Not Recorded Not reported 99999 Not reported UTK-065630-15 Not reported Not reported Removed from Ground Not reported Not reported Not reported Not reported Ot reported Not reported Not reported Not reported
Address: City,State,Zip: Region: Owner Name: Owner Address: Owner City: Owner State: Owner Zip: Owner Phone: Record ID: Facility Status: Tank ID: Tank Status: Tank Capacity: Tank Content: Install Date: Removal Date: Tank Release Dete:	1839 POR tect:	RIVERSIDE DR T HURON, MI 48060-3248 Not reported OWNER ADDRESS UNKNOWN Not Recorded Not reported 99999 Not reported UTK-065630-15 Not reported Not reported Not reported Removed from Ground Not reported Not reported 01/01/1900 01/01/1900 Not reported
Address: City,State,Zip: Region: Owner Name: Owner Address: Owner City: Owner State: Owner Zip: Owner Phone: Record ID: Facility Status: Tank ID: Tank Status: Tank Capacity: Tank Content: Install Date: Removal Date: Tank Release Dep	1839 POR tect: tect: tect:	RIVERSIDE DR T HURON, MI 48060-3248 Not reported OWNER ADDRESS UNKNOWN Not Recorded Not reported 99999 Not reported UTK-065630-15 Not reported Not reported Removed from Ground Not reported Not reported Not reported 01/01/1900 01/01/1900 Not reported Not reported
Address: City,State,Zip: Region: Owner Name: Owner Address: Owner City: Owner State: Owner Zip: Owner Phone: Record ID: Facility Status: Tank ID: Tank Status: Tank Capacity: Tank Capacity: Tank Content: Install Date: Removal Date: Tank Release Dee Pipe Release Dee Tank Piping Mate Tank Constr. Mate	1839 POR tect: tect: tect: erial: erial: STAF	RIVERSIDE DR T HURON, MI 48060-3248 Not reported OWNER ADDRESS UNKNOWN Not Recorded Not reported 99999 Not reported UTK-065630-15 Not reported Not reported Removed from Ground Not reported Not reported 01/01/1900 01/01/1900 Not reported Not reported
Address: City,State,Zip: Region: Owner Name: Owner Address: Owner City: Owner State: Owner Zip: Owner Phone: Record ID: Facility Status: Tank ID: Tank Status: Tank Capacity: Tank Content: Install Date: Removal Date: Tank Release Dee Pipe Release Dee Tank Piping Mate Tank Constr. Mate Name: Address:	1839 POR tect: tect: tect: erial: erial: STAF 1839	RIVERSIDE DR T HURON, MI 48060-3248 Not reported OWNER ADDRESS UNKNOWN Not Recorded Not reported 99999 Not reported UTK-065630-15 Not reported Not reported Not reported Not reported Not reported 01/01/1900 01/01/1900 Not reported Not reported
Address: City,State,Zip: Region: Owner Name: Owner Address: Owner City: Owner State: Owner Zip: Owner Phone: Record ID: Facility Status: Tank ID: Tank Status: Tank Capacity: Tank Capacity: Tank Content: Install Date: Removal Date: Tank Release Dee Pipe Release Dee Tank Piping Mate Tank Constr. Mate	1839 POR tect: tect: tect: erial: erial: STAF 1839	RIVERSIDE DR T HURON, MI 48060-3248 Not reported OWNER ADDRESS UNKNOWN Not Recorded Not reported 99999 Not reported UTK-065630-15 Not reported Not reported Removed from Ground Not reported Not reported 01/01/1900 01/01/1900 Not reported Not reported

Map ID	
Direction	
Distance	
Elevation	Site

Database(s)

EDR ID Number EPA ID Number

U004181358

STAR LOCATION #1325 (Continued)

L56 **BEGIN TRANSPORT**

L56 NW < 1/8 0.124 mi.	BEGIN TRANSPORT 2741 PINE GROVE AVE PORT HURON, MI 48060		RCRA NonGen / NLR	1008881150 MIK991873837
654 IL.				
654 ft. Relative: Lower Actual: 600 ft.	Site 4 of 4 in cluster L RCRA NonGen / NLR: Date Form Received by Agency: Handler Name: Handler Address: Handler City,State,Zip: EPA ID: Contact Name: Contact Address: Contact City,State,Zip: Contact Telephone: Contact Fax: Contact Fax: Contact Email: Contact Title: EPA Region: Land Type: Federal Waste Generator Description Non-Notifier: Biennial Report Cycle: Accessibility: Active Site Indicator: State District Owner: State District: Mailing Address: Mailing City,State,Zip: Owner Type: Operator Name: Operator Type: Short-Term Generator Activity: Importer Activity: Mixed Waste Generator: Transporter Activity:	BEGIN TRANSPORT	20051019 2741 PINE GROVE AVE PORT HURON, MI 48060 MIK991873837 JEAN BEGIN 2741 PINE GROVE AVE PORT HURON, MI 48060 800-567-9040 Not reported Not reported S50 BOURQUE BLVD DEAUVILLE J1M 3G1 BEGIN TRANSPORT Private BEGIN TRANSPORT Private No No No	
	Transfer Facility Activity:		No	

Database(s)

EDR ID Number EPA ID Number

1008881150

BEGIN TRANSPORT (Continued)

Recycler Activity with Storage:	No
Small Quantity On-Site Burner Exemption:	No
Smelting Melting and Refining Furnace Exemption:	No
Underground Injection Control:	No
Off-Site Waste Receipt:	No
Universal Waste Indicator:	No
Universal Waste Destination Facility:	No
Federal Universal Waste:	No
Active Site Fed-Reg Treatment Storage and Disposal Facility:	Not reported
Active Site Converter Treatment storage and Disposal Facility:	Not reported
Active Site State-Reg Treatment Storage and Disposal Facility:	Not reported
Active Site State-Reg Handler:	
Federal Facility Indicator:	Not reported
Hazardous Secondary Material Indicator:	NN
Sub-Part K Indicator:	Not reported
Commercial TSD Indicator:	No
Treatment Storage and Disposal Type:	Not reported
2018 GPRA Permit Baseline:	Not on the Baseline
2018 GPRA Renewals Baseline:	Not on the Baseline
Permit Renewals Workload Universe:	Not reported
Permit Workload Universe:	Not reported
Permit Progress Universe:	Not reported
Post-Closure Workload Universe:	Not reported
Closure Workload Universe:	Not reported
202 GPRA Corrective Action Baseline:	No
Corrective Action Workload Universe:	No
Subject to Corrective Action Universe:	No
Non-TSDFs Where RCRA CA has Been Imposed Universe:	No
TSDFs Potentially Subject to CA Under 3004 (u)/(v) Universe:	No
TSDFs Only Subject to CA under Discretionary Auth Universe:	No
Corrective Action Priority Ranking:	No NCAPS ranking
Environmental Control Indicator:	No
Institutional Control Indicator:	No
Human Exposure Controls Indicator:	N/A
Groundwater Controls Indicator:	N/A
Operating TSDF Universe:	Not reported
Full Enforcement Universe:	Not reported
Significant Non-Complier Universe:	No
Unaddressed Significant Non-Complier Universe:	No
Addressed Significant Non-Complier Universe:	No
Significant Non-Complier With a Compliance Schedule Universe:	No
Financial Assurance Required:	Not reported
Handler Date of Last Change:	20110303
Recognized Trader-Importer:	No
Recognized Trader-Exporter:	No
Importer of Spent Lead Acid Batteries:	No
Exporter of Spent Lead Acid Batteries:	No
Recycler Activity Without Storage:	Not reported
Manifest Broker:	Not reported
Sub-Part P Indicator:	No

Hazardous Waste Summary:

Waste Code:	D001
Waste Description:	IGNITABLE WASTE

Database(s)

EDR ID Number EPA ID Number

BEGIN TRANSPORT (Continued)

Handler - Owner Operator: Owner/Operator Indicator: Owner Owner/Operator Name: **BEGIN TRANSPORT** Legal Status: Private 20051019 Date Became Current: Not reported Date Ended Current: Not reported Owner/Operator Address: Owner/Operator City,State,Zip: Not reported Owner/Operator Telephone: Not reported Owner/Operator Telephone Ext: Not reported Owner/Operator Fax: Not reported Owner/Operator Email: Not reported Owner/Operator Indicator: Operator Owner/Operator Name: **BEGIN TRANSPORT** Legal Status: Private Date Became Current: 20051019 Date Ended Current: Not reported Owner/Operator Address: Not reported Owner/Operator City,State,Zip: Not reported Owner/Operator Telephone: Not reported Owner/Operator Telephone Ext: Not reported Owner/Operator Fax: Not reported Owner/Operator Email: Not reported Historic Generators: Receive Date: 20051019 Handler Name: **BEGIN TRANSPORT** Federal Waste Generator Description: Not a generator, verified State District Owner: Not reported Large Quantity Handler of Universal Waste: No Recognized Trader Importer: No Recognized Trader Exporter: No Spent Lead Acid Battery Importer: No Spent Lead Acid Battery Exporter: No Current Record: Yes Non Storage Recycler Activity: Not reported Electronic Manifest Broker: Not reported List of NAICS Codes and Descriptions: NAICS Code: 56291 NAICS Description: **REMEDIATION SERVICES** Facility Has Received Notices of Violations: Violations: No Violations Found **Evaluation Action Summary: Evaluations:** No Evaluations Found

Map ID Direction Distance Elevation Site MAP FINDINGS

Database(s)

EDR ID Number EPA ID Number

M57 NNW 1/8-1/4 0.180 mi.	PINE GROVE CORP 1643 GARFIELD BEHIND CLEAN PORT HURON, MI 48060	ERS 290	MI UST	U003321568 N/A
949 ft.	Site 1 of 3 in cluster M			
Relative: Lower	UST: Name:	PINE GROVE CORP		
Actual:	Address:	1643 GARFIELD BEHIND CLEANERS 290		
600 ft.	City,State,Zip:	PORT HURON 48060		
	Facility Type:	CLOSED		
	Facility ID:	00009312		
	Owner Name:			
	Owner Address:	1 TOWNE SQ STE 400		
	Owner City:	SOUTHFIELD		
	Owner State:	MI		
	Owner Zip: Owner Contact:	48076-3756 Not reported		
	Owner Phone:	Not reported 2483528700		
	Contact:	KEN MITAN		
	Contact Phone:	(248) 352-8700		
	Date of Collection:	01/11/2001		
	Accuracy:	100		
	Horizontal Datum:	NAD83		
	Accuracy Value Unit:	FEET		
	Source:	STATE OF MICHIGAN		
	Point Line Area:	POINT		
	Desc Category:	Plant Entrance (Freight)		
	Method of Collection:	Address Matching-House Number		
	District:	Region 1 - SE Michigan District Office		
	Tank ID:	1		
	Capacity:	2000		
	Tank Status:	Removed from Ground		
	Substance:	Gasoline		
	Install Date:	04/17/1983		
	Remove Date:	07/30/1998		
	Tank Number:	Not reported		
	Tank Details Compartments:	Not reported		
	Tank Release Detection:	Not reported		
	Pipe Release Detection:	Not reported		
	Piping Material:	Not reported		
	Piping Type:	Not reported		
	Tank Construction:	Not reported		
	Impressed Device: Latitude:	Not reported 43.00426		
	Longitude:	-82.43954		
	Longitude.	-02.43334		
M58 NNW 1/8-1/4	TROY DRY CLEANERS, INC 1629 GARFIELD PORT HURON, MI		MI DRYCLEANERS	S123403945 N/A
0.181 mi.				
958 ft.	Site 2 of 3 in cluster M			
Relative:	DRYCLEANERS:			
Lower	Name:	TROY DRY CLEANERS, INC		
Actual:	Address:	1629 GARFIELD		
600 ft	City State Zip	PORT HURON, MI		

Address: City,State,Zip: fadd2: Facility Status: Establishment#: TROY DRY CLEANERS, INC 1629 GARFIELD PORT HURON, MI Not reported Open 7400003

Database(s)

EDR ID Number EPA ID Number

	TROY DRY CLEANERS, INC (Co	ontinued)		S123403945
	DCM #:	2		
	DCM #. DCM Type:	2 Petro		
	Total lb:	100		
	Inspector:	joejaskowski		
	Last Insp Date:	08/10/2021		
	Last hisp Date.	00/10/2021		
M59	TROY LAUNDRY INC		RCRA-V	
NNW	1629 GARFIELD RD			INDS MID017329608
1/8-1/4	PORT HURON, MI 48060		E	СНО
0.181 mi.				
958 ft.	Site 3 of 3 in cluster M			
Relative:	RCRA-VSQG:			
Lower	Date Form Received by Age	ncy:	20050425	
Actual:	Handler Name:	TROY LAUNDRY INC		
600 ft.	Handler Address:		1629 GARFIELD RD	
	Handler City,State,Zip:		PORT HURON, MI 48060	
	EPA ID:		MID017329608	
	Contact Name:		MICHAEL CHARGOT	
	Contact Address:		1629 GARFIELD RD	
	Contact City,State,Zip:		PORT HURON, MI 48060	
	Contact Telephone:		810-985-7111	
	Contact Fax:		Not reported	
	Contact Email:		Not reported	
	Contact Title:		Not reported	
	EPA Region:		05 Drivete	
	Land Type: Federal Waste Generator De	scription	Private Conditionally Exempt Small C	Juantity Concrator
	Non-Notifier:	scription.	Not reported	dualitily Generator
	Biennial Report Cycle:		Not reported	
	Accessibility:		Not reported	
	Active Site Indicator:		Handler Activities	
	State District Owner:		Not reported	
	State District:		Not reported	
	Mailing Address:		1629 GARFIELD RD	
	Mailing City,State,Zip:		PORT HURON, MI 48060	
	Owner Name:		MANJI NAJMUDIN	
	Owner Type:		Private	
	Operator Name:		MANJI NAJMUDIN	
	Operator Type:		Private	
	Short-Term Generator Activity	ty:	No	
	Importer Activity:		No	
	Mixed Waste Generator:		No	
	Transporter Activity:		No	
	Transfer Facility Activity:		No	
	Recycler Activity with Storag		No	
	Small Quantity On-Site Burn	•	No	
	Smelting Melting and Refinin Underground Injection Contr	-	No No	
	Off-Site Waste Receipt:	01.	No	
	Universal Waste Indicator:		No	
	Universal Waste Destination	Facility:	No	
	Federal Universal Waste:	r domy.	No	
		ent Storage and Disposal Facility:	Not reported	
	•	hent storage and Disposal Facility:	Not reported	
		nent Storage and Disposal Facility:	Not reported	
	Active Site State-Reg Handle			
	Federal Facility Indicator:		Not reported	

Database(s)

EDR ID Number EPA ID Number

TROY LAUNDRY INC (Continued)

Hazardous Secondary Material Indicator:	NN
Sub-Part K Indicator:	Not reported
Commercial TSD Indicator:	No
Treatment Storage and Disposal Type:	Not reported
2018 GPRA Permit Baseline:	Not on the Baseline
2018 GPRA Renewals Baseline:	Not on the Baseline
Permit Renewals Workload Universe:	Not reported
Permit Workload Universe:	Not reported
Permit Progress Universe:	Not reported
Post-Closure Workload Universe:	Not reported
Closure Workload Universe:	Not reported
202 GPRA Corrective Action Baseline:	No
Corrective Action Workload Universe:	No
Subject to Corrective Action Universe:	No
Non-TSDFs Where RCRA CA has Been Imposed Universe:	No
TSDFs Potentially Subject to CA Under 3004 (u)/(v) Universe:	No
TSDFs Only Subject to CA under Discretionary Auth Universe:	No
Corrective Action Priority Ranking:	No NCAPS ranking
Environmental Control Indicator:	No
Institutional Control Indicator:	No
Human Exposure Controls Indicator:	N/A
Groundwater Controls Indicator:	N/A
Operating TSDF Universe:	Not reported
Full Enforcement Universe:	Not reported
Significant Non-Complier Universe:	No
Unaddressed Significant Non-Complier Universe:	No
Addressed Significant Non-Complier Universe:	No
Significant Non-Complier With a Compliance Schedule Universe:	No
Financial Assurance Required:	Not reported
Handler Date of Last Change:	20110303
Recognized Trader-Importer:	No
Recognized Trader-Exporter:	No
Importer of Spent Lead Acid Batteries:	No
Exporter of Spent Lead Acid Batteries:	No
Recycler Activity Without Storage:	Not reported
Manifest Broker:	Not reported
Sub-Part P Indicator:	No

1000440157

Hazardous Waste Summary:
Waste Code:
Waste Description:

D001 IGNITABLE WASTE

Handler - Owner Operator: Owner/Operator Indicator: Owner/Operator Name: Legal Status: Date Became Current: Date Ended Current: Owner/Operator Address: Owner/Operator City,State,Zip: Owner/Operator Telephone: Owner/Operator Telephone Ext: Owner/Operator Fax: Owner/Operator Email:

Operator MANJI NAJMUDIN Private 19910101 Not reported Not reported

Database(s)

EDR ID Number EPA ID Number

TROY LAUNDRY INC (Continued)

Owner/Operator Indicator: Owner/Operator Name: Legal Status: Date Became Current: Date Ended Current: Owner/Operator Address: Owner/Operator Telephone: Owner/Operator Telephone Ext: Owner/Operator Fax: Owner/Operator Email:

Owner/Operator Indicator: Owner/Operator Name: Legal Status: Date Became Current: Date Ended Current: Owner/Operator Address: Owner/Operator City,State,Zip: Owner/Operator Telephone: Owner/Operator Telephone Ext: Owner/Operator Fax: Owner/Operator Email:

Owner/Operator Indicator: Owner/Operator Name: Legal Status: Date Became Current: Date Ended Current: Owner/Operator Address: Owner/Operator City,State,Zip: Owner/Operator Telephone: Owner/Operator Telephone Ext: Owner/Operator Fax: Owner/Operator Email:

Owner/Operator Indicator: Owner/Operator Name: Legal Status: Date Became Current: Date Ended Current: Owner/Operator Address: Owner/Operator City,State,Zip: Owner/Operator Telephone: Owner/Operator Telephone Ext: Owner/Operator Fax: Owner/Operator Email:

Owner/Operator Indicator: Owner/Operator Name: Legal Status: Date Became Current: Date Ended Current: Owner/Operator Address: Owner/Operator City,State,Zip: Owner/Operator Telephone: Owner/Operator Telephone Ext: Owner MICHAEL CHARGOT Private 19910101 Not reported Owner MANJI NAJMUDIN

Private 19910101 Not reported Not reported

Operator MANJI NAJMUDIN Private 19910101 Not reported Not reported

Owner MICHAEL CHARGOT Private 19910101 Not reported Not reported

Owner MANJI NAJMUDIN Private 19910101 Not reported Not reported Not reported Not reported Not reported

1000440157

TROY LAUNDRY INC

Not reported

Not reported

No

No

No

No

No

No

Database(s)

EDR ID Number **EPA ID Number**

1000440157

19860916 Small Quantity Generator Not reported Not reported Not reported 20050425 Conditionally Exempt Small Quantity Generator

Handler Name: TROY LAUNDRY INC Federal Waste Generator Description: State District Owner: Not reported Large Quantity Handler of Universal Waste: No Recognized Trader Importer: No Recognized Trader Exporter: No Spent Lead Acid Battery Importer: No Spent Lead Acid Battery Exporter: No Current Record: Yes Non Storage Recycler Activity: Not reported Electronic Manifest Broker: Not reported List of NAICS Codes and Descriptions: 81232 NAICS Description: DRYCLEANING AND LAUNDRY SERVICES (EXCEPT COIN-OPERATED)

Facility Has Received Notices of Violations: Violations:

Evaluation Action Summary: Evaluations:

TROY LAUNDRY INC (Continued)

Owner/Operator Fax:

Historic Generators: Receive Date:

Handler Name:

Current Record:

Receive Date:

State District Owner:

Recognized Trader Importer:

Recognized Trader Exporter:

Spent Lead Acid Battery Importer:

Spent Lead Acid Battery Exporter:

Non Storage Recycler Activity:

Electronic Manifest Broker:

Owner/Operator Email:

Federal Waste Generator Description:

Large Quantity Handler of Universal Waste:

No Evaluations Found

No Violations Found

FINDS:

Registry ID:

NAICS Code:

110003590043

Click Here:

Environmental Interest/Information System:

RCRAInfo is a national information system that supports the Resource Conservation and Recovery Act (RCRA) program through the tracking of events and activities related to facilities that generate, transport, and treat, store, or dispose of hazardous waste. RCRAInfo allows RCRA program staff to track the notification, permit, compliance, and corrective action activities required under RCRA.

MAP FINDINGS

Database(s)

EDR ID Number EPA ID Number

	TROY LAUNDRY INC	(Continued)			1000440157
	ECHO:	additional FINDS: detai	e viewing on your computer to access I in the EDR Site Report.		
	Envid: Registry ID: DFR URL: Name: Address: City,State,Zip:	1 h T 1	000440157 10003590043 ttp://echo.epa.gov/detailed-facility-report?fic ROY LAUNDRY INC 629 GARFIELD RD ORT HURON, MI 48060	J=110003590043	
60 NW 1/8-1/4 0.205 mi. 1085 ft.		VE AVENUE AND 1631- VE AVENUE AND 1631-	1641 GARFIELD 164, 1 GARFIELD STREET	MI INVENTORY MI BEA	S127499452 N/A
Relative: Lower Actual: 600 ft.	INVENTORY: Name: Address: City,State,Zip: Township: District: Data Source: Location ID: Lust Name: Regulatory Progra Release Status: Project Manager: Latitude: Longitude:	2830-2866 PINE GROV MI 48060 Port Huron (City of) Warren Risks Not Determined 75446 Not reported a201 Not reported	/E AVENUE AND 1631-1641 GARFIELD S /E AVENUE AND 1631-164; 1 GARFIELD 3		
	BEA: Name: Address: City,State,Zip: Secondary Addre BEA Number: District: Date Received: Submitter Name: Petition Determin Petition Disclosur Category: Determination 20 Reviewer: Division Assigned Location ID: Submittal Type: Submittal Type: Submittal Numbe Approval Status: Workflow Status: Date Submitted: Date Completed: Township: Work Unit: Comments:	ation: e: 107A: I:	2830-2866 PINE GROVE AVENUE AND 2830-2866 PINE GROVE AVENUE AND MI 48060 Not reported Not reported Not reported O3/23/2016 Not reported Not reported Not reported Not reported Not reported Not reported Not reported Not reported Not reported Submitted 2016-03-28 10:48:10 Not reported Not reported Not reported Submitted 2016-03-28 10:48:10 Not reported Not reported Not reported Not reported Submitted 2016-03-28 10:48:10 Not reported Not reported		-

MAP FINDINGS

EDR ID Number Database(s) EPA ID Number

	2830-2866 PINE GROVE AVENUE AND 1	1631-1641 GARFIELD STREE	T (Continued)	S127499452
	Organization:	Port Huron Realty Partr	. ,	
	Contact:	Not reported		
	Contact Type:	Submitter Contact		
	Name: Address: City,State,Zip: Secondary Address: BEA Number: District: Date Received: Submitter Name: Petition Determination: Petition Disclosure: Category: Determination 20107A: Reviewer: Division Assigned: Location ID: Submittal Type: Submittal Number:	2830-2866 PINE GROV MI 48060 Not reported Not reported 03/23/2016 Not reported Not reported Not reported Not reported Not reported Not reported Not reported Not reported Not reported Not reported States and the second Not reported Not reported Not reported Not reported Not reported Not reported Not reported States and the second Not reported Not reported	/E AVENUE AND 1631-1641 GA /E AVENUE AND 1631-164	RFIELD STREET
	Approval Status: Workflow Status: Date Submitted: Date Completed: Township: Work Unit: Comments: Organization: Contact: Contact Type:	RRD Received Submitted 2016-03-28 10:48:10 Not reported Port Huron (City of) Warren BEA SUBMITTED ON 0 Port Huron Realty Partr Aaron Snow Submitter Contact		
61 SSE 1/8-1/4 0.227 mi. 1201 ft.	KEMP PRINTING 1722 POPLAR ST PORT HURON, MI 48060			NLR 1001493282 IDS MIR000019455 :HO
Relative: Lower Actual: 598 ft.	RCRA NonGen / NLR: Date Form Received by Agency: Handler Name: Handler Address: Handler City,State,Zip: EPA ID: Contact Name: Contact Address: Contact City,State,Zip: Contact Telephone: Contact Telephone: Contact Fax: Contact Fax: Contact Fax: Contact Email: Contact Title: EPA Region: Land Type: Federal Waste Generator Descriptior Non-Notifier: Biennial Report Cycle: Accessibility: Active Site Indicator:	KEMP PRINTING	19961024 1722 POPLAR ST PORT HURON, MI 48060 MIR000019455 DALE TAYLOR 1722 POPLAR ST PORT HURON, MI 48060 810-982-0010 Not reported Not reported Not reported O5 Other Not a generator, verified Not reported Not reported Not reported Not reported Not reported Not reported Not reported Not reported Not reported Not reported	

EDR ID Number Database(s)

EPA ID Number

1001493282

KEMP PRINTING (Continued)

,	
State District Owner:	Not reported
State District:	Not reported
Mailing Address:	1722 POPLAR ST
Mailing City, State, Zip:	PORT HURON, MI 48060
Owner Name:	NO ACTIVE O/OP AS NOT GENERATING WASTE
Owner Type:	Private
Operator Name:	NO ACTIVE O/OP AS NOT GENERATING WASTE
Operator Type:	Private
Short-Term Generator Activity:	No
Importer Activity:	No
Mixed Waste Generator:	No
Transporter Activity:	No
Transfer Facility Activity:	No
Recycler Activity with Storage:	No
Small Quantity On-Site Burner Exemption:	No
Smelting Melting and Refining Furnace Exemption:	No
Underground Injection Control:	No
Off-Site Waste Receipt:	No
Universal Waste Indicator:	No
Universal Waste Destination Facility:	No
Federal Universal Waste:	No
Active Site Fed-Reg Treatment Storage and Disposal Facility:	Not reported
Active Site Converter Treatment storage and Disposal Facility:	Not reported
Active Site State-Reg Treatment Storage and Disposal Facility:	Not reported
Active Site State-Reg Handler:	
Federal Facility Indicator:	Not reported
Hazardous Secondary Material Indicator:	NN
Sub-Part K Indicator:	Not reported
Commercial TSD Indicator:	No
Treatment Storage and Disposal Type:	Not reported
2018 GPRA Permit Baseline:	Not on the Baseline
2018 GPRA Renewals Baseline:	Not on the Baseline
Permit Renewals Workload Universe:	Not reported
Permit Workload Universe:	Not reported
Permit Progress Universe:	Not reported
Post-Closure Workload Universe:	Not reported
Closure Workload Universe:	Not reported
202 GPRA Corrective Action Baseline:	No
Corrective Action Workload Universe:	No
Subject to Corrective Action Universe:	No
Non-TSDFs Where RCRA CA has Been Imposed Universe:	No
TSDFs Potentially Subject to CA Under 3004 (u)/(v) Universe:	No
TSDFs Only Subject to CA under Discretionary Auth Universe:	No
Corrective Action Priority Ranking:	No NCAPS ranking
Environmental Control Indicator:	No
Institutional Control Indicator:	No
Human Exposure Controls Indicator:	N/A
Groundwater Controls Indicator:	N/A
Operating TSDF Universe:	Not reported
Full Enforcement Universe:	Not reported
Significant Non-Complier Universe:	No
Unaddressed Significant Non-Complier Universe:	No
Addressed Significant Non-Complier Universe:	No
Significant Non-Complier With a Compliance Schedule Universe:	No
Financial Assurance Required:	Not reported
Handler Date of Last Change:	20110303
Recognized Trader-Importer:	No

Database(s)

EDR ID Number EPA ID Number

Recognized Trader-Exporter:	No
Importer of Spent Lead Acid Batteries:	
Exporter of Spent Lead Acid Batteries:	No
Recycler Activity Without Storage:	Not reported
Manifest Broker:	Not reported
Sub-Part P Indicator:	No
Hazardous Waste Summary:	
Waste Code: D	0001
Waste Description: IC	GNITABLE WASTE
Handler - Owner Operator:	
Owner/Operator Indicator:	Owner
Owner/Operator Name:	NO ACTIVE O/OP AS NOT GENERATING WASTE
Legal Status:	Private
Date Became Current:	19961025
Date Ended Current:	Not reported
Owner/Operator Address:	Not reported
Owner/Operator City,State,Zip:	Not reported
Owner/Operator Telephone:	Not reported
Owner/Operator Telephone Ext:	Not reported
Owner/Operator Fax:	Not reported
Owner/Operator Email:	Not reported
Owner/Operator Indicator:	Operator
Owner/Operator Name:	NO ACTIVE O/OP AS NOT GENERATING WASTE
Legal Status:	Private
Date Became Current:	19961025
Date Ended Current:	Not reported
Owner/Operator Address:	Not reported
Owner/Operator City,State,Zip:	Not reported
Owner/Operator Telephone:	Not reported
Owner/Operator Telephone Ext:	Not reported
Owner/Operator Fax:	Not reported
Owner/Operator Email:	Not reported
Historic Generators:	
Receive Date:	19961024
Handler Name: KEMP PRINT	
Federal Waste Generator Description:	
State District Owner:	Not reported
Large Quantity Handler of Universal W	
Recognized Trader Importer:	No
Recognized Trader Exporter:	No
Spent Lead Acid Battery Importer:	No
Spent Lead Acid Battery Exporter: Current Record:	No
	Yes Not reported
Non Storage Recycler Activity:	Not reported
Electronic Manifest Broker:	Not reported
List of NAICS Codes and Descriptions:	
	1131
NAICS Description: C	DRANGE GROVES

Database(s)

EDR ID Number EPA ID Number

	KEMP PRINTING (Co	ntinued)		1001493282
	Facility Has Receive Violations:	d Notices of Violations: No \	/iolations Found	
	Evaluation Action So Evaluations:	•	Evaluations Found	
	FINDS: Registry ID:	110003698357		
	Click Here:			
	Environmental Interest/Information System: RCRAInfo is a national information system that supports the Resource Conservation and Recovery Act (RCRA) program through the tracking of events and activities related to facilities that generate, transport, and treat, store, or dispose of hazardous waste. RCRAInfo allows RCRA program staff to track the notification, permit, compliance, and corrective action activities required under RCRA. <u>Click this hyperlink</u> while viewing on your computer to access			
		additional FINDS: detail in the EDR Site R	•	
	ECHO: Envid: Registry ID: DFR URL: Name: Address: City,State,Zip:	1001493282 110003698357 http://echo.epa.gov/ KEMP PRINTING 1722 POPLAR ST PORT HURON, MI	detailed-facility-report?fid=110003698357 48060	
62 NNW 1/4-1/2 0.281 mi. 1486 ft.	SHELL PORT HURON 2856 PINE GROVE AV PORT HURON, MI 48	E	MI LUST MI UST MI INVENTORY MI Financial Assurance MI WDS	N/A
Relative: Lower Actual: 600 ft.	LUST: Name: Address: City,State,Zip: Facility ID: Source: Owner Name: Owner Address: Owner Cottact: Owner Contact: Owner Phone: Country: District: Site Name: Latitude: Longitude: Date of Collection Method of Collect Accuracy: Accuracy Value L	Not reported Not reported USA Warren Location #1234 43.00561 -82.44141 : 02/25/2009 on: GPS Code Meas. Standard Posi 40	tioning Service SA Off	

Database(s)

EDR ID Number EPA ID Number

SHELL PORT HURON # 2 (Continued)

Horizontal Data: Point Line Area: Desc Category: Regulatory Program: Risk Condition: Project Manager: Senate District: House District: US Congressional District: Leak Number:	NAD83 POINT Plant Entrance (Freight) Not reported Not reported Not reported Not reported Not reported Not reported C-0655-00
Release Date:	07/11/2000
Substance Released:	Unknown
Release Status: Release Closed Date:	Open Net reported
	Not reported
UST: Name: Address: City,State,Zip: Facility Type: Facility ID: Owner Name: Owner Address: Owner City: Owner Cottact: Owner Zip: Owner Contact: Owner Phone: Contact: Contact Phone: Date of Collection: Accuracy: Horizontal Datum: Accuracy Value Unit: Source: Point Line Area: Desc Category: Method of Collection: District: Tank ID: Capacity: Tank Status: Substance: Install Date: Remove Date: Tank Number: Tank Release Detection:	Not reported
Pipe Release Detection:	Not reported
Piping Material:	Not reported
Piping Type: Tank Construction:	Not reported Not reported
Impressed Device:	Not reported
Latitude:	43.00561
Longitude:	-82.44141
Name:	SHELL PORT HURON # 2

Database(s)

EDR ID Number EPA ID Number

SHELL PORT HURON # 2 (Continued)

Address: City,State,Zip: Facility Type: Facility ID: **Owner Name:** Owner Address: Owner City: **Owner State:** Owner Zip: **Owner Contact:** Owner Phone: Contact: Contact Phone: Date of Collection: Accuracy: Horizontal Datum: Accuracy Value Unit: Source: Point Line Area: Desc Category: Method of Collection: District: Tank ID: Capacity: Tank Status: Substance: Install Date: Remove Date: Tank Number: Tank Details Compartments: Tank Release Detection: Pipe Release Detection: **Piping Material:** Piping Type: Tank Construction: Impressed Device: Latitude: Longitude: Name: Address: City,State,Zip: Facility Type: Facility ID: Owner Name: Owner Address: Owner City: Owner State: Owner Zip: Owner Contact: **Owner Phone:** Contact: Contact Phone: Date of Collection:

Accuracy:

Horizontal Datum:

Accuracy Value Unit:

FEET

2856 PINE GROVE AVE PORT HURON 48060-1971 ACTIVE 00010345 KMA OIL #2 2856 PINE GROVE AVE PORT HURON MI 48060 Not reported 8109664526 Mike Saleh (313) 999-4204 02/25/2009 40 NAD83 FEET STATE OF MICHIGAN POINT Plant Entrance (Freight) GPS Code Meas. Standard Positioning Service SA Off Region 1 - SE Michigan District Office 8 12000 Currently In Use Gasoline 05/01/1989 Not reported 43.00561 -82.44141 SHELL PORT HURON # 2 2856 PINE GROVE AVE PORT HURON 48060-1971 ACTIVE 00010345 KMA OIL #2 2856 PINE GROVE AVE PORT HURON MI 48060 Not reported 8109664526 Mike Saleh (313) 999-4204 02/25/2009 40 NAD83

Database(s)

EDR ID Number EPA ID Number

SHELL PORT HURON # 2 (Continued)

Source:	STATE OF MICHIGAN
Point Line Area:	POINT
Desc Category:	Plant Entrance (Freight)
Method of Collection:	GPS Code Meas. Standard Positioning Service SA Off
District:	Region 1 - SE Michigan District Office
Tank ID:	7
Capacity:	12000
Tank Status:	Currently In Use
Substance:	Gasoline
Install Date:	05/01/1989
Remove Date:	Not reported
Tank Number:	Not reported
Tank Details Compartments:	Not reported
Tank Release Detection:	Not reported
Pipe Release Detection:	Not reported
Piping Material:	Not reported
Piping Type:	Not reported
Tank Construction:	Not reported
Impressed Device:	Not reported
Latitude:	43.00561
Longitude:	-82.44141
Name:	SHELL PORT HURON # 2
Address:	2856 PINE GROVE AVE
City,State,Zip:	PORT HURON 48060-1971
Facility Type:	ACTIVE
Facility ID:	00010345
Owner Name:	KMA OIL #2
Owner Address:	2856 PINE GROVE AVE
Owner City:	PORT HURON
Owner State:	MI
Owner Zip:	48060
Owner Contact:	Not reported
Owner Phone:	8109664526
Contact:	Mike Saleh
Contact Phone:	(313) 999-4204
Date of Collection:	02/25/2009
Accuracy:	40
Horizontal Datum:	NAD83
Accuracy Value Unit:	FEET
Source:	STATE OF MICHIGAN
Point Line Area:	POINT
Desc Category:	Plant Entrance (Freight)
Method of Collection:	GPS Code Meas. Standard Positioning Service SA Off
District:	Region 1 - SE Michigan District Office
Tank ID:	6
Capacity:	12000
Tank Status:	Currently In Use
Substance:	Gasoline
Install Date:	05/01/1989
Remove Date:	Not reported
Tank Number:	Not reported
Tank Details Compartments:	Not reported
Tank Release Detection:	Not reported
Pipe Release Detection:	Not reported
Piping Material:	Not reported
Piping Type:	Not reported

Database(s)

EDR ID Number EPA ID Number

SHELL PORT HURON # 2 (Continued)

Tank Construction: Not reported Impressed Device: Not reported 43.00561 Latitude: Longitude: -82.44141 SHELL PORT HURON # 2 Name: 2856 PINE GROVE AVE Address: PORT HURON 48060-1971 City,State,Zip: Facility Type: ACTIVE Facility ID: 00010345 **Owner Name:** KMA OIL #2 2856 PINE GROVE AVE Owner Address: PORT HURON Owner City: **Owner State:** MI Owner Zip: 48060 **Owner Contact:** Not reported **Owner Phone:** 8109664526 Contact: Mike Saleh Contact Phone: (313) 999-4204 02/25/2009 Date of Collection: 40 Accuracy: NAD83 Horizontal Datum: Accuracy Value Unit: FEET STATE OF MICHIGAN Source: POINT Point Line Area: Desc Category: Plant Entrance (Freight) Method of Collection: GPS Code Meas. Standard Positioning Service SA Off District: Region 1 - SE Michigan District Office Tank ID: 5 Capacity: 1000 Tank Status: Removed from Ground Substance: Used Oil Install Date: 05/01/1958 Remove Date: 10/03/1988 Not reported Tank Number: Tank Details Compartments: Not reported Tank Release Detection: Not reported Pipe Release Detection: Not reported **Piping Material:** Not reported Piping Type: Not reported Tank Construction: Not reported Impressed Device: Not reported Latitude: 43.00561 Longitude: -82.44141 SHELL PORT HURON # 2 Name: Address: 2856 PINE GROVE AVE City,State,Zip: PORT HURON 48060-1971 Facility Type: ACTIVE Facility ID: 00010345 **Owner Name:** KMA OIL #2 2856 PINE GROVE AVE Owner Address: PORT HURON Owner City: Owner State: MI Owner Zip: 48060 **Owner Contact:** Not reported Owner Phone: 8109664526

Database(s)

EDR ID Number EPA ID Number

SHELL PORT HURON # 2 (Continued)

Contact:	Mike Saleh
Contact Phone:	(313) 999-4204
Date of Collection:	02/25/2009
Accuracy:	40
Horizontal Datum:	NAD83
Accuracy Value Unit:	FEET
Source:	STATE OF MICHIGAN
Point Line Area:	POINT
	-
Desc Category:	Plant Entrance (Freight)
Method of Collection:	GPS Code Meas. Standard Positioning Service SA Off
District:	Region 1 - SE Michigan District Office
Tank ID:	4
Capacity:	4000
Tank Status:	Removed from Ground
Substance:	Diesel
Install Date:	05/01/1981
Remove Date:	10/01/1988
Tank Number:	Not reported
Tank Details Compartments:	Not reported
Tank Release Detection:	Not reported
Pipe Release Detection:	Not reported
Piping Material:	Not reported
Piping Type:	Not reported
Tank Construction:	Not reported
Impressed Device:	Not reported
Latitude:	43.00561
Longitude:	-82.44141
Longhado.	
Name:	SHELL PORT HURON # 2
Address:	2856 PINE GROVE AVE
City,State,Zip:	PORT HURON 48060-1971
Facility Type:	ACTIVE
Facility ID:	00010345
Owner Name:	KMA OIL #2
Owner Address:	2856 PINE GROVE AVE
Owner City:	PORT HURON
Owner State:	MI
Owner Zip:	48060
Owner Contact:	Not reported
Owner Phone:	8109664526
Contact:	Mike Saleh
Contact Phone:	(313) 999-4204
Date of Collection:	02/25/2009
Accuracy:	40
Horizontal Datum:	NAD83
Accuracy Value Unit:	FEET
Source:	STATE OF MICHIGAN
Point Line Area:	POINT
Desc Category:	Plant Entrance (Freight)
Method of Collection:	GPS Code Meas. Standard Positioning Service SA Off
District:	Region 1 - SE Michigan District Office
Tank ID:	3
Capacity:	4000
Tank Status:	Removed from Ground
Substance:	Gasoline
Install Date:	05/01/1972
Remove Date:	10/01/1988

Database(s)

EDR ID Number EPA ID Number

SHELL PORT HURON # 2 (Continued)

LL PORT HURON #2 (Continued)	
Tank Number:	Not reported
Tank Details Compartments:	Not reported
Tank Release Detection:	Not reported
Pipe Release Detection:	Not reported
Piping Material:	Not reported
Piping Type:	Not reported
Tank Construction:	Not reported
Impressed Device:	Not reported
Latitude:	43.00561
Longitude:	-82.44141
3	
Name:	SHELL PORT HURON # 2
Address:	2856 PINE GROVE AVE
City,State,Zip:	PORT HURON 48060-1971
Facility Type:	ACTIVE
Facility ID:	00010345
Owner Name:	KMA OIL #2
Owner Address:	2856 PINE GROVE AVE
Owner City:	PORT HURON
Owner State:	MI
Owner Zip:	48060
Owner Contact:	Not reported
Owner Phone:	8109664526
Contact:	Mike Saleh
Contact Phone:	(313) 999-4204
Date of Collection:	02/25/2009
Accuracy:	40
Horizontal Datum:	NAD83
	FEET
Accuracy Value Unit: Source:	STATE OF MICHIGAN
Point Line Area:	POINT
Desc Category:	Plant Entrance (Freight)
Method of Collection:	GPS Code Meas. Standard Positioning Service SA Off
District:	Region 1 - SE Michigan District Office
Tank ID:	2
Capacity:	8000
Tank Status:	Removed from Ground
Substance:	Gasoline
Install Date:	05/01/1972
Remove Date:	10/01/1988
Tank Number:	Not reported
Tank Details Compartments:	Not reported
Tank Release Detection:	Not reported
Pipe Release Detection:	Not reported
Piping Material:	Not reported
Piping Type:	Not reported
Tank Construction:	Not reported
Impressed Device:	Not reported
Latitude:	43.00561
Longitude:	-82.44141
5	
Name:	SHELL PORT HURON # 2
Address:	2856 PINE GROVE AVE
City,State,Zip:	PORT HURON 48060-1971
Facility Type:	ACTIVE
Facility ID:	00010345
Owner Name:	KMA OIL #2

Database(s)

EDR ID Number EPA ID Number

SHELL PORT HURON # 2 (Continued)

Facility ID:

Expiration Date:

Exempt:

Owner Address: 2856 PINE GROVE AVE PORT HURON Owner City: Owner State: MI Owner Zip: 48060 **Owner Contact:** Not reported 8109664526 Owner Phone: Contact: Mike Saleh (313) 999-4204 Contact Phone: Date of Collection: 02/25/2009 Accuracy: 40 NAD83 Horizontal Datum: Accuracy Value Unit: FEET STATE OF MICHIGAN Source: Point Line Area: POINT Desc Category: Plant Entrance (Freight) GPS Code Meas. Standard Positioning Service SA Off Method of Collection: District: Region 1 - SE Michigan District Office Tank ID: 1 Capacity: 6000 Removed from Ground Tank Status: Substance: Gasoline 05/01/1958 Install Date: Remove Date: 10/01/1988 Tank Number: Not reported Not reported Tank Details Compartments: Not reported Tank Release Detection: Pipe Release Detection: Not reported **Piping Material:** Not reported Piping Type: Not reported Tank Construction: Not reported Impressed Device: Not reported Latitude: 43.00561 Longitude: -82.44141 INVENTORY: SHELL PORT HURON # 2 Name: Address: 2856 PINE GROVE AVE City,State,Zip: PORT HURON, MI 48060 Township: Port Huron District: Warren Data Source: Not reported Location ID: 54977 Lust Name: Location #1234 Regulatory Program13 Release Status: Open Project Manager: Kohloff, Courtney Latitude: 43.00561666 Longitude: -82.44141706 **FINANCIAL ASSURANCE 3:** Name: SHELL PORT HURON # 2 Address: 2856 PINE GROVE AVE City,State,Zip: PORT HURON, MI 48060-1971

00010345

09/02/2021

No

Database(s)

EDR ID Number EPA ID Number

U003832931

SHELL PORT HURON # 2 (Continued)

Bond Rating Tests:	Not reported
Commerical Insurance:	Not reported
Guarantee:	Not reported
Letter of Credit:	Not reported
Risk Retention Group:	Not reported
Self Insurance:	Not reported
State Funds:	CHECKED
Surety Bond:	Not reported
Trust Funds:	Not reported
Year:	2020

WDS:

Name: SHELL OIL COMPANY Address: 2856 PINE GROVE AVE City,State,Zip: PORT HURON, MI 48060 Site Id: MID985652908 WMD Id: 407850 Site Specific Name: SHELL OIL CO 1234-STAR SHELL SVC Mailing Address: 2929 LAPEER RD Mailing City/State/Zip: 48061 Mailing County: ST CLAIR

63 East 1/4-1/2 0.297 mi. 1567 ft.	MDOT RIGHT-OF-WAY FORM 819 STATE ST PORT HURON, MI 48060	IER DAVIS
Relative:	LUST:	
Lower	Name:	MDOT RIGHT-OF-WAY FORMER DAVIS
Actual:	Address:	819 STATE ST
595 ft.	City,State,Zip:	PORT HURON, MI 48060-
	Facility ID:	50001820
	Source:	STATE OF MICHIGAN
	Owner Name:	NO ACCELA OWNER FOUND
	Owner Address:	UNKNOWN
	Owner City,St,Zip: Owner Contact:	UNKNOWN, MI 00000-0000
	Owner Contact: Owner Phone:	Not reported (616) 795-3364
	Country:	USA
	District:	Warren
	Site Name:	MDOT Right-of-way Former Davis
	Latitude:	42.99916
	Longitude:	-82.42841
	Date of Collection:	01/11/2001
	Method of Collection:	Address Matching-House Number
	Accuracy:	100
	Accuracy Value Unit:	FEET
	Horizontal Data:	NAD83
	Point Line Area:	POINT
	Desc Category:	Plant Entrance (Freight)
	Regulatory Program:	Not reported
	Risk Condition:	Not reported

Not reported

Not reported

Not reported

Project Manager:

US Congressional District: Not reported

Senate District:

House District:

MI LUST S102851921 MI INVENTORY N/A

Database(s)

EDR ID Number EPA ID Number

MDOT RIGHT-OF-WAY FORMER DAVIS (Continued)

Leak Number:	C-1301-95
Release Date:	05/19/1994
Substance Released:	Unknown
Release Status:	Open
Release Closed Date:	Not reported

INVENTORY:

VENIORI.	
Name:	MDOT RIGHT-OF-WAY FORMER DAVIS
Address:	819 STATE ST
City,State,Zip:	PORT HURON, MI 48060
Township:	Port Huron
District:	Warren
Data Source:	Not reported
Location ID:	65572
Lust Name:	MDOT Right-of-way Former Davis
Regulatory Progra	a£nt3
Release Status:	Open
Project Manager:	Kohloff, Courtney
Latitude:	42.999164
Longitude:	-82.428416

N64 CITY OF PORT HURON WTP

SSE 915 WHIPPLE ST

1/4-1/2 PORT HURON, MI 48060

0.298 mi.

1576 ft. Site 1 of 3 in cluster N

Relative: Lower	INVENTORY: Name:	CITY OF PORT HURON WTP
Actual: 596 ft.	Address: City,State,Zip: Township: District: Data Source: Location ID: Lust Name: Regulatory Progr. Release Status: Project Manager: Latitude:	915 WHIPPLE ST PORT HURON, MI 48060 Port Huron Warren Risks Present but Not Immediate 5767 City Of Port Huron Wtp a&t3 Open
	Longitude:	-82.429502

WDS:

CITY OF PORT HURON OIL TERMINAL
915 WHIPPLE ST
PORT HURON, MI 48060
MID985566769
401842
CITY OF PORT HURON OIL TERMINAL
100 MERCHANT ST
48060
ST CLAIR

MI INVENTORY S107701868 MI WDS N/A

Database(s)

EDR ID Number EPA ID Number

N65 SSE 1/4-1/2 0.298 mi. 1576 ft.	CITY OF PORT HURON WTP 915 WHIPPLE ST PORT HURON, MI 48060 Site 2 of 3 in cluster N		MI LUST MI UST	U004275193 N/A
Relative:	LUST:			
0.298 mi. 1576 ft.	Site 2 of 3 in cluster N	CITY OF PORT HURON WTP 915 WHIPPLE ST PORT HURON, MI 48060- 50000530 STATE OF MICHIGAN NrtOwner Not reported UNKNOWN, MI Not reported UNKNOWN, MI Not reported USA Warren City Of Port Huron Wtp 42.99227 -82.42950 01/11/2001 Address Matching-House Number 100 FEET NAD83 POINT Plant Entrance (Freight) Not reported Not reported C-176-90 01/26/1990 Not reported C-1253-89 12/21/1989 Not reported Open Not reported City OF PORT HURON WTP Sty WHIPPLE ST		
	City,State,Zip:	PORT HURON 48060		
	Facility Type: Facility ID: Owner Name: Owner Address: Owner City: Owner State: Owner Zip: Owner Contact:	CLOSED 50000530 NRT OWNER UNKNOWN UNKNOWN MI 99999 Not reported		
	Owner Oollact.	Not reported		

Database(s)

EDR ID Number EPA ID Number

CITY OF PORT HURON WTP (Continued)

Owner Phone: Not reported Not reported Contact: Contact Phone: Not reported Date of Collection: Not reported Not reported Accuracy: Not reported Horizontal Datum: Not reported Accuracy Value Unit: Not reported Source: Point Line Area: Not reported Desc Category: Not reported Method of Collection: Not reported District: Not reported Tank ID: 1 Capacity: 500 Tank Status: Non-Registered Tank Not reported Substance: Not reported Install Date: Remove Date: Not reported Tank Number: Not reported Tank Details Compartments: Not reported Not reported Tank Release Detection: Pipe Release Detection: Not reported Piping Material: Not reported Piping Type: Not reported Tank Construction: Not reported Impressed Device: Not reported Latitude: Not reported Longitude: Not reported

UST 2:

Name:	CITY OF PORT HURON WTP
Address:	915 WHIPPLE ST
City,State,Zip:	PORT HURON, MI 48060
Region:	Not reported
Owner Name:	OWNER ADDRESS UNKNOWN
Owner Address:	Not Recorded
Owner City:	Not reported
Owner State:	Not reported
Owner Zip:	99999
Owner Phone:	Not reported
Record ID:	UTK-102260-15
Facility Status:	Not reported
Tank ID:	Not reported
Tank Status:	Non-Registered Tank
Tank Capacity:	Not reported
Tank Content:	Not reported
Install Date:	01/01/1900
Removal Date:	01/01/1900
Tank Release De	tect: Not reported
Pipe Release Det	ect: Not reported
Tank Piping Mate	rial: Not reported
Tank Constr. Mate	erial: Not reported

Database(s)

EDR ID Number EPA ID Number

N66 SSE 1/4-1/2 0.298 mi. 1576 ft.	CITY OF PORT HURO 915 WHIPPLE STREE PORT HURON, MI 48 Site 3 of 3 in cluster N	T 060		MI INVENTORY	S114030093 N/A
Relative: Lower Actual: 596 ft.	INVENTORY: Name: Address: City,State,Zip: Township: District: Data Source: Location ID: Lust Name: Regulatory Progr. Release Status: Project Manager: Latitude: Longitude:		-		
67 SSW 1/4-1/2 0.323 mi. 1704 ft.	METALOR TECHNOL 1640 THOMAS STREE PORT HURON (CITY (TION	MI INVENTORY MI BEA MI WDS	S111985384 N/A
Relative: Lower Actual: 593 ft.	INVENTORY: Name: Address: City,State,Zip: Township: District: Data Source: Location ID: Lust Name: Regulatory Progr. Release Status: Project Manager: Latitude: Longitude: BEA: Name: Address: City,State,Zip:	Not reported Owens, Paul NaN NaN	T METALOR TECHNOLOGIES USA CORP 1640 THOMAS STREET PORT HURON (CITY OF), MI 48060	ORATION	
	Secondary Addre BEA Number: District: Date Received: Submitter Name: Petition Determin Petition Disclosur Category: Determination 20 Reviewer: Division Assigned Location ID: Submittal Type:	ation: e: 107A:	Not reported 5214 Southeast MI 06/14/2012 Metalor Technologies USA Corporation No Request 0 Not reported No Request barrowsg RD Not reported Not reported Not reported Not reported		

Township:

Work Unit:

Comments:

Contact:

Name: Address:

District:

Category:

Reviewer:

Township:

Work Unit:

Comments:

Contact:

MAP FINDINGS

Database(s)

EDR ID Number **EPA ID Number**

S111985384

METALOR TECHNOLOGIES USA CORPORATION (Continued)

Submittal Number: Not reported Not reported Approval Status: Workflow Status: Not reported Date Submitted: Not reported Date Completed: Not reported Not reported Not reported Not reported Organization: Not reported Not reported Contact Type: Not reported 1640 THOMAS STREET 1640 THOMAS STREET MI 48060 City,State,Zip: Secondary Address: Not reported **BEA Number:** Not reported Not reported Date Received: 06/14/2012 Submitter Name: Not reported Petition Determination: Not reported Petition Disclosure: Not reported Not reported Determination 20107A: Not reported Not reported **Division Assigned:** Not reported 74500077 Location ID: Submittal Type: **Baseline Environmental Assessment** Submittal Number: B201205214LV Approval Status: **RRD** Received Workflow Status: Submitted Date Submitted: 2012-06-25 11:42:38 Date Completed: Not reported Port Huron (City of) Warren Records Manager: Box 62 Sent to Lansing for Scanning: 1/11/16 Metalor Technologies USA Corporation Organization: Thomas P. O'Connell Contact Type: Submitter Contact

WDS:

Name: Address: City,State,Zip: Site Id: WMD Id: Site Specific Name: Mailing Address: Mailing City/State/Zip: Mailing County:

METALOR TECHNOLOGIES USA 1640 THOMAS ST PORT HURON, MI 48060 MIK133536012 490762 METALOR TECHNOLOGIES USA 1640 THOMAS ST 48060 ST CLAIR

Distance				EDR ID Numbe
Elevation	Site		Database(s)	EPA ID Number
O68 SE 1/4-1/2 0.390 mi.	THOMAS EDISON INN/BLUE WATER C 500 THOMAS EDISON PARKWAY PORT HURON, MI 48060	ONVENTION CENTER	US BROWNFIELDS FINDS	1017782545 N/A
2058 ft.	Site 1 of 2 in cluster O			
Relative: Lower Actual: 590 ft.	US BROWNFIELDS: Name: Address: City,State,Zip: Recipient Name: Grant Type: Property Number: Parcel size: Latitude:	THOMAS EDISON INN/BLUE W 500 THOMAS EDISON PARKW PORT HURON, MI 48060 St. Clair County Brownfield Rede Assessment 74-06-375-0040-000 12.02 42.9984188	AY	TER
	Longitude: HCM Label:	-82.4272066 -82.4272066 -82.4272066 -	er	
	Map Scale: Point of Reference: Highlights:	Entrance Point of a Facility or St Former Use: The Property is cur wood/brick and asphalt shingled located on the northern portion o of land bordered to the north by 3 Clair Street, to the south by Thor the Thomas Edison Parkway and consists of one outparcel of appr lot) and four former residential lo St Clair Street. The building foot square feet and is comprised of a dining lounge, 14 meeting rooms built in approximately 1984. Form Parkway Property address are n the Property was 500 State Street with the City of Port Huron for the address. However, former uses of a cement plant (Peerless Cemer late 1920s until the early 1970s a operations prior to that (including The building is surrounded by a accessed from both Thomas Edi	rently developed as a multi s gable roof commercial hotel of an approximately 9.43 acres State Street, to the west by S mas Edison Drive and to the d St Clair River. The Property roximately 2.59 acres (mainly ots located along the east sid print is approximately 62,337 approximately 150 rooms, a s and a ballroom. The buildin mer uses of the 500 Thomas on-existent, as the original a et until a petition was filed in e current 500 Thomas Ediso of the 500 State Street addres the Corporation) from approxi- rand the Grand Trunk Rail Ro g a roundhouse) back to the asphalt paved parking area a	building e parcel St east by y also y parking e of pool, a g was Edison ddress of 1987 n Parkway ess include nately the ad 1880s.
	Datum: Acres Property ID: IC Data Access: Start Date: Redev Completition Date: Completed Date: Acres Cleaned Up:	North American Datum of 1983 183521 - - - -		
	Cleanup Funding: Cleanup Funding Source: Assessment Funding: Assessment Funding Source: Redevelopment Funding:	- - 2436 EPA -		
	Redev. Funding Source: Redev. Funding Entity Name: Redevelopment Start Date: Assessment Funding Entity: Cleanup Funding Entity:	- - US EPA - Brownfields Assessme -	ent Cooperative Agreement	
	Grant Type: Accomplishment Type:	Hazardous & Petroleum Phase I Environmental Assessm	ient	
	Accomplishment Type:	Phase I Environmental Assessm	ient	

Map ID Direction Distance Elevation Site

Database(s)

EDR ID Number EPA ID Number

THOMAS EDISON INN/BLUE WATER CONVENTION CENTER	(Continued)

MAS EDISON INN/BLUE WATER CONVE	NTION CEN
Accomplishment Count:	Ν
Cooperative Agreement Number:	00E00406
Start Date:	8/1/2012
Ownership Entity:	Private
Completion Date:	9/30/2012
Current Owner:	-
Did Owner Change:	Ν
Cleanup Required:	Ν
Video Available:	Ν
Photo Available:	Y
Institutional Controls Required:	N
IC Category Proprietary Controls:	-
IC Cat. Info. Devices:	-
IC Cat. Gov. Controls:	-
IC Cat. Enforcement Permit Tools:	-
IC in place date:	-
IC in place:	N
State/tribal program date:	-
State/tribal program ID:	-
State/tribal NFA date:	-
Air cleaned:	-
Asbestos found:	-
Asbestos cleaned:	-
Controled substance found:	-
Controled substance cleaned:	-
Drinking water affected:	-
Drinking water cleaned:	-
Groundwater affected:	-
Groundwater cleaned:	-
Lead contaminant found:	-
Lead cleaned up:	-
No media affected:	-
Unknown media affected:	Y
Other cleaned up:	-
Other metals found:	-
Other metals cleaned:	-
Other contaminants found:	-
Other contams found description:	-
PAHs found: PAHs cleaned up:	-
PCBs found:	-
PCBs cleaned up:	-
Petro products found:	-
Petro products cleaned:	-
Sediments found:	_
Sediments iound: Sediments cleaned:	-
Soil affected:	_
Soil cleaned up:	-
Surface water cleaned:	-
VOCs found:	-
VOCs cleaned:	-
Cleanup other description:	-
Num. of cleanup and re-dev. jobs:	-
Past use greenspace acreage:	-
Past use residential acreage:	-
Surface Water:	-
Past use commercial acreage:	12.02
5	

Map ID Direction Distance Elevation Site MAP FINDINGS

Database(s)

EDR ID Number **EPA ID Number**

THOMAS EDISON INN/BLUE WATER CON		101778
Past use industrial acreage:	-	
Future use greenspace acreage:	-	
Future use residential acreage:	- 12.02	
Future use commercial acreage:	12.02	
Future use industrial acreage:	-	
Superfund Fed. landowner flag:	-	
Arsenic cleaned up:	-	
Cadmium cleaned up:	-	
Chromium cleaned up:	-	
Copper cleaned up:	-	
Iron cleaned up:	-	
mercury cleaned up:	-	
Nickel Cleaned Up:	-	
No clean up:	-	
Pesticides cleaned up:	•	
Selenium cleaned up:	•	
SVOCs cleaned up:	-	
Unknown clean up:	-	
Arsenic contaminant found:	-	
Cadmium contaminant found:	-	
Chromium contaminant found:	-	
Copper contaminant found:	-	
Iron contaminant found:	-	
Mercury contaminant found:	-	
Nickel contaminant found:	-	
No contaminant found:	-	
Pesticides contaminant found:	-	
Selenium contaminant found:	-	
SVOCs contaminant found:	-	
Unknown contaminant found:	-	
Future Use: Multistory	-	
Media affected Bluiding Material:	-	
Media affected indoor air:	-	
Building material media cleaned up:	-	
Indoor air media cleaned up:	-	
Unknown media cleaned up:	-	
Past Use: Multistory	-	
Property Description:	The Property is currently developed as a multi story, we asphalt shingled gable roof commercial hotel building lo northern portion of an approximately 9.43 acre parcel of to the north by State Street, to the west by St Clair Street	cated on the fland bordered

THOMAS EDISON INN/BLUE WATER CONVENTION CENTER (Continued)

sphalt shingled gable roof commercial hotel building located on the orthern portion of an approximately 9.43 acre parcel of land bordered to the north by State Street, to the west by St Clair Street, to the south by Thomas Edison Drive and to the east by the Thomas Edison Parkway and St Clair River. The Property also consists of one outparcel of approximately 2.59 acres (mainly parking lot) and four former residential lots located along the east side of St Clair Street. The building footprint is approximately 62,337 square feet and is comprised of approximately 150 rooms, a pool, a dining lounge, 14 meeting rooms and a ballroom. The building was built in approximately 1984. Former uses of the 500 Thomas Edison Parkway Property address are non-existent, as the original address of the Property was 500 State Street until a petition was filed in 1987 with the City of Port Huron for the current 500 Thomas Edison Parkway address. However, former uses of the 500 State Street address include a cement plant (Peerless Cement Corporation) from approximately the late 1920s until the early 1970s and the Grand Trunk Rail Road operations prior to that (including a roundhouse) back to the 1880s. The building is surrounded by a asphalt paved parking area and accessed from both Thomas Edison

Drive and State Street.

421

Map ID Direction Distance Elevation Site

Database(s)

EDR ID Number EPA ID Number

Below Poverty Number:

Redev. Funding Source:

Below Poverty Percent:	22.54
Meidan Income:	6242
Meidan Income Number:	1067
Meidan Income Percent:	57.12
Vacant Housing Number:	113
Vacant Housing Percent:	13.39
Unemployed Number:	181
Unemployed Percent:	9.69
Name:	THOMAS EDISON INN/BLUE WATER CONVENTION CENTER
Address:	500 THOMAS EDISON PARKWAY
City,State,Zip:	PORT HURON, MI 48060
Recipient Name:	St. Clair County Brownfield Redevelopment Authority
Grant Type:	Assessment
Property Number:	74-06-375-0040-000
Parcel size:	12.02
Latitude:	42.9984188
Longitude:	-82.4272066
HCM Label:	Address Matching-House Number
Map Scale:	•
Point of Reference:	Entrance Point of a Facility or Station
Highlights:	Former Use: The Property is currently developed as a multi story,
	wood/brick and asphalt shingled gable roof commercial hotel building
	located on the northern portion of an approximately 9.43 acre parcel
	of land bordered to the north by State Street, to the west by St
	Clair Street, to the south by Thomas Edison Drive and to the east by
	the Thomas Edison Parkway and St Clair River. The Property also
	consists of one outparcel of approximately 2.59 acres (mainly parking
	lot) and four former residential lots located along the east side of
	St Clair Street. The building footprint is approximately 62,337
	square feet and is comprised of approximately 150 rooms, a pool, a
	dining lounge, 14 meeting rooms and a ballroom. The building was
	built in approximately 1984. Former uses of the 500 Thomas Edison
	Parkway Property address are non-existent, as the original address of
	the Property was 500 State Street until a petition was filed in 1987
	with the City of Port Huron for the current 500 Thomas Edison Parkway
	address. However, former uses of the 500 State Street address include
	a cement plant (Peerless Cement Corporation) from approximately the
	late 1920s until the early 1970s and the Grand Trunk Rail Road
	operations prior to that (including a roundhouse) back to the 1880s.
	The building is surrounded by a asphalt paved parking area and
_	accessed from both Thomas Edison Drive and State Street.
Datum:	North American Datum of 1983
Acres Property ID:	183521
IC Data Access:	-
Start Date:	-
Redev Completition Date:	-
Completed Date:	-
Acres Cleaned Up:	-
Cleanup Funding:	-
Cleanup Funding Source:	-
Assessment Funding:	-
Assessment Funding Source:	-
Redevelopment Funding:	-

Database(s)

EDR ID Number EPA ID Number

Redev. Funding Entity Name:	-
Redevelopment Start Date:	-
Assessment Funding Entity:	-
Cleanup Funding Entity:	-
Grant Type:	Hazardous & Petroleum
Accomplishment Type:	-
Accomplishment Count:	-
Cooperative Agreement Number:	00E00406
Start Date:	-
Ownership Entity:	Private
Completion Date:	-
Current Owner:	-
Did Owner Change:	Ν
Cleanup Required:	Ν
Video Available:	Ν
Photo Available:	Y
Institutional Controls Required:	Ν
IC Category Proprietary Controls:	-
IC Cat. Info. Devices:	-
IC Cat. Gov. Controls:	-
IC Cat. Enforcement Permit Tools:	-
IC in place date:	-
IC in place:	Ν
State/tribal program date:	-
State/tribal program ID:	-
State/tribal NFA date:	-
Air cleaned:	-
Asbestos found:	-
Asbestos cleaned:	-
Controled substance found:	-
Controled substance cleaned:	-
Drinking water affected:	-
Drinking water cleaned:	-
Groundwater affected:	-
Groundwater cleaned:	-
Lead contaminant found:	-
Lead cleaned up:	-
No media affected:	-
Unknown media affected:	Y
Other cleaned up:	-
Other metals found:	-
Other metals cleaned:	-
Other contaminants found:	-
Other contams found description:	-
PAHs found:	-
PAHs cleaned up:	-
PCBs found:	-
PCBs cleaned up:	-
Petro products found:	-
Petro products cleaned:	-
Sediments found:	-
Sediments cleaned:	-
Soil affected:	-
Soil cleaned up:	-
Surface water cleaned:	-
VOCs found:	-
VOCs cleaned:	-

L	MAP FINDINGS		
Site		Database(s)	EDR ID Nu EPA ID Nu
THOMAS EDISON INN/BLUE WATER COM	VVENTION CENTER (Continued)		101778254
Cleanup other description:	-		
Num. of cleanup and re-dev. jobs:	-		
Past use greenspace acreage:	-		
Past use residential acreage:	-		
Surface Water:	-		
Past use commercial acreage:	12.02		
Past use industrial acreage:	-		
Future use greenspace acreage:	-		
Future use residential acreage:	-		
Future use commercial acreage:	12.02		
Future use industrial acreage:	-		
Superfund Fed. landowner flag:	-		
Arsenic cleaned up:	-		
Cadmium cleaned up:	-		
Chromium cleaned up:	-		
Copper cleaned up:	-		
Iron cleaned up:	-		
mercury cleaned up:	-		
Nickel Cleaned Up:	-		
No clean up:	-		
Pesticides cleaned up:	-		
Selenium cleaned up:	-		
SVOCs cleaned up:	-		
Unknown clean up:	-		
Arsenic contaminant found:	-		
Cadmium contaminant found:	-		
Chromium contaminant found:	-		
Copper contaminant found:	-		
Iron contaminant found:	-		
Mercury contaminant found:	-		
Nickel contaminant found:	-		
No contaminant found:	-		
Pesticides contaminant found:	-		
Selenium contaminant found:	-		
SVOCs contaminant found:	-		
Unknown contaminant found:	-		
Future Use: Multistory	-		
Media affected Bluiding Material:	-		
Media affected indoor air:	-		
Building material media cleaned up:	-		
Indoor air media cleaned up:	-		
Unknown media cleaned up:	-		
Past Use: Multistory	-		
Property Description:	The Property is currently developed as a asphalt shingled gable roof commercial northern portion of an approximately 9.4 to the north by State Street, to the west	hotel building located 3 acre parcel of land	l on the bordered

Map ID

south by Thomas Edison Drive and to the east by the Thomas Edison Parkway and St Clair River. The Property also consists of one outparcel of approximately 2.59 acres (mainly parking lot) and four former residential lots located along the east side of St Clair Street. The building footprint is approximately 62,337 square feet and is comprised of approximately 150 rooms, a pool, a dining lounge, 14 meeting rooms and a ballroom. The building was built in approximately 1984. Former uses of the 500 Thomas Edison Parkway Property address are non-existent, as the original address of the Property was 500 State Street until a petition was filed in 1987 with the City of Port

22.54

6242

1067

57.12

13.39

113

181

9.69

EDR ID Number Database(s) EPA ID Number

THOMAS EDISON INN/BLUE WATER CONVENTION CENTER (Continued)

1017782545

Huron for the current 500 Thomas Edison Parkway address. However, former uses of the 500 State Street address include a cement plant (Peerless Cement Corporation) from approximately the late 1920s until the early 1970s and the Grand Trunk Rail Road operations prior to that (including a roundhouse) back to the 1880s. The building is surrounded by a asphalt paved parking area and accessed from both Thomas Edison Drive and State Street. 421

Below Poverty Number: Below Poverty Percent: Meidan Income: Meidan Income Number: Meidan Income Percent: Vacant Housing Number: Vacant Housing Percent: Unemployed Number: Unemployed Percent:

Name: Address: City,State,Zip: Recipient Name: Grant Type: Property Number: Parcel size: Latitude: Longitude: HCM Label: Map Scale: Point of Reference:

Highlights:

Datum: Acres Property ID: IC Data Access: Start Date: Redev Completition Date: Completed Date: Acres Cleaned Up: THOMAS EDISON INN/BLUE WATER CONVENTION CENTER 500 THOMAS EDISON PARKWAY PORT HURON, MI 48060 St. Clair County Brownfield Redevelopment Authority Assessment 74-06-375-0040-000 12.02 42.9984188 -82.4272066

Address Matching-House Number

Entrance Point of a Facility or Station

Former Use: The Property is currently developed as a multi story, wood/brick and asphalt shingled gable roof commercial hotel building located on the northern portion of an approximately 9.43 acre parcel of land bordered to the north by State Street, to the west by St Clair Street, to the south by Thomas Edison Drive and to the east by the Thomas Edison Parkway and St Clair River. The Property also consists of one outparcel of approximately 2.59 acres (mainly parking lot) and four former residential lots located along the east side of St Clair Street. The building footprint is approximately 62,337 square feet and is comprised of approximately 150 rooms, a pool, a dining lounge, 14 meeting rooms and a ballroom. The building was built in approximately 1984. Former uses of the 500 Thomas Edison Parkway Property address are non-existent, as the original address of the Property was 500 State Street until a petition was filed in 1987 with the City of Port Huron for the current 500 Thomas Edison Parkway address. However, former uses of the 500 State Street address include a cement plant (Peerless Cement Corporation) from approximately the late 1920s until the early 1970s and the Grand Trunk Rail Road operations prior to that (including a roundhouse) back to the 1880s. The building is surrounded by a asphalt paved parking area and accessed from both Thomas Edison Drive and State Street. North American Datum of 1983

- -

Map ID Direction		MAP FINDINGS	
Distance			EDR ID Number
Elevation	Site	Database(s)	EPA ID Number
	THOMAS EDISON INN/BLUE WATER COM	VENTION CENTER (Continued)	1017782545
	Cleanup Funding:	-	
	Cleanup Funding Source:	-	
	Assessment Funding:	14176	
	Assessment Funding Source:	EPA	
	Redevelopment Funding:	-	
	Redev. Funding Source:	-	
	Redev. Funding Entity Name:	-	
	Redevelopment Start Date:	<u> </u>	
	Assessment Funding Entity:	US EPA - Brownfields Assessment Cooperative Agreement	
	Cleanup Funding Entity:	-	
	Grant Type:	Hazardous & Petroleum	
	Accomplishment Type:	Supplemental Assessment	
	Accomplishment Count:	N	
	•	N 00E00406	
	Cooperative Agreement Number:		
	Start Date:	8/1/2012 Drivets	
	Ownership Entity:	Private	
	Completion Date:	7/30/2013	
	Current Owner:	-	
	Did Owner Change:	Ν	
	Cleanup Required:	Ν	
	Video Available:	Ν	
	Photo Available:	Y	
	Institutional Controls Required:	Ν	
	IC Category Proprietary Controls:	-	
	IC Cat. Info. Devices:	-	
	IC Cat. Gov. Controls:	-	
	IC Cat. Enforcement Permit Tools:	-	
	IC in place date:	-	
	IC in place:	Ν	
	State/tribal program date:	-	
	State/tribal program ID:	<u>-</u>	
	State/tribal NFA date:	_	
	Air cleaned:		
	Asbestos found:	_	
	Asbestos iound: Asbestos cleaned:		
	Controled substance found:	-	
	Controled substance round.	-	
		-	
	Drinking water affected:	-	
	Drinking water cleaned:	-	
	Groundwater affected:	-	
	Groundwater cleaned:	-	
	Lead contaminant found:	-	
	Lead cleaned up:	-	
	No media affected:		
	Unknown media affected:	Y	
	Other cleaned up:	<u> </u>	

-

-

-

-

_

-

-

-

-

-

-

-

TC6947026.2s Page 203

Other cleaned up:

PAHs found:

PCBs found:

PAHs cleaned up:

PCBs cleaned up:

Sediments found:

Petro products found:

Petro products cleaned:

Other metals found:

Other metals cleaned:

Other contaminants found:

Other contams found description:

Database(s)

EDR ID Number EPA ID Number

THOMAS EDISON INN/BLUE WATER CON	VENTION CENTER (Continued)	101778
Sediments cleaned:	-	
Soil affected:	-	
Soil cleaned up:	-	
Surface water cleaned:	-	
VOCs found:	-	
VOCs cleaned:	-	
Cleanup other description:	<u>-</u>	
Num. of cleanup and re-dev. jobs:	<u>-</u>	
Past use greenspace acreage:	<u>-</u>	
Past use residential acreage:	<u>-</u>	
Surface Water:	-	
Past use commercial acreage:	12.02	
Past use industrial acreage:	-	
Future use greenspace acreage:	<u>-</u>	
Future use residential acreage:	<u>-</u>	
Future use commercial acreage:	12.02	
Future use industrial acreage:	-	
Superfund Fed. landowner flag:	<u>-</u>	
Arsenic cleaned up:	<u>-</u>	
Cadmium cleaned up:	<u>-</u>	
Chromium cleaned up:	<u>.</u>	
Copper cleaned up:	<u>-</u>	
Iron cleaned up:	<u>.</u>	
mercury cleaned up:		
Nickel Cleaned Up:	<u>.</u>	
No clean up:	<u>.</u>	
Pesticides cleaned up:	_	
Selenium cleaned up:	<u>-</u>	
SVOCs cleaned up:	<u>.</u>	
Unknown clean up:	<u>.</u>	
Arsenic contaminant found:	<u>-</u>	
Cadmium contaminant found:		
Chromium contaminant found:	<u>.</u>	
Copper contaminant found:	<u>-</u>	
Iron contaminant found:	<u>.</u>	
Mercury contaminant found:	_	
Nickel contaminant found:	_	
No contaminant found:	_	
Pesticides contaminant found:	_	
Selenium contaminant found:	<u>-</u>	
SVOCs contaminant found:	<u>.</u>	
Unknown contaminant found:	_	
Future Use: Multistory	<u>-</u>	
Media affected Bluiding Material:	_	
Media affected indoor air:		
Building material media cleaned up:		
Indoor air media cleaned up:	_	
Unknown media cleaned up:	_	
Past Use: Multistory	-	
Property Description:	The Property is currently developed as a multi sto	ory wood/brick and
	asphalt shingled gable rook commercial hotel buil northern portion of an approximately 9.43 acre pa	lding located on the

asphalt shingled gable roof commercial hotel building located on the northern portion of an approximately 9.43 acre parcel of land bordered to the north by State Street, to the west by St Clair Street, to the south by Thomas Edison Drive and to the east by the Thomas Edison Parkway and St Clair River. The Property also consists of one outparcel of approximately 2.59 acres (mainly parking lot) and four former residential lots located along the east side of St Clair

EDR ID Number Database(s) EPA ID Number

Street. The building looprint is approximately 52,337 square feet and is comprised of approximately 150 norms, a pool, a dring loopring. 14 meening norms and a ballicom. The building ways built in approximately 1584. Former uses of the 500 Thomas Edison Parkway Property address are non-axistent, as the original address of the Property was 500 State Street until a petition was filed in 1927 with the City of Property was the city of Property was 500 State Street until a petition was filed in 1927 with the City of Property was the early 1970s and the Grand Trunk Rail Road operations prior to that (including a roundhouse) hack to the 1880s. The building is surrounded by a sphalt paved parking area and accessed from both Thomas Edison Parkway Property Number: Elso V Poverty Percent: 421 Below Poverty Percent: 421 Below Poverty Percent: 421 Below Poverty Percent: 421 Below Poverty Percent: 421 Watant Housing Number: 421 Below Poverty Percent: 423 Vacant Housing Number: 424 1339 Unemployed Number: 4250 133 Vacant Housing Number: 4264 1339 Unemployed Number: 4264 4264 42663 1430 <th>THOMAS EDISON INN/BLUE WATER CO</th> <th>NVENTION CENTER (Continued)</th> <th>1017782545</th>	THOMAS EDISON INN/BLUE WATER CO	NVENTION CENTER (Continued)	1017782545
Below Poverty Percent: 22.54 Meidan Income 6242 Meidan Income Number: 1067 Weidan Income Percent: 57.12 Vacant Housing Vercent: 13.39 Unemployed Number: 181 Unemployed Number: 9.69 Name: THOMAS EDISON INN/BLUE WATER CONVENTION CENTER Address: 500 THOMAS EDISON PARKWAY City,State,Zip: PORT HURON, MI 48060 Recipient Name: St. Clair County Brownfield Redevelopment Authority Grant Type: Assessment Property Number: 74-06-375-004-000 Parcel size: 1.20 Latitude: 42.9984188 Longitude: 42.9984188 Longitude: - Address Matching-House Number - Aigh Darker Street, to the south by Thomas Edison Drive and to the east by the Thomas Edison Drive and to the east by the Thomas Edison Drive and to the east by the Thomas Edison Parkway and St Clair River. The Property also consists of one outparcel of approximately 2.59 acres (mainly parking lot) and four former residential lots located along the east side of St Clair Street, to the south by Thomas Edison Drive and to the east by the Thomas Edison Parkway and St Clair River. The Property also consists of one outparcel of approximately 150 croms, a pool, a dining lounge, 14 meeting rooms		is comprised of approximately 150 rooms, a pool, a c meeting rooms and a ballroom. The building was bui 1984. Former uses of the 500 Thomas Edison Parkw are non-existent, as the original address of the Prope State Street until a petition was filed in 1987 with the Huron for the current 500 Thomas Edison Parkway a former uses of the 500 State Street address include a (Peerless Cement Corporation) from approximately t the early 1970s and the Grand Trunk Rail Road oper (including a roundhouse) back to the 1880s. The buil by a asphalt paved parking area and accessed from	dining lounge, 14 It in approximately vay Property address erty was 500 City of Port address. However, a cement plant he late 1920s until rations prior to that Iding is surrounded
Meidan Income: 6242 Meidan Income Number: 1067 Meidan Income Percent: 57.12 Vacant Housing Percent: 13.39 Unemployed Number: 181 Unemployed Number: 9.69 Name: THOMAS EDISON INN/BLUE WATER CONVENTION CENTER Address: 500 THOMAS EDISON PARKWAY City, State,Zip: PORT HURON, MI 48060 Recipient Name: St. Clair County Brownfield Redevelopment Authority Grant Type: Assessment Property Number: 74-06-375-0040-000 Parcel size: 12.02 Latitude: 42.49984188 Longitude: -82.4272066 HGM Label: Address Matching-House Number Map Scale: - Point of Reference: Entrance Point of a Facility or Station Highlights: Former Use: The Property is currently developed as a multi story, wood/brick and asphalt shingled gable roof commercial hotel building located on the norther portion of an approximately 4.94.3 acre parcel of land bordered to the north by State Street, to the west by St Clair Street, to the south by Thomas Edison Drive and to the east side of St Clair Street, the building footprint is approximately 4.33 acre parcel of land four former residential lots located along the east side of St	Below Poverty Number:	421	
Meidan Income Number:1067Meidan Income Percent:57.12Vacant Housing Number:113Vacant Housing Number:181Unemployed Number:9.69Name:THOMAS EDISON INN/BLUE WATER CONVENTION CENTERAddress:500 THOMAS EDISON PARKWAYCity, State,Zip:PORT HURON, MI 48060Recipient Name:St. Clair County Brownfield Redevelopment AuthorityGrant Type:AssessmentProperty Number:12.02Latitude:42.9984188Longitude:-8.2472066HCM Label:Address Matching-House NumberMap Scale:-Point of Reference:Entrance Point of a Facility or StationHighlights:Former Use: The Property is currently developed as a multi story, wood/brick and asphalt shingled gable roof commercial hotel building located on the northern portion of an approximately 9.43 acre parcel of alar bordered to the north portion of an approximately 9.43 acre parcel of alar bordered to the north portion of approximately 9.43 rece (mainly parking lot) and four former residential lots located along the east by the Thomas Edison Drive and to the east by the Thomas Edison Parkway and St Clair Street, to the west by St Clair Street, to the south by Thomas Edison Drive and to the east by the Thomas Edison Parkway and St Clair Street, to the east by the Thomas Edison Parkway and St Clair Street, to the sets by the Thomas Edison Parkway and St Clair Street, to the sets by the Thomas Edison Parkway and St Clair Street, to the sets by St Clair Street, to the south by Thomas Edison Drive and state of street statie of approximately 150 rooms, a pool, a dining lounge, 14 meeting rooms and a balroom, The building was built in approximately 1984. Former uses of the	Below Poverty Percent:	22.54	
Meidan Income Percent:57.12Vacant Housing Number:113Vacant Housing Percent:13.39Unemployed Number:181Unemployed Percent:9.69Name:THOMAS EDISON INN/BLUE WATER CONVENTION CENTERAddress:500 THOMAS EDISON PARKWAYCity, State, Zip:PORT HURON, MI 48060Recipient Name:St. Clair County Brownfield Redevelopment AuthorityGrant Type:AssessmentProperty Number:74-06-375-0040-000Parcel size:12.02Latitude:42.9984188Longitude:-82.4272066HCM Label:Address Matching-House NumberMap Scale:-Point of Reference:Entrance Point of a Facility or StationHighlights:Former Use: The Property is currently developed as a multi story, wood/brick and asphalt shingled gable roof commercial hotel building located on the northern portion of an approximately 9.43 acre parcel of lair Street, to the south by Thomas Edison Drive and to the east by the Thomas Edison Parkway and St Clair River. The Property also consists of one outparcel of approximately 2.53 acres (mainty parking lot) and four former residential lots located along the east side of St Clair Street, to the south by Thomas Edison Drive and south parking lot) and four former uses of the 500 Thomas Edison Parkway address. However, former uses of the 500 Thomas Edison Parkway address of the Property was 500 State Street until apetition was fided in 1987 with the City of Port Humo for the current 500 Thomas Edison Parkway address of the Property was 500 State Street until apetition was fided in 1987 with the City of Port Huron for the current 500 Thomas Edison Parkway<	Meidan Income:	6242	
Vacant Housing Number:113Vacant Housing Percent:13.39Unemployed Number:181Unemployed Percent:9.69Name:THOMAS EDISON INN/BLUE WATER CONVENTION CENTERAddress:500 THOMAS EDISON PARKWAYCity,State.Zip:PORT HURON, MI 49060Recipient Name:St. Clair County Brownfield Redevelopment AuthorityGrant Type:74-06-375-004-000Parcel size:12.02Latitude:42.9984188Longitude:-9.24.472066HCM Label:Address Matching-House NumberMap Scale:-Point of Reference:Entrance Point of a Facility or StationHighlights:Former Use: The Property is currently developed as a multi story, wood/brick and asphalt shingled gable roof commercial hotel building located on the northern portion of an approximately 9.43 acre parcel of land bordered to the north by State Street, to the east by StClair Street, to the south by Thomas Edison Drive and to the east by the Thomas Edison Parkway and St Clair Street, may residential lots located along the east side of St Clair Street, The building locipart in approximately 150 rooms, a pool, a dining lounge, 14 meeting rooms and a balroom. The building was built in approximately 1984. Former uses of the 500 Thomas Edison Drive and to the edison Parkway address. However, former uses of the 500 Thomas Edison Parkway address. However, former uses of the 500 Thomas Edison Drive and accessed from but Huron fort he current 500 Thomas Edison Parkway address. However, former uses of the 500 Thomas Edison Parkway address. However, former uses of the 500 Thomas Edison Parkway address include a cement Jplant (Peerless Cement Corporation) from approximately the late 1920s until the early 1970	Meidan Income Number:	1067	
Vacant Housing Percent:13.39Unemployed Number:181Unemployed Percent:9.69Name:THOMAS EDISON INN/BLUE WATER CONVENTION CENTERAddress:500 THOMAS EDISON PARKWAYCity,State,Zip:PORT HURON, MI 48060Recipient Name:St. Clair County Brownfield Redevelopment AuthorityGrant Type:AssessmentProperty Number:74-06-375-0040-000Parcel size:12.02Latitude:42.9984188Longitude:-82.4272066HCM Label:Address Matching-House NumberMap Scale:-Point of Reference:Former Use: The Property is currently developed as a multi story, wood/brick and asphalt shingled gable roof commercial hotel building located on the northern portion of an approximately 9.43 acre parcel of land bordered to the north by State Street, to the west by St Clair Street, to the south by Thomas Edison Drive and to the east store ocnsists of one outparcel of approximately 2.59 acres (mainly parking lot) and four former residential lots located along the east side of St Clair Street. The building footprint is approximately 2.537square feet and is comprised of approximately 150 rooms, a pool, a dining lounge, 14 meeting rooms and a ballroom. The building was built in approximately 160 rooms ax file of Parkway Property address are non-existent, as the original address of the Property as 500 State Street and is approximately the late 1920s until the early 1970s and the Grand Trunk Rail Road operations prior to that (including a roundhouse) back to the 1880s. The building is surroundhouse) back to the 1880s. The building is accessed from both Thomas Edison Drive and State Street.	Meidan Income Percent:	57.12	
Unemployed Number:181Unemployed Percent:9.69Name:THOMAS EDISON INN/BLUE WATER CONVENTION CENTERAddress:500 THOMAS EDISON PARKWAYCity, State, Zip:PORT HURON, MI 48060Recipient Name:St. Clair County Brownfield Redevelopment AuthorityGrant Type:AssessmentProperty Number:74-06-375-0040-000Parcel size:12.02Latitude:42.9984188Longitude:-82.4272066HCM Label:Address Matching-House NumberMap Scale:-Point of Reference:Entrance Point of a Facility or StationHighlights:Former Use: The Property is currently developed as a multi story, wood/brick and asphalt shingled gable roof commercial hotel building located on the northern portion of an approximately 9.43 acre parcel of land bordered to the north by State Street, to the west by StClair Street, to the south by Thomas Edison Drive and to the east by the Thomas Edison Parkway and St Clair River. The Property also consists of one outparcel of approximately 150 rooms, a pool, a dining loung, 14 meeting rooms and a ballroom. The building was built in approximately 149.43.73square feet and is comprised of approximately 150 rooms, a pool, a dining lounge, 14 meeting rooms and a ballorom. The building was built in approximately 190 rooms, a pool, a dining lounge, 14 meeting rooms and a ballorom. The building was built in approximately 190 rooms, a pool, a dining lounge, 14 meeting rooms and a ballorom. The building was built in approximately 190 rooms, a pool, a dining lounge, 14 meeting rooms and a ballroom. The building was built in approximately 190 rooms, a pool, a dining lounge, 14 meeting rooms and a ballroom. The building was built in approxi	Vacant Housing Number:	113	
Unemployed Percent:9.69Name:THOMAS EDISON INN'BLUE WATER CONVENTION CENTERAddress:500 THOMAS EDISON PARKWAYCity, State, Zip:PORT HURON, MI 48060Recipient Name:St. Clair County Brownfield Redevelopment AuthorityGrant Type:AssessmentProperty Number:74:06-375-0040-000Parcel size:12.02Latitude:42.9984188Longitude:-82.4272066HCM Label:Address Matching-House NumberMap Scale:-Point of Reference:Entrance Point of a Facility or StationHighlights:Former Use: The Property is currently developed as a multi story, wood/brick and asphalt shingled gable roof commercial hotel building located on the northerm portion of an approximately 4.34 acre parcel of land bordered to the north by State Street, to the west by St Clair Street, to the south by Thomas Edison Drive and to the east side of St Clair Street. The building footprint is approximately 2.59 acres (mainly parking lot) and four former residential lots located and meeting noom-resistent, as the original address of the Thomas Edison Prive and a baliform. The Property also consists of one outparcel of approximately 2.59 acres (mainly parking lot) and four former uses of the 500 Thomas Edison Parkway Property address are non-existent, as the original address of the Property was 500 State Street until a petition was filed in 1987 with the City of Port Huron for the current 500 Thomas Edison Parkway address. However, former uses of the 500 Thomas Edison Parkway address. However, former uses of the 500 Thomas Edison Parkway address. However, former uses of the 500 Thomas Edison Parkway address. However, former uses of the 500 Thomas Edison P	Vacant Housing Percent:	13.39	
Name: Address:THOMAS EDISON INN/BLUE WATER CONVENTION CENTER 500 THOMAS EDISON PARKWAYCity,State,Zip: Grant Type: Property Number:PORT HURON, MI 48060Property Number:St. Clair County Brownfield Redevelopment Authority AssessmentProperty Number:74-06-375-0040-000Parcel size: Latitude:12.02Latitude: Assessment42.9984188Longitude: HCM Label: Map Scale: Point of Reference:-Point of Reference: Highlights:Entrance Point of a Facility or StationHighlights:Former Use: The Property is currently developed as a multi story, wood/brick and asphalt shingled gable roof commercial hotel building located on the northern portion of an approximately 9.43 acre parcel of land bordered to the north by State Street, to the west by St Clair Street, to the south by Thomas Edison Drive and to the east by the Thomas Edison Parkway and St Clair River. The Property also consists of one outparcel of approximately 2.59 acres (mainly parking loi) and four former residential lots located along the east side of St Clair Street. The building rooms and a ballorom. The building was built in approximately 1984. Former uses of the 500 Thomas Edison Parkway Property address are non-existent, as the original address of the Property was 500 State Street until a petition was field in 1987 with the City of Port Huron for the current 500 Thomas Edison Parkway address. However, former uses of the 500 Thomas Edison Parkway address. However, former uses of the 500 Thomas Edison Parkway address. However, former uses of the 500 Thomas Edison Parkway address. However, former uses of the 500 Thomas Edison Parkway address. However, former uses of the 500 Thomas Edison Parkway address. However, former uses of the		181	
Address:500 THOMAS EDISON PARKWAYCity,State,Zip:PORT HURON, MI 48060Recipient Name:St. Clair County Brownfield Redevelopment AuthorityGrant Type:AssessmentProperty Number:74-06-375-0040-000Parcel size:12.02Latitude:42.9984188Longitude:-82.4272066HCM Label:Address Matching-House NumberMap Scale:-Point of Reference:Entrance Point of a Facility or StationHighlights:Former Use: The Property is currently developed as a multi story, wood/brick and asphalt shingled gable roof commercial hotel building located on the northern portion of an approximately 9.43 acre parcel of land bordered to the north by State Street, to the south by Thomas Edison Drive and to the east by the Thomas Edison Parkway and St Clair River. The Property also consists of one outparcel of approximately 2.59 acres (mainly parking lot) and four former residential lots located along the east side of St Clair Street. The building footprint is approximately 62,337 square feet and is comprised of approximately 150 rooms, a pool, a dining lounge, 14 meeting rooms and a ballroom. The building was built in approximately 1984. Former uses of the 500 Thomas Edison Parkway Property address are non-existent, as the original address of the Property was 500 State Street until petition was filed in 1987 with the City of Port Huron for the current 500 Thomas Edison Parkway address. However, former uses of the 500 Thomas Edison Parkway address differs. However, former uses of the 500 Thomas Edison Parkway address differs. However, former uses of the 500 State Street and is comprised of approximately the ta 1987 with the City of Port Huron for the current 500 Thomas Edison Parkw	Unemployed Percent:	9.69	
City,State,Zip:PORT HURON, MI 48060Recipient Name:St. Clair County Brownfield Redevelopment AuthorityGrant Type:AssessmentProperty Number:74-06-375-0040-000Parcel size:12.02Latitude:42.9984188Longitude:82.4272066HCM Label:Address Matching-House NumberMap Scale:-Point of Reference:Entrance Point of a Facility or StationHighlights:Former Use: The Property is currently developed as a multi story, wood/brick and asphalt shingled gable roof commercial hotel building located on the northern portion of an approximately 9.43 acre parcel of land bordered to the north by State Street, to the west by St Clair Street, to the south by Thomas Edison Drive and to the east by the Thomas Edison Parkway and St Clair River. The Property also consists of one outparcel of approximately 2.59 acres (maint) parking lot) and four former residential lots located along the east side of St Clair Street. The building footprint is approximately 62.337 square feet and is comprised of approximately 2.59 acres (maint) parking lot) and four former residential lots located along the east side of St Clair Street. The building footprint is approximately 62.337 square feet and is comprised of approximately 62.337 square feet and is comprised of approximately 2.59 acres (maint) park way Property address are non-existent, as the original address of the Property was 500 State Street until a petition was filed in 1987 with the City of Port Huron for the current 500 Thomas Edison Parkway address. However, former uses of the 500 State Street address include a cerement plant (Peerless Cement Corporation) from approximately the late 1920s until the early 1970s and the Grand Trunk Rail Road <br< td=""><td></td><td></td><td>N CENTER</td></br<>			N CENTER
Recipient Name:St. Clair County Brownfield Redevelopment AuthorityGrant Type:AssessmentProperty Number:74-06-375-0040-000Parcel size:12.02Latitude:42.9984188Longitude:-82.4272066HCM Label:Address Matching-House NumberMap Scale:-Point of Reference:Entrance Point of a Facility or StationHighlights:Former Use: The Property is currently developed as a multi story, wood/brick and asphalt shingled gable roof commercial hotel building located on the northern portion of an approximately 9.43 acre parcel of land bordered to the north by State Street, to the west by St Clair Street, to the south by Thomas Edison Drive and to the east by the Thomas Edison Parkway and St Clair River. The Property also consists of one outparcel of approximately 2.59 acres (mainly parking lot) and four former residential lots located along the east side of St Clair Street. The building footprint is approximately 5.337 square feet and is comprised of approximately 150 rooms, a pool, a dining lounge, 14 meeting rooms and a ballroom. The building was built in approximately 1984. Former uses of the 500 Thomas Edison Parkway Property address are non-existent, as the original address of the Property was 500 State Street until a petition was filed in 1987 with the City of Port Huron for the current 500 Thomas Edison Parkway address. However, former uses of the 500 Thomas Edison Parkway address. However, former uses of the 500 Thomas Edison Parkway address. However, former uses of the 500 Thomas Edison Parkway address. However, former uses of the 500 State Street address include a cement plant (Peerless Cement Corporation) from approximately the late 1920s until the early 1970s and the Grand Trunk Rail Road<			
Grant Type: Assessment Property Number: 74-06-375-0040-000 Parcel size: 12.02 Latitude: 42.9984188 Longitude: -82.4272066 HCM Label: Address Matching-House Number Map Scale: - Point of Reference: Entrance Point of a Facility or Station Highlights: Former Use: The Property is currently developed as a multi story, wood/brick and asphalt shingled gable roof commercial hotel building located on the northern portion of an approximately 9.43 acre parcel of land bordered to the north by State Street, to the west by St Clair Street, to the south by Thomas Edison Drive and to the east by the Thomas Edison Parkway and St Clair River. The Property also consists of one outparcel of approximately 2.59 acres (mainly parking lot) and four former residential lots located along the east side of St Clair Street. The building footprint is approximately 62,337 square feet and is comprised of approximately 150 rooms, a pool, a dining lounge, 14 meeting rooms and a ballroom. The building was built in approximately 1984. Former uses of the 500 Thomas Edison Parkway address. Are original address of the Property was 500 State Street until a petition was filed in 1987 with the City of Port Huron for the current 500 Thomas Edison Parkway address. However, former uses of the 500 State Street address include a cement plant (Peerless Cement Corporation) from approximately the late 1920s until the early 1970s and the Grand Trunk Rail Road operations prior to that (including a roundhouse) back to the 1880s. The building is surrounded by a asphalt paved parking area and accessed f			,
Property Number:74-06-375-0040-000Parcel size:12.02Latitude:42.9984188Longitude:-82.4272066HCM Label:Address Matching-House NumberMap Scale:-Point of Reference:Entrance Point of a Facility or StationHighlights:Former Use: The Property is currently developed as a multi story, wood/brick and asphalt shingled gable roof commercial hotel building located on the northern portion of an approximately 9.43 acre parcel of land bordered to the north by State Street, to the west by St Clair Street, to the south by Thomas Edison Drive and to the east by the Thomas Edison Parkway and St Clair River. The Property also consists of one outparcel of approximately 2.59 acres (mainly parking lot) and four former residential lots located along the east side of St Clair Street. The building rooms and a ballroom. The building was built in approximately 1984. Former uses of the 500 Thomas Edison Parkway Property address are non-existent, as the original address of the Property was 500 State Street until a petition was filed in 1987 with the City of Port Huron for the current 500 Thomas Edison Parkway address. However, former uses of the 500 State Street address include a cement plant (Peerless Cement Corporation) from approximately the late 1920s until the early 1970s and the Grand Trunk Rail Road operations prior to that (including a roundhouse) back to the 1880s. The building is surrounded by a asphalt paved parking area and accessed from both Thomas Edison Drive and State Street.	•		/
Parcel size:12.02Latitude:42.9984188Longitude:82.4272066HCM Label:Address Matching-House NumberMap Scale:-Point of Reference:Entrance Point of a Facility or StationHighlights:Former Use: The Property is currently developed as a multi story, wood/brick and asphalt shingled gable roof commercial hotel building located on the northern portion of an approximately 9.43 acre parcel of land bordered to the north by State Street, to the west by St Clair Street, to the south by Thomas Edison Drive and to the east by the Thomas Edison Parkway and St Clair River. The Property also consists of one outparcel of approximately 2.59 acres (mainly parking lot) and four former residential lots located along the east side of St Clair Street. The building footprint is approximately 62,337 square feet and is comprised of approximately 150 rooms, a pool, a dring lounge, 14 meeting rooms and a ballroom. The building was built in approximately 1984. Former uses of the 500 Thomas Edison Parkway Property was 500 State Street until a petition was filed in 1987 with the City of Port Huron for the current 500 Thomas Edison Parkway address. However, former uses of the 500 State Street address include a cement plant (Peerless Cement Corporation) from approximately the late 1920s until the early 1970s and the Grand Trunk Rail Road operations prior to that (including a roundhouse) back to the 1880s. The building is surrounded by a asphalt paved parking area and accessed from both Thomas Edison Drive and State Street.			
Latitude:42.9984188Longitude:-82.4272066HCM Label:Address Matching-House NumberMap Scale:-Point of Reference:Entrance Point of a Facility or StationHighlights:Former Use: The Property is currently developed as a multi story, wood/brick and asphalt shingled gable roof commercial hotel building located on the northern portion of an approximately 9.43 acre parcel of land bordered to the north by State Street, to the west by St Clair Street, to the south by Thomas Edison Drive and to the east by the Thomas Edison Parkway and St Clair River. The Property also consists of one outparcel of approximately 2.59 acres (mainly parking lot) and four former residential lots located along the east side of St Clair Street. The building footprint is approximately 62,337 square feet and is comprised of approximately 192.430 square feet and is comprised of approximately 62,337 square feet and is comprised of approximately 192.50 mores, a pool, a dining lounge, 14 meeting rooms and a ballroom. The building was built in approximately 1984. Former uses of the 500 Thomas Edison Parkway Property was 500 State Street until a petition was filed in 1987 with the City of Port Huron for the current 500 Thomas Edison Parkway address. However, former uses of the 500 State Street address include a cement plant (Peerless Cement Corporation) from approximately the late 1920s until the early 1970s and the Grand Trunk Rail Road operations prior to that (including a roundhouse) back to the 1880s. The building is surrounded by a asphalt paved parking area and accessed from both Thomas Edison Drive and State Street.			
Longitude:-82.4272066HCM Label:Address Matching-House NumberMap Scale:-Point of Reference:Entrance Point of a Facility or StationHighlights:Former Use: The Property is currently developed as a multi story, wood/brick and asphalt shingled gable roof commercial hotel building located on the northern portion of an approximately 9.43 acre parcel of land bordered to the north by State Street, to the west by St Clair Street, to the south by Thomas Edison Drive and to the east by the Thomas Edison Parkway and St Clair River. The Property also consists of one outparcel of approximately 2.59 acres (mainly parking lot) and four former residential lots located along the east side of St Clair Street, to the building footprint is approximately 62,337 square feet and is comprised of approximately 150 rooms, a pool, a dining lounge, 14 meeting rooms and a ballroom. The building was built in approximately 1984. Former uses of the 500 Thomas Edison Parkway Property adress are non-existent, as the original address of the Property was 500 State Street until a petition was filed in 1987 with the City of Port Huron for the current 500 Thomas Edison Parkway address. However, former uses of the 500 State Street address include a cement plant (Peerless Cement Corporation) from approximately the late 1920s until the early 1970s and the Grand Trunk Rail Road operations prior to that (including a roundhouse) back to the 1880s. The building is surrounded by a asphalt paved parking area and accessed from both Thomas Edison Drive and State Street.			
HCM Label:Address Matching-House NumberMap Scale:-Point of Reference:Entrance Point of a Facility or StationHighlights:Former Use: The Property is currently developed as a multi story, wood/brick and asphalt shingled gable roof commercial hotel building located on the northern portion of an approximately 9.43 acre parcel of land bordered to the north by State Street, to the west by St Clair Street, to the south by Thomas Edison Drive and to the east by the Thomas Edison Parkway and St Clair River. The Property also consists of one outparcel of approximately 2.59 acres (mainly parking lot) and four former residential lots located along the east side of St Clair Street. The building footprint is approximately 62,337 square feet and is comprised of approximately 150 rooms, a pool, a dining lounge, 14 meeting rooms and a ballroom. The building was built in approximately 1984. Former uses of the 500 Thomas Edison Parkway Property was 500 State Street until a petition was filed in 1987 with the City of Port Huron for the current 500 Thomas Edison Parkway address. However, former uses of the 500 State Street address include a cement plant (Peeles Cement Corporation) from approximately the late 1920s until the early 1970s and the Grand Trunk Rail Road operations prior to that (including a roundhouse) back to the 1880s. The building is surrounded by a asphalt paved parking area and accessed from both Thomas Edison Drive and State Street.			
Map Scale:Point of Reference:Highlights:Entrance Point of a Facility or StationFormer Use: The Property is currently developed as a multi story, wood/brick and asphalt shingled gable roof commercial hotel building located on the northern portion of an approximately 9.43 acre parcel of land bordered to the north by State Street, to the west by St Clair Street, to the south by Thomas Edison Drive and to the east by the Thomas Edison Parkway and St Clair River. The Property also consists of one outparcel of approximately 2.59 acres (mainly parking lot) and four former residential lots located along the east side of St Clair Street. The building footprint is approximately 62.337 square feet and is comprised of approximately 150 rooms, a pool, a dining lounge, 14 meeting rooms and a ballroom. The building was built in approximately 1984. Former uses of the 500 Thomas Edison Parkway address are non-existent, as the original address of the Property was 500 State Street until a petition was filed in 1987 with the City of Port Huron for the current 500 Thomas Edison Parkway address. However, former uses of the 500 State Street address include a cement plant (Peeles Cement Corporation) from approximately the late 1920s until the early 1970s and the Grand Trunk Rail Road operations prior to that (including a roundhouse) back to the 1880s. The building is surrounded by a asphalt paved parking area and accessed from both Thomas Edison Drive and State Street.	-		
Point of Reference: Highlights:Entrance Point of a Facility or StationHighlights:Former Use: The Property is currently developed as a multi story, wood/brick and asphalt shingled gable roof commercial hotel building located on the northern portion of an approximately 9.43 acre parcel of land bordered to the north by State Street, to the west by St Clair Street, to the south by Thomas Edison Drive and to the east by the Thomas Edison Parkway and St Clair River. The Property also consists of one outparcel of approximately 2.59 acres (mainly parking lot) and four former residential lots located along the east side of St Clair Street. The building footprint is approximately 62,337 square feet and is comprised of approximately 150 rooms, a pool, a dining lounge, 14 meeting rooms and a ballroom. The building was built in approximately 1984. Former uses of the 500 Thomas Edison Parkway Property address are non-existent, as the original address of the Property was 500 State Street until a petition was filed in 1987 with the City of Port Huron for the current 500 Thomas Edison Parkway address. However, former uses of the 500 State Street address include a cement plant (Peerless Cement Corporation) from approximately the late 1920s until the early 1970s and the Grand Trunk Rail Road operations prior to that (including a roundhouse) back to the 1880s. The building is surrounded by a asphalt paved parking area and accessed from both Thomas Edison Drive and State Street.		-	
Highlights:Former Use: The Property is currently developed as a multi story, wood/brick and asphalt shingled gable roof commercial hotel building located on the northern portion of an approximately 9.43 acre parcel of land bordered to the north by State Street, to the west by St Clair Street, to the south by Thomas Edison Drive and to the east by the Thomas Edison Parkway and St Clair River. The Property also consists of one outparcel of approximately 2.59 acres (mainly parking lot) and four former residential lots located along the east side of St Clair Street. The building footprint is approximately 62,337 square feet and is comprised of approximately 150 rooms, a pool, a dining lounge, 14 meeting rooms and a ballroom. The building was built in approximately 1984. Former uses of the 500 Thomas Edison Parkway Property was 500 State Street until a petition was filed in 1987 with the City of Port Huron for the current 500 Thomas Edison Parkway address. However, former uses of the 500 State Street address include a cement plant (Peerless Cement Corporation) from approximately the late 1920s until the early 1970s and the Grand Trunk Rail Road operations prior to that (including a roundhouse) back to the 1880s. The building is surrounded by a asphalt paved parking area and accessed from both Thomas Edison Drive and State Street.	•	Entrance Point of a Facility or Station	
Datum: North American Datum of 1983	Highlights:	Former Use: The Property is currently developed as wood/brick and asphalt shingled gable roof commerce located on the northern portion of an approximately so of land bordered to the north by State Street, to the w Clair Street, to the south by Thomas Edison Drive and the Thomas Edison Parkway and St Clair River. The consists of one outparcel of approximately 2.59 acress lot) and four former residential lots located along the St Clair Street. The building footprint is approximately square feet and is comprised of approximately 150 ro dining lounge, 14 meeting rooms and a ballroom. The built in approximately 1984. Former uses of the 500 Parkway Property address are non-existent, as the o the Property was 500 State Street until a petition was with the City of Port Huron for the current 500 Thoma address. However, former uses of the 500 State Street a cement plant (Peerless Cement Corporation) from late 1920s until the early 1970s and the Grand Trunk operations prior to that (including a roundhouse) bac The building is surrounded by a asphalt paved parkir accessed from both Thomas Edison Drive and State	tial hotel building 2.43 acre parcel vest by St ad to the east by Property also s (mainly parking east side of y 62,337 boms, a pool, a e building was Thomas Edison original address of s filed in 1987 as Edison Parkway the taddress include approximately the ta Rail Road k to the 1880s. ng area and
	Datum:	North American Datum of 1983	

Map ID	
Direction	
Distance	
Elevation	Site

Database(s)

EDR ID Number EPA ID Number

THO	OMAS EDISON INN/BLUE WATER CON	VENTION CENTER (Continued)	101
	Acres Property ID:	183521	
	IC Data Access:		
	Start Date:		
	Redev Completition Date:	-	
	Completed Date:	-	
	Acres Cleaned Up:		
	Cleanup Funding:	-	
	Cleanup Funding Source:	-	
	Assessment Funding:	1948	
	Assessment Funding Source:	EPA	
	Redevelopment Funding:	-	
	Redev. Funding Source:	-	
	Redev. Funding Entity Name:	-	
	Redevelopment Start Date:	-	
	Assessment Funding Entity:	US EPA - Brownfields Assessment Cooperative Agreement	
	Cleanup Funding Entity:	-	
	Grant Type:	Hazardous & Petroleum	
	Accomplishment Type:	Phase II Environmental Assessment	
	Accomplishment Count:	Y	
	Cooperative Agreement Number:	00E00406	
	Start Date:	8/14/2012	
	Ownership Entity:	Private	
	Completion Date:	9/18/2012	
	Current Owner:	-	
	Did Owner Change:	Ν	
	Cleanup Required:	N	
	Video Available:	N	
	Photo Available:	Y	
	Institutional Controls Required:	N	
	IC Category Proprietary Controls:	-	
	IC Cat. Info. Devices:	-	
	IC Cat. Gov. Controls:	-	
	IC Cat. Enforcement Permit Tools:	-	
	IC in place date:	-	
	IC in place:	Ν	
	State/tribal program date:	-	
	State/tribal program ID: State/tribal NFA date:	-	
		-	
	Air cleaned: Asbestos found:	-	
	Asbestos iouna. Asbestos cleaned:	-	
	Controled substance found:	-	
	Controled substance cleaned:		
	Drinking water affected:		
	Drinking water cleaned:		
	Groundwater affected:		
	Groundwater cleaned:	<u>.</u>	
	Lead contaminant found:	<u>.</u>	
	Lead cleaned up:	-	
	No media affected:	-	
	Unknown media affected:	Y	
	Other cleaned up:	-	
	Other metals found:	-	
	Other metals cleaned:	-	
	Other contaminants found:	-	
	Other contams found description:	-	
	PAHs found:	-	

THOMAS EDISON INN/BLUE WATER CONVENTION CENTER (Continued)

Map ID Direction Distance Elevation Site

Database(s)

EDR ID Number EPA ID Number

PAHs cleaned up:	<u>.</u>	
PCBs found:	-	
PCBs cleaned up:	-	
Petro products found:	<u>.</u>	
Petro products cleaned:	-	
Sediments found:	<u>_</u>	
Sediments cleaned:	<u>_</u>	
Soil affected:	_	
Soil cleaned up:		
Surface water cleaned:		
VOCs found:		
VOCs cleaned:	-	
	-	
Cleanup other description: Num. of cleanup and re-dev. jobs:	-	
	-	
Past use greenspace acreage:	-	
Past use residential acreage: Surface Water:	-	
	-	
Past use commercial acreage:	12.02	
Past use industrial acreage:		
Future use greenspace acreage:	-	
Future use residential acreage:	-	
Future use commercial acreage:	12.02	
Future use industrial acreage:	-	
Superfund Fed. landowner flag:	-	
Arsenic cleaned up:	-	
Cadmium cleaned up:	-	
Chromium cleaned up:	-	
Copper cleaned up:	-	
Iron cleaned up:	-	
mercury cleaned up:	-	
Nickel Cleaned Up:	-	
No clean up:	-	
Pesticides cleaned up:	•	
Selenium cleaned up:	•	
SVOCs cleaned up:		
Unknown clean up:	-	
Arsenic contaminant found:	-	
Cadmium contaminant found:	-	
Chromium contaminant found:	<u>.</u>	
Copper contaminant found:	<u>-</u>	
Iron contaminant found:		
Mercury contaminant found:		
Nickel contaminant found:	<u>.</u>	
No contaminant found:		
Pesticides contaminant found:	-	
Selenium contaminant found:	-	
SVOCs contaminant found:	-	
Unknown contaminant found:	-	
	-	
Future Use: Multistory	-	
Media affected Bluiding Material:	-	
Media affected indoor air:	-	
Building material media cleaned up:	-	
Indoor air media cleaned up:	-	
Unknown media cleaned up:	-	
Past Use: Multistory	-	
Property Description:	The Property is currently developed as a multi story, wood/brick and asphalt shingled gable roof commercial hotel building located on the	

22.54

6242

1067

57.12

13.39

113

181

EDR ID Number Database(s) EPA ID Number

THOMAS EDISON INN/BLUE WATER CONVENTION CENTER (Continued)

1017782545

northern portion of an approximately 9.43 acre parcel of land bordered to the north by State Street, to the west by St Clair Street, to the south by Thomas Edison Drive and to the east by the Thomas Edison Parkway and St Clair River. The Property also consists of one outparcel of approximately 2.59 acres (mainly parking lot) and four former residential lots located along the east side of St Clair Street. The building footprint is approximately 62,337 square feet and is comprised of approximately 150 rooms, a pool, a dining lounge, 14 meeting rooms and a ballroom. The building was built in approximately 1984. Former uses of the 500 Thomas Edison Parkway Property address are non-existent, as the original address of the Property was 500 State Street until a petition was filed in 1987 with the City of Port Huron for the current 500 Thomas Edison Parkway address. However, former uses of the 500 State Street address include a cement plant (Peerless Cement Corporation) from approximately the late 1920s until the early 1970s and the Grand Trunk Rail Road operations prior to that (including a roundhouse) back to the 1880s. The building is surrounded by a asphalt paved parking area and accessed from both Thomas Edison Drive and State Street. 421

Below Poverty Number: Below Poverty Percent: Meidan Income: Meidan Income Number: Meidan Income Percent: Vacant Housing Number: Vacant Housing Percent: Unemployed Number: Unemployed Percent:

Name: Address: City,State,Zip: Recipient Name: Grant Type: Property Number: Parcel size: Latitude: Longitude: HCM Label: Map Scale: Point of Reference: Highlights: 9.69 THOMAS EDISON INN/BLUE WATER CONVENTION CENTER 500 THOMAS EDISON PARKWAY PORT HURON, MI 48060 St. Clair County Brownfield Redevelopment Authority Assessment 74-06-375-0040-000 12.02 42.9984188 -82.4272066 Address Matching-House Number

Entrance Point of a Facility or Station

Former Use: The Property is currently developed as a multi story, wood/brick and asphalt shingled gable roof commercial hotel building located on the northern portion of an approximately 9.43 acre parcel of land bordered to the north by State Street, to the west by St Clair Street, to the south by Thomas Edison Drive and to the east by the Thomas Edison Parkway and St Clair River. The Property also consists of one outparcel of approximately 2.59 acres (mainly parking lot) and four former residential lots located along the east side of St Clair Street. The building footprint is approximately 62,337 square feet and is comprised of approximately 150 rooms, a pool, a dining lounge, 14 meeting rooms and a ballroom. The building was built in approximately 1984. Former uses of the 500 Thomas Edison Parkway Property address are non-existent, as the original address of the Property was 500 State Street until a petition was filed in 1987 with the City of Port Huron for the current 500 Thomas Edison Parkway address. However, former uses of the 500 State Street address include

EDR ID Number Database(s) EPA ID Number

THOMAS EDISON INN/BLUE WATER CONVENTION CENTER (Continued)

	a cement plant (Peerless Cement Corporation) from approximately the late 1920s until the early 1970s and the Grand Trunk Rail Road operations prior to that (including a roundhouse) back to the 1880s. The building is surrounded by a asphalt paved parking area and accessed from both Thomas Edison Drive and State Street.
Datum:	North American Datum of 1983
Acres Property ID:	183521
IC Data Access:	•
Start Date:	•
Redev Completition Date:	•
Completed Date:	•
Acres Cleaned Up:	•
Cleanup Funding:	-
Cleanup Funding Source:	-
Assessment Funding:	-
Assessment Funding Source:	-
Redevelopment Funding:	-
Redev. Funding Source:	-
Redev. Funding Entity Name:	-
Redevelopment Start Date:	-
Assessment Funding Entity:	-
Cleanup Funding Entity:	-
Grant Type:	Hazardous & Petroleum
Accomplishment Type:	-
Accomplishment Count:	-
Cooperative Agreement Number:	00E00406
Start Date:	- Private
Ownership Entity:	Privale
Completion Date:	-
Current Owner: Did Owner Change:	- N
Cleanup Required:	N
Video Available:	N
Photo Available:	Y
Institutional Controls Required:	N
IC Category Proprietary Controls:	-
IC Cat. Info. Devices:	
IC Cat. Gov. Controls:	
IC Cat. Enforcement Permit Tools:	
IC in place date:	
IC in place:	Ν
State/tribal program date:	-
State/tribal program ID:	-
State/tribal NFA date:	-
Air cleaned:	-
Asbestos found:	-
Asbestos cleaned:	-
Controled substance found:	-
Controled substance cleaned:	
Drinking water affected:	
Drinking water cleaned:	
Groundwater affected:	
Groundwater cleaned:	-
Lead contaminant found:	-
Lead cleaned up:	-
No media affected:	-
Unknown media affected:	Υ

Map ID Direction Distance Elevation Site MAP FINDINGS

Database(s)

EDR ID Number EPA ID Number

Other cleaned up:	-
Other metals found:	-
Other metals cleaned:	-
Other contaminants found:	-
Other contams found description:	-
PAHs found:	
	-
PAHs cleaned up:	-
PCBs found:	-
PCBs cleaned up:	-
Petro products found:	-
Petro products cleaned:	-
Sediments found:	-
Sediments cleaned:	-
Soil affected:	-
Soil cleaned up:	_
Surface water cleaned:	_
VOCs found:	-
	-
VOCs cleaned:	-
Cleanup other description:	-
Num. of cleanup and re-dev. jobs:	-
Past use greenspace acreage:	-
Past use residential acreage:	-
Surface Water:	-
Past use commercial acreage:	12.02
Past use industrial acreage:	-
Future use greenspace acreage:	_
Future use residential acreage:	
5	-
Future use commercial acreage:	12.02
Future use industrial acreage:	-
Superfund Fed. landowner flag:	-
Arsenic cleaned up:	-
Cadmium cleaned up:	-
Chromium cleaned up:	-
Copper cleaned up:	-
Iron cleaned up:	-
mercury cleaned up:	-
Nickel Cleaned Up:	-
No clean up:	_
Pesticides cleaned up:	
•	-
Selenium cleaned up:	-
SVOCs cleaned up:	-
Unknown clean up:	-
Arsenic contaminant found:	-
Cadmium contaminant found:	-
Chromium contaminant found:	-
Copper contaminant found:	-
Iron contaminant found:	-
Mercury contaminant found:	-
Nickel contaminant found:	-
No contaminant found:	
Pesticides contaminant found:	-
	-
Selenium contaminant found:	-
SVOCs contaminant found:	-
Unknown contaminant found:	-
Future Use: Multistory	-
Media affected Bluiding Material:	-
Media affected indoor air:	-

THOMAS EDISON INN/BLUE WATER CONVENTION CENTER (Continued)	
Other elegand up	

Database(s)

EDR ID Number EPA ID Number

Building material media cleaned up:	-	
Indoor air media cleaned up:	-	
Unknown media cleaned up:	-	
Past Use: Multistory	-	
Property Description:	The Property is currently developed as a multi store asphalt shingled gable roof commercial hotel built northern portion of an approximately 9.43 acre part to the north by State Street, to the west by St Clais south by Thomas Edison Drive and to the east by Parkway and St Clair River. The Property also co- outparcel of approximately 2.59 acres (mainly part former residential lots located along the east side Street. The building footprint is approximately 62, is comprised of approximately 150 rooms, a pool, meeting rooms and a ballroom. The building was 1984. Former uses of the 500 Thomas Edison Part are non-existent, as the original address of the Pr State Street until a petition was filed in 1987 with Huron for the current 500 Thomas Edison Parkwas former uses of the 500 State Street address inclu (Peerless Cement Corporation) from approximated the early 1970s and the Grand Trunk Rail Road of (including a roundhouse) back to the 1880s. The by a asphalt paved parking area and accessed fro	ding located on the arcel of land bordered ir Street, to the r the Thomas Edison nsists of one rking lot) and four of St Clair 337 square feet and a dining lounge, 14 built in approximately irkway Property addre roperty was 500 the City of Port ay address. However, de a cement plant ely the late 1920s unti- perations prior to tha building is surrounder
	Drive and State Street.	
Below Poverty Number:	421	
Below Poverty Percent:	22.54	
Meidan Income:	6242	
Meidan Income Number:	1067	
Meidan Income Percent:	57.12	
Vacant Housing Number:	113	
Vacant Housing Percent:	13.39	
Unemployed Number:	181	
Unemployed Percent:	9.69	
Name:	THOMAS EDISON INN/BLUE WATER CONVEN	TION CENTER
Address:	500 THOMAS EDISON PARKWAY	
City,State,Zip:	PORT HURON, MI 48060	
Recipient Name:	St. Clair County Brownfield Redevelopment Author	ority
Grant Type:	Assessment	
Property Number:	74-06-375-0040-000	
Parcel size:	12.02	
Latitude:	42.9984188	
Longitude:	-82.4272066	
HCM Label:	Address Matching-House Number	
Map Scale:	-	
Point of Reference:	Entrance Point of a Facility or Station	
Highlights:	Former Use: The Property is currently developed wood/brick and asphalt shingled gable roof comm located on the northern portion of an approximate	hercial hotel building ely 9.43 acre parcel
	of land bordered to the north by State Street, to the	,
	Clair Street, to the south by Thomas Edison Drive the Thomas Edison Parkway and St Clair River. T consists of one outparcel of approximately 2.59 a	The Property also
	lot) and four former residential lots located along st Clair Street. The building footprint is approximately appro	

St Clair Street. The building footprint is approximately 62,337 square feet and is comprised of approximately 150 rooms, a pool, a

EDR ID Number Database(s) EPA ID Number

THOMAS EDISON INN/BLUE WATER CONVENTION CENTER (Continued)

MAG EDIGON INN/BEGE WATER CONVE	
Datum: Acres Property ID: IC Data Access: Start Date: Redev Completition Date: Completed Date: Acres Cleaned Up:	dining lounge, 14 meeting rooms and a ballroom. The building was built in approximately 1984. Former uses of the 500 Thomas Edison Parkway Property address are non-existent, as the original address of the Property was 500 State Street until a petition was filed in 1987 with the City of Port Huron for the current 500 Thomas Edison Parkway address. However, former uses of the 500 State Street address include a cement plant (Peerless Cement Corporation) from approximately the late 1920s until the early 1970s and the Grand Trunk Rail Road operations prior to that (including a roundhouse) back to the 1880s. The building is surrounded by a asphalt paved parking area and accessed from both Thomas Edison Drive and State Street. North American Datum of 1983 183521
Cleanup Funding:	<u>.</u>
Cleanup Funding Source:	<u>.</u>
Assessment Funding:	-
Assessment Funding Source:	
Redevelopment Funding:	22800000
Redev. Funding Source:	JB Real Estate Development
Redev. Funding Entity Name:	Private/Other Funding
Redevelopment Start Date:	4/1/2013
Assessment Funding Entity:	-
Cleanup Funding Entity:	-
Grant Type:	Hazardous & Petroleum
Accomplishment Type: Accomplishment Count:	-
Cooperative Agreement Number:	- 00E00406
Start Date:	-
Ownership Entity:	Private
Completion Date:	-
Current Owner:	
Did Owner Change:	Ν
Cleanup Required:	Ν
Video Available:	Ν
Photo Available:	Y
Institutional Controls Required:	N
IC Category Proprietary Controls:	-
IC Cat. Info. Devices: IC Cat. Gov. Controls:	-
IC Cat. Gov. Controls: IC Cat. Enforcement Permit Tools:	-
IC in place date:	-
IC in place:	N
State/tribal program date:	-
State/tribal program ID:	
State/tribal NFA date:	-
Air cleaned:	-
Asbestos found:	-
Asbestos cleaned:	-
Controled substance found:	-
Controled substance cleaned:	-
Drinking water affected:	-
Drinking water cleaned:	-

Map ID Direction Distance Elevation Site MAP FINDINGS

Database(s)

EDR ID Number EPA ID Number

1017782545

		-
Groundwater affected:	-	
Groundwater cleaned:	-	
Lead contaminant found:	-	
Lead cleaned up:	-	
No media affected:	-	
Unknown media affected:	Y	
Other cleaned up:	-	
Other metals found:	-	
Other metals cleaned:	-	
Other contaminants found:	-	
Other contams found description:	-	
PAHs found:	-	
PAHs cleaned up:	-	
PCBs found:	-	
PCBs cleaned up:	-	
Petro products found:	-	
Petro products cleaned:	-	
Sediments found:	-	
Sediments cleaned:	-	
Soil affected:	-	
Soil cleaned up:	-	
Surface water cleaned:	-	
VOCs found:	-	
VOCs cleaned:	-	
Cleanup other description:	-	
Num. of cleanup and re-dev. jobs:	96	
Past use greenspace acreage:	-	
Past use residential acreage:	-	
Surface Water:	-	
Past use commercial acreage:	12.02	
Past use industrial acreage:	-	
Future use greenspace acreage:	-	
Future use residential acreage:	-	
Future use commercial acreage:	12.02	
Future use industrial acreage:	-	
Superfund Fed. landowner flag:	-	
Arsenic cleaned up:	-	
Cadmium cleaned up:	-	
Chromium cleaned up:	-	
Copper cleaned up:	-	
Iron cleaned up:	-	
mercury cleaned up:	-	
Nickel Cleaned Up:	-	
No clean up:	-	
Pesticides cleaned up:	_	
Selenium cleaned up:	-	
SVOCs cleaned up:	_	
Unknown clean up:	-	
Arsenic contaminant found:	-	
Cadmium contaminant found:	-	
Chromium contaminant found:	-	
Copper contaminant found:	-	
	-	
Iron contaminant found:	-	
Mercury contaminant found:	-	
Nickel contaminant found:	-	
No contaminant found:	-	
Pesticides contaminant found:	-	

THOMAS EDISON INN/BLUE WATER CONVENTION CENTER (Continued)

TC6947026.2s Page 213

Map ID Direction		MAP FINDINGS		
Distance Elevation	Site		Database(s)	EDR ID Number EPA ID Number
	THOMAS EDISON INN/BLUE WATER CON	VENTION CENTER (Continued)		1017782545
	Selenium contaminant found:	-		
	SVOCs contaminant found:	-		
	Unknown contaminant found:	-		
	Future Use: Multistory	-		
	Media affected Bluiding Material:	-		
	Media affected indoor air:	-		
	Building material media cleaned up:	-		
	Indoor air media cleaned up:	-		
	Unknown media cleaned up:	-		
	Past Use: Multistory	-		
	Property Description:	The Property is currently developed as a mulasphalt shingled gable roof commercial hotel northern portion of an approximately 9.43 act to the north by State Street, to the west by S south by Thomas Edison Drive and to the ear Parkway and St Clair River. The Property als outparcel of approximately 2.59 acres (mainl former residential lots located along the east Street. The building footprint is approximately is comprised of approximately 150 rooms, a meeting rooms and a ballroom. The building 1984. Former uses of the 500 Thomas Edison are non-existent, as the original address of th State Street until a petition was filed in 1987 Huron for the current 500 Thomas Edison Paformer uses of the 500 State Street address (Peerless Cement Corporation) from approxit the early 1970s and the Grand Trunk Rail Roc (including a roundhouse) back to the 1880s. by a asphalt paved parking area and accesse Drive and State Street.	building located re parcel of land t Clair Street, to st by the Thoma o consists of on y parking lot) an side of St Clair y 62,337 square pool, a dining lot was built in app n Parkway Prop ne Property was with the City of I urkway address. include a cemer mately the late 1 bad operations p The building is s	d on the bordered the as Edison e d four feet and unge, 14 roximately verty address 500 Port However, at plant 1920s until rior to that surrounded
	Below Poverty Number:	421		
	Below Poverty Percent:	22.54		
	Meidan Income:	6242		
	Meidan Income Number:	1067		
	Meidan Income Percent:	57.12		
	Vacant Housing Number:	113		
	Vacant Housing Percent:	13.39		
	Unemployed Number:	181		
	Unemployed Percent:	9.69		
	FINDS:			
	Registry ID: 110064039491			

Click Here:

Environmental Interest/Information System: US EPA Assessment, Cleanup and Redevelopment Exchange System (ACRES) is an federal online database for Brownfields Grantees to electronically submit data directly to EPA.

<u>Click this hyperlink</u> while viewing on your computer to access additional FINDS: detail in the EDR Site Report.

Database(s)

EDR ID Number EPA ID Number

O69 SE 1/4-1/2 0.390 mi.	THOMAS EDISON INN & CONTIGUOUS PAR 500 THOMAS EDISON PARKWAY AND PORT HURON (CITY OF), MI 48060	CELS	MI BEA	S112241519 N/A
2058 ft.	Site 2 of 2 in cluster O			
2058 ft. Relative: Lower Actual: 590 ft.	BEA: Name: Address: City,State,Zip: Secondary Address: BEA Number: District: Date Received: Submitter Name: Petition Determination: Petition Determination: Petition Disclosure: Category: Determination 20107A: Reviewer: Division Assigned: Location ID: Submittal Type: Submittal Type: Submittal Type: Submitted: Date Completed: Township: Work Unit: Comments: Organization: Contact: Contact Type:	THOMAS EDISON INN & CONTIGUOUS PARC 500 THOMAS EDISON PARKWAY AND PORT HURON (CITY OF), MI 48060 Contiguous Parcels 5286 Southeast MI 09/10/2012 JB Real Estate Development, LLC No Request 0 Not reported No Request barrowsg RD Not reported Not reported	CELS	
P70 SW 1/4-1/2 0.417 mi. 2202 ft. Relative: Higher Actual: 606 ft.	2190 WATER STREET 2190 WATER STREET 5T. CLAIR (County), MI 48060 Site 1 of 3 in cluster P INVENTORY: Name: 2190 WATER STREET Address: 2190 WATER STREET City,State,Zip: MI 48060 Township: Port Huron (City of) District: Warren Data Source: Risks Not Determined Location ID: 75432 Lust Name: Not reported Regulatory Progra201 Release Status: Not reported Project Manager: Owens, Paul Latitude: NaN Longitude: NaN		 NVENTORY MI BEA	S121186277 N/A
	Name: Address:	2190 WATER STREET 2190 WATER STREET		
			TC6047	1026.2s Page 21

Database(s)

EDR ID Number EPA ID Number

2190 WATER STREET (Continued)

City,State,Zip: Secondary Address: BEA Number: District: Date Received: Submitter Name: Petition Determination: Petition Disclosure: Category: Determination 20107A: Reviewer: **Division Assigned:** Location ID: Submittal Type: Submittal Number: Approval Status: Workflow Status: Date Submitted: Date Completed: Township: Work Unit: Comments: Organization: Contact: Contact Type: Name: Address: City,State,Zip: Secondary Address: BEA Number: District: Date Received: Submitter Name: Petition Determination: Petition Disclosure: Category: Determination 20107A: Reviewer: Division Assigned: Location ID: Submittal Type: Submittal Number: **Approval Status:** Workflow Status: Date Submitted: Date Completed: Township: Work Unit: Comments: Organization: Contact: Contact Type:

MI 48060 Not reported Not reported Not reported 09/29/2017 Not reported 74500086 **Baseline Environmental Assessment** B201707892LV **RRD** Received Submitted 2017-10-23 13:48:37 Not reported Port Huron (City of) Warren BEA Report submitted on CD. BER Real Estate Investments I, LLC **BL** Companies Submitter Contact 2190 WATER STREET 2190 WATER STREET MI 48060 Not reported Not reported Not reported 09/29/2017 Not reported 74500086 **Baseline Environmental Assessment** B201707893LV **RRD** Received Submitted 2017-10-23 13:51:19 Not reported Port Huron (City of) Warren Not reported Bob Evans Restaurants, LLC **BL** Companies Submitter Contact

S121186277

Database(s)

EDR ID Number EPA ID Number

P71 SW 1/4-1/2 0.417 mi. 2202 ft.	SPEEDWAY #8822 2190 WATER STREET PORT HURON CITY, MI 48060 Site 2 of 3 in cluster P		MI AUL	S117057649 N/A
Dolotivo				
Relative: Higher	AUL: Name:	SPEEDWAY #8822		
•	Address:	2190 WATER STREET		
Actual: 606 ft.	City,State,Zip:	PORT HURON CITY, MI 48060		
000 11.	Status:	Pending		
	Site Name:	Not reported		
	Property:	off-site		
	Land Use Restriction Type:	RC		
	Program Type:	Part 213		
	Program Support Assigned User:	Not reported		
	Program Support Assigned Date:	Not reported		
	Legal Description Of Property:	Not reported		
	Based On The Deq Ref #:	11121314151		
	MDEQ Reference Number:	RC-RRD-213-14-151		
	Property Or Description Restricted Area:	Not reported		
	Lead Division:	RD		
	File Name Of Hyperlinked Legal Doc:	Not reported		
	Mapped Polygons Area In Acres:	Not reported		
	Mapped Polygons Area In Square Miles:	Not reported		
	Date Data Entry Started:	Not reported		
	Date Data Entry Finished:	Not reported		
	Individual Or Staff Assoc With The Mapping: Program Used To Map Postricted Features:	Not reported		
	Program Used To Map Restricted Features: Date Legal Paperwork Stamped/Filed/Register Of Deeds:	Not reported Not reported		
	Commercial I Land Use Restriction:	0		
	Commercial II Land Use Restriction:	0		
	Commercial lii Land Use Restriction:	0		
Commercial Iv Land Use Restriction:		0		
	Industrial Land Use Restriction:	0		
	Residential Land Use Restriction:	0		
	Recreational Land Use Restriction:	0		
	Multiple Land-Use Restrictions:	0		
	Site Specific Restrictions:	0		
	Groundwater Consumption Restrictions:	0		
Groundwater Contact Restrictions: Special Well Construction Requirements: Special Building Restrictions: Excavation And Soil Movement Restrictions:		0		
		0		
		0		
		0		
	Soil Movement Requirements:	0		
	There Is A Restriction On All Construction:	0		
	Monitoring Well Protected, No Tampering Or Removal:	0		
	There Is An Exposure Barrier In Place:	0		
There Is A Health And Safety Plan:		0		
	There Is A Permanent Marker On The Site:		for off site	
	•	sultant requested DEQ reference #	IUT OIT-SITE	
	Man Comments: Not reported			

Map Comments: Not reported

Database(s)

EDR ID Number EPA ID Number

U003321979 N/A

D7 0		MULICT
P72 SW	BLUEL WATER FUEL 2180 WATER ST	MI LUST MI UST
1/4-1/2	PORT HURON, MI 48060	MIAUL
0.428 mi.		MI INVENTORY
2262 ft.	Site 3 of 3 in cluster P	MI BEA MI Financial Assurance
Relative: Higher		MIWDS
Actual:	LUST:	
605 ft.	Name:	BLUEL WATER FUEL
	Address:	2180 WATER ST
	City,State,Zip:	PORT HURON, MI 48060-
	Facility ID:	00010670
	Source: Owner Name:	STATE OF MICHIGAN
	Owner Address:	BlueWater Fuel Not reported
	Owner City,St,Zip:	UNKNOWN, MI
	Owner Contact:	Not reported
	Owner Phone:	Not reported
	Country:	USA
	District:	Warren
	Site Name:	Speedway #8822
	Latitude: Longitude:	42.99092 -82.44932
	Date of Collection:	02/03/2009
	Method of Collection:	GPS Code Meas. Standard Positioning Service SA Off
	Accuracy:	40
	Accuracy Value Unit:	FEET
	Horizontal Data:	NAD83
	Point Line Area: Desc Category:	POINT Plant Entrance (Freight)
	Regulatory Program:	Not reported
	Risk Condition:	Not reported
	Project Manager:	Not reported
	Senate District:	Not reported
	House District:	Not reported
	US Congressional District:	Not reported
	Leak Number:	C-0088-10
	Release Date:	09/16/2010
	Substance Released:	Gasoline,Gasoline,Gasoline,Gasoline,Used Oil,Gasoline,Gasoline,Diesel,Kerosene
	Release Status:	Open
	Release Closed Date:	Not reported
	Leak Number:	C-1055-96
	Release Date:	12/17/1996
	Substance Released:	Gasoline
	Release Status: Release Closed Date:	Closed 09/14/1997
		09/14/1997
	UST: Name:	BLUEL WATER FUEL
	Address:	2180 WATER ST
	City,State,Zip:	PORT HURON 48060-2543
	Facility Type:	ACTIVE
	Facility ID:	00010670
	Owner Name:	BLUE WATER FUEL
	Owner Address:	2180 WATER ST
	Owner City:	PORT HURON

MI

Database(s)

EDR ID Number EPA ID Number

BLUEL WATER FUEL (Continued)

Owner State: Owner Zip: **Owner Contact:** Owner Phone: Contact: Contact Phone: Date of Collection: Accuracy: Horizontal Datum: Accuracy Value Unit: Source: Point Line Area: Desc Category: Method of Collection: District: Tank ID: Capacity: Tank Status: Substance: Install Date: Remove Date: Tank Number: Tank Details Compartments: Tank Release Detection: Pipe Release Detection: Piping Material: Piping Type: Tank Construction: Impressed Device: Latitude: Longitude: Name: Address: City,State,Zip: Facility Type: Facility ID: **Owner Name:** Owner Address: Owner City: **Owner State:** Owner Zip: **Owner Contact:** Owner Phone: Contact: Contact Phone: Date of Collection: Accuracy: Horizontal Datum: Accuracy Value Unit: Source: Point Line Area: Desc Category: Method of Collection: District: Tank ID: Capacity:

48060 Not reported 8104553274 Norman Ali (810) 455-3274 02/03/2009 40 NAD83 FEET STATE OF MICHIGAN POINT Plant Entrance (Freight) GPS Code Meas. Standard Positioning Service SA Off Region 1 - SE Michigan District Office 9 4000 Removed from Ground Kerosene 12/17/1996 07/21/2010 Not reported 42.99092 -82.44932 **BLUEL WATER FUEL** 2180 WATER ST PORT HURON 48060-2543 ACTIVE 00010670 BLUE WATER FUEL 2180 WATER ST PORT HURON MI 48060 Not reported 8104553274 Norman Ali (810) 455-3274 02/03/2009 40 NAD83 FEET STATE OF MICHIGAN POINT Plant Entrance (Freight) GPS Code Meas. Standard Positioning Service SA Off Region 1 - SE Michigan District Office 8 6000

Database(s)

EDR ID Number **EPA ID Number**

BLUEL WATER FUEL (Continued)

Name:

Name:

Tank Status: Removed from Ground Substance: Diesel Install Date: 12/17/1996 Remove Date: 07/21/2010 Tank Number: Not reported Tank Details Compartments: Not reported Not reported Tank Release Detection: Pipe Release Detection: Not reported Piping Material: Not reported Piping Type: Not reported Tank Construction: Not reported Impressed Device: Not reported 42.99092 Latitude: Longitude: -82.44932 **BLUEL WATER FUEL** 2180 WATER ST Address: PORT HURON 48060-2543 City,State,Zip: Facility Type: ACTIVE 00010670 Facility ID: **Owner Name: BLUE WATER FUEL Owner Address:** 2180 WATER ST Owner Citv: PORT HURON Owner State: MI 48060 Owner Zip: **Owner Contact:** Not reported 8104553274 Owner Phone: Contact: Norman Ali Contact Phone: (810) 455-3274 Date of Collection: 02/03/2009 Accuracy: 40 Horizontal Datum: NAD83 Accuracy Value Unit: FEET Source: STATE OF MICHIGAN POINT Point Line Area: Desc Category: Plant Entrance (Freight) Method of Collection: GPS Code Meas. Standard Positioning Service SA Off District: Region 1 - SE Michigan District Office Tank ID: 7 8000 Capacity: Removed from Ground Tank Status: Substance: Gasoline Install Date: 12/17/1996 07/21/2010 Remove Date: Tank Number: Not reported Tank Details Compartments: Not reported Tank Release Detection: Not reported Pipe Release Detection: Not reported **Piping Material:** Not reported Piping Type: Not reported Not reported Tank Construction: Impressed Device: Not reported 42.99092 Latitude: Longitude: -82.44932 **BLUEL WATER FUEL** Address: 2180 WATER ST

Database(s)

EDR ID Number EPA ID Number

BLUEL WATER FUEL (Continued)

City,State,Zip: Facility Type: Facility ID: Owner Name: **Owner Address:** Owner City: Owner State: Owner Zip: **Owner Contact:** Owner Phone: Contact: Contact Phone: Date of Collection: Accuracy: Horizontal Datum: Accuracy Value Unit: Source: Point Line Area: Desc Category: Method of Collection: District: Tank ID: Capacity: Tank Status: Substance: Install Date: Remove Date: Tank Number: Tank Details Compartments: Tank Release Detection: Pipe Release Detection: Piping Material: Piping Type: Tank Construction: Impressed Device: Latitude: Longitude: Name: Address: City,State,Zip: Facility Type: Facility ID: **Owner Name:** Owner Address: Owner City: **Owner State:** Owner Zip: **Owner Contact:** Owner Phone: Contact:

Contact Phone:

Accuracy: Horizontal Datum:

Source:

Date of Collection:

Accuracy Value Unit:

PORT HURON 48060-2543 ACTIVE 00010670 **BLUE WATER FUEL** 2180 WATER ST PORT HURON MI 48060 Not reported 8104553274 Norman Ali (810) 455-3274 02/03/2009 40 NAD83 FEET STATE OF MICHIGAN POINT Plant Entrance (Freight) GPS Code Meas. Standard Positioning Service SA Off Region 1 - SE Michigan District Office 6 12000 Removed from Ground Gasoline 12/17/1996 07/21/2010 Not reported 42.99092 -82.44932 **BLUEL WATER FUEL** 2180 WATER ST PORT HURON 48060-2543 ACTIVE 00010670 **BLUE WATER FUEL** 2180 WATER ST PORT HURON MI 48060 Not reported 8104553274 Norman Ali (810) 455-3274 02/03/2009 40 NAD83 FEET STATE OF MICHIGAN

Database(s)

EDR ID Number **EPA ID Number**

U003321979

BLUEL WATER FUEL (Continued)

Point Line Area:

Desc Category:

District:

Tank ID:

Capacity:

Tank Status:

Remove Date:

Tank Number:

Piping Material:

Piping Type:

Latitude:

Name:

Address: City,State,Zip:

Facility Type:

Owner Name:

Owner City:

Owner Zip: **Owner Contact:**

Contact:

Accuracy:

Source: Point Line Area:

District: Tank ID:

Capacity: Tank Status:

Substance:

Install Date:

Remove Date: Tank Number:

Piping Material:

Tank Construction:

Piping Type:

Owner State:

Owner Phone:

Contact Phone:

Horizontal Datum:

Desc Category:

Owner Address:

Facility ID:

Longitude:

Substance: Install Date:

POINT Plant Entrance (Freight) Method of Collection: GPS Code Meas. Standard Positioning Service SA Off Region 1 - SE Michigan District Office 5 500 Removed from Ground Used Oil 04/28/1961 12/16/1996 Not reported Not reported Tank Details Compartments: Tank Release Detection: Not reported Pipe Release Detection: Not reported Not reported Not reported Tank Construction: Not reported Impressed Device: Not reported 42.99092 -82.44932 **BLUEL WATER FUEL** 2180 WATER ST PORT HURON 48060-2543 ACTIVE 00010670 **BLUE WATER FUEL** 2180 WATER ST PORT HURON MI 48060 Not reported 8104553274 Norman Ali (810) 455-3274 02/03/2009 Date of Collection: 40 NAD83 Accuracy Value Unit: FEET STATE OF MICHIGAN POINT Plant Entrance (Freight) Method of Collection: GPS Code Meas. Standard Positioning Service SA Off Region 1 - SE Michigan District Office 4 8000 Removed from Ground Gasoline 04/28/1961 12/16/1996 Not reported Tank Details Compartments: Not reported Not reported Tank Release Detection: Pipe Release Detection: Not reported Not reported Not reported

Not reported

Database(s)

EDR ID Number EPA ID Number

U003321979

BLUEL WATER FUEL (Continued)

Impressed Device: Not reported 42.99092 Latitude: Longitude: Name: Address: City,State,Zip: Facility Type: Facility ID: **Owner Name: Owner Address:** Owner City: Owner State: MI Owner Zip: 48060 **Owner Contact: Owner Phone:** Contact: Contact Phone: Date of Collection: Accuracy: 40 Horizontal Datum: NAD83 Accuracy Value Unit: FEET Source: Point Line Area: POINT Desc Category: Method of Collection: District: Tank ID: 3 8000 Capacity: Tank Status: Substance: Install Date: Remove Date: Tank Number: Tank Details Compartments: Tank Release Detection: Pipe Release Detection: **Piping Material:** Piping Type: Tank Construction: Impressed Device: Latitude: Longitude: Name: Address: City,State,Zip: Facility Type: Facility ID: **Owner Name: Owner Address:** Owner City: Owner State: MI Owner Zip: 48060 **Owner Contact: Owner Phone:** Contact: Norman Ali

-82.44932 **BLUEL WATER FUEL** 2180 WATER ST PORT HURON 48060-2543 ACTIVE 00010670 **BLUE WATER FUEL** 2180 WATER ST PORT HURON Not reported 8104553274 Norman Ali (810) 455-3274 02/03/2009 STATE OF MICHIGAN Plant Entrance (Freight) GPS Code Meas. Standard Positioning Service SA Off Region 1 - SE Michigan District Office Removed from Ground Gasoline 04/28/1961 12/16/1996 Not reported 42.99092 -82.44932 **BLUEL WATER FUEL** 2180 WATER ST PORT HURON 48060-2543 ACTIVE 00010670 BLUE WATER FUEL 2180 WATER ST PORT HURON Not reported 8104553274

Database(s)

EDR ID Number EPA ID Number

BLUEL WATER FUEL (Continued)

Contact Phone: (810) 455-3274 02/03/2009 Date of Collection: 40 Accuracy: Horizontal Datum: NAD83 Accuracy Value Unit: FEET STATE OF MICHIGAN Source: POINT Point Line Area: Desc Category: Plant Entrance (Freight) Method of Collection: GPS Code Meas. Standard Positioning Service SA Off District: Region 1 - SE Michigan District Office Tank ID: 2 8000 Capacity: Removed from Ground Tank Status: Substance: Gasoline 04/28/1961 Install Date: Remove Date: 12/16/1996 Not reported Tank Number: Tank Details Compartments: Not reported Tank Release Detection: Not reported Pipe Release Detection: Not reported **Piping Material:** Not reported Piping Type: Not reported Tank Construction: Not reported Impressed Device: Not reported 42.99092 Latitude: Longitude: -82.44932 Name: **BLUEL WATER FUEL** Address: 2180 WATER ST City,State,Zip: PORT HURON 48060-2543 Facility Type: ACTIVE Facility ID: 00010670 **Owner Name: BLUE WATER FUEL** Owner Address: 2180 WATER ST PORT HURON Owner City: Owner State: MI 48060 Owner Zip: **Owner Contact:** Not reported 8104553274 Owner Phone: Contact: Norman Ali Contact Phone: (810) 455-3274 02/03/2009 Date of Collection: Accuracy: 40 NAD83 Horizontal Datum: Accuracy Value Unit: FEET STATE OF MICHIGAN Source: Point Line Area: POINT Desc Category: Plant Entrance (Freight) Method of Collection: GPS Code Meas. Standard Positioning Service SA Off District: Region 1 - SE Michigan District Office Tank ID: 11 Capacity: 12000 Currently In Use Tank Status: Substance: Diesel, Gasoline Install Date: 04/17/2016 Not reported Remove Date: Tank Number: Not reported

Database(s)

EDR ID Number **EPA ID Number**

BLUEL WATER FUEL (Continued)

Piping Type:

Latitude:

Name: Address:

Longitude:

City,State,Zip: Facility Type:

Owner Name:

Owner City: Owner State:

Owner Zip:

Accuracy:

Source:

District:

Tank ID:

Capacity: Tank Status:

Substance:

Install Date:

Remove Date:

Tank Number:

Piping Type:

Latitude:

Longitude:

Owner Phone: Contact:

Facility ID:

Tank Details Compartments: Not reported Not reported Tank Release Detection: Pipe Release Detection: Not reported Piping Material: Not reported Not reported Tank Construction: Not reported Impressed Device: Not reported 42.99092 -82.44932 **BLUEL WATER FUEL** 2180 WATER ST PORT HURON 48060-2543 ACTIVE 00010670 BLUE WATER FUEL Owner Address: 2180 WATER ST PORT HURON MI 48060 **Owner Contact:** Not reported 8104553274 Norman Ali Contact Phone: (810) 455-3274 02/03/2009 Date of Collection: 40 Horizontal Datum: NAD83 Accuracy Value Unit: FEET STATE OF MICHIGAN Point Line Area: POINT Desc Category: Plant Entrance (Freight) Method of Collection: GPS Code Meas. Standard Positioning Service SA Off Region 1 - SE Michigan District Office 10 15000 Currently In Use Gasoline 04/17/2016 Not reported Not reported Not reported Tank Details Compartments: Tank Release Detection: Not reported Pipe Release Detection: Not reported **Piping Material:** Not reported Not reported Tank Construction: Not reported Impressed Device: Not reported 42.99092 -82.44932

Click this hyperlink while viewing on your computer to access 1 additional MI_UST: record(s) in the EDR Site Report.

Name: Address: Citv.State.Zip: Facility Type:

BLUEL WATER FUEL 2180 WATER ST PORT HURON 48060-2543 ACTIVE

00010670

Database(s)

EDR ID Number EPA ID Number

BLUEL WATER FUEL (Continued)

Facility ID: Owner Name: Owner Address: Owner City: **Owner State:** Owner Zip: Owner Contact: Owner Phone: Contact: Contact Phone: Date of Collection: Accuracy: Horizontal Datum: Accuracy Value Unit: Source: Point Line Area: Desc Category: Method of Collection: District: Tank ID: Capacity: Tank Status: Substance: Install Date: Remove Date: Tank Number: Tank Details Compartments: Tank Release Detection: Pipe Release Detection: **Piping Material:** Piping Type: Tank Construction: Impressed Device: Latitude: Longitude:

AUL:

Name: Address: City,State,Zip: Status: Site Name: Property: Land Use Restriction Type: Program Type: Program Support Assigned User: Program Support Assigned Date: Legal Description Of Property: Based On The Deq Ref #: MDEQ Reference Number: Property Or Description Restricted Area: Lead Division: File Name Of Hyperlinked Legal Doc: Mapped Polygons Area In Acres: Mapped Polygons Area In Square Miles: Date Data Entry Started: Date Data Entry Finished:

BLUE WATER FUEL 2180 WATER ST PORT HURON MI 48060 Not reported 8104553274 Norman Ali (810) 455-3274 02/03/2009 40 NAD83 FEET STATE OF MICHIGAN POINT Plant Entrance (Freight) GPS Code Meas. Standard Positioning Service SA Off Region 1 - SE Michigan District Office 1 8000 Removed from Ground Gasoline 04/28/1961 12/16/1996 Not reported 42.99092 -82.44932

> SPEEDWAY #8822 2180 WATER STREET PORT HURON (CITY OF), MI 480602543 Pending Not reported on-site RC Part 213 Not reported Not reported Not reported 11121314136 RC-RRD-213-14-136 Not reported RD Not reported Not reported Not reported Not reported Not reported

Database(s)

EDR ID Number EPA ID Number

BLUEL WATER FUEL (Continued)

Individual Or Staff Assoc With The Map	ping:	Not reported
Program Used To Map Restricted Feature	ures:	Not reported
Date Legal Paperwork Stamped/Filed/R	Register Of Deeds:	Not reported
Commercial I Land Use Restriction:	-	0
Commercial li Land Use Restriction:		0
Commercial lii Land Use Restriction:		0
Commercial Iv Land Use Restriction:		0
Industrial Land Use Restriction:		0
Residential Land Use Restriction:		0
Recreational Land Use Restriction:		0
Multiple Land-Use Restrictions:		0
Site Specific Restrictions:		0
Groundwater Consumption Restrictions	:	0
Groundwater Contact Restrictions:		0
Special Well Construction Requirement	s:	0
Special Building Restrictions:		0
Excavation And Soil Movement Restrict	ions:	0
Soil Movement Requirements:		0
There Is A Restriction On All Constructi	on:	0
Monitoring Well Protected, No Tamperin	ng Or Removal:	0
There Is An Exposure Barrier In Place:	-	0
There Is A Health And Safety Plan:		0
There Is A Permanent Marker On The S	Site:	0
Comment:	June 27, 2014 cor	nsultant requested DEQ reference #.
Map Comments:	Not reported	·

INVENTORY:

Name:	BLUEL WATER FUEL
Address:	2180 WATER ST
City,State,Zip:	PORT HURON, MI 48060
Township:	Port Huron
District:	Warren
Data Source:	Risks Present but Not Immediate
Location ID:	46692
Lust Name:	Speedway #8822
Regulatory Progra	alant3
Release Status:	Open
Project Manager:	Kohloff, Courtney
Latitude:	42.99097285
Longitude:	-82.44934014

BEA:

Name:	BLUEL WATER FUEL
Address:	2180 WATER ST
City,State,Zip:	PORT HURON, MI 48060
Secondary Address:	Not reported
BEA Number:	Not reported
District:	Not reported
Date Received:	09/09/2015
Submitter Name:	Not reported
Petition Determination:	Not reported
Petition Disclosure:	Not reported
Category:	Not reported
Determination 20107A:	Not reported
Reviewer:	Not reported
Division Assigned:	Not reported

Database(s)

EDR ID Number EPA ID Number

BLUEL WATER FUEL (Continued)

U003321979

LUEL WATER FUEL (Continu	(ed) 000332
Location ID:	00010670
Submittal Type:	Baseline Environmental Assessment
Submittal Number:	B201506661LV
Approval Status:	RRD Received
Workflow Status:	Submitted
Date Submitted:	2015-09-14 09:41:36
Date Completed:	9/4/2015
Township:	Port Huron
Work Unit:	Warren
Comments:	Associated with FID# 10670. Sent to Lansing for scanning February
	2020.
Organization:	Ebrahim Q, Ali, LLC
Contact:	Robert J. Nowakowski
Contact Type:	Submitter Contact
FINANCIAL ASSURANCE 3:	
Name:	BLUEL WATER FUEL
Address:	2180 WATER ST
City,State,Zip:	PORT HURON, MI 48060-2543
Facility ID:	00010670
Exempt:	No
Expiration Date:	10/02/2021
Bond Rating Tests:	Not reported
Commerical Insurance:	Not reported
Guarantee:	Not reported
Letter of Credit:	Not reported
Risk Retention Group:	Not reported
Self Insurance:	Not reported
State Funds:	CHECKED
Surety Bond:	Not reported
Trust Funds: Year:	Not reported 2020
	2020
WDS:	
Name:	SPEEDWAY SUPERAMERICA LLC
Address:	2180 WATER ST
City,State,Zip:	PORT HURON, MI 48060
Site Id:	MI000008144
WMD Id:	
Site Specific Name:	SPEEDWAY 8822
Mailing Address:	PO BOX 1500 45501
Mailing City/State/Zip: Mailing County:	Not reported
Maning County.	Not reported
021-2025 WATER STREET	MI INVENTORY S127499
021-2025 WATER STREET T. CLAIR (County), MI 48060	MI BEA N/A
1. OLAIN (County), WI 40000	

Q73 202 SW 202

1/4-1/2 0.475 mi. 2506 ft.	ST. CLAIR (County), MI 48060 Site 1 of 4 in cluster Q		
Relative: Lower	INVENTORY: Name:	2021-2025 WATER STREET	
Actual: 597 ft.	Address: City,State,Zip: Township: District: Data Source:	2021-2025 WATER STREET MI 48060 Port Huron (City of) Warren Risks Not Determined	

Database(s)

EDR ID Number EPA ID Number

S127499103

2021-2025 WATER STREET (Continued)

Location ID: 75427 Lust Name: Not reported Regulatory Progra201 Release Status: Not reported Project Manage: Owens, Paul Latitude: 42.9886 Longitude: -82.4477

BEA:

Name: Address: City,State,Zip: Secondary Address: **BEA Number:** District: Date Received: Submitter Name: Petition Determination: Petition Disclosure: Category: Determination 20107A: Reviewer: **Division Assigned:** Location ID: Submittal Type: Submittal Number: Approval Status: Workflow Status: Date Submitted: Date Completed: Township: Work Unit: Comments: Organization: Contact: Contact Type:

Quarter/Quarter:

Pollutants:

2021-2025 WATER STREET 2021-2025 WATER STREET MI 48060 Not reported Not reported Not reported 08/22/2013 Not reported 74500081 Baseline Environmental Assessment B201305674LV **RRD** Received Submitted 2013-08-22 14:56:55 Not reported Port Huron (City of) Warren Records Manager: Box 43 No RC To Lansing for scanning: 1/29/16 Amerilodge Hospitality Group Henry onerook Submitter Contact

MI PART 201 MI INVENTORY	S107696588 N/A
MI AIRS	
MI WDS	

R74 South 1/4-1/2 0.482 mi. 2544 ft.	HENKEL CORPORATION 1600 WASHINGTON AVE PORT HURON, MI 48060 Site 1 of 2 in cluster R		
Relative: Lower Actual: 598 ft.	PART 201: Facility ID: Facility Status: Source: SAM Score: SAM Score Date: Township: Range: Section: Quarter:	74000157 Interim Response in progress Petroleum & Coal Products 24 12/12/2003 06N 17E 3 NW	

NW

TCE

Database(s)

EDR ID Number EPA ID Number

S107696588

HENKEL CORPORATION (Continued)

INVENTORY:

ACHESON COLLOIDS Name: Address: 1600 WASHINGTON AVE. City,State,Zip: PORT HURON, MI 48061 Township: Port Huron (City of) Warren District: Data Source: Risks Present but Not Immediate Location ID: 1720 Not reported Lust Name: Regulatory Progra201 Release Status: Not reported Project Manager: Barrows, Gregory Latitude: 42.990059 Longitude: -82.438268

AIRS:

Name:	ACHESON COLLOIDS COMPANY
Address:	1600 WASHINGTON AVENUE
City,State,Zip:	PORT HURON, MI 48060
State Registration Number:	A6237
Naics Code:	Not reported
Contact Email:	Not reported
Contact Name:	JOHN BOUWENS
Contact Phone:	8109845581
Contact Address:	(same as site address)
Contact City,St,Zip:	Not reported
Permit Number:	59-97A
Date Received:	06/06/2001
Application Reason: RE	VISE STACK PARAMATERS AND CHANGE A SOLVENT
Record Type:	Not reported
State County FIPS:	Not reported
Facility Category:	Not reported
SIC Primary:	Not reported
Tribal Code:	Not reported
Facility Status Code:	Not reported
Facility Status:	Active
Supplemental Location Text:	Not reported
Business Name:	Not reported
Principal Product:	Not reported
Principal Product Description:	Not reported
UTM Zone (Geo Coordinates Universal	Fransverse Mercator System): Not reported
UTM Horizontal Coord:	Not reported
UTM Vertical Coord:	Not reported
Mailing Name:	Not reported
Mailing Contact Person:	Not reported
Mailing Street:	Not reported
Mailing City:	Not reported
Mailing State:	Not reported
Mailing Zip:	Not reported
Mailing Zip 4 Extension:	Not reported
Compliance Person:	Not reported
Compliance Area Code:	Not reported
Compliance Phone Number:	Not reported
Emission Inventory Contact Person:	Not reported
El Contact Area Code:	Not reported
EI Contact Phone Number:	Not reported

Database(s)

EDR ID Number **EPA ID Number**

S107696588

HENKEL CORPORATION (Continued)

Not reported
Not reported

WDS:

Name:	HENKEL CORPORATION
Address:	1600 WASHINGTON AVE
City,State,Zip:	PORT HURON, MI 48060
Site Id:	MID081612483
WMD Id:	397411
Site Specific Name:	HENKEL PORT HURON
Mailing Address:	ONE HENKEL WAY
Mailing City/State/Zip:	6067
Mailing County:	Not reported

R75 ACHESON COLLOIDS CO South **1600 WASHINGTON AVENUE**

PORT HURON, MI 48060 1/4-1/2 0.482 mi.

Site 2 of 2 in cluster R

2544 ft. **Relative:** Lower Actual:

598 ft.

LUST: HENKEL PORT HURON Name: Address: 1600 WASHINGTON AVE City,State,Zip: PORT HURON, MI 48060-Facility ID: 00015246 Source: STATE OF MICHIGAN Owner Name: HenkelCorp Not reported Owner Address: Owner City,St,Zip: UNKNOWN, MI Owner Contact: Not reported Owner Phone: Not reported Country: USA District: Warren Henkel Port Huron Site Name: Latitude: 42.98967 Longitude: -82.43884 Date of Collection: 04/18/2006 Method of Collection: GPS Code Meas. Standard Positioning Service SA Off Accuracy: 100 Accuracy Value Unit: FEET NAD83 Horizontal Data: Point Line Area: POINT Desc Category: Plant Entrance (Freight) Regulatory Program: Not reported **Risk Condition:** Not reported Project Manager: Not reported Senate District: Not reported Not reported House District: US Congressional District: Not reported Leak Number: C-0171-12 Release Date: 11/21/2012

MILUST MI UST N/A WI MANIFEST

Database(s)

EDR ID Number EPA ID Number

ACHESON COLLOIDS CO (Continued)

	Substance Released:	Other	
	Release Status:	Closed	
	Release Closed Date:	01/05/20	015
	Leak Number:	C-0960-	97
	Release Date:	10/10/19	
	Substance Released:	Unknow	n
	Release Status:	Closed	
	Release Closed Date:	04/06/19	999
	Leak Number:	C-0990-	97
	Release Date:	10/20/19	997
	Substance Released:	Unknow	n
	Release Status: Release Closed Date:	Closed 03/06/19	000
		03/06/15	990
U	ST:		
	Name: Address:		HENKEL PORT HURON 1600 WASHINGTON AVE
	City,State,Zip:		PORT HURON 48060-3456
	Facility Type:		CLOSED
	Facility ID:		00015246
	Owner Name:		HENKEL CORP
	Owner Address:		ONE HENKEL WAY
	Owner City: Owner State:		ROCKY HILL CT
	Owner Zip:		06067
	Owner Contact:		Not reported
	Owner Phone:		8605715100
	Contact:		Jack Garavanta
	Contact Phone:		(248) 589-4830
	Date of Collection: Accuracy:		04/18/2006 100
	Horizontal Datum:		NAD83
	Accuracy Value Unit:		FEET
	Source:		STATE OF MICHIGAN
	Point Line Area:		POINT
	Desc Category:		Plant Entrance (Freight)
	Method of Collection:		GPS Code Meas. Standard Positioning Service SA Off Region 1 - SE Michigan District Office
	District: Tank ID:		9
	Capacity:		2000
	Tank Status:		Removed from Ground
	Substance:		Hazardous Substance(N-BUTANOL,7)
	Install Date:		04/08/1971
	Remove Date:		07/02/1998
	Tank Number: Tank Details Compartment	· · ·	Not reported Not reported
	Tank Release Detection:	з.	Not reported
	Pipe Release Detection:		Not reported
	Piping Material:		Not reported
	Piping Type:		Not reported
	Tank Construction:		Not reported
	Impressed Device: Latitude:		Not reported 42.98967
	Longitude:		42.96967 -82.43884
	giuuo.		
	Name:		HENKEL PORT HURON

Database(s)

EDR ID Number EPA ID Number

1000222198

ACHESON COLLOIDS CO (Continued)

Address: City,State,Zip: Facility Type: Facility ID: **Owner Name:** Owner Address: Owner City: **Owner State:** Owner Zip: **Owner Contact:** Owner Phone: Contact: Contact Phone: Date of Collection: Accuracy: Horizontal Datum: Accuracy Value Unit: Source: Point Line Area: Desc Category: Method of Collection: District: Tank ID: Capacity: Tank Status: Substance: Install Date: Remove Date: Tank Number: Tank Details Compartments: Tank Release Detection: Pipe Release Detection: **Piping Material:** Piping Type: Tank Construction: Impressed Device: Latitude: Longitude: Name: Address: City,State,Zip: Facility Type: Facility ID: Owner Name: Owner Address: Owner City: Owner State: Owner Zip: Owner Contact: **Owner Phone:** Contact:

Contact Phone:

Accuracy:

Date of Collection:

Horizontal Datum:

Accuracy Value Unit:

1600 WASHINGTON AVE PORT HURON 48060-3456 CLOSED 00015246 HENKEL CORP ONE HENKEL WAY **ROCKY HILL** СТ 06067 Not reported 8605715100 Jack Garavanta (248) 589-4830 04/18/2006 100 NAD83 FEET STATE OF MICHIGAN POINT Plant Entrance (Freight) GPS Code Meas. Standard Positioning Service SA Off Region 1 - SE Michigan District Office 8 3000 Closed in Ground Hazardous Substance(,ISOPORPANOL,6),Other(ISOPORPANOL) 04/08/1971 07/02/1998 Not reported 42.98967 -82.43884 HENKEL PORT HURON 1600 WASHINGTON AVE PORT HURON 48060-3456 CLOSED 00015246 HENKEL CORP ONE HENKEL WAY **ROCKY HILL** СТ 06067 Not reported 8605715100 Jack Garavanta (248) 589-4830 04/18/2006 100 NAD83 FEET

Database(s) EP

EDR ID Number EPA ID Number

ACHESON COLLOIDS CO (Continued)

	100022
Source:	STATE OF MICHIGAN
Point Line Area:	POINT
Desc Category:	Plant Entrance (Freight)
Method of Collection:	GPS Code Meas. Standard Positioning Service SA Off
District:	Region 1 - SE Michigan District Office
Tank ID:	7
Capacity:	2000
Tank Status:	Removed from Ground
Substance:	Hazardous Substance(MEK,7)
Install Date: Remove Date:	04/08/1971
Tank Number:	07/02/1998 Not reported
Tank Details Compartments:	Not reported Not reported
Tank Release Detection:	Not reported
Pipe Release Detection:	Not reported
Piping Material:	Not reported
Piping Type:	Not reported
Tank Construction:	Not reported
Impressed Device:	Not reported
Latitude:	42.98967
Longitude:	-82.43884
3.000	
Name:	HENKEL PORT HURON
Address:	1600 WASHINGTON AVE
City,State,Zip:	PORT HURON 48060-3456
Facility Type:	CLOSED
Facility ID:	00015246
Owner Name:	HENKEL CORP
Owner Address:	ONE HENKEL WAY
Owner City:	ROCKY HILL
Owner State:	CT
Owner Zip:	06067
Owner Contact:	Not reported
Owner Phone:	8605715100
Contact: Contact Phone:	Jack Garavanta
Date of Collection:	(248) 589-4830 04/18/2006
Accuracy:	100
Horizontal Datum:	NAD83
Accuracy Value Unit:	FEET
Source:	STATE OF MICHIGAN
Point Line Area:	POINT
Desc Category:	Plant Entrance (Freight)
Method of Collection:	GPS Code Meas. Standard Positioning Service SA Off
District:	Region 1 - SE Michigan District Office
Tank ID:	6
Capacity:	2000
Tank Status:	Removed from Ground
Substance:	Hazardous Substance(,N-BUTYL ACETATE,1),Other(N-BUTYL ACETATE)
Install Date:	04/08/1971
Remove Date:	07/02/1998
Tank Number:	Not reported
Tank Details Compartments:	Not reported
Tank Release Detection:	Not reported
Pipe Release Detection:	Not reported
Piping Material:	Not reported
Piping Type:	Not reported

Database(s)

EDR ID Number **EPA ID Number**

ACHESON COLLOIDS CO (Continued)

Name:

Tank Construction: Not reported Impressed Device: Not reported 42.98967 Latitude: Longitude: -82.43884 HENKEL PORT HURON Address: 1600 WASHINGTON AVE City,State,Zip: PORT HURON 48060-3456 Facility Type: CLOSED Facility ID: 00015246 HENKEL CORP **Owner Name:** Owner Address: ONE HENKEL WAY Owner City: **ROCKY HILL Owner State:** СТ Owner Zip: 06067 **Owner Contact:** Not reported **Owner Phone:** 8605715100 Contact: Jack Garavanta Contact Phone: (248) 589-4830 04/18/2006 Date of Collection: Accuracy: 100 Horizontal Datum: NAD83 Accuracy Value Unit: FEET STATE OF MICHIGAN Source: Point Line Area: POINT Desc Category: Plant Entrance (Freight) Method of Collection: GPS Code Meas. Standard Positioning Service SA Off District: Region 1 - SE Michigan District Office Tank ID: 5 Capacity: 2000 Tank Status: Removed from Ground Hazardous Substance(,EYLENE,1),Other(EYLENE) Substance: Install Date: 04/08/1971 Remove Date: 07/02/1998 Tank Number: Not reported Tank Details Compartments: Not reported Tank Release Detection: Not reported Pipe Release Detection: Not reported **Piping Material:** Not reported Piping Type: Not reported Tank Construction: Not reported Impressed Device: Not reported Latitude: 42.98967 -82.43884 Longitude: HENKEL PORT HURON Name: Address: 1600 WASHINGTON AVE City,State,Zip: PORT HURON 48060-3456 Facility Type: CLOSED Facility ID: 00015246 HENKEL CORP **Owner Name:** Owner Address: ONE HENKEL WAY Owner City: ROCKY HILL Owner State: СТ Owner Zip: 06067 **Owner Contact:** Not reported Owner Phone: 8605715100

Database(s)

EDR ID Number EPA ID Number

ACHESON COLLOIDS CO (Continued)

1000222198

Contact: Jack Garavanta (248) 589-4830 Contact Phone: 04/18/2006 Date of Collection: Accuracy: 100 Horizontal Datum: NAD83 Accuracy Value Unit: FEET STATE OF MICHIGAN Source: POINT Point Line Area: Desc Category: Plant Entrance (Freight) Method of Collection: GPS Code Meas. Standard Positioning Service SA Off Region 1 - SE Michigan District Office District: Tank ID: 4 2000 Capacity: Tank Status: Removed from Ground Substance: Hazardous Substance(REF MINERAL/SPIRITS), Other(REF MINERAL/SPIRITS) Install Date: 04/08/1971 07/02/1998 Remove Date: Tank Number: Not reported Tank Details Compartments: Not reported Tank Release Detection: Not reported Pipe Release Detection: Not reported **Piping Material:** Not reported Not reported Piping Type: Tank Construction: Not reported Not reported Impressed Device: 42.98967 Latitude: Longitude: -82.43884 HENKEL PORT HURON Name: Address: 1600 WASHINGTON AVE City,State,Zip: PORT HURON 48060-3456 Facility Type: CLOSED Facility ID: 00015246 **Owner Name:** HENKEL CORP ONE HENKEL WAY Owner Address: ROCKY HILL Owner City: Owner State: СТ Owner Zip: 06067 **Owner Contact:** Not reported Owner Phone: 8605715100 Contact: Jack Garavanta Contact Phone: (248) 589-4830 Date of Collection: 04/18/2006 100 Accuracy: Horizontal Datum: NAD83 Accuracy Value Unit: FEET Source: STATE OF MICHIGAN Point Line Area: POINT Desc Category: Plant Entrance (Freight) Method of Collection: GPS Code Meas. Standard Positioning Service SA Off District: Region 1 - SE Michigan District Office Tank ID: 3 2000 Capacity: Tank Status: Removed from Ground Substance: Hazardous Substance(,N-PROPYL ACETATE,1),Other(N-PROPYL ACETATE) Install Date: 04/08/1971 Remove Date: 07/02/1998

MAP FINDINGS

Database(s)

EDR ID Number EPA ID Number

ACHESON COLLOIDS CO (Continued)

HESON COLLOIDS CO (Continued)	
Tank Number:	Not reported
Tank Details Compartments:	Not reported
Tank Release Detection:	Not reported
Pipe Release Detection:	Not reported
Piping Material:	Not reported
Piping Type:	Not reported
Tank Construction:	Not reported
Impressed Device:	Not reported
Latitude:	42.98967
Longitude:	-82.43884
-	
Name:	HENKEL PORT HURON
Address:	1600 WASHINGTON AVE
City,State,Zip:	PORT HURON 48060-3456
Facility Type:	CLOSED
Facility ID:	00015246
Owner Name:	HENKEL CORP
Owner Address:	ONE HENKEL WAY
Owner City:	ROCKY HILL
Owner State:	СТ
Owner Zip:	06067
Owner Contact:	Not reported
Owner Phone:	8605715100
Contact:	Jack Garavanta
Contact Phone:	(248) 589-4830
Date of Collection:	04/18/2006
Accuracy:	100
Horizontal Datum:	NAD83
Accuracy Value Unit:	FEET
Source:	STATE OF MICHIGAN
Point Line Area:	POINT
Desc Category:	Plant Entrance (Freight)
Method of Collection:	GPS Code Meas. Standard Positioning Service SA Off
District:	Region 1 - SE Michigan District Office
Tank ID:	25
Capacity:	6000
Tank Status:	Removed from Ground
Substance:	Hazardous Substance()
Install Date:	07/16/1997
Remove Date:	11/12/2012
Tank Number:	Not reported
Tank Details Compartments:	Not reported
Tank Release Detection:	Not reported
Pipe Release Detection:	Not reported
Piping Material:	Not reported
Piping Type:	Not reported
Tank Construction:	Not reported
Impressed Device:	Not reported
Latitude:	42.98967
Longitude:	-82.43884
Nome	
Name:	
Address:	1600 WASHINGTON AVE
City,State,Zip:	PORT HURON 48060-3456
Facility Type:	CLOSED
Facility ID:	00015246
Owner Name:	HENKEL CORP

ONE HENKEL WAY

Database(s)

EDR ID Number EPA ID Number

ACHESON COLLOIDS CO (Continued)

Owner Address: Owner City: Owner State: Owner Zip: **Owner Contact: Owner Phone:** Contact: Contact Phone: Date of Collection: Accuracy: Horizontal Datum: Accuracy Value Unit: Source: Point Line Area: Desc Category: Method of Collection: District: Tank ID: Capacity: Tank Status: Substance: Install Date: Remove Date: Tank Number: Tank Details Compartments: Tank Release Detection: Pipe Release Detection: **Piping Material:** Piping Type: Tank Construction: Impressed Device: Latitude: Longitude: Name: Address: City.State.Zip: Facility Type: Facility ID: Owner Name: Owner Address: Owner City: Owner State: Owner Zip: **Owner Contact:** Owner Phone: Contact: Contact Phone: Date of Collection: Accuracy: Horizontal Datum: Accuracy Value Unit: Source: Point Line Area: Desc Category: Method of Collection: District:

ROCKY HILL СТ 06067 Not reported 8605715100 Jack Garavanta (248) 589-4830 04/18/2006 100 NAD83 FEET STATE OF MICHIGAN POINT Plant Entrance (Freight) GPS Code Meas. Standard Positioning Service SA Off Region 1 - SE Michigan District Office 24 6000 Removed from Ground Hazardous Substance(6) 07/16/1997 11/12/2012 Not reported 42.98967 -82.43884 HENKEL PORT HURON 1600 WASHINGTON AVE PORT HURON 48060-3456 CLOSED 00015246 HENKEL CORP ONE HENKEL WAY **ROCKY HILL** СТ 06067 Not reported 8605715100 Jack Garavanta (248) 589-4830 04/18/2006 100 NAD83 FEET STATE OF MICHIGAN POINT Plant Entrance (Freight) GPS Code Meas. Standard Positioning Service SA Off Region 1 - SE Michigan District Office

Database(s)

EDR ID Number **EPA ID Number**

1000222198

ACHESON COLLOIDS CO (Continued)

Tank ID:

Capacity: Tank Status:

Substance:

Install Date:

Remove Date:

Tank Number:

Piping Material:

Impressed Device:

Piping Type:

Latitude: Longitude:

23 6000 Removed from Ground Hazardous Substance(,METHYL ETHYL KETONE,7),Other(METHYL ETHYL KETONE) 07/16/1997 11/13/2012 Not reported Tank Details Compartments: Not reported Tank Release Detection: Not reported Pipe Release Detection: Not reported Not reported Not reported Tank Construction: Not reported Not reported 42.98967 -82.43884

Click this hyperlink while viewing on your computer to access 15 additional MI_UST: record(s) in the EDR Site Report.

Name: Address: City,State,Zip: Facility Type: Facility ID: Owner Name: Owner Address: Owner City: **Owner State:** Owner Zip: **Owner Contact: Owner Phone:** Contact: Contact Phone: Date of Collection: Accuracy: Horizontal Datum: Accuracy Value Unit: Source: Point Line Area: Desc Category: Method of Collection: District: Tank ID: Capacity: Tank Status: Substance: Install Date: Remove Date: Tank Number: Tank Details Compartments: Tank Release Detection: Pipe Release Detection: **Piping Material:** Piping Type: Tank Construction: Impressed Device:

HENKEL PORT HURON 1600 WASHINGTON AVE PORT HURON 48060-3456 CLOSED 00015246 HENKEL CORP ONE HENKEL WAY **ROCKY HILL** CT 06067 Not reported 8605715100 Jack Garavanta (248) 589-4830 04/18/2006 100 NAD83 FEET STATE OF MICHIGAN POINT Plant Entrance (Freight) GPS Code Meas. Standard Positioning Service SA Off Region 1 - SE Michigan District Office 22 8000 Removed from Ground Hazardous Substance(,N-PROPLY ACETATE,5),Other(N-PROPLY ACETATE) 07/15/1997 11/13/2012 Not reported Not reported

Database(s)

EDR ID Number EPA ID Number

ACHESON COLLOIDS CO (Continued)

CHESON COLLOIDS CO (Con	linued)
Latitude:	42.98967
Longitude:	-82.43884
5	
WI MANIFEST:	
Name:	ACHESON COLLOIDS CO
Address:	1600 WASHINGTON AVENUE
City,State,Zip:	PORT HURON, MI 48060
Year:	2007
EPA ID:	MID081612483
FID:	0
ACT Code:	201
ACT Status:	A
ACT Code 1:	201
ACT Name:	HW Generator - Large
Contact Title:	Not reported
Contact Name:	Not reported
Contact Address:	Not reported
Contact City/State/Zip:	0
Contact Telephone:	0
Contact EMail Address:	Not reported
Name:	ACHESON COLLOIDS CO
Address:	1600 WASHINGTON AVENUE
City,State,Zip:	PORT HURON, MI 48060
Year:	2006
EPA ID:	MID081612483
FID:	0
ACT Code:	201
ACT Status:	A
ACT Code 1:	201
ACT Name:	HW Generator - Large
Contact Title:	Not reported
Contact Name:	Not reported
Contact Address:	Not reported
Contact City/State/Zip:	Not reported
Contact Telephone:	Not reported
Contact EMail Address:	Not reported
Name:	ACHESON COLLOIDS CO
Address:	1600 WASHINGTON AVENUE
City,State,Zip:	PORT HURON, MI 48060
Year:	2005
EPA ID:	MID081612483
FID:	0
ACT Code:	201
ACT Status:	А
ACT Code 1:	201
ACT Name:	HW Generator - Large
Contact Title:	Not reported
Contact Name:	Not reported
Contact Address:	Not reported
Contact City/State/Zip:	0
Contact Telephone:	0
Contact EMail Address:	Not reported

Country: District:

Site Name:

Owner Address:

Owner City,St,Zip: Owner Contact: Owner Phone:

Not reported

Not reported

USA Warren

UNKNOWN, MI Not reported

By Lo Oil Co #206

MAP FINDINGS

Database(s)

EDR ID Number EPA ID Number

Q76 SW 1/4-1/2 0.485 mi.	SPEEDY Q MARKET #206 2020 WATER ST PORT HURON, MI 48060		MI INVENTORY MI Financial Assurance	S114027686 N/A
2562 ft.	Site 2 of 4 in cluster Q			
Relative: Lower Actual: 599 ft.	INVENTORY: Name: SPER Address: 2020 City,State,Zip: POR Township: Port District: Warr Data Source: Risks Location ID: 1003 Lust Name: Spee Regulatory Progra2tt3 Release Status: Oper Project Manager: Kohk Latitude: 42.98	Present but Not Immediate 6 dy-q-market - 2020 Water St. off, Courtney 3904115 4876241		
	Commerical Insurance: Guarantee: Letter of Credit: Risk Retention Group: Self Insurance: State Funds: Surety Bond: Trust Funds: Year:	•		
Q77 SW 1/4-1/2 0.485 mi. 2562 ft.	SPEEDY Q MARKET #206 2020 WATER ST PORT HURON, MI 48060 Site 3 of 4 in cluster Q		MI LUST MI UST MI AUL MI WDS	U000265187 N/A
Relative: Lower Actual: 599 ft.	LUST: Name: Address: City,State,Zip: Facility ID: Source: Owner Name:	SPEEDY Q MARKET #206 2020 WATER ST PORT HURON, MI 48060- 00005220 STATE OF MICHIGAN WadhamsDevelopment		

UST:

MAP FINDINGS

Database(s)

EDR ID Number EPA ID Number

SPEEDY Q MARKET #206 (Continued)

Latitude: 42.98927 Longitude: -82.44877 Date of Collection: 06/07/2005 Method of Collection: GPS Code Meas. Standard Positioning Service SA Off Accuracy: 100 Accuracy Value Unit: FEET Horizontal Data: NAD83 POINT Point Line Area: Desc Category: Plant Entrance (Freight) Regulatory Program: Not reported **Risk Condition:** Not reported Not reported Project Manager: Senate District: Not reported House District: Not reported US Congressional District: Not reported C-0065-09 Leak Number: Release Date: 05/06/2009 Substance Released: Diesel, Diesel **Release Status:** Open Release Closed Date: Not reported Leak Number: C-0121-11 Release Date: 08/22/2011 Substance Released: Gasohol Release Status: Open Release Closed Date: Not reported C-0410-91 Leak Number: 03/14/1991 Release Date: Substance Released: Not reported Release Status: Closed Release Closed Date: 06/16/2010 Name: SPEEDY Q MARKET #206 Address: 2020 WATER ST City,State,Zip: PORT HURON 48060-2541 Facility Type: ACTIVE Facility ID: 00005220 WADHAMS DEVELOPMENT **Owner Name:** 2799 WADHAMS RD" Owner Address: Owner City: KIMBALL Owner State: MI Owner Zip: 48074 **Owner Contact:** Not reported Owner Phone: 8109829700 Contact: Scott McNeill (810) 982-1450 Contact Phone: 06/07/2005 Date of Collection: Accuracy: 100 NAD83 Horizontal Datum: Accuracy Value Unit: FEET STATE OF MICHIGAN Source: POINT Point Line Area: Desc Category: Plant Entrance (Freight) Method of Collection: GPS Code Meas. Standard Positioning Service SA Off Region 1 - SE Michigan District Office District:

Database(s)

EDR ID Number EPA ID Number

SPEEDY Q MARKET #206 (Continued)

Tank ID: 8 Capacity: 4000 Tank Status: Currently In Use Substance: Gasohol Install Date: 06/10/1991 Not reported Remove Date: Not reported Tank Number: Tank Details Compartments: Not reported Tank Release Detection: Not reported Pipe Release Detection: Not reported Piping Material: Not reported Not reported Piping Type: Not reported Tank Construction: Impressed Device: Not reported 42.98927 Latitude: Longitude: -82.44877 SPEEDY Q MARKET #206 Name: Address: 2020 WATER ST PORT HURON 48060-2541 City,State,Zip: Facility Type: ACTIVE Facility ID: 00005220 Owner Name: WADHAMS DEVELOPMENT Owner Address: 2799 WADHAMS RD"" KIMBALL Owner City: **Owner State:** MI Owner Zip: 48074 **Owner Contact:** Not reported 8109829700 Owner Phone: Contact: Scott McNeill (810) 982-1450 Contact Phone: 06/07/2005 Date of Collection: Accuracy: 100 Horizontal Datum: NAD83 Accuracy Value Unit: FEET STATE OF MICHIGAN Source: Point Line Area: POINT Desc Category: Plant Entrance (Freight) GPS Code Meas. Standard Positioning Service SA Off Method of Collection: Region 1 - SE Michigan District Office District: Tank ID: 7 Capacity: 8000 Tank Status: Currently In Use Substance: Gasohol 06/10/1991 Install Date: Remove Date: Not reported Tank Number: Not reported Tank Details Compartments: Not reported Tank Release Detection: Not reported Pipe Release Detection: Not reported Not reported **Piping Material:** Piping Type: Not reported Not reported Tank Construction: Impressed Device: Not reported Latitude: 42.98927 Longitude: -82.44877

Database(s)

EDR ID Number EPA ID Number

SPEEDY Q MARKET #206 (Continued)

Name: Address: City,State,Zip: Facility Type: Facility ID: **Owner Name:** Owner Address: Owner City: Owner State: Owner Zip: **Owner Contact:** Owner Phone: Contact: Contact Phone: Date of Collection: Accuracy Horizontal Datum: Accuracy Value Unit: Source: Point Line Area: Desc Category: Method of Collection: District: Tank ID: Capacity: Tank Status: Substance: Install Date: Remove Date: Tank Number: Tank Details Compartments: Tank Release Detection: Pipe Release Detection: **Piping Material:** Piping Type: Tank Construction: Impressed Device: Latitude: Longitude: Name: Address: City,State,Zip: Facility Type: Facility ID: Owner Name:

Owner Address:

Owner City:

Owner Zip:

Contact: Contact Phone:

Accuracy: Horizontal Datum:

Owner State:

Owner Contact:

Date of Collection:

Owner Phone:

SPEEDY Q MARKET #206 2020 WATER ST PORT HURON 48060-2541 ACTIVE 00005220 WADHAMS DEVELOPMENT 2799 WADHAMS RD"" KIMBALL MI 48074 Not reported 8109829700 Scott McNeill (810) 982-1450 06/07/2005 100 NAD83 FEET STATE OF MICHIGAN POINT Plant Entrance (Freight) GPS Code Meas. Standard Positioning Service SA Off Region 1 - SE Michigan District Office 6 12000 Currently In Use Gasohol 06/10/1991 Not reported 42.98927 -82.44877 SPEEDY Q MARKET #206 2020 WATER ST PORT HURON 48060-2541 ACTIVE 00005220 WADHAMS DEVELOPMENT 2799 WADHAMS RD"" KIMBALL MI 48074 Not reported 8109829700 Scott McNeill (810) 982-1450 06/07/2005 100 NAD83

Database(s)

EDR ID Number EPA ID Number

SPEED

EDY Q MARKET #206 (Continued)	
Accuracy Value Unit:	FEET
Source:	STATE OF MICHIGAN
Point Line Area:	POINT
Desc Category:	Plant Entrance (Freight)
Method of Collection:	GPS Code Meas. Standard Positioning Service SA Off
District:	Region 1 - SE Michigan District Office
Tank ID:	5
Capacity:	12000
Tank Status:	Currently In Use
Substance:	Diesel
Install Date:	02/01/1991
Remove Date:	Not reported
Tank Number:	Not reported
Tank Details Compartments:	Not reported
Tank Release Detection:	Not reported
Pipe Release Detection:	Not reported
Piping Material:	Not reported
Piping Type:	Not reported
Tank Construction:	Not reported
Impressed Device:	Not reported
Latitude:	42.98927
Longitude:	-82.44877
Name:	SPEEDY Q MARKET #206
Address:	2020 WATER ST
City,State,Zip:	PORT HURON 48060-2541
Facility Type:	ACTIVE
Facility ID:	00005220
Owner Name:	WADHAMS DEVELOPMENT
Owner Address:	2799 WADHAMS RD""
Owner City:	KIMBALL
Owner State:	MI
Owner Zip:	48074
Owner Contact:	Not reported
Owner Phone:	8109829700
Contact:	Scott McNeill
Contact Phone:	(810) 982-1450
Date of Collection:	06/07/2005
Accuracy:	100
Horizontal Datum:	NAD83
Accuracy Value Unit:	FEET
Source:	STATE OF MICHIGAN
Point Line Area:	POINT
Desc Category:	Plant Entrance (Freight)
Method of Collection:	GPS Code Meas. Standard Positioning Service SA Off
District:	Region 1 - SE Michigan District Office
Tank ID:	4
Capacity:	12000
Tank Status:	Currently In Use
Substance:	Diesel
Install Date:	02/01/1991
Remove Date:	Not reported
Tank Number:	Not reported
Tank Details Compartments:	Not reported
Tank Release Detection:	Not reported
Pipe Release Detection:	Not reported
Piping Material:	Not reported

Not reported Not reported Database(s)

EDR ID Number EPA ID Number

SPEEDY Q MARKET #206 (Continued)

Piping Type: Tank Construction: Impressed Device: Latitude: Longitude: Name: Address: City,State,Zip: Facility Type: Facility ID: **Owner Name:** Owner Address: Owner City: Owner State: Owner Zip: **Owner Contact:** Owner Phone: Contact: Contact Phone: Date of Collection: Accuracy: Horizontal Datum: Accuracy Value Unit: Source: Point Line Area: Desc Category: Method of Collection: District: Tank ID: Capacity: Tank Status: Substance: Install Date: Remove Date: Tank Number: Tank Details Compartments: Tank Release Detection: Pipe Release Detection: **Piping Material:** Piping Type: Tank Construction: Impressed Device: Latitude: Longitude: Name: Address: City,State,Zip: Facility Type: Facility ID: **Owner Name:** Owner Address: Owner City: **Owner State:**

Owner Zip:

Owner Contact:

Not reported 42.98927 -82.44877 SPEEDY Q MARKET #206 2020 WATER ST PORT HURON 48060-2541 ACTIVE 00005220 WADHAMS DEVELOPMENT 2799 WADHAMS RD" KIMBALL MI 48074 Not reported 8109829700 Scott McNeill (810) 982-1450 06/07/2005 100 NAD83 FEET STATE OF MICHIGAN POINT Plant Entrance (Freight) GPS Code Meas. Standard Positioning Service SA Off Region 1 - SE Michigan District Office 3 10000 Removed from Ground Gasohol 04/15/1985 05/29/1991 Not reported 42.98927 -82.44877 SPEEDY Q MARKET #206 2020 WATER ST PORT HURON 48060-2541 ACTIVE 00005220 WADHAMS DEVELOPMENT 2799 WADHAMS RD"" KIMBALL MI 48074 Not reported

Database(s)

EDR ID Number EPA ID Number

SPEEDY Q MARKET #206 (Continued)

Owner Phone:	8109829700
Contact:	Scott McNeill
Contact Phone:	(810) 982-1450
Date of Collection:	06/07/2005
Accuracy:	100
Horizontal Datum:	NAD83
Accuracy Value Unit:	FEET
Source:	STATE OF MICHIGAN
Point Line Area:	POINT
Desc Category:	Plant Entrance (Freight)
Method of Collection:	GPS Code Meas. Standard Positioning Service SA Off
District:	Region 1 - SE Michigan District Office
Tank ID:	2
Capacity:	10000
Tank Status:	Removed from Ground
Substance:	Gasoline
Install Date:	04/15/1985
Remove Date:	05/29/1991
Tank Number:	Not reported
Tank Details Compartments:	Not reported
Tank Release Detection:	Not reported
Pipe Release Detection:	Not reported
Piping Material:	Not reported
Piping Type:	Not reported
Tank Construction:	Not reported
Impressed Device:	Not reported
Latitude:	42.98927
Longitude:	-82.44877
Name:	SPEEDY Q MARKET #206
Address:	2020 WATER ST
City,State,Zip:	PORT HURON 48060-2541
Facility Type:	ACTIVE
Facility ID:	00005220
Owner Name:	WADHAMS DEVELOPMENT
Owner Address:	2799 WADHAMS RD""
Owner City:	KIMBALL
Owner State:	MI
Owner Zip:	48074
Owner Contact:	Not reported
Owner Phone:	
Contact:	8109829700
	Scott McNeill
Contact Phone:	Scott McNeill (810) 982-1450
Contact Phone: Date of Collection:	Scott McNeill (810) 982-1450 06/07/2005
Contact Phone: Date of Collection: Accuracy:	Scott McNeill (810) 982-1450 06/07/2005 100
Contact Phone: Date of Collection: Accuracy: Horizontal Datum:	Scott McNeill (810) 982-1450 06/07/2005 100 NAD83
Contact Phone: Date of Collection: Accuracy: Horizontal Datum: Accuracy Value Unit:	Scott McNeill (810) 982-1450 06/07/2005 100 NAD83 FEET
Contact Phone: Date of Collection: Accuracy: Horizontal Datum: Accuracy Value Unit: Source:	Scott McNeill (810) 982-1450 06/07/2005 100 NAD83 FEET STATE OF MICHIGAN
Contact Phone: Date of Collection: Accuracy: Horizontal Datum: Accuracy Value Unit: Source: Point Line Area:	Scott McNeill (810) 982-1450 06/07/2005 100 NAD83 FEET STATE OF MICHIGAN POINT
Contact Phone: Date of Collection: Accuracy: Horizontal Datum: Accuracy Value Unit: Source: Point Line Area: Desc Category:	Scott McNeill (810) 982-1450 06/07/2005 100 NAD83 FEET STATE OF MICHIGAN POINT Plant Entrance (Freight)
Contact Phone: Date of Collection: Accuracy: Horizontal Datum: Accuracy Value Unit: Source: Point Line Area: Desc Category: Method of Collection:	Scott McNeill (810) 982-1450 06/07/2005 100 NAD83 FEET STATE OF MICHIGAN POINT Plant Entrance (Freight) GPS Code Meas. Standard Positioning Service SA Off
Contact Phone: Date of Collection: Accuracy: Horizontal Datum: Accuracy Value Unit: Source: Point Line Area: Desc Category: Method of Collection: District:	Scott McNeill (810) 982-1450 06/07/2005 100 NAD83 FEET STATE OF MICHIGAN POINT Plant Entrance (Freight) GPS Code Meas. Standard Positioning Service SA Off Region 1 - SE Michigan District Office
Contact Phone: Date of Collection: Accuracy: Horizontal Datum: Accuracy Value Unit: Source: Point Line Area: Desc Category: Method of Collection: District: Tank ID:	Scott McNeill (810) 982-1450 06/07/2005 100 NAD83 FEET STATE OF MICHIGAN POINT Plant Entrance (Freight) GPS Code Meas. Standard Positioning Service SA Off Region 1 - SE Michigan District Office 1
Contact Phone: Date of Collection: Accuracy: Horizontal Datum: Accuracy Value Unit: Source: Point Line Area: Desc Category: Method of Collection: District: Tank ID: Capacity:	Scott McNeill (810) 982-1450 06/07/2005 100 NAD83 FEET STATE OF MICHIGAN POINT Plant Entrance (Freight) GPS Code Meas. Standard Positioning Service SA Off Region 1 - SE Michigan District Office 1 10000
Contact Phone: Date of Collection: Accuracy: Horizontal Datum: Accuracy Value Unit: Source: Point Line Area: Desc Category: Method of Collection: District: Tank ID: Capacity: Tank Status:	Scott McNeill (810) 982-1450 06/07/2005 100 NAD83 FEET STATE OF MICHIGAN POINT Plant Entrance (Freight) GPS Code Meas. Standard Positioning Service SA Off Region 1 - SE Michigan District Office 1 10000 Removed from Ground
Contact Phone: Date of Collection: Accuracy: Horizontal Datum: Accuracy Value Unit: Source: Point Line Area: Desc Category: Method of Collection: District: Tank ID: Capacity: Tank Status: Substance:	Scott McNeill (810) 982-1450 06/07/2005 100 NAD83 FEET STATE OF MICHIGAN POINT Plant Entrance (Freight) GPS Code Meas. Standard Positioning Service SA Off Region 1 - SE Michigan District Office 1 10000 Removed from Ground Gasoline
Contact Phone: Date of Collection: Accuracy: Horizontal Datum: Accuracy Value Unit: Source: Point Line Area: Desc Category: Method of Collection: District: Tank ID: Capacity: Tank Status:	Scott McNeill (810) 982-1450 06/07/2005 100 NAD83 FEET STATE OF MICHIGAN POINT Plant Entrance (Freight) GPS Code Meas. Standard Positioning Service SA Off Region 1 - SE Michigan District Office 1 10000 Removed from Ground

Database(s)

EDR ID Number EPA ID Number

U000265187

SPEEDY Q MARKET #206 (Continued)

Remove Date:	05/29/1991
Tank Number:	Not reported
Tank Details Compartments:	Not reported
Tank Release Detection:	Not reported
Pipe Release Detection:	Not reported
Piping Material:	Not reported
Piping Type:	Not reported
Tank Construction:	Not reported
Impressed Device:	Not reported
Latitude:	42.98927
Longitude:	-82.44877

AUL:

OL.	
Name:	BY LO OIL CO #206
Address:	2020 WATER STREET
City,State,Zip:	PORT HURON CITY, MI 48060
Status:	Recorded
Site Name:	Not reported
Property:	On-Site
Land Use Restriction Type:	RC
Program Type:	Part 213
Program Support Assigned User:	Nicholas Ekel
Program Support Assigned Date:	04/14/2021
Legal Description Of Property:	Not reported
Based On The Deg Ref #:	11121319166
MDEQ Reference Number:	RC-RRD-213-19-166
Property Or Description Restricted Area:	Not reported
Lead Division:	RRD
File Name Of Hyperlinked Legal Doc:	U:\\KERMIT\\11121319166.PDF
Mapped Polygons Area In Acres:	Not reported
Mapped Polygons Area In Square Miles:	Not reported
Date Data Entry Started:	Not reported
Date Data Entry Finished:	Not reported
Individual Or Staff Assoc With The Mapping:	Not reported
Program Used To Map Restricted Features:	Not reported
Date Legal Paperwork Stamped/Filed/Registe	r Of Deeds: 02/11/2021
Commercial I Land Use Restriction:	0
Commercial li Land Use Restriction:	0
Commercial lii Land Use Restriction:	0
Commercial Iv Land Use Restriction:	0
Industrial Land Use Restriction:	0
Residential Land Use Restriction:	0
Recreational Land Use Restriction:	0
Multiple Land-Use Restrictions:	0
Site Specific Restrictions:	1
Groundwater Consumption Restrictions:	1
Groundwater Contact Restrictions:	0
Special Well Construction Requirements:	0
Special Building Restrictions:	1
Excavation And Soil Movement Restrictions:	0
Soil Movement Requirements:	0
There Is A Restriction On All Construction:	0
Monitoring Well Protected, No Tampering Or I	Removal: 0
There Is An Exposure Barrier In Place:	0
There Is A Health And Safety Plan:	0
There Is A Permanent Marker On The Site:	0
Comment: 2019	1202 - Reference number was requested by Brannon Roach of
	, ,

EDR ID Number Database(s) **EPA ID Number**

SPEEDY Q MARKET #206 (Continued)

U000265187

Tri-Terra - Nick Ekel Map Comments: 20210414 - LRUR is NOT mapped in KERMIT - Nick Ekel

WDS:

Name: SPEEDY Q MARKETS INC Address: 2020 WATER ST City,State,Zip: PORT HURON, MI 48060 Site Id: MI0000366351 WMD Id: 391037 Site Specific Name: SPEEDY Q MARKET Mailing Address: 2020 WATER ST Mailing City/State/Zip: 48060 Mailing County: ST CLAIR

S78 **BARBRU GROCERY**

NE 1/4-1/2	2738 GRATIOT PORT HURON, MI 44	8060
0.490 mi. 2586 ft.	Site 1 of 3 in cluster	S
Relative:	INVENTORY:	
Lower	Name:	BARBRU
Actual:	Address:	2738 GRA
595 ft.	City,State,Zip:	PORT HU
	Township:	Port Huro
	District:	Warren
	Data Source:	Risks Not

Site Name:

Latitude:

MI INVENTORY S116386014 N/A

ve:	INVENTORY:	
r	Name:	BARBRU GROCERY
1:	Address:	2738 GRATIOT
	City,State,Zip:	PORT HURON, MI 48060
	Township:	Port Huron (City of)
	District:	Warren
	Data Source:	Risks Not Determined
	Location ID:	2294
	Lust Name:	Not reported
	Regulatory Progra	a201
	Release Status:	Not reported
	Project Manager:	Barrows, Gregory
	Latitude:	43.004708
	Longitude:	-82.428041

S79 **BARBRU GROCERY** NE 2738 GRATIOT AVE 1/4-1/2 PORT HURON, MI 48060 0.490 mi. 2586 ft. Site 2 of 3 in cluster S LUST: Relative: Lower BARBRU GROCERY Name: Address: 2738 GRATIOT AVE Actual: City,State,Zip: PORT HURON, MI 48060-595 ft. 50000781 Facility ID: STATE OF MICHIGAN Source: Owner Name: NrtOwner Owner Address: Not reported UNKNOWN, MI Owner City,St,Zip: **Owner Contact:** Not reported Owner Phone: Not reported Country: USA District: Warren

Barbru Grocery

43.00462

MILUST S100070777 N/A

Database(s)

EDR ID Number EPA ID Number

BARBRU GROCERY (Continued)

Longitude: Date of Collection: Method of Collection: Accuracy: Accuracy Value Unit: Horizontal Data: Point Line Area: Desc Category: Regulatory Program: Risk Condition: Project Manager: Senate District: House District: US Congressional District:	-82.42796 01/11/2001 Address Matching-House Number 100 FEET NAD83 POINT Plant Entrance (Freight) Not reported Not reported Not reported Not reported Not reported Not reported Not reported Not reported Not reported
Leak Number:	C-0732-85
Release Date:	08/29/1991
Substance Released:	Not reported
Release Status:	Open
Release Closed Date:	Not reported

S80LIGHT HOUSE PARTY STORENE2740 GRATIOT AVE1/4-1/2PORT HURON, MI 480600.491 mi.2592 ft.2592 ft.Site 3 of 3 in cluster SRelative:LUST:LowerName:

Actual: 595 ft.

3 of 3 in cluster 5	
UST:	
Name:	LIGHT HOUSE PARTY STORE
Address:	2740 GRATIOT AVE
City,State,Zip:	PORT HURON, MI 48060-
Facility ID:	00041819
Source:	STATE OF MICHIGAN
Owner Name:	JosephSalamey
Owner Address:	Not reported
Owner City,St,Zip:	UNKNOWN, MI
Owner Contact:	Not reported
Owner Phone:	Not reported
Country:	USA
District:	Warren
Site Name:	Light House Party Store
Latitude:	43.00537
Longitude:	-82.42772
Date of Collection:	07/02/2006
Method of Collection:	GPS Code Meas. Standard Positioning Service SA Off
Accuracy:	100
Accuracy Value Unit:	FEET
Horizontal Data:	NAD83
Point Line Area:	POINT
Desc Category:	Plant Entrance (Freight)
Regulatory Program:	Not reported
Risk Condition:	Not reported
Project Manager:	Not reported
Senate District:	Not reported
House District:	Not reported
US Congressional District:	Not reported
Leak Number:	C-0347-05
Release Date:	11/30/2005

S100070777

MI LUST U004014515 MI UST N/A MI INVENTORY MI WDS

Database(s) El

EDR ID Number EPA ID Number

IGHT HOUSE PARTY STORE	(Continued)
Substance Released:	Unknown, Unknown
Release Status:	Open
Release Closed Date:	Not reported
LIGT	
UST:	
Name:	LIGHT HOUSE PARTY STORE
Address:	2740 GRATIOT AVE
City,State,Zip:	PORT HURON 48060-2945
Facility Type:	CLOSED
Facility ID:	00041819
Owner Name:	JOSEPH SALAMEY
Owner Address:	10 MORROSS CT
Owner City:	DEARBORN
Owner State:	MI
Owner Zip:	48126
Owner Contact:	Not reported
Owner Phone:	3132311373
Contact:	Don Klingler
Contact Phone:	(586) 754-2254
Date of Collection:	07/02/2006
Accuracy:	100
Horizontal Datum:	NAD83
Accuracy Value Unit:	FEET
Source:	STATE OF MICHIGAN
Point Line Area:	POINT
Desc Category:	Plant Entrance (Freight)
Method of Collection:	GPS Code Meas. Standard Positioning Service SA Off
District:	Region 1 - SE Michigan District Office
Tank ID:	3
Capacity:	2000
Tank Status:	Removed from Ground
Substance:	Not reported
Install Date:	Not reported
Remove Date:	02/07/2006
Tank Number:	Not reported
Tank Details Compartmen	ts: Not reported
Tank Release Detection:	Not reported
Pipe Release Detection:	Not reported
Piping Material:	Not reported
Piping Type:	Not reported
Tank Construction:	Not reported
Impressed Device:	Not reported
Latitude:	43.00537
Longitude:	-82.42772
Name:	LIGHT HOUSE PARTY STORE
Address:	2740 GRATIOT AVE
City,State,Zip:	PORT HURON 48060-2945
Facility Type:	CLOSED
Facility ID:	00041819
Owner Name:	JOSEPH SALAMEY
Owner Address:	10 MORROSS CT
Owner City:	DEARBORN
Owner State:	MI
Owner Zip:	48126
Owner Contact:	Not reported
Owner Phone:	3132311373
Contact:	Don Klingler

Database(s)

EDR ID Number **EPA ID Number**

LIGHT HOUSE PARTY STORE (Continued)

Source:

District:

Tank ID:

Capacity:

Latitude:

Name:

Address:

Contact:

Accuracy:

Source:

District: Tank ID:

Capacity:

(586) 754-2254 Contact Phone: 07/02/2006 Date of Collection: 100 Accuracy: Horizontal Datum: NAD83 Accuracy Value Unit: FEET STATE OF MICHIGAN POINT Point Line Area: Desc Category: Plant Entrance (Freight) Method of Collection: GPS Code Meas. Standard Positioning Service SA Off Region 1 - SE Michigan District Office 2 Not reported Removed from Ground Tank Status: Substance: Not reported Install Date: Not reported 02/07/2006 Remove Date: Not reported Tank Number: Tank Details Compartments: Not reported Tank Release Detection: Not reported Pipe Release Detection: Not reported **Piping Material:** Not reported Piping Type: Not reported Tank Construction: Not reported Impressed Device: Not reported 43.00537 Longitude: -82.42772 LIGHT HOUSE PARTY STORE 2740 GRATIOT AVE City,State,Zip: PORT HURON 48060-2945 Facility Type: CLOSED Facility ID: 00041819 **Owner Name:** JOSEPH SALAMEY Owner Address: 10 MORROSS CT DEARBORN Owner City: Owner State: MI 48126 Owner Zip: **Owner Contact:** Not reported Owner Phone: 3132311373 Don Klingler Contact Phone: (586) 754-2254 07/02/2006 Date of Collection: 100 NAD83 Horizontal Datum: Accuracy Value Unit: FEET STATE OF MICHIGAN Point Line Area: POINT Desc Category: Plant Entrance (Freight) Method of Collection: GPS Code Meas. Standard Positioning Service SA Off Region 1 - SE Michigan District Office 1 Not reported Removed from Ground Tank Status: Substance: Not reported Install Date: Not reported 02/07/2006 Remove Date: Tank Number: Not reported

Database(s)

EDR ID Number **EPA ID Number**

U004014515

LIGHT HOUSE PARTY STORE (Continued)

Tank Details Compartments:	Not reported
Tank Release Detection:	Not reported
Pipe Release Detection:	Not reported
Piping Material:	Not reported
Piping Type:	Not reported
Tank Construction:	Not reported
Impressed Device:	Not reported
Latitude:	43.00537
Longitude:	-82.42772

INVENTORY:

Name:	LIGHT HOUSE PARTY STORE
Address:	2740 GRATIOT AVE
City,State,Zip:	PORT HURON, MI 48060
Township:	Port Huron
District:	Warren
Data Source:	Not reported
Location ID:	51568
Lust Name:	Light House Party Store
Regulatory Progra	alant3
Release Status:	Open
Project Manager:	Kohloff, Courtney
Latitude:	43.005375
Longitude:	-82.427727

WDS:

Name: Address: City,State,Zip: Site Id: WMD Id: Site Specific Name: Mailing Address: Mailing City/State/Zip: Mailing County:

LIGHTHOUSE PARTY STORE 2740 GRATIOT AVE PORT HURON, MI 48060 MIK982962573 480491 LIGHTHOUSE PARTY STORE 2740 GRATIOT AVE 48060 ST CLAIR

Q81 SW 1/4-1/2 0.492 mi. 2598 ft.	PORT HURON HOTELS 2021-2025 WATER STREET PORT HURON, MI 48060 Site 4 of 4 in cluster Q	US BROWNFIELDS 1018163991 N/A
Relative:	US BROWNFIELDS:	
Lower	Name:	PORT HURON HOTELS
Actual:	Address:	2021-2025 WATER STREET
598 ft.	City,State,Zip:	PORT HURON, MI 48060
	Recipient Name:	St. Clair County Brownfield Redevelopment Authority
	Grant Type:	Assessment
	Property Number:	74-06-009-2001-029, 74-06-009-2001-030
	Parcel size:	26.41
	Latitude:	42.9888135
	Longitude:	-82.4478383
	HCM Label:	Address Matching-House Number
	Map Scale:	•
	Point of Reference:	Entrance Point of a Facility or Station
	Highlights:	Former Use: Previously was used as a marina
	Datum:	North American Datum of 1983

Database(s)

EDR ID Number EPA ID Number

ORT HURON HOTELS (Continued)		1018163991
Acres Property ID:	183861	
IC Data Access:	-	
Start Date:	-	
Redev Completition Date:	-	
Completed Date:	-	
Acres Cleaned Up:	-	
Cleanup Funding:	-	
Cleanup Funding Source:	-	
Assessment Funding:	12873	
Assessment Funding Source:	EPA	
Redevelopment Funding:	-	
Redev. Funding Source:	-	
Redev. Funding Entity Name:	-	
Redevelopment Start Date:	-	
Assessment Funding Entity:	US EPA - Brownfields Assessment Cooperative Agreement	
Cleanup Funding Entity:	-	
Grant Type:	Hazardous & Petroleum	
Accomplishment Type:	Supplemental Assessment	
Accomplishment Count:	Ν	
Cooperative Agreement Number:	00E00406	
Start Date:	7/1/2014	
Ownership Entity:	Private	
Completion Date:	11/5/2014	
Current Owner:	-	
Did Owner Change:	N	
Cleanup Required:	N	
Video Available:	N	
Photo Available:	Y	
Institutional Controls Required:	Ν	
IC Category Proprietary Controls:	-	
IC Cat. Info. Devices:	-	
IC Cat. Gov. Controls:	-	
IC Cat. Enforcement Permit Tools:	-	
IC in place date:	-	
IC in place:	Ν	
State/tribal program date:	-	
State/tribal program ID: State/tribal NFA date:	-	
	-	
Air cleaned: Asbestos found:	-	
Asbestos iound. Asbestos cleaned:	-	
Controled substance found:		
Controled substance round.		
Drinking water affected:	_	
Drinking water cleaned:	_	
Groundwater affected:	-	
Groundwater cleaned:	-	
Lead contaminant found:	-	
Lead cleaned up:	-	
No media affected:	<u>-</u>	
Unknown media affected:	<u>-</u>	
Other cleaned up:	-	
Other metals found:	<u>-</u>	
Other metals cleaned:	-	
Other contaminants found:	-	
Other contams found description:	-	
PAHs found:	-	

PORT HURON HOTELS (Continued)

TC6947026.2s Page 254

Database(s)

EDR ID Number EPA ID Number

PORT HURON HOTELS (Continued)

PAHs cleaned up:	-
PCBs found:	-
PCBs cleaned up:	-
Petro products found:	-
Petro products cleaned:	-
Sediments found:	-
Sediments cleaned:	-
Soil affected:	-
Soil cleaned up:	-
Surface water cleaned:	-
VOCs found:	-
VOCs cleaned:	-
Cleanup other description:	-
Num. of cleanup and re-dev. jobs:	-
Past use greenspace acreage:	-
Past use residential acreage:	-
Surface Water:	-
Past use commercial acreage:	26.41
Past use industrial acreage:	-
Future use greenspace acreage:	-
Future use residential acreage:	-
Future use commercial acreage:	26.41
Future use industrial acreage:	-
Superfund Fed. landowner flag:	-
Arsenic cleaned up:	-
Cadmium cleaned up:	-
Chromium cleaned up:	-
Copper cleaned up:	-
Iron cleaned up:	-
mercury cleaned up:	-
Nickel Cleaned Up:	-
No clean up:	-
Pesticides cleaned up:	-
Selenium cleaned up:	-
SVOCs cleaned up:	-
Unknown clean up:	-
Arsenic contaminant found:	-
Cadmium contaminant found:	-
Chromium contaminant found:	-
Copper contaminant found:	-
Iron contaminant found:	-
Mercury contaminant found:	-
Nickel contaminant found:	-
No contaminant found:	-
Pesticides contaminant found:	-
Selenium contaminant found:	-
SVOCs contaminant found:	-
Unknown contaminant found:	-
Future Use: Multistory	-
Media affected Bluiding Material:	-
Media affected indoor air:	-
Building material media cleaned up:	-
Indoor air media cleaned up:	-
Unknown media cleaned up:	-
Past Use: Multistory	-
Property Description:	Previously was used as a marina
Below Poverty Number:	367

Database(s)

EDR ID Number EPA ID Number

1018163991

PORT HURON HOTELS (Continued)

Below Poverty Percent: 26.69 5935 Meidan Income: Meidan Income Number: 770 Meidan Income Percent: 56 Vacant Housing Number: 43 Vacant Housing Percent: 7.54 Unemployed Number: 205 **Unemployed Percent:** 14.91 Name: PORT HURON HOTELS Address: 2021-2025 WATER STREET City,State,Zip: PORT HURON, MI 48060 **Recipient Name:** St. Clair County Brownfield Redevelopment Authority Grant Type: Assessment Property Number: 74-06-009-2001-029, 74-06-009-2001-030 Parcel size: 26.41 Latitude: 42.9888135 Longitude: -82.4478383 HCM Label: Address Matching-House Number Map Scale: Point of Reference: Entrance Point of a Facility or Station Highlights: Former Use: Previously was used as a marina Datum: North American Datum of 1983 Acres Property ID: 183861 IC Data Access: Start Date: Redev Completition Date: Completed Date: Acres Cleaned Up: Cleanup Funding: Cleanup Funding Source: Assessment Funding: Assessment Funding Source: Redevelopment Funding: Redev. Funding Source: Redev. Funding Entity Name: Redevelopment Start Date: Assessment Funding Entity: Cleanup Funding Entity: Grant Type: Hazardous & Petroleum Accomplishment Type: Accomplishment Count: Cooperative Agreement Number: 00E00406 Start Date: Ownership Entity: Private Completion Date: Current Owner: Did Owner Change: Ν Cleanup Required: N Video Available: Ν Photo Available: Υ Institutional Controls Required: Ν IC Category Proprietary Controls: -IC Cat. Info. Devices: -IC Cat. Gov. Controls: IC Cat. Enforcement Permit Tools: IC in place date:

Database(s)

EDR ID Number EPA ID Number

5.41
5.41

Database(s)

EDR ID Number EPA ID Number

PORT HURON HOTELS (Continued)

SVOCs cleaned up:	-
Unknown clean up:	-
Arsenic contaminant found:	-
Cadmium contaminant found:	-
Chromium contaminant found:	-
Copper contaminant found:	-
Iron contaminant found:	-
Mercury contaminant found:	-
Nickel contaminant found:	-
No contaminant found:	-
Pesticides contaminant found:	-
Selenium contaminant found:	-
SVOCs contaminant found:	-
Unknown contaminant found:	-
Future Use: Multistory	-
Media affected Bluiding Material:	-
Media affected indoor air:	-
Building material media cleaned up:	-
Indoor air media cleaned up:	-
Unknown media cleaned up:	-
Past Use: Multistory	-
Property Description:	Previously was used as a marina
Below Poverty Number:	367
Below Poverty Percent:	26.69
Meidan Income:	5935
Meidan Income Number:	770
Meidan Income Percent:	56
Vacant Housing Number:	43
Vacant Housing Percent:	7.54
Unemployed Number:	205
Unemployed Percent:	14.91
Name:	PORT HURON HOTELS
Address:	2021-2025 WATER STREET
City,State,Zip:	PORT HURON, MI 48060
Recipient Name:	St. Clair County Brownfield Redevelopment Authority
Grant Type:	Assessment
Property Number:	74-06-009-2001-029, 74-06-009-2001-030
Parcel size:	74 00 003 2001 023, 74 00 003 2001 030
	26.41
	26.41 42 9888135
Latitude:	42.9888135
Latitude: Longitude:	42.9888135 -82.4478383
Latitude: Longitude: HCM Label:	42.9888135
Latitude: Longitude: HCM Label: Map Scale:	42.9888135 -82.4478383 Address Matching-House Number -
Latitude: Longitude: HCM Label: Map Scale: Point of Reference:	42.9888135 -82.4478383 Address Matching-House Number - Entrance Point of a Facility or Station
Latitude: Longitude: HCM Label: Map Scale: Point of Reference: Highlights:	42.9888135 -82.4478383 Address Matching-House Number - Entrance Point of a Facility or Station Former Use: Previously was used as a marina
Latitude: Longitude: HCM Label: Map Scale: Point of Reference: Highlights: Datum:	42.9888135 -82.4478383 Address Matching-House Number - Entrance Point of a Facility or Station Former Use: Previously was used as a marina North American Datum of 1983
Latitude: Longitude: HCM Label: Map Scale: Point of Reference: Highlights: Datum: Acres Property ID:	42.9888135 -82.4478383 Address Matching-House Number - Entrance Point of a Facility or Station Former Use: Previously was used as a marina
Latitude: Longitude: HCM Label: Map Scale: Point of Reference: Highlights: Datum: Acres Property ID: IC Data Access:	42.9888135 -82.4478383 Address Matching-House Number - Entrance Point of a Facility or Station Former Use: Previously was used as a marina North American Datum of 1983
Latitude: Longitude: HCM Label: Map Scale: Point of Reference: Highlights: Datum: Acres Property ID: IC Data Access: Start Date:	42.9888135 -82.4478383 Address Matching-House Number - Entrance Point of a Facility or Station Former Use: Previously was used as a marina North American Datum of 1983 183861 -
Latitude: Longitude: HCM Label: Map Scale: Point of Reference: Highlights: Datum: Acres Property ID: IC Data Access: Start Date: Redev Completition Date:	42.9888135 -82.4478383 Address Matching-House Number - Entrance Point of a Facility or Station Former Use: Previously was used as a marina North American Datum of 1983 183861 -
Latitude: Longitude: HCM Label: Map Scale: Point of Reference: Highlights: Datum: Acres Property ID: IC Data Access: Start Date: Redev Completition Date: Completed Date:	42.9888135 -82.4478383 Address Matching-House Number - Entrance Point of a Facility or Station Former Use: Previously was used as a marina North American Datum of 1983 183861 -
Latitude: Longitude: HCM Label: Map Scale: Point of Reference: Highlights: Datum: Acres Property ID: IC Data Access: Start Date: Redev Completition Date: Completed Date: Acres Cleaned Up:	42.9888135 -82.4478383 Address Matching-House Number - Entrance Point of a Facility or Station Former Use: Previously was used as a marina North American Datum of 1983 183861 -
Latitude: Longitude: HCM Label: Map Scale: Point of Reference: Highlights: Datum: Acres Property ID: IC Data Access: Start Date: Redev Completition Date: Completed Date: Acres Cleaned Up: Cleanup Funding:	42.9888135 -82.4478383 Address Matching-House Number - Entrance Point of a Facility or Station Former Use: Previously was used as a marina North American Datum of 1983 183861 -
Latitude: Longitude: HCM Label: Map Scale: Point of Reference: Highlights: Datum: Acres Property ID: IC Data Access: Start Date: Redev Completition Date: Completed Date: Acres Cleaned Up: Cleanup Funding: Cleanup Funding Source:	42.9888135 -82.4478383 Address Matching-House Number - Entrance Point of a Facility or Station Former Use: Previously was used as a marina North American Datum of 1983 183861 -
Latitude: Longitude: HCM Label: Map Scale: Point of Reference: Highlights: Datum: Acres Property ID: IC Data Access: Start Date: Redev Completition Date: Completed Date: Acres Cleaned Up: Cleanup Funding: Cleanup Funding: Cleanup Funding:	42.9888135 -82.4478383 Address Matching-House Number - Entrance Point of a Facility or Station Former Use: Previously was used as a marina North American Datum of 1983 183861 - - - -
Latitude: Longitude: HCM Label: Map Scale: Point of Reference: Highlights: Datum: Acres Property ID: IC Data Access: Start Date: Redev Completition Date: Completed Date: Acres Cleaned Up: Cleanup Funding: Cleanup Funding Source:	42.9888135 -82.4478383 Address Matching-House Number - Entrance Point of a Facility or Station Former Use: Previously was used as a marina North American Datum of 1983 183861 - - - - - - - - - - - - - - - -

Y

Database(s)

EDR ID Number **EPA ID Number**

1018163991

PORT HURON HOTELS (Continued)

Redev. Funding Source: Redev. Funding Entity Name: Redevelopment Start Date: Assessment Funding Entity: Cleanup Funding Entity: Grant Type: Accomplishment Type: Accomplishment Count: Cooperative Agreement Number: Start Date: **Ownership Entity:** Completion Date: Current Owner: Did Owner Change: **Cleanup Required:** Ν Video Available: Ν Photo Available: Institutional Controls Required: Ν IC Category Proprietary Controls: IC Cat. Info. Devices: IC Cat. Gov. Controls: IC Cat. Enforcement Permit Tools: IC in place date: IC in place: Ν State/tribal program date: State/tribal program ID: State/tribal NFA date: Air cleaned: Asbestos found: Asbestos cleaned: Controled substance found: Controled substance cleaned: Drinking water affected: Drinking water cleaned: Groundwater affected: Groundwater cleaned: Lead contaminant found: Lead cleaned up: No media affected: Unknown media affected: Other cleaned up: Other metals found: Other metals cleaned: Other contaminants found: Other contams found description: PAHs found: PAHs cleaned up: PCBs found: PCBs cleaned up: Petro products found: Petro products cleaned: Sediments found: Sediments cleaned: Soil affected: Soil cleaned up: Surface water cleaned: VOCs found:

US EPA - Brownfields Assessment Cooperative Agreement Hazardous & Petroleum Supplemental Assessment Υ 00E00406 7/1/2014 Private 7/9/2014 Ν

TC6947026.2s Page 259

Database(s)

EDR ID Number EPA ID Number

OR	T HURON HOTELS (Continued)	
	VOCs cleaned:	-
	Cleanup other description:	-
	Num. of cleanup and re-dev. jobs:	-
	Past use greenspace acreage:	-
	Past use residential acreage:	-
	Surface Water:	-
	Past use commercial acreage:	26.41
	Past use industrial acreage:	-
	Future use greenspace acreage:	-
	Future use residential acreage:	-
	Future use commercial acreage:	26.41
	Future use industrial acreage:	-
	Superfund Fed. landowner flag:	-
	Arsenic cleaned up:	-
	Cadmium cleaned up:	-
	Chromium cleaned up:	-
	Copper cleaned up:	-
	Iron cleaned up:	-
	mercury cleaned up:	-
	Nickel Cleaned Up:	-
	No clean up:	-
	Pesticides cleaned up:	-
	Selenium cleaned up:	-
	SVOCs cleaned up:	-
	Unknown clean up:	-
	Arsenic contaminant found:	-
	Cadmium contaminant found:	-
	Chromium contaminant found:	-
	Copper contaminant found:	-
	Iron contaminant found:	-
	Mercury contaminant found:	-
	Nickel contaminant found:	-
	No contaminant found:	-
	Pesticides contaminant found:	-
	Selenium contaminant found:	-
	SVOCs contaminant found:	-
	Unknown contaminant found:	-
	Future Use: Multistory	-
	Media affected Bluiding Material:	-
	Media affected indoor air:	-
	Building material media cleaned up:	-
	Indoor air media cleaned up:	-
	Unknown media cleaned up:	-
	Past Use: Multistory	
	Property Description:	Previously was used as a marina
	Below Poverty Number:	367
	Below Poverty Percent:	26.69
	Meidan Income:	5935
	Meidan Income Number:	770
	Meidan Income Percent:	56
	Vacant Housing Number:	43
	Vacant Housing Percent:	7.54
	Unemployed Number:	205
	Unemployed Percent:	14.91
	Nama	
	Name:	PORT HURON HOTELS
	Address:	2021-2025 WATER STREET

MAP FINDINGS

EDR ID Number Database(s) EPA ID Number

PORT HURON HOTELS (Continued)

City,State,Zip: PORT HURON, MI 48060 St. Clair County Brownfield Redevelopment Authority Recipient Name: Grant Type: Assessment Property Number: 74-06-009-2001-029, 74-06-009-2001-030 Parcel size: 26.41 42.9888135 Latitude: Longitude: -82.4478383 HCM Label: Address Matching-House Number Map Scale: Point of Reference: Entrance Point of a Facility or Station Highlights: Former Use: Previously was used as a marina North American Datum of 1983 Datum: Acres Property ID: 183861 IC Data Access: Start Date: Redev Completition Date: -Completed Date: Acres Cleaned Up: **Cleanup Funding:** Cleanup Funding Source: Assessment Funding: Assessment Funding Source: Redevelopment Funding: Redev. Funding Source: Redev. Funding Entity Name: Redevelopment Start Date: Assessment Funding Entity: Cleanup Funding Entity: Grant Type: Hazardous & Petroleum Accomplishment Type: Accomplishment Count: Cooperative Agreement Number: 00E00406 Start Date: **Ownership Entity:** Private Completion Date: Current Owner: Did Owner Change: Ν Cleanup Required: Ν Video Available: Ν Photo Available: Υ Institutional Controls Required: Ν IC Category Proprietary Controls: -IC Cat. Info. Devices: . IC Cat. Gov. Controls: IC Cat. Enforcement Permit Tools: IC in place date: IC in place: Ν State/tribal program date: State/tribal program ID: State/tribal NFA date: Air cleaned: Asbestos found: Asbestos cleaned: Controled substance found: Controled substance cleaned: Drinking water affected: Drinking water cleaned:

1018163991

MAP FINDINGS

Database(s)

EDR ID Number EPA ID Number

THORON HOTELS (Continued)	
Groundwater affected:	-
Groundwater cleaned:	-
Lead contaminant found:	-
Lead cleaned up:	-
No media affected:	-
Unknown media affected:	-
Other cleaned up:	-
Other metals found:	-
Other metals cleaned:	-
Other contaminants found:	-
Other contams found description:	-
PAHs found:	-
PAHs cleaned up:	-
PCBs found:	-
PCBs cleaned up:	-
Petro products found:	-
Petro products cleaned: Sediments found:	-
Sediments iound. Sediments cleaned:	-
Soil affected:	-
Soil cleaned up:	
Surface water cleaned:	_
VOCs found:	-
VOCs cleaned:	-
Cleanup other description:	-
Num. of cleanup and re-dev. jobs:	_
Past use greenspace acreage:	-
Past use residential acreage:	-
•	
Surface Water:	-
	- 26.41
Surface Water: Past use commercial acreage: Past use industrial acreage:	- 26.41 -
Past use commercial acreage: Past use industrial acreage:	- 26.41 - -
Past use commercial acreage:	- 26.41 - -
Past use commercial acreage: Past use industrial acreage: Future use greenspace acreage:	- 26.41 - - 26.41
Past use commercial acreage: Past use industrial acreage: Future use greenspace acreage: Future use residential acreage:	-
Past use commercial acreage: Past use industrial acreage: Future use greenspace acreage: Future use residential acreage: Future use commercial acreage:	-
Past use commercial acreage: Past use industrial acreage: Future use greenspace acreage: Future use residential acreage: Future use commercial acreage: Future use industrial acreage:	-
Past use commercial acreage: Past use industrial acreage: Future use greenspace acreage: Future use residential acreage: Future use commercial acreage: Future use industrial acreage: Superfund Fed. landowner flag:	-
Past use commercial acreage: Past use industrial acreage: Future use greenspace acreage: Future use residential acreage: Future use commercial acreage: Future use industrial acreage: Superfund Fed. landowner flag: Arsenic cleaned up: Cadmium cleaned up: Chromium cleaned up:	-
Past use commercial acreage: Past use industrial acreage: Future use greenspace acreage: Future use residential acreage: Future use commercial acreage: Future use industrial acreage: Superfund Fed. landowner flag: Arsenic cleaned up: Cadmium cleaned up: Chromium cleaned up: Copper cleaned up:	-
Past use commercial acreage: Past use industrial acreage: Future use greenspace acreage: Future use residential acreage: Future use commercial acreage: Future use industrial acreage: Superfund Fed. landowner flag: Arsenic cleaned up: Cadmium cleaned up: Chromium cleaned up: Copper cleaned up: Iron cleaned up:	-
Past use commercial acreage: Past use industrial acreage: Future use greenspace acreage: Future use residential acreage: Future use commercial acreage: Future use industrial acreage: Superfund Fed. landowner flag: Arsenic cleaned up: Cadmium cleaned up: Chromium cleaned up: Copper cleaned up: Iron cleaned up: mercury cleaned up:	-
Past use commercial acreage: Past use industrial acreage: Future use greenspace acreage: Future use residential acreage: Future use commercial acreage: Future use industrial acreage: Superfund Fed. landowner flag: Arsenic cleaned up: Cadmium cleaned up: Chromium cleaned up: Copper cleaned up: Iron cleaned up: mercury cleaned up: Nickel Cleaned Up:	-
Past use commercial acreage: Past use industrial acreage: Future use greenspace acreage: Future use residential acreage: Future use commercial acreage: Future use industrial acreage: Superfund Fed. landowner flag: Arsenic cleaned up: Cadmium cleaned up: Cadmium cleaned up: Copper cleaned up: Iron cleaned up: Iron cleaned up: Mickel Cleaned Up: No clean up:	-
Past use commercial acreage: Past use industrial acreage: Future use greenspace acreage: Future use residential acreage: Future use commercial acreage: Future use industrial acreage: Superfund Fed. landowner flag: Arsenic cleaned up: Cadmium cleaned up: Cadmium cleaned up: Chromium cleaned up: Copper cleaned up: Iron cleaned up: Mickel Cleaned Up: No clean up: Pesticides cleaned up:	-
Past use commercial acreage: Past use industrial acreage: Future use greenspace acreage: Future use residential acreage: Future use commercial acreage: Future use industrial acreage: Superfund Fed. landowner flag: Arsenic cleaned up: Cadmium cleaned up: Cadmium cleaned up: Copper cleaned up: Copper cleaned up: Iron cleaned up: Mickel Cleaned Up: No clean up: Pesticides cleaned up: Selenium cleaned up:	-
Past use commercial acreage: Past use industrial acreage: Future use greenspace acreage: Future use residential acreage: Future use commercial acreage: Future use industrial acreage: Superfund Fed. landowner flag: Arsenic cleaned up: Cadmium cleaned up: Cadmium cleaned up: Copper cleaned up: Copper cleaned up: Iron cleaned up: Nickel Cleaned up: Nickel Cleaned Up: No clean up: Pesticides cleaned up: Selenium cleaned up:	-
Past use commercial acreage: Past use industrial acreage: Future use greenspace acreage: Future use residential acreage: Future use commercial acreage: Future use industrial acreage: Superfund Fed. landowner flag: Arsenic cleaned up: Cadmium cleaned up: Cadmium cleaned up: Copper cleaned up: Copper cleaned up: Iron cleaned up: Nickel Cleaned up: Nickel Cleaned Up: No clean up: Pesticides cleaned up: Selenium cleaned up: SVOCs cleaned up: Unknown clean up:	-
Past use commercial acreage: Past use industrial acreage: Future use greenspace acreage: Future use residential acreage: Future use commercial acreage: Future use industrial acreage: Superfund Fed. landowner flag: Arsenic cleaned up: Cadmium cleaned up: Cadmium cleaned up: Chromium cleaned up: Copper cleaned up: Copper cleaned up: Iron cleaned up: Nickel Cleaned up: Nickel Cleaned Up: No clean up: Pesticides cleaned up: Selenium cleaned up: SVOCs cleaned up: Unknown clean up: Arsenic contaminant found:	-
Past use commercial acreage: Past use industrial acreage: Future use greenspace acreage: Future use residential acreage: Future use commercial acreage: Future use industrial acreage: Superfund Fed. landowner flag: Arsenic cleaned up: Cadmium cleaned up: Cadmium cleaned up: Chromium cleaned up: Copper cleaned up: Copper cleaned up: Iron cleaned up: Nickel Cleaned Up: No clean up: Pesticides cleaned up: Selenium cleaned up: SVOCs cleaned up: Unknown clean up: Arsenic contaminant found: Cadmium contaminant found:	-
Past use commercial acreage: Past use industrial acreage: Future use greenspace acreage: Future use residential acreage: Future use commercial acreage: Future use industrial acreage: Superfund Fed. landowner flag: Arsenic cleaned up: Cadmium cleaned up: Cadmium cleaned up: Copper cleaned up: Copper cleaned up: Copper cleaned up: Iron cleaned up: Nickel Cleaned up: Nickel Cleaned Up: No clean up: Pesticides cleaned up: Selenium cleaned up: SVOCs cleaned up: Unknown clean up: Arsenic contaminant found: Cadmium contaminant found:	-
Past use commercial acreage: Past use industrial acreage: Future use greenspace acreage: Future use residential acreage: Future use commercial acreage: Future use industrial acreage: Superfund Fed. landowner flag: Arsenic cleaned up: Cadmium cleaned up: Cadmium cleaned up: Chromium cleaned up: Copper cleaned up: Copper cleaned up: Iron cleaned up: Nickel Cleaned up: Nickel Cleaned Up: No clean up: Pesticides cleaned up: Selenium cleaned up: SVOCs cleaned up: Unknown clean up: Arsenic contaminant found: Cadmium contaminant found: Chromium contaminant found: Copper contaminant found:	-
Past use commercial acreage: Past use industrial acreage: Future use greenspace acreage: Future use residential acreage: Future use commercial acreage: Future use industrial acreage: Superfund Fed. landowner flag: Arsenic cleaned up: Cadmium cleaned up: Cadmium cleaned up: Copper cleaned up: Copper cleaned up: Iron cleaned up: Nickel Cleaned up: Nickel Cleaned Up: No clean up: Pesticides cleaned up: Selenium cleaned up: SVOCs cleaned up: Unknown clean up: Arsenic contaminant found: Cadmium contaminant found: Chromium contaminant found: Copper contaminant found: Iron contaminant found:	-
Past use commercial acreage: Past use industrial acreage: Future use greenspace acreage: Future use residential acreage: Future use commercial acreage: Future use industrial acreage: Superfund Fed. landowner flag: Arsenic cleaned up: Cadmium cleaned up: Cadmium cleaned up: Chromium cleaned up: Copper cleaned up: Copper cleaned up: Iron cleaned up: Nickel Cleaned up: Nickel Cleaned Up: No clean up: Pesticides cleaned up: Selenium cleaned up: SVOCs cleaned up: Unknown clean up: Arsenic contaminant found: Cadmium contaminant found: Copper contaminant found: Iron contaminant found: Mercury contaminant found:	-
Past use commercial acreage: Past use industrial acreage: Future use greenspace acreage: Future use residential acreage: Future use commercial acreage: Future use industrial acreage: Superfund Fed. landowner flag: Arsenic cleaned up: Cadmium cleaned up: Cadmium cleaned up: Chromium cleaned up: Copper cleaned up: Iron cleaned up: Iron cleaned up: Nickel Cleaned Up: No clean up: Pesticides cleaned up: SVOCs cleaned up: SVOCs cleaned up: Unknown clean up: Arsenic contaminant found: Cadmium contaminant found: Copper contaminant found: Iron contaminant found: Mercury contaminant found: Nickel contaminant found:	-
Past use commercial acreage: Past use industrial acreage: Future use greenspace acreage: Future use residential acreage: Future use commercial acreage: Future use industrial acreage: Superfund Fed. landowner flag: Arsenic cleaned up: Cadmium cleaned up: Cadmium cleaned up: Chromium cleaned up: Copper cleaned up: Copper cleaned up: Iron cleaned up: Nickel Cleaned up: Nickel Cleaned Up: No clean up: Pesticides cleaned up: Selenium cleaned up: SVOCs cleaned up: Unknown clean up: Arsenic contaminant found: Cadmium contaminant found: Copper contaminant found: Iron contaminant found: Mercury contaminant found:	-

1018163991

	PORT HURON HOTELS (Continued)			1018163991
	Selenium contaminant found:	-		
	SVOCs contaminant found:	-		
	Unknown contaminant found:	-		
	Future Use: Multistory	-		
	Media affected Bluiding Material:	-		
	Media affected indoor air:	-		
	Building material media cleaned up:	-		
	Indoor air media cleaned up:	-		
	Unknown media cleaned up:	-		
	Past Use: Multistory	-		
	Property Description:	Previously was used as a marina		
	Below Poverty Number:	367		
	Below Poverty Percent:	26.69		
	Meidan Income:	5935		
	Meidan Income Number:	770		
	Meidan Income Percent:	56		
	Vacant Housing Number:	43		
	Vacant Housing Percent:	7.54		
	Unemployed Number:	205		
	Unemployed Percent:	14.91		
82 South	E B EDDY PAPER INC 1700 WASHINGTON AVE		MI DEL PART 201 MI NPDES	S107698189 N/A
1/2-1 0.511 mi. 2699 ft.	PORT HURON, MI 48060			
2099 11.				
Relative:	DEL_PART201:			
Lower	Facility ID: 74000064 Status: Delisted - no longer n	neets criteria specified in rules		
Actual: 598 ft.	Status. Delisted - no longer n	leets chiena specilieu in fules		
	MI NPDES:			
	Name:	E B EDDY PAPER INC		
	Address:	1700 WASHINGTON AVE		
	City,State,Zip:	PORT HURON, MI 48060		
	Permit Number:	MI0002160		
	Permitee PO Box:	Y		
	Permitee Email:	Not reported		
	Issue Date:	05/20/2016		
	Effective Date: Expiration Date:	11/01/2016 10/01/2021		
	Permittee Name:			
	Permittee Address:	E. B. Eddy Paper, Incorporated 1700 Washington Avenue		
	Permittee Address.	Not reported		
	Permittee City,St,Zip:	Port Huron, MI 48061		
	Permit Type:	NPDES Individual Permit		
	Facility Name 2:	Not reported		
	Facility Name 3:	Domtar Corporation		
	Facility Name 4:	Not reported		
	Designed Name:	E B Eddy Paper Inc		
	Latitude:	42.9877		
	Lat Direction:	Ν		
	Lat Type Code:	LAT		
	Longitude:	-82.4397		
	Lon Direction:	W		
	Lon Type Code:	LON		
	Hydrologic Unit Code:	4090001		

Database(s)

EDR ID Number EPA ID Number

MAP FINDINGS

Database(s)

EDR ID Number EPA ID Number

E B EDDY PAPER INC (Continued)

Permit Status:ExtendedCOC Permit Category:Industrial/CommercialDEQ District Email:WarrenDEQ Permit Compliance Manager:Ryan SchwarbDEQ Permit Compliance Manager Email:schwarbr@michigan.gov

S107698189

Count: 26 records.

ORPHAN SUMMARY

City	EDR ID	Site Name	Site Address	Zip	Database(s)
PORT HURON	S123824817		10TH ST SPEEDY Q GAS STATION		MI CDL
PORT HURON	S127775131		10TH ST		MICDL
PORT HURON	S127775129		10TH ST		MICDL
PORT HURON	S125917135		10TH ST WELLS ST	48060	MICDL
PORT HURON	S125917134		10TH ST LAPEER AVE	48060	MICDL
PORT HURON	S128066022		10TH ST	48060	MICDL
PORT HURON	S127771239		10TH ST OAK	48060	MICDL
PORT HURON	S127775130		10TH ST OAK STREET	48060	MICDL
PORT HURON	S125337967		10TH ST BANCROFT	48060	MICDL
PORT HURON	S123824845		11TH ST VARNEY	48060	MICDL
PORT HURON	S125337959		12TH ST LAPEER		MICDL
PORT HURON	S123824891		13TH ST UNION ST		MICDL
PORT HURON	1027061183	MICHIGAN DEPT TRANSPORTATION BLUE	ACCESS I-94 EB VIA MDOT RAMP	48060	FINDS
PORT HURON	1027098624	MICHIGAN DEPT TRANSPORTATION BLUE	ACCESS I-94 EB VIA MDOT RAMP	48060	RCRA-VSQG
PORT HURON	S128065059	MICHIGAN DEPT TRANSPORTATION BLUE	ACCESS I-94 EB VIA MDOT RAMP	48060	MIWDS
PORT HURON	1026925533	MICHIGAN DEPT TRANSPORTATION BLUE	ACCESS I-94 EB VIA MDOT RAMP	48060	ECHO
PORT HURON	S125919030		CHESTNUT ST 13TH	48060	MICDL
PORT HURON	S125919057		COURT ST 13TH ST	48060	MICDL
PORT HURON	S125337966		DIVISION ST 10TH	48060	MICDL
PORT HURON	S125337961		MILLER ST 12TH	48060	MICDL
PORT HURON	S123825819		PINE ST 12TH ST		MICDL
PORT HURON	S125919637		RIVERVIEW ST PINE GROVE	48060	MICDL
PORT HURON	S123825978		SEDGWICK ST 10TH AVENUE	48060	MICDL
PORT HURON	S125337975		UNION ST 11TH	48060	MICDL
PORT HURON	S123826136		WHITE ST 12TH ST		MICDL
PORT HURON	S125920050		WHITE ST 13TH	48060	MI CDL

To maintain currency of the following federal and state databases, EDR contacts the appropriate governmental agency on a monthly or quarterly basis, as required.

Number of Days to Update: Provides confirmation that EDR is reporting records that have been updated within 90 days from the date the government agency made the information available to the public.

STANDARD ENVIRONMENTAL RECORDS

Lists of Federal NPL (Superfund) sites

NPL: National Priority List

National Priorities List (Superfund). The NPL is a subset of CERCLIS and identifies over 1,200 sites for priority cleanup under the Superfund Program. NPL sites may encompass relatively large areas. As such, EDR provides polygon coverage for over 1,000 NPL site boundaries produced by EPA's Environmental Photographic Interpretation Center (EPIC) and regional EPA offices.

Date of Government Version: 01/25/2022 Date Data Arrived at EDR: 02/03/2022 Date Made Active in Reports: 02/22/2022 Number of Days to Update: 19 Source: EPA Telephone: N/A Last EDR Contact: 04/01/2022 Next Scheduled EDR Contact: 07/11/2022 Data Release Frequency: Quarterly

NPL Site Boundaries

Sources:

EPA's Environmental Photographic Interpretation Center (EPIC) Telephone: 202-564-7333

EPA Region 1 Telephone 617-918-1143

EPA Region 3 Telephone 215-814-5418

EPA Region 4 Telephone 404-562-8033

EPA Region 5 Telephone 312-886-6686

EPA Region 10 Telephone 206-553-8665 EPA Region 6 Telephone: 214-655-6659

EPA Region 7 Telephone: 913-551-7247

EPA Region 8 Telephone: 303-312-6774

EPA Region 9 Telephone: 415-947-4246

Proposed NPL: Proposed National Priority List Sites

A site that has been proposed for listing on the National Priorities List through the issuance of a proposed rule in the Federal Register. EPA then accepts public comments on the site, responds to the comments, and places on the NPL those sites that continue to meet the requirements for listing.

Date of Government Version: 01/25/2022 Date Data Arrived at EDR: 02/03/2022 Date Made Active in Reports: 02/22/2022 Number of Days to Update: 19 Source: EPA Telephone: N/A Last EDR Contact: 04/01/2022 Next Scheduled EDR Contact: 07/11/2022 Data Release Frequency: Quarterly

NPL LIENS: Federal Superfund Liens

Federal Superfund Liens. Under the authority granted the USEPA by CERCLA of 1980, the USEPA has the authority to file liens against real property in order to recover remedial action expenditures or when the property owner received notification of potential liability. USEPA compiles a listing of filed notices of Superfund Liens.

Date of Government Version: 10/15/1991 Date Data Arrived at EDR: 02/02/1994 Date Made Active in Reports: 03/30/1994 Number of Days to Update: 56 Source: EPA Telephone: 202-564-4267 Last EDR Contact: 08/15/2011 Next Scheduled EDR Contact: 11/28/2011 Data Release Frequency: No Update Planned

Lists of Federal Delisted NPL sites

Delisted NPL: National Priority List Deletions

The National Oil and Hazardous Substances Pollution Contingency Plan (NCP) establishes the criteria that the EPA uses to delete sites from the NPL. In accordance with 40 CFR 300.425.(e), sites may be deleted from the NPL where no further response is appropriate.

Date of Government Version: 01/25/2022 Date Data Arrived at EDR: 02/03/2022 Date Made Active in Reports: 02/22/2022 Number of Days to Update: 19 Source: EPA Telephone: N/A Last EDR Contact: 04/01/2022 Next Scheduled EDR Contact: 07/11/2022 Data Release Frequency: Quarterly

Lists of Federal sites subject to CERCLA removals and CERCLA orders

FEDERAL FACILITY: Federal Facility Site Information listing

A listing of National Priority List (NPL) and Base Realignment and Closure (BRAC) sites found in the Comprehensive Environmental Response, Compensation and Liability Information System (CERCLIS) Database where EPA Federal Facilities Restoration and Reuse Office is involved in cleanup activities.

Date of Government Version: 05/25/2021 Date Data Arrived at EDR: 06/24/2021 Date Made Active in Reports: 09/20/2021 Number of Days to Update: 88 Source: Environmental Protection Agency Telephone: 703-603-8704 Last EDR Contact: 04/01/2022 Next Scheduled EDR Contact: 07/11/2022 Data Release Frequency: Varies

SEMS: Superfund Enterprise Management System

SEMS (Superfund Enterprise Management System) tracks hazardous waste sites, potentially hazardous waste sites, and remedial activities performed in support of EPA's Superfund Program across the United States. The list was formerly know as CERCLIS, renamed to SEMS by the EPA in 2015. The list contains data on potentially hazardous waste sites that have been reported to the USEPA by states, municipalities, private companies and private persons, pursuant to Section 103 of the Comprehensive Environmental Response, Compensation, and Liability Act (CERCLA). This dataset also contains sites which are either proposed to or on the National Priorities List (NPL) and the sites which are in the screening and assessment phase for possible inclusion on the NPL.

Date of Government Version: 01/25/2022 Date Data Arrived at EDR: 02/03/2022 Date Made Active in Reports: 02/22/2022 Number of Days to Update: 19 Source: EPA Telephone: 800-424-9346 Last EDR Contact: 04/01/2022 Next Scheduled EDR Contact: 07/25/2022 Data Release Frequency: Quarterly

Lists of Federal CERCLA sites with NFRAP

SEMS-ARCHIVE: Superfund Enterprise Management System Archive

SEMS-ARCHIVE (Superfund Enterprise Management System Archive) tracks sites that have no further interest under the Federal Superfund Program based on available information. The list was formerly known as the CERCLIS-NFRAP, renamed to SEMS ARCHIVE by the EPA in 2015. EPA may perform a minimal level of assessment work at a site while it is archived if site conditions change and/or new information becomes available. Archived sites have been removed and archived from the inventory of SEMS sites. Archived status indicates that, to the best of EPA's knowledge, assessment at a site has been completed and that EPA has determined no further steps will be taken to list the site on the National Priorities List (NPL), unless information indicates this decision was not appropriate or other considerations require a recommendation for listing at a later time. The decision does not necessarily mean that there is no hazard associated with a given site; it only means that. based upon available information, the location is not judged to be potential NPL site.

Date of Government Version: 01/25/2022 Date Data Arrived at EDR: 02/03/2022 Date Made Active in Reports: 02/22/2022 Number of Days to Update: 19 Source: EPA Telephone: 800-424-9346 Last EDR Contact: 04/01/2022 Next Scheduled EDR Contact: 07/25/2022 Data Release Frequency: Quarterly

Lists of Federal RCRA facilities undergoing Corrective Action

CORRACTS: Corrective Action Report

CORRACTS identifies hazardous waste handlers with RCRA corrective action activity.

Date of Government Version: 02/28/2022	Source: EPA
Date Data Arrived at EDR: 03/02/2022	Telephone: 800-424-9346
Date Made Active in Reports: 03/17/2022	Last EDR Contact: 04/06/2022
Number of Days to Update: 15	Next Scheduled EDR Contact: 07/04/2022
	Data Release Frequency: Quarterly

Lists of Federal RCRA TSD facilities

RCRA-TSDF: RCRA - Treatment, Storage and Disposal

RCRAInfo is EPA's comprehensive information system, providing access to data supporting the Resource Conservation and Recovery Act (RCRA) of 1976 and the Hazardous and Solid Waste Amendments (HSWA) of 1984. The database includes selective information on sites which generate, transport, store, treat and/or dispose of hazardous waste as defined by the Resource Conservation and Recovery Act (RCRA). Transporters are individuals or entities that move hazardous waste from the generator offsite to a facility that can recycle, treat, store, or dispose of the waste. TSDFs treat, store, or dispose of the waste.

Date of Government Version: 02/28/2022 Date Data Arrived at EDR: 03/02/2022 Date Made Active in Reports: 03/17/2022 Number of Days to Update: 15 Source: Environmental Protection Agency Telephone: 312-886-6186 Last EDR Contact: 04/06/2022 Next Scheduled EDR Contact: 07/04/2022 Data Release Frequency: Quarterly

Lists of Federal RCRA generators

RCRA-LQG: RCRA - Large Quantity Generators

RCRAInfo is EPA's comprehensive information system, providing access to data supporting the Resource Conservation and Recovery Act (RCRA) of 1976 and the Hazardous and Solid Waste Amendments (HSWA) of 1984. The database includes selective information on sites which generate, transport, store, treat and/or dispose of hazardous waste as defined by the Resource Conservation and Recovery Act (RCRA). Large quantity generators (LQGs) generate over 1,000 kilograms (kg) of hazardous waste, or over 1 kg of acutely hazardous waste per month.

Date of Government Version: 02/28/2022 Date Data Arrived at EDR: 03/02/2022 Date Made Active in Reports: 03/17/2022 Number of Days to Update: 15 Source: Environmental Protection Agency Telephone: 312-886-6186 Last EDR Contact: 04/06/2022 Next Scheduled EDR Contact: 07/04/2022 Data Release Frequency: Quarterly

RCRA-SQG: RCRA - Small Quantity Generators

RCRAInfo is EPA's comprehensive information system, providing access to data supporting the Resource Conservation and Recovery Act (RCRA) of 1976 and the Hazardous and Solid Waste Amendments (HSWA) of 1984. The database includes selective information on sites which generate, transport, store, treat and/or dispose of hazardous waste as defined by the Resource Conservation and Recovery Act (RCRA). Small quantity generators (SQGs) generate between 100 kg and 1,000 kg of hazardous waste per month.

Date of Government Version: 02/28/2022 Date Data Arrived at EDR: 03/02/2022 Date Made Active in Reports: 03/17/2022 Number of Days to Update: 15 Source: Environmental Protection Agency Telephone: 312-886-6186 Last EDR Contact: 04/06/2022 Next Scheduled EDR Contact: 07/04/2022 Data Release Frequency: Quarterly

RCRA-VSQG: RCRA - Very Small Quantity Generators (Formerly Conditionally Exempt Small Quantity Generators) RCRAInfo is EPA's comprehensive information system, providing access to data supporting the Resource Conservation and Recovery Act (RCRA) of 1976 and the Hazardous and Solid Waste Amendments (HSWA) of 1984. The database includes selective information on sites which generate, transport, store, treat and/or dispose of hazardous waste as defined by the Resource Conservation and Recovery Act (RCRA). Very small quantity generators (VSQGs) generate less than 100 kg of hazardous waste, or less than 1 kg of acutely hazardous waste per month.

Date of Government Version: 02/28/2022 Date Data Arrived at EDR: 03/02/2022 Date Made Active in Reports: 03/17/2022 Number of Days to Update: 15 Source: Environmental Protection Agency Telephone: 312-886-6186 Last EDR Contact: 04/06/2022 Next Scheduled EDR Contact: 07/04/2022 Data Release Frequency: Quarterly

Federal institutional controls / engineering controls registries

LUCIS: Land Use Control Information System

LUCIS contains records of land use control information pertaining to the former Navy Base Realignment and Closure properties.

Source: Department of the Navy Telephone: 843-820-7326 Last EDR Contact: 02/07/2022 Next Scheduled EDR Contact: 05/23/2022 Data Release Frequency: Varies

US ENG CONTROLS: Engineering Controls Sites List

A listing of sites with engineering controls in place. Engineering controls include various forms of caps, building foundations, liners, and treatment methods to create pathway elimination for regulated substances to enter environmental media or effect human health.

Date of Government Version: 11/19/2021	Source: Environmental Protection Agency
Date Data Arrived at EDR: 11/19/2021	Telephone: 703-603-0695
Date Made Active in Reports: 02/14/2022	Last EDR Contact: 02/23/2022
Number of Days to Update: 87	Next Scheduled EDR Contact: 06/06/2022
	Data Release Frequency: Varies

US INST CONTROLS: Institutional Controls Sites List

A listing of sites with institutional controls in place. Institutional controls include administrative measures, such as groundwater use restrictions, construction restrictions, property use restrictions, and post remediation care requirements intended to prevent exposure to contaminants remaining on site. Deed restrictions are generally required as part of the institutional controls.

Date of Government Version: 11/19/2021 Date Data Arrived at EDR: 11/19/2021 Date Made Active in Reports: 02/14/2022 Number of Days to Update: 87 Source: Environmental Protection Agency Telephone: 703-603-0695 Last EDR Contact: 02/23/2022 Next Scheduled EDR Contact: 06/06/2022 Data Release Frequency: Varies

Federal ERNS list

ERNS: Emergency Response Notification System

Emergency Response Notification System. ERNS records and stores information on reported releases of oil and hazardous substances.

Date of Government Version: 12/31/2021 Date Data Arrived at EDR: 03/01/2022 Date Made Active in Reports: 03/10/2022 Number of Days to Update: 9 Source: National Response Center, United States Coast Guard Telephone: 202-267-2180 Last EDR Contact: 03/22/2022 Next Scheduled EDR Contact: 07/04/2022 Data Release Frequency: Quarterly

Lists of state- and tribal hazardous waste facilities

SHWS: This state does not maintain a SHWS list. See the Federal CERCLIS list and Federal NPL list. This state does not maintain a SHWS list. See the Federal CERCLIS list and Federal NPL list.

Date of Government Version: N/ASource: Department of Environment, Great Lakes, and EnergyDate Data Arrived at EDR: 10/31/2013Telephone: 517-284-5103Date Made Active in Reports: 11/20/2013Last EDR Contact: 04/14/2022Number of Days to Update: 20Next Scheduled EDR Contact: 08/01/2022Data Release Frequency: No Update Planned

Lists of state and tribal landfills and solid waste disposal facilities

SWF/LF: Solid Waste Facilities Database

Solid Waste Facilities/Landfill Sites. SWF/LF type records typically contain an inventory of solid waste disposal facilities or landfills in a particular state. Depending on the state, these may be active or inactive facilities or open dumps that failed to meet RCRA Subtitle D Section 4004 criteria for solid waste landfills or disposal sites.

Date of Government Version: 12/16/2021 Date Data Arrived at EDR: 12/16/2021 Date Made Active in Reports: 03/14/2022 Number of Days to Update: 88 Source: Department of Environment, Great Lakes, and Energy Telephone: 517-335-4035 Last EDR Contact: 03/21/2022 Next Scheduled EDR Contact: 07/04/2022 Data Release Frequency: Semi-Annually

Lists of state and tribal leaking storage tanks

LUST: Leaking Underground Storage Tank Sites

Leaking Underground Storage Tank Incident Reports. LUST records contain an inventory of reported leaking underground storage tank incidents. Not all states maintain these records, and the information stored varies by state.

Date of Government Version: 11/08/2021	Source: Department of Environment, Great Lakes, and Energy
Date Data Arrived at EDR: 11/11/2021	Telephone: 517-373-9837
Date Made Active in Reports: 01/28/2022	Last EDR Contact: 02/07/2022
Number of Days to Update: 78	Next Scheduled EDR Contact: 05/23/2022
	Data Release Frequency: Annually

INDIAN LUST R7: Leaking Underground Storage Tanks on Indian Land LUSTs on Indian land in Iowa, Kansas, and Nebraska

Date of Government Version: 10/12/2021	Source: EPA Region 7
Date Data Arrived at EDR: 11/15/2021	Telephone: 913-551-7003
Date Made Active in Reports: 02/08/2022	Last EDR Contact: 01/18/2022
Number of Days to Update: 85	Next Scheduled EDR Contact: 05/02/2022
	Data Release Frequency: Varies

INDIAN LUST R8: Leaking Underground Storage Tanks on Indian Land LUSTs on Indian land in Colorado, Montana, North Dakota, South Dakota, Utah and Wyoming.

Date of Government Version: 10/12/2021 Date Data Arrived at EDR: 11/15/2021 Date Made Active in Reports: 02/08/2022 Number of Days to Update: 85	Source: EPA Region 8 Telephone: 303-312-6271 Last EDR Contact: 01/18/2022 Next Scheduled EDR Contact: 05/02/2022 Data Release Frequency: Varies
INDIAN LUST R9: Leaking Underground Storage T LUSTs on Indian land in Arizona, California, N	
Date of Government Version: 10/12/2021 Date Data Arrived at EDR: 11/15/2021 Date Made Active in Reports: 02/08/2022 Number of Days to Update: 85	Source: Environmental Protection Agency Telephone: 415-972-3372 Last EDR Contact: 01/18/2022 Next Scheduled EDR Contact: 05/02/2022 Data Release Frequency: Varies
INDIAN LUST R10: Leaking Underground Storage LUSTs on Indian land in Alaska, Idaho, Orego	
Date of Government Version: 10/12/2021 Date Data Arrived at EDR: 11/15/2021 Date Made Active in Reports: 02/08/2022 Number of Days to Update: 85	Source: EPA Region 10 Telephone: 206-553-2857 Last EDR Contact: 01/18/2022 Next Scheduled EDR Contact: 05/02/2022 Data Release Frequency: Varies
INDIAN LUST R5: Leaking Underground Storage Takes Leaking underground storage tanks located on	anks on Indian Land I Indian Land in Michigan, Minnesota and Wisconsin.
Date of Government Version: 10/12/2021 Date Data Arrived at EDR: 11/15/2021 Date Made Active in Reports: 02/08/2022 Number of Days to Update: 85	Source: EPA, Region 5 Telephone: 312-886-7439 Last EDR Contact: 01/18/2022 Next Scheduled EDR Contact: 05/02/2022 Data Release Frequency: Varies
INDIAN LUST R6: Leaking Underground Storage T LUSTs on Indian land in New Mexico and Okla	
Date of Government Version: 10/12/2021 Date Data Arrived at EDR: 11/15/2021 Date Made Active in Reports: 02/08/2022 Number of Days to Update: 85	Source: EPA Region 6 Telephone: 214-665-6597 Last EDR Contact: 01/18/2022 Next Scheduled EDR Contact: 05/02/2022 Data Release Frequency: Varies
INDIAN LUST R1: Leaking Underground Storage T A listing of leaking underground storage tank lo	
Date of Government Version: 04/28/2021 Date Data Arrived at EDR: 06/11/2021 Date Made Active in Reports: 09/07/2021 Number of Days to Update: 88	Source: EPA Region 1 Telephone: 617-918-1313 Last EDR Contact: 01/18/2022 Next Scheduled EDR Contact: 05/02/2022 Data Release Frequency: Varies
INDIAN LUST R4: Leaking Underground Storage Ta LUSTs on Indian land in Florida, Mississippi ar	
Date of Government Version: 05/28/2021 Date Data Arrived at EDR: 06/22/2021 Date Made Active in Reports: 09/20/2021 Number of Days to Update: 90	Source: EPA Region 4 Telephone: 404-562-8677 Last EDR Contact: 01/18/2022 Next Scheduled EDR Contact: 05/02/2022 Data Release Frequency: Varies

Lists of state and tribal registered storage tanks

FEMA UST: Underground Storage Tank Listing A listing of all FEMA owned underground stor	age tanks.
Date of Government Version: 10/14/2021 Date Data Arrived at EDR: 11/05/2021 Date Made Active in Reports: 02/01/2022 Number of Days to Update: 88	Source: FEMA Telephone: 202-646-5797 Last EDR Contact: 04/04/2022 Next Scheduled EDR Contact: 07/18/2022 Data Release Frequency: Varies
UST 2: Underground Storage Tank Listing A listing of underground storage tank site loca	ations that have unknown owner information.
Date of Government Version: 07/21/2021 Date Data Arrived at EDR: 07/26/2021 Date Made Active in Reports: 10/20/2021 Number of Days to Update: 86	Source: Department of Licensing & Regulatory Affairs Telephone: 517-373-1820 Last EDR Contact: 04/11/2022 Next Scheduled EDR Contact: 07/25/2022 Data Release Frequency: Varies
	I's are regulated under Subtitle I of the Resource Conservation and Recovery state department responsible for administering the UST program. Available
Date of Government Version: 10/01/2021 Date Data Arrived at EDR: 11/02/2021 Date Made Active in Reports: 01/25/2022 Number of Days to Update: 84	Source: Department of Licensing & Regulatory Affairs Telephone: 517-373-1820 Last EDR Contact: 02/11/2022 Next Scheduled EDR Contact: 05/23/2022 Data Release Frequency: Annually
AST: Aboveground Tanks Registered Aboveground Storage Tanks.	
Date of Government Version: 11/10/2021 Date Data Arrived at EDR: 12/01/2021 Date Made Active in Reports: 02/14/2022 Number of Days to Update: 75	Source: Department of Licensing & Regulatory Affairs Telephone: 517-373-1820 Last EDR Contact: 02/07/2022 Next Scheduled EDR Contact: 05/23/2022 Data Release Frequency: No Update Planned
INDIAN UST R7: Underground Storage Tanks on I The Indian Underground Storage Tank (UST) Iand in EPA Region 7 (Iowa, Kansas, Missour	database provides information about underground storage tanks on Indian
Date of Government Version: 10/12/2021 Date Data Arrived at EDR: 11/15/2021 Date Made Active in Reports: 02/08/2022 Number of Days to Update: 85	Source: EPA Region 7 Telephone: 913-551-7003 Last EDR Contact: 01/18/2022 Next Scheduled EDR Contact: 05/02/2022 Data Release Frequency: Varies
	Indian Land database provides information about underground storage tanks on Indian orth Dakota, South Dakota, Utah, Wyoming and 27 Tribal Nations).
Date of Government Version: 10/12/2021 Date Data Arrived at EDR: 11/15/2021 Date Made Active in Reports: 02/08/2022 Number of Days to Update: 85	Source: EPA Region 8 Telephone: 303-312-6137 Last EDR Contact: 01/18/2022 Next Scheduled EDR Contact: 05/02/2022 Data Release Frequency: Varies
INDIAN UST R9: Underground Storage Tanks on I	Indian Land

INDIAN UST R9: Underground Storage Tanks on Indian Land

The Indian Underground Storage Tank (UST) database provides information about underground storage tanks on Indian land in EPA Region 9 (Arizona, California, Hawaii, Nevada, the Pacific Islands, and Tribal Nations).

Date of Government Version: 10/12/2021 Date Data Arrived at EDR: 11/15/2021 Date Made Active in Reports: 02/08/2022 Number of Days to Update: 85	Source: EPA Region 9 Telephone: 415-972-3368 Last EDR Contact: 01/18/2022 Next Scheduled EDR Contact: 05/02/2022 Data Release Frequency: Varies
	Indian Land) database provides information about underground storage tanks on Indian orgia, Kentucky, Mississippi, North Carolina, South Carolina, Tennessee
Date of Government Version: 05/28/2021 Date Data Arrived at EDR: 06/22/2021 Date Made Active in Reports: 09/20/2021 Number of Days to Update: 90	Source: EPA Region 4 Telephone: 404-562-9424 Last EDR Contact: 01/18/2022 Next Scheduled EDR Contact: 05/02/2022 Data Release Frequency: Varies
	Indian Land) database provides information about underground storage tanks on Indian Oklahoma, New Mexico, Texas and 65 Tribes).
Date of Government Version: 10/12/2021 Date Data Arrived at EDR: 11/15/2021 Date Made Active in Reports: 02/08/2022 Number of Days to Update: 85	Source: EPA Region 6 Telephone: 214-665-7591 Last EDR Contact: 01/18/2022 Next Scheduled EDR Contact: 05/02/2022 Data Release Frequency: Varies
INDIAN UST R5: Underground Storage Tanks on The Indian Underground Storage Tank (UST Iand in EPA Region 5 (Michigan, Minnesota a) database provides information about underground storage tanks on Indian
Date of Government Version: 04/06/2021 Date Data Arrived at EDR: 06/11/2021 Date Made Active in Reports: 09/07/2021 Number of Days to Update: 88	Source: EPA Region 5 Telephone: 312-886-6136 Last EDR Contact: 02/09/2022 Next Scheduled EDR Contact: 05/02/2022 Data Release Frequency: Varies
	Indian Land) database provides information about underground storage tanks on Indian lassachusetts, New Hampshire, Rhode Island, Vermont and ten Tribal
Date of Government Version: 10/14/2021 Date Data Arrived at EDR: 11/15/2021 Date Made Active in Reports: 02/08/2022 Number of Days to Update: 85	Source: EPA, Region 1 Telephone: 617-918-1313 Last EDR Contact: 01/18/2022 Next Scheduled EDR Contact: 05/02/2022 Data Release Frequency: Varies
INDIAN UST R10: Underground Storage Tanks or The Indian Underground Storage Tank (UST land in EPA Region 10 (Alaska, Idaho, Orego) database provides information about underground storage tanks on Indian
Date of Government Version: 10/12/2021 Date Data Arrived at EDR: 11/15/2021 Date Made Active in Reports: 02/08/2022 Number of Days to Update: 85	Source: EPA Region 10 Telephone: 206-553-2857 Last EDR Contact: 01/18/2022 Next Scheduled EDR Contact: 05/02/2022 Data Belease Frequency: Varies

Data Release Frequency: Varies

State and tribal institutional control / engineering control registries

AUL: Engineering and Institutional Controls

A listing of sites with institutional and/or engineering controls in place.

Date of Government Version: 11/15/2021	Source: Department of Environment, Great Lakes, and Energy
Date Data Arrived at EDR: 11/18/2021	Telephone: 517-373-4828
Date Made Active in Reports: 12/14/2021	Last EDR Contact: 02/17/2022
Number of Days to Update: 26	Next Scheduled EDR Contact: 06/06/2022
	Data Release Frequency: Quarterly

Lists of state and tribal voluntary cleanup sites

INDIAN VCP R7: Voluntary Cleanup Priority Lisitng

A listing of voluntary cleanup priority sites located on Indian Land located in Region 7.

Date of Government Version: 03/20/2008 Date Data Arrived at EDR: 04/22/2008	Source: EPA, Region 7 Telephone: 913-551-7365
Date Made Active in Reports: 05/19/2008	Last EDR Contact: 07/08/2021
Number of Days to Update: 27	Next Scheduled EDR Contact: 07/20/2009 Data Release Frequency: Varies

INDIAN VCP R1: Voluntary Cleanup Priority Listing

A listing of voluntary cleanup priority sites located on Indian Land located in Region 1.

Date of Government Version: 07/27/2015 Date Data Arrived at EDR: 09/29/2015 Date Made Active in Reports: 02/18/2016 Number of Days to Update: 142 Source: EPA, Region 1 Telephone: 617-918-1102 Last EDR Contact: 03/16/2022 Next Scheduled EDR Contact: 07/04/2022 Data Release Frequency: Varies

Lists of state and tribal brownfield sites

BROWNFIELDS: Brownfields and USTfield Site Database

All state funded Part 201 and 213 sites, as well as LUST sites that have been redeveloped by private entities using the BEA process. Be aware that this is not a list of all of the potential brownfield sites in Michigan.

Date of Government Version: 01/15/2016 Date Data Arrived at EDR: 02/02/2016 Date Made Active in Reports: 04/04/2016 Number of Days to Update: 62 Source: Department of Environment, Great Lakes, and Energy Telephone: 517-373-4805 Last EDR Contact: 04/18/2022 Next Scheduled EDR Contact: 08/01/2022 Data Release Frequency: Varies

BROWNFIELDS 2: Brownfields Building and Land Site Locations

A listing of brownfield building and land site locations. The listing is a collaborative effort of Michigan Economic Development Corporation, Michigan Economic Developers Association, Detrot Edison, Detroit Area Commercial Board of Realtors

Date of Government Version: 01/19/2022 Date Data Arrived at EDR: 01/20/2022 Date Made Active in Reports: 04/13/2022 Number of Days to Update: 83 Source: Economic Development Corporation Telephone: 888-522-0103 Last EDR Contact: 04/18/2022 Next Scheduled EDR Contact: 08/01/2022 Data Release Frequency: Varies

ADDITIONAL ENVIRONMENTAL RECORDS

Local Brownfield lists

US BROWNFIELDS: A Listing of Brownfields Sites

Brownfields are real property, the expansion, redevelopment, or reuse of which may be complicated by the presence or potential presence of a hazardous substance, pollutant, or contaminant. Cleaning up and reinvesting in these properties takes development pressures off of undeveloped, open land, and both improves and protects the environment. Assessment, Cleanup and Redevelopment Exchange System (ACRES) stores information reported by EPA Brownfields grant recipients on brownfields properties assessed or cleaned up with grant funding as well as information on Targeted Brownfields Assessments performed by EPA Regions. A listing of ACRES Brownfield sites is obtained from Cleanups in My Community. Cleanups in My Community provides information on Brownfields properties for which information is reported back to EPA, as well as areas served by Brownfields grant programs.

Date of Government Version: 02/23/2022 Date Data Arrived at EDR: 03/10/2022 Date Made Active in Reports: 03/10/2022 Number of Days to Update: 0 Source: Environmental Protection Agency Telephone: 202-566-2777 Last EDR Contact: 03/15/2022 Next Scheduled EDR Contact: 06/27/2022 Data Release Frequency: Semi-Annually

Local Lists of Landfill / Solid Waste Disposal Sites

SWRCY: Recycling Facilities

A listing of recycling center locations.

Date of Government Version: 12/15/2021Source: Department of Environment, Great Lakes, and EnergyDate Data Arrived at EDR: 12/16/2021Telephone: 517-241-5719Date Made Active in Reports: 03/14/2022Last EDR Contact: 03/17/2022Number of Days to Update: 88Next Scheduled EDR Contact: 07/04/2022Data Release Frequency: Varies

HIST LF: Inactive Solid Waste Facilities

The database contains historical information and is no longer updated.

Date of Government Version: 03/01/1997	Source: Department of Environment, Great Lakes, and Energy
Date Data Arrived at EDR: 02/28/2003	Telephone: 517-335-4034
Date Made Active in Reports: 03/06/2003	Last EDR Contact: 02/28/2003
Number of Days to Update: 6	Next Scheduled EDR Contact: N/A
	Data Release Frequency: No Update Planned

INDIAN ODI: Report on the Status of Open Dumps on Indian Lands Location of open dumps on Indian land.

Date of Government Version: 12/31/1998	Source: Environmental Protection Agency
Date Data Arrived at EDR: 12/03/2007	Telephone: 703-308-8245
Date Made Active in Reports: 01/24/2008	Last EDR Contact: 01/24/2022
Number of Days to Update: 52	Next Scheduled EDR Contact: 05/09/2022
	Data Release Frequency: Varies

DEBRIS REGION 9: Torres Martinez Reservation Illegal Dump Site Locations A listing of illegal dump sites location on the Torres Martinez Indian Reservation located in eastern Riverside

County and northern Imperial County, California.

Date of Government Version: 01/12/2009 Date Data Arrived at EDR: 05/07/2009	Source: EPA, Region 9 Telephone: 415-947-4219
Date Made Active in Reports: 09/21/2009	Last EDR Contact: 04/14/2022
Number of Days to Update: 137	Next Scheduled EDR Contact: 08/01/2022 Data Release Frequency: No Update Planned

ODI: Open Dump Inventory

An open dump is defined as a disposal facility that does not comply with one or more of the Part 257 or Part 258 Subtitle D Criteria.

Date of Government Version: 06/30/1985	Source: Environmental Protection Agency
Date Data Arrived at EDR: 08/09/2004	Telephone: 800-424-9346
Date Made Active in Reports: 09/17/2004	Last EDR Contact: 06/09/2004
Number of Days to Update: 39	Next Scheduled EDR Contact: N/A
	Data Release Frequency: No Update Planned

IHS OPEN DUMPS: Open Dumps on Indian Land

A listing of all open dumps located on Indian Land in the United States.

Date of Government Version: 04/01/2014 Date Data Arrived at EDR: 08/06/2014	Source: Department of Health & Human Serivces, Indian Health Service Telephone: 301-443-1452
Date Made Active in Reports: 01/29/2015	Last EDR Contact: 01/28/2022
Number of Days to Update: 176	Next Scheduled EDR Contact: 05/09/2022
	Data Release Frequency: Varies

Local Lists of Hazardous waste / Contaminated Sites

US HIST CDL: National Clandestine Laboratory Register

A listing of clandestine drug lab locations that have been removed from the DEAs National Clandestine Laboratory Register.

Date of Government Version: 11/16/2021 Date Data Arrived at EDR: 11/18/2021 Date Made Active in Reports: 02/08/2022 Number of Days to Update: 82 Source: Drug Enforcement Administration Telephone: 202-307-1000 Last EDR Contact: 02/23/2022 Next Scheduled EDR Contact: 06/06/2022 Data Release Frequency: No Update Planned

INVENTORY: Inventory of Facilities

The Inventory of Facilities has three data sources: Facilities under Part 201, Environmental Remediation, of the Natural Resources and Environmental Protection Act, 1994 PA 451, as amended (NREPA) identified through state funded or private party response activities (Projects); Facilities under Part 213, Leaking Underground Storage Tanks of the NREPA; and Facilities identified through submittals of Baseline Environmental Assessments (BEA) submitted pursuant to Part 201 or Part 213 of the NREPA. The Part 201 Projects Inventory does not include all of the facilities that are subject to regulation under Part 201 because owners are not required to inform the Department of Environmental Quality (DEQ) about the facilities and can pursue cleanup independently. Facilities that are not known to DEQ are not on the Inventory, nor are locations with releases that resulted in low environmental impact. Part 213 facilities listed here may have more than one release; a list of releases for which corrective actions have been completed and list of releases for which corrective action has not been completed is located on the Leaking Underground Storage Tanks Site Search webpage. The DEQ may or may not have reviewed and concurred with the conclusion that the corrective actions described in a closure report meets criteria. A BEA is a document that new or prospective property owners/operations disclose to the DEQ identifying the property as a facility pursuant to Part 201 and Part 213. The Inventory of BEA Facilities overlaps in part with the Part 201 Projects facilities and Part 213 facilities. There may be more than one BEA for each facility.

Date of Government Version: 01/19/2022 Date Data Arrived at EDR: 01/19/2022 Date Made Active in Reports: 04/13/2022 Number of Days to Update: 84 Source: Department of Environment, Great Lakes, and Energy Telephone: 517-284-5136 Last EDR Contact: 01/19/2022 Next Scheduled EDR Contact: 05/02/2022 Data Release Frequency: Quarterly

PART 201: Part 201 Site List

A Part 201 Listed site is a location that has been evaluated and scored by the DEQ using the Part 201 scoring model. The location is or includes a "facility" as defined by Part 201, where there has been a release of a hazardous substance(s) in excess of the Part 201 residential criteria, and/or where corrective actions have not been completed under Part 201 to meet the applicable cleanup criteria for unrestricted residential use. The Part 201 List does not include all of the sites of contamination that are subject to regulation under Part 201 because owners are not required to inform the DEQ about the sites and can pursue cleanup independently. Sites of environmental contamination that are not known to DEQ are not on the list, nor are sites with releases that resulted in low environmental impact.

Date of Government Version: 10/01/2013 Date Data Arrived at EDR: 10/03/2014 Date Made Active in Reports: 10/03/2014 Number of Days to Update: 0

CDL: Clandestine Drug Lab Listing

A listing of clandestine drug lab locations. Date of Government Version: 10/22/2021

Date Data Arrived at EDR: 11/23/2021 Date Made Active in Reports: 02/15/2022 Number of Days to Update: 84 Source: Department of Environment, Great Lakes, and Energy Telephone: 517-284-5103 Last EDR Contact: 07/22/2019 Next Scheduled EDR Contact: 11/04/2019 Data Release Frequency: No Update Planned

Source: Department of Community Health Telephone: 517-373-3740 Last EDR Contact: 04/18/2022 Next Scheduled EDR Contact: 08/01/2022 Data Release Frequency: No Update Planned

DEL PART 201: Delisted List of Contaminated Sites

A deleted site has been removed from the Part 201 List because information known to the DEQ at the time of the evaluation does not support inclusion on the Part 201 List. This designation is often applied to sites where changes in cleanup criteria resulted in a determination that the site no longer exceeds any applicable cleanup criterion. A delisted site has been removed from the Part 201 List because response actions have reduced the levels of contaminants to concentrations which meet or are below the criteria for unrestricted residential use.

Date of Government Version: 08/01/2013 Date Data Arrived at EDR: 08/01/2013 Date Made Active in Reports: 09/11/2013 Number of Days to Update: 41 Source: Department of Environment, Great Lakes, and Energy Telephone: 517-373-9541 Last EDR Contact: 07/22/2019 Next Scheduled EDR Contact: 11/04/2019 Data Release Frequency: Varies

US CDL: Clandestine Drug Labs

A listing of clandestine drug lab locations. The U.S. Department of Justice ("the Department") provides this web site as a public service. It contains addresses of some locations where law enforcement agencies reported they found chemicals or other items that indicated the presence of either clandestine drug laboratories or dumpsites. In most cases, the source of the entries is not the Department, and the Department has not verified the entry and does not guarantee its accuracy. Members of the public must verify the accuracy of all entries by, for example, contacting local law enforcement and local health departments.

Date of Government Version: 11/16/2021 Date Data Arrived at EDR: 11/18/2021 Date Made Active in Reports: 02/08/2022 Number of Days to Update: 82 Source: Drug Enforcement Administration Telephone: 202-307-1000 Last EDR Contact: 02/23/2022 Next Scheduled EDR Contact: 06/06/2022 Data Release Frequency: Quarterly

PFAS: PFAS Contaminated Sites Listing

PFAS have been widely used in numerous industrial and residential applications since the 1950a??s. Their stability and unique chemical properties produce waterproof, stain resistant, and nonstick qualities in products. They are found in some firefighting foams and a wide range of consumer products such as carpet treatments, non-stick cookware, water-resistant fabrics, food packaging materials, and personal care products.

Date of Government Version: 11/12/2021 Date Data Arrived at EDR: 11/12/2021 Date Made Active in Reports: 01/31/2022 Number of Days to Update: 80 Source: Department of Environment, Great Lakes & Energy Telephone: 517-284-9278 Last EDR Contact: 02/08/2022 Next Scheduled EDR Contact: 05/23/2022 Data Release Frequency: Varies

Local Land Records

LIENS: Lien List

An Environmental Lien is a charge, security, or encumbrance upon title to a property to secure the payment of a cost, damage, debt, obligation, or duty arising out of response actions, cleanup, or other remediation of hazardous substances or petroleum products upon a property, including (but not limited to) liens imposed pursuant to CERCLA 42 USC * 9607(1) and similar state or local laws. In other words: a lien placed upon a property's title due to an environmental condition

Date of Government Version: 10/22/2021 Date Data Arrived at EDR: 01/12/2022 Date Made Active in Reports: 03/31/2022 Number of Days to Update: 78 Source: Department of Environment, Great Lakes, and Energy Telephone: 517-241-7603 Last EDR Contact: 04/14/2022 Next Scheduled EDR Contact: 07/25/2022 Data Release Frequency: Varies

LIENS 2: CERCLA Lien Information

A Federal CERCLA ('Superfund') lien can exist by operation of law at any site or property at which EPA has spent Superfund monies. These monies are spent to investigate and address releases and threatened releases of contamination. CERCLIS provides information as to the identity of these sites and properties.

Date of Government Version: 01/25/2022 Date Data Arrived at EDR: 02/03/2022 Date Made Active in Reports: 02/22/2022 Number of Days to Update: 19 Source: Environmental Protection Agency Telephone: 202-564-6023 Last EDR Contact: 04/01/2022 Next Scheduled EDR Contact: 07/11/2022 Data Release Frequency: Semi-Annually

Records of Emergency Release Reports

HMIRS: Hazardous Materials Information Reporting System

Hazardous Materials Incident Report System. HMIRS contains hazardous material spill incidents reported to DOT.

Date of Government Version: 12/15/2021	Source: U.S. Department of Transportation
Date Data Arrived at EDR: 12/16/2021	Telephone: 202-366-4555
Date Made Active in Reports: 03/10/2022	Last EDR Contact: 03/21/2022
Number of Days to Update: 84	Next Scheduled EDR Contact: 07/04/2022
	Data Release Frequency: Quarterly

PEAS: Pollution Emergency Alerting System

Environmental pollution emergencies reported to the Department of Environmental Quality such as tanker accidents, pipeline breaks, and release of reportable quantities of hazardous substances.

Date of Government Version: 06/30/2021	Source: Department of Environment, Great Lakes, and Energy
Date Data Arrived at EDR: 07/26/2021	Telephone: 517-373-8427
Date Made Active in Reports: 10/20/2021	Last EDR Contact: 02/04/2022
Number of Days to Update: 86	Next Scheduled EDR Contact: 05/02/2022
	Data Release Frequency: Quarterly

Other Ascertainable Records

RCRA NonGen / NLR: RCRA - Non Generators / No Longer Regulated

RCRAInfo is EPA's comprehensive information system, providing access to data supporting the Resource Conservation and Recovery Act (RCRA) of 1976 and the Hazardous and Solid Waste Amendments (HSWA) of 1984. The database includes selective information on sites which generate, transport, store, treat and/or dispose of hazardous waste as defined by the Resource Conservation and Recovery Act (RCRA). Non-Generators do not presently generate hazardous waste.

Date of Government Version: 02/28/2022 Date Data Arrived at EDR: 03/02/2022 Date Made Active in Reports: 03/17/2022 Number of Days to Update: 15 Source: Environmental Protection Agency Telephone: 312-886-6186 Last EDR Contact: 04/06/2022 Next Scheduled EDR Contact: 07/04/2022 Data Release Frequency: Quarterly

FUDS: Formerly Used Defense Sites

The listing includes locations of Formerly Used Defense Sites properties where the US Army Corps of Engineers is actively working or will take necessary cleanup actions.

Date of Government Version: 10/26/2021	Source: U.S. Army Corps of Engineers
Date Data Arrived at EDR: 11/16/2021	Telephone: 202-528-4285
Date Made Active in Reports: 02/08/2022	Last EDR Contact: 02/15/2022
Number of Days to Update: 84	Next Scheduled EDR Contact: 05/30/2022
	Data Release Frequency: Varies

DOD: Department of Defense Sites

This data set consists of federally owned or administered lands, administered by the Department of Defense, that have any area equal to or greater than 640 acres of the United States, Puerto Rico, and the U.S. Virgin Islands.

Date of Government Version: 06/07/2021 Date Data Arrived at EDR: 07/13/2021 Date Made Active in Reports: 03/09/2022 Number of Days to Update: 239 Source: USGS Telephone: 888-275-8747 Last EDR Contact: 04/12/2022 Next Scheduled EDR Contact: 07/25/2022 Data Release Frequency: Varies

FEDLAND: Federal and Indian Lands

Federally and Indian administrated lands of the United States. Lands included are administrated by: Army Corps of Engineers, Bureau of Reclamation, National Wild and Scenic River, National Wildlife Refuge, Public Domain Land, Wilderness, Wilderness Study Area, Wildlife Management Area, Bureau of Indian Affairs, Bureau of Land Management, Department of Justice, Forest Service, Fish and Wildlife Service, National Park Service.

Date of Government Version: 04/02/2018	Source: U.S. Geological Survey
Date Data Arrived at EDR: 04/11/2018	Telephone: 888-275-8747
Date Made Active in Reports: 11/06/2019	Last EDR Contact: 04/05/2022
Number of Days to Update: 574	Next Scheduled EDR Contact: 07/18/2022
	Data Release Frequency: N/A
,	diation of Drycleaners Listing aners was established in 1998, with support from the U.S movation. It is comprised of representatives of states with

The State Coalition for Remediation of Drycleaners was established in 1998, with support from the U.S. EPA Office of Superfund Remediation and Technology Innovation. It is comprised of representatives of states with established drycleaner remediation programs. Currently the member states are Alabama, Connecticut, Florida, Illinois, Kansas, Minnesota, Missouri, North Carolina, Oregon, South Carolina, Tennessee, Texas, and Wisconsin.

Date of Government Version: 01/01/2017 Date Data Arrived at EDR: 02/03/2017 Date Made Active in Reports: 04/07/2017 Number of Days to Update: 63 Source: Environmental Protection Agency Telephone: 615-532-8599 Last EDR Contact: 02/08/2022 Next Scheduled EDR Contact: 05/23/2022 Data Release Frequency: Varies

US FIN ASSUR: Financial Assurance Information

All owners and operators of facilities that treat, store, or dispose of hazardous waste are required to provide proof that they will have sufficient funds to pay for the clean up, closure, and post-closure care of their facilities.

Date of Government Version: 12/13/2021 Date Data Arrived at EDR: 12/17/2021 Date Made Active in Reports: 03/17/2022 Number of Days to Update: 90 Source: Environmental Protection Agency Telephone: 202-566-1917 Last EDR Contact: 03/21/2022 Next Scheduled EDR Contact: 07/04/2022 Data Release Frequency: Quarterly

EPA WATCH LIST: EPA WATCH LIST

EPA maintains a "Watch List" to facilitate dialogue between EPA, state and local environmental agencies on enforcement matters relating to facilities with alleged violations identified as either significant or high priority. Being on the Watch List does not mean that the facility has actually violated the law only that an investigation by EPA or a state or local environmental agency has led those organizations to allege that an unproven violation has in fact occurred. Being on the Watch List does not represent a higher level of concern regarding the alleged violations that were detected, but instead indicates cases requiring additional dialogue between EPA, state and local agencies - primarily because of the length of time the alleged violation has gone unaddressed or unresolved.

Date of Government Version: 08/30/2013 Date Data Arrived at EDR: 03/21/2014 Date Made Active in Reports: 06/17/2014 Number of Days to Update: 88 Source: Environmental Protection Agency Telephone: 617-520-3000 Last EDR Contact: 02/01/2022 Next Scheduled EDR Contact: 05/16/2022 Data Release Frequency: Quarterly

2020 COR ACTION: 2020 Corrective Action Program List

The EPA has set ambitious goals for the RCRA Corrective Action program by creating the 2020 Corrective Action Universe. This RCRA cleanup baseline includes facilities expected to need corrective action. The 2020 universe contains a wide variety of sites. Some properties are heavily contaminated while others were contaminated but have since been cleaned up. Still others have not been fully investigated yet, and may require little or no remediation. Inclusion in the 2020 Universe does not necessarily imply failure on the part of a facility to meet its RCRA obligations.

Date of Government Version: 09/30/2017 Date Data Arrived at EDR: 05/08/2018 Date Made Active in Reports: 07/20/2018 Number of Days to Update: 73 Source: Environmental Protection Agency Telephone: 703-308-4044 Last EDR Contact: 02/03/2022 Next Scheduled EDR Contact: 05/16/2022 Data Release Frequency: Varies

TSCA: Toxic Substances Control Act

Toxic Substances Control Act. TSCA identifies manufacturers and importers of chemical substances included on the TSCA Chemical Substance Inventory list. It includes data on the production volume of these substances by plant site.

Date of Government Version: 12/31/2016 Date Data Arrived at EDR: 06/17/2020 Date Made Active in Reports: 09/10/2020 Number of Days to Update: 85 Source: EPA Telephone: 202-260-5521 Last EDR Contact: 03/18/2022 Next Scheduled EDR Contact: 06/27/2022 Data Release Frequency: Every 4 Years

TRIS: Toxic Chemical Release Inventory System

Toxic Release Inventory System. TRIS identifies facilities which release toxic chemicals to the air, water and land in reportable quantities under SARA Title III Section 313.

Date of Government Version: 12/31/2018 Date Data Arrived at EDR: 08/14/2020 Date Made Active in Reports: 11/04/2020 Number of Days to Update: 82 Source: EPA Telephone: 202-566-0250 Last EDR Contact: 02/18/2022 Next Scheduled EDR Contact: 05/30/2022 Data Release Frequency: Annually

SSTS: Section 7 Tracking Systems

Section 7 of the Federal Insecticide, Fungicide and Rodenticide Act, as amended (92 Stat. 829) requires all registered pesticide-producing establishments to submit a report to the Environmental Protection Agency by March 1st each year. Each establishment must report the types and amounts of pesticides, active ingredients and devices being produced, and those having been produced and sold or distributed in the past year.

Date of Government Version: 01/19/2022 Date Data Arrived at EDR: 01/19/2022 Date Made Active in Reports: 04/11/2022 Number of Days to Update: 82 Source: EPA Telephone: 202-564-4203 Last EDR Contact: 01/19/2022 Next Scheduled EDR Contact: 05/02/2022 Data Release Frequency: Annually

ROD: Records Of Decision

Record of Decision. ROD documents mandate a permanent remedy at an NPL (Superfund) site containing technical and health information to aid in the cleanup.

Date of Government Version: 01/25/2022 Date Data Arrived at EDR: 02/03/2022 Date Made Active in Reports: 02/22/2022 Number of Days to Update: 19 Source: EPA Telephone: 703-416-0223 Last EDR Contact: 04/01/2022 Next Scheduled EDR Contact: 06/13/2022 Data Release Frequency: Annually

RMP: Risk Management Plans

When Congress passed the Clean Air Act Amendments of 1990, it required EPA to publish regulations and guidance for chemical accident prevention at facilities using extremely hazardous substances. The Risk Management Program Rule (RMP Rule) was written to implement Section 112(r) of these amendments. The rule, which built upon existing industry codes and standards, requires companies of all sizes that use certain flammable and toxic substances to develop a Risk Management Program, which includes a(n): Hazard assessment that details the potential effects of an accidental release, an accident history of the last five years, and an evaluation of worst-case and alternative accidental releases; Prevention program that includes safety precautions and maintenance, monitoring, and employee training measures; and Emergency response program that spells out emergency health care, employee training measures and procedures for informing the public and response agencies (e.g the fire department) should an accident occur.

Date of Government Version: 10/20/2021 Date Data Arrived at EDR: 11/05/2021 Date Made Active in Reports: 11/12/2021 Number of Days to Update: 7

Source: Environmental Protection Agency Telephone: 202-564-8600 Last EDR Contact: 04/18/2022 Next Scheduled EDR Contact: 08/01/2022 Data Release Frequency: Varies

RAATS: RCRA Administrative Action Tracking System

RCRA Administration Action Tracking System. RAATS contains records based on enforcement actions issued under RCRA pertaining to major violators and includes administrative and civil actions brought by the EPA. For administration actions after September 30, 1995, data entry in the RAATS database was discontinued. EPA will retain a copy of the database for historical records. It was necessary to terminate RAATS because a decrease in agency resources made it impossible to continue to update the information contained in the database.

Date of Government Version: 04/17/1995 Date Data Arrived at EDR: 07/03/1995 Date Made Active in Reports: 08/07/1995 Number of Days to Update: 35

Source: EPA Telephone: 202-564-4104 Last EDR Contact: 06/02/2008 Next Scheduled EDR Contact: 09/01/2008 Data Release Frequency: No Update Planned

PRP: Potentially Responsible Parties

A listing of verified Potentially Responsible Parties

Date of Government Version: 01/25/2022	Source: EPA
Date Data Arrived at EDR: 02/03/2022	Telephone: 202-564-6023
Date Made Active in Reports: 02/25/2022	Last EDR Contact: 04/01/2022
Number of Days to Update: 22	Next Scheduled EDR Contact: 05/16/2022
	Data Release Frequency: Quarterly

PADS: PCB Activity Database System

PCB Activity Database. PADS Identifies generators, transporters, commercial storers and/or brokers and disposers of PCB's who are required to notify the EPA of such activities.

Date of Government Version: 01/20/2022	Source: EPA
Date Data Arrived at EDR: 01/20/2022	Telephone: 202-566-0500
Date Made Active in Reports: 03/25/2022	Last EDR Contact: 04/08/2022
Number of Days to Update: 64	Next Scheduled EDR Contact: 07/18/2022
	Data Release Frequency: Annually

ICIS: Integrated Compliance Information System

The Integrated Compliance Information System (ICIS) supports the information needs of the national enforcement and compliance program as well as the unique needs of the National Pollutant Discharge Elimination System (NPDES) program.

Date of Government Version: 11/18/2016 Date Data Arrived at EDR: 11/23/2016 Date Made Active in Reports: 02/10/2017 Number of Days to Update: 79

Source: Environmental Protection Agency Telephone: 202-564-2501 Last EDR Contact: 03/31/2022 Next Scheduled EDR Contact: 07/18/2022 Data Release Frequency: Quarterly

FTTS: FIFRA/ TSCA Tracking System - FIFRA (Federal Insecticide, Fungicide, & Rodenticide Act)/TSCA (Toxic Substances Control Act) FTTS tracks administrative cases and pesticide enforcement actions and compliance activities related to FIFRA, TSCA and EPCRA (Emergency Planning and Community Right-to-Know Act). To maintain currency, EDR contacts the Agency on a quarterly basis.

Date of Government Version: 04/09/2009	Source: EPA/Office of Prevention, Pesticides and Toxic Substances
Date Data Arrived at EDR: 04/16/2009	Telephone: 202-566-1667
Date Made Active in Reports: 05/11/2009	Last EDR Contact: 08/18/2017
Number of Days to Update: 25	Next Scheduled EDR Contact: 12/04/2017
	Data Release Frequency: No Update Planned

FTTS INSP: FIFRA/ TSCA Tracking System - FIFRA (Federal Insecticide, Fungicide, & Rodenticide Act)/TSCA (Toxic Substances Control Act) A listing of FIFRA/TSCA Tracking System (FTTS) inspections and enforcements.

Date of Government Version: 04/09/2009	Source: EPA
Date Data Arrived at EDR: 04/16/2009	Telephone: 202-566-1667
Date Made Active in Reports: 05/11/2009	Last EDR Contact: 08/18/2017
Number of Days to Update: 25	Next Scheduled EDR Contact: 12/04/2017
	Data Release Frequency: No Update Planned

MLTS: Material Licensing Tracking System

MLTS is maintained by the Nuclear Regulatory Commission and contains a list of approximately 8,100 sites which possess or use radioactive materials and which are subject to NRC licensing requirements. To maintain currency, EDR contacts the Agency on a quarterly basis.

Date of Government Version: 07/29/2021	Source: Nuclear Regulatory Commission
Date Data Arrived at EDR: 08/24/2021	Telephone: 301-415-7169
Date Made Active in Reports: 11/19/2021	Last EDR Contact: 04/18/2022
Number of Days to Update: 87	Next Scheduled EDR Contact: 08/01/2022
	Data Release Frequency: Quarterly

COAL ASH DOE: Steam-Electric Plant Operation Data

A listing of power plants that store ash in surface ponds.

Date of Government Version: 12/31/2020	Source: Department of Energy
Date Data Arrived at EDR: 11/30/2021	Telephone: 202-586-8719
Date Made Active in Reports: 02/22/2022	Last EDR Contact: 02/28/2022
Number of Days to Update: 84	Next Scheduled EDR Contact: 06/13/2022
	Data Release Frequency: Varies

COAL ASH EPA: Coal Combustion Residues Surface Impoundments List

A listing of coal combustion residues surface impoundments with high hazard potential ratings.

Date of Government Version: 01/12/2017 Date Data Arrived at EDR: 03/05/2019 Date Made Active in Reports: 11/11/2019 Number of Days to Update: 251 Source: Environmental Protection Agency Telephone: N/A Last EDR Contact: 02/28/2022 Next Scheduled EDR Contact: 06/13/2022 Data Release Frequency: Varies

PCB TRANSFORMER: PCB Transformer Registration Database

The database of PCB transformer registrations that includes all PCB registration submittals.

Date of Government Version: 09/13/2019	Source: Environmental Protection Agency
Date Data Arrived at EDR: 11/06/2019	Telephone: 202-566-0517
Date Made Active in Reports: 02/10/2020	Last EDR Contact: 02/04/2022
Number of Days to Update: 96	Next Scheduled EDR Contact: 05/16/2022
	Data Release Frequency: Varies

RADINFO: Radiation Information Database

The Radiation Information Database (RADINFO) contains information about facilities that are regulated by U.S. Environmental Protection Agency (EPA) regulations for radiation and radioactivity.

Date of Government Version: 07/01/2019 Date Data Arrived at EDR: 07/01/2019 Date Made Active in Reports: 09/23/2019 Number of Days to Update: 84 Source: Environmental Protection Agency Telephone: 202-343-9775 Last EDR Contact: 03/28/2022 Next Scheduled EDR Contact: 07/11/2022 Data Release Frequency: Quarterly

HIST FTTS: FIFRA/TSCA Tracking System Administrative Case Listing

A complete administrative case listing from the FIFRA/TSCA Tracking System (FTTS) for all ten EPA regions. The information was obtained from the National Compliance Database (NCDB). NCDB supports the implementation of FIFRA (Federal Insecticide, Fungicide, and Rodenticide Act) and TSCA (Toxic Substances Control Act). Some EPA regions are now closing out records. Because of that, and the fact that some EPA regions are not providing EPA Headquarters with updated records, it was decided to create a HIST FTTS database. It included records that may not be included in the newer FTTS database updates. This database is no longer updated.

Date of Government Version: 10/19/2006 Date Data Arrived at EDR: 03/01/2007 Date Made Active in Reports: 04/10/2007 Number of Days to Update: 40 Source: Environmental Protection Agency Telephone: 202-564-2501 Last EDR Contact: 12/17/2007 Next Scheduled EDR Contact: 03/17/2008 Data Release Frequency: No Update Planned

HIST FTTS INSP: FIFRA/TSCA Tracking System Inspection & Enforcement Case Listing

A complete inspection and enforcement case listing from the FIFRA/TSCA Tracking System (FTTS) for all ten EPA regions. The information was obtained from the National Compliance Database (NCDB). NCDB supports the implementation of FIFRA (Federal Insecticide, Fungicide, and Rodenticide Act) and TSCA (Toxic Substances Control Act). Some EPA regions are now closing out records. Because of that, and the fact that some EPA regions are not providing EPA Headquarters with updated records, it was decided to create a HIST FTTS database. It included records that may not be included in the newer FTTS database updates. This database is no longer updated.

Date of Government Version: 10/19/2006 Date Data Arrived at EDR: 03/01/2007 Date Made Active in Reports: 04/10/2007 Number of Days to Update: 40 Source: Environmental Protection Agency Telephone: 202-564-2501 Last EDR Contact: 12/17/2008 Next Scheduled EDR Contact: 03/17/2008 Data Release Frequency: No Update Planned

DOT OPS: Incident and Accident Data

Department of Transporation, Office of Pipeline Safety Incident and Accident data.

Date of Government Version: 01/02/2020	Source: Department of Transporation, Office of Pipeline Safety
Date Data Arrived at EDR: 01/28/2020	Telephone: 202-366-4595
Date Made Active in Reports: 04/17/2020	Last EDR Contact: 01/24/2022
Number of Days to Update: 80	Next Scheduled EDR Contact: 05/08/2022
	Data Release Frequency: Quarterly

CONSENT: Superfund (CERCLA) Consent Decrees

Major legal settlements that establish responsibility and standards for cleanup at NPL (Superfund) sites. Released periodically by United States District Courts after settlement by parties to litigation matters.

Date of Government Version: 12/31/2021 Date Data Arrived at EDR: 01/14/2022 Date Made Active in Reports: 03/25/2022 Number of Days to Update: 70 Source: Department of Justice, Consent Decree Library Telephone: Varies Last EDR Contact: 04/04/2022 Next Scheduled EDR Contact: 07/18/2022 Data Release Frequency: Varies

BRS: Biennial Reporting System

The Biennial Reporting System is a national system administered by the EPA that collects data on the generation and management of hazardous waste. BRS captures detailed data from two groups: Large Quantity Generators (LQG) and Treatment, Storage, and Disposal Facilities.

Date of Government Version: 12/31/2019 Date Data Arrived at EDR: 03/02/2022 Date Made Active in Reports: 03/25/2022 Number of Days to Update: 23 Source: EPA/NTIS Telephone: 800-424-9346 Last EDR Contact: 03/02/2022 Next Scheduled EDR Contact: 07/04/2022 Data Release Frequency: Biennially

INDIAN RESERV: Indian Reservations

This map layer portrays Indian administered lands of the United States that have any area equal to or greater than 640 acres.

Date of Government Version: 12/31/2014	Source: USGS
Date Data Arrived at EDR: 07/14/2015	Telephone: 202-208-3710
Date Made Active in Reports: 01/10/2017	Last EDR Contact: 04/05/2022
Number of Days to Update: 546	Next Scheduled EDR Contact: 07/18/2022
	Data Release Frequency: Semi-Annually

FUSRAP: Formerly Utilized Sites Remedial Action Program

DOE established the Formerly Utilized Sites Remedial Action Program (FUSRAP) in 1974 to remediate sites where radioactive contamination remained from Manhattan Project and early U.S. Atomic Energy Commission (AEC) operations.

Date of Government Version: 07/26/2021		
Date Data Arrived at EDR: 07/27/2021		
Date Made Active in Reports: 10/22/2021		
Number of Days to Update: 87		

Source: Department of Energy Telephone: 202-586-3559 Last EDR Contact: 01/31/2022 Next Scheduled EDR Contact: 05/16/2022 Data Release Frequency: Varies

UMTRA: Uranium Mill Tailings Sites

Uranium ore was mined by private companies for federal government use in national defense programs. When the mills shut down, large piles of the sand-like material (mill tailings) remain after uranium has been extracted from the ore. Levels of human exposure to radioactive materials from the piles are low; however, in some cases tailings were used as construction materials before the potential health hazards of the tailings were recognized.

Date of Government Version: 08/30/2019 Date Data Arrived at EDR: 11/15/2019 Date Made Active in Reports: 01/28/2020 Number of Days to Update: 74

Source: Department of Energy Telephone: 505-845-0011 Last EDR Contact: 02/17/2022 Next Scheduled EDR Contact: 05/30/2022 Data Release Frequency: Varies

LEAD SMELTER 1: Lead Smelter Sites

A listing of former lead smelter site locations.

Date of Government Version: 01/25/2022 Date Data Arrived at EDR: 02/03/2022 Date Made Active in Reports: 02/22/2022 Number of Days to Update: 19

Source: Environmental Protection Agency Telephone: 703-603-8787 Last EDR Contact: 05/03/2022 Next Scheduled EDR Contact: 07/11/2022 Data Release Frequency: Varies

LEAD SMELTER 2: Lead Smelter Sites

A list of several hundred sites in the U.S. where secondary lead smelting was done from 1931and 1964. These sites may pose a threat to public health through ingestion or inhalation of contaminated soil or dust

Date of Government Version: 04/05/2001 Date Data Arrived at EDR: 10/27/2010 Date Made Active in Reports: 12/02/2010 Number of Days to Update: 36

Source: American Journal of Public Health Telephone: 703-305-6451 Last EDR Contact: 12/02/2009 Next Scheduled EDR Contact: N/A Data Release Frequency: No Update Planned

US AIRS (AFS): Aerometric Information Retrieval System Facility Subsystem (AFS)

The database is a sub-system of Aerometric Information Retrieval System (AIRS). AFS contains compliance data on air pollution point sources regulated by the U.S. EPA and/or state and local air regulatory agencies. This information comes from source reports by various stationary sources of air pollution, such as electric power plants, steel mills, factories, and universities, and provides information about the air pollutants they produce. Action, air program, air program pollutant, and general level plant data. It is used to track emissions and compliance data from industrial plants.

Date of Government Version: 10/12/2016 Date Data Arrived at EDR: 10/26/2016 Date Made Active in Reports: 02/03/2017 Number of Days to Update: 100	Source: EPA Telephone: 202-564-2496 Last EDR Contact: 09/26/2017 Next Scheduled EDR Contact: 01/08/2018 Data Release Frequency: Annually	
US AIRS MINOR: Air Facility System Data A listing of minor source facilities.		
Date of Government Version: 10/12/2016 Date Data Arrived at EDR: 10/26/2016 Date Made Active in Reports: 02/03/2017 Number of Days to Update: 100	Source: EPA Telephone: 202-564-2496 Last EDR Contact: 09/26/2017 Next Scheduled EDR Contact: 01/08/2018 Data Release Frequency: Annually	
US MINES: Mines Master Index File Contains all mine identification numbers issued for mines active or opened since 1971. The data also includes violation information.		
Date of Government Version: 11/02/2021 Date Data Arrived at EDR: 11/22/2021 Date Made Active in Reports: 02/14/2022 Number of Days to Update: 84	Source: Department of Labor, Mine Safety and Health Administration Telephone: 303-231-5959 Last EDR Contact: 02/23/2022 Next Scheduled EDR Contact: 06/06/2022 Data Release Frequency: Semi-Annually	
MINES VIOLATIONS: MSHA Violation Assessment Data Mines violation and assessment information. Department of Labor, Mine Safety & Health Administration.		
Date of Government Version: 03/21/2022 Date Data Arrived at EDR: 03/22/2022 Date Made Active in Reports: 03/25/2022 Number of Days to Update: 3	Source: DOL, Mine Safety & Health Admi Telephone: 202-693-9424 Last EDR Contact: 03/14/2022 Next Scheduled EDR Contact: 06/13/2022 Data Release Frequency: Quarterly	
US MINES 2: Ferrous and Nonferrous Metal Mines Database Listing This map layer includes ferrous (ferrous metal mines are facilities that extract ferrous metals, such as iron ore or molybdenum) and nonferrous (Nonferrous metal mines are facilities that extract nonferrous metals, such as gold, silver, copper, zinc, and lead) metal mines in the United States.		
Date of Government Version: 05/06/2020 Date Data Arrived at EDR: 05/27/2020 Date Made Active in Reports: 08/13/2020 Number of Days to Update: 78	Source: USGS Telephone: 703-648-7709 Last EDR Contact: 02/24/2022 Next Scheduled EDR Contact: 06/06/2022 Data Release Frequency: Varies	
US MINES 3: Active Mines & Mineral Plants Database Listing Active Mines and Mineral Processing Plant operations for commodities monitored by the Minerals Information Team of the USGS.		
Date of Government Version: 04/14/2011 Date Data Arrived at EDR: 06/08/2011 Date Made Active in Reports: 09/13/2011 Number of Days to Update: 97	Source: USGS Telephone: 703-648-7709 Last EDR Contact: 02/24/2022 Next Scheduled EDR Contact: 06/06/2022 Data Release Frequency: Varies	
ABANDONED MINES: Abandoned Mines An inventory of land and water impacted by past mining (primarily coal mining) is maintained by OSMRE to provide information needed to implement the Surface Mining Control and Reclamation Act of 1977 (SMCRA). The inventory contains information on the location, type, and extent of AML impacts, as well as, information on the cost associated with the reclamation of those problems. The inventory is based upon field surveys by State, Tribal, and OSMRE program officials. It is dynamic to the extent that it is modified as new problems are identified and existing problems are reclaimed.		

Date of Government Version: 12/14/2021 Date Data Arrived at EDR: 12/15/2021 Date Made Active in Reports: 03/10/2022 Number of Days to Update: 85 Source: Department of Interior Telephone: 202-208-2609 Last EDR Contact: 03/04/2022 Next Scheduled EDR Contact: 06/20/2022 Data Release Frequency: Quarterly

FINDS: Facility Index System/Facility Registry System

Facility Index System. FINDS contains both facility information and 'pointers' to other sources that contain more detail. EDR includes the following FINDS databases in this report: PCS (Permit Compliance System), AIRS (Aerometric Information Retrieval System), DOCKET (Enforcement Docket used to manage and track information on civil judicial enforcement cases for all environmental statutes), FURS (Federal Underground Injection Control), C-DOCKET (Criminal Docket System used to track criminal enforcement actions for all environmental statutes), FFIS (Federal Facilities Information System), STATE (State Environmental Laws and Statutes), and PADS (PCB Activity Data System).

Date of Government Version: 11/04/2021 Date Data Arrived at EDR: 11/22/2021 Date Made Active in Reports: 02/25/2022 Number of Days to Update: 95 Source: EPA Telephone: (312) 353-2000 Last EDR Contact: 02/28/2022 Next Scheduled EDR Contact: 06/13/2022 Data Release Frequency: Quarterly

ECHO: Enforcement & Compliance History Information

ECHO provides integrated compliance and enforcement information for about 800,000 regulated facilities nationwide.

Date of Government Version: 01/01/2022	Source: Environmental Protection Agency
Date Data Arrived at EDR: 01/04/2022	Telephone: 202-564-2280
Date Made Active in Reports: 01/10/2022	Last EDR Contact: 04/05/2022
Number of Days to Update: 6	Next Scheduled EDR Contact: 07/18/2022
	Data Release Frequency: Quarterly

DOCKET HWC: Hazardous Waste Compliance Docket Listing

A complete list of the Federal Agency Hazardous Waste Compliance Docket Facilities.

Date of Government Version: 05/06/2021	Source: Environmental Protection Agency
Date Data Arrived at EDR: 05/21/2021	Telephone: 202-564-0527
Date Made Active in Reports: 08/11/2021	Last EDR Contact: 02/22/2022
Number of Days to Update: 82	Next Scheduled EDR Contact: 06/06/2022
	Data Release Frequency: Varies

UXO: Unexploded Ordnance Sites

A listing of unexploded ordnance site locations

Date of Government Version: 12/31/2020 Date Data Arrived at EDR: 01/11/2022 Date Made Active in Reports: 02/14/2022 Number of Days to Update: 34

Source: Department of Defense Telephone: 703-704-1564 Last EDR Contact: 04/12/2022 Next Scheduled EDR Contact: 07/25/2022 Data Release Frequency: Varies

FUELS PROGRAM: EPA Fuels Program Registered Listing

This listing includes facilities that are registered under the Part 80 (Code of Federal Regulations) EPA Fuels Programs. All companies now are required to submit new and updated registrations.

Date of Government Version: 11/15/2021 Date Data Arrived at EDR: 11/15/2021 Date Made Active in Reports: 02/01/2022 Number of Days to Update: 78 Source: EPA Telephone: 800-385-6164 Last EDR Contact: 02/17/2022 Next Scheduled EDR Contact: 05/30/2022 Data Release Frequency: Quarterly

AIRS: Permit and Emissions Inventory Data Permit and emissions inventory data.

Date of Government Version: 03/15/2022 Date Data Arrived at EDR: 03/16/2022 Date Made Active in Reports: 03/21/2022 Number of Days to Update: 5	Source: Department of Environment, Great Lakes, and Energy Telephone: 517-373-7074 Last EDR Contact: 03/14/2022 Next Scheduled EDR Contact: 06/27/2022 Data Release Frequency: Annually	
ASBESTOS: Asbestos Notification Listing Asbestos		
Date of Government Version: 01/31/2022 Date Data Arrived at EDR: 02/08/2022 Date Made Active in Reports: 02/23/2022 Number of Days to Update: 15	Source: Department of Licensing & Regulatory Affairs Telephone: 517-284-7699 Last EDR Contact: 04/04/2022 Next Scheduled EDR Contact: 07/18/2022 Data Release Frequency: Quarterly	
BEA: Baseline Environmental Assessment Database A BEA is a document that new or prospective property owners/operations disclose to the DEQ identifying the pro as a facility pursuant to Part 201 and Part 213. The Inventory of BEA Facilities overlaps in part with the Part 201 Projects facilities and Part 213 facilities. There may be more than one BEA for each facility.		
Date of Government Version: 04/04/2022 Date Data Arrived at EDR: 04/05/2022 Date Made Active in Reports: 04/18/2022 Number of Days to Update: 13	Source: Department of Environment, Great Lakes, and Energy Telephone: 517-373-9541 Last EDR Contact: 03/31/2022 Next Scheduled EDR Contact: 05/23/2022 Data Release Frequency: No Update Planned	
COAL ASH: Coal Ash Disposal Sites Coal fired power plants in Southeast Michigan that have coal ash handling on site.		
Date of Government Version: 04/01/2021 Date Data Arrived at EDR: 04/06/2021 Date Made Active in Reports: 06/24/2021 Number of Days to Update: 79	Source: Department of Environment, Great Lakes, and Energy Telephone: 586-753-3754 Last EDR Contact: 03/23/2022 Next Scheduled EDR Contact: 07/11/2022 Data Release Frequency: Varies	
DRYCLEANERS: Drycleaning Establishments A listing of drycleaning facilities in Michigan.		
Date of Government Version: 11/09/2021 Date Data Arrived at EDR: 01/12/2022 Date Made Active in Reports: 03/31/2022 Number of Days to Update: 78	Source: Department of Environment, Great Lakes, and Energy Telephone: 517-335-4586 Last EDR Contact: 04/14/2022 Next Scheduled EDR Contact: 07/25/2022 Data Release Frequency: Quarterly	
Financial Assurance 1: Financial Assurance Information Listing Financial assurance information.		
Date of Government Version: 03/18/2022 Date Data Arrived at EDR: 03/30/2022 Date Made Active in Reports: 04/13/2022 Number of Days to Update: 14	Source: Department of Environment, Great Lakes, and Energy Telephone: 517-335-6610 Last EDR Contact: 03/18/2022 Next Scheduled EDR Contact: 07/11/2022 Data Release Frequency: Semi-Annually	
FINANCIAL ASSURANCE 3: Financial Assurance Financial assurance information for undergrou		
Date of Government Version: 12/20/2021 Date Data Arrived at EDR: 01/04/2022 Date Made Active in Reports: 03/21/2022 Number of Days to Update: 76	Source: Department of Licensing & Regulatory Affairs Telephone: 517-335-7279 Last EDR Contact: 03/23/2022 Next Scheduled EDR Contact: 07/11/2022 Data Release Frequency: Varies	

	Financial Assurance 2: Financial Assurance Information Listing A listing of financial assurance information for solid waste facilities. Financial assurance is intended to ensure that resources are available to pay for the cost of closure, post-closure care, and corrective measures if the owner or operator of a regulated facility is unable or unwilling to pay.		
	Date of Government Version: 12/15/2021 Date Data Arrived at EDR: 12/17/2021 Date Made Active in Reports: 03/14/2022 Number of Days to Update: 87	Source: Department of Environment, Great Lakes, and Energy Telephone: 517-335-4034 Last EDR Contact: 03/17/2022 Next Scheduled EDR Contact: 07/04/2022 Data Release Frequency: Varies	
LEAD CERT: Lead Safe Housing Registry A listing of Michigan properties included in the Lead Safe Housing Registry.			
	Date of Government Version: 03/25/2020 Date Data Arrived at EDR: 03/25/2020 Date Made Active in Reports: 06/15/2020 Number of Days to Update: 82	Source: Department of Community Health Telephone: 517-335-9699 Last EDR Contact: 02/24/2022 Next Scheduled EDR Contact: 06/13/2022 Data Release Frequency: Quarterly	
NPDES: List of Active NPDES Permits General information regarding NPDES (National Pollutant Discharge Elimination System) permits and NPDES Water permits.		al Pollutant Discharge Elimination System) permits and NPDES Storm	
	Date of Government Version: 11/18/2021 Date Data Arrived at EDR: 12/21/2021 Date Made Active in Reports: 03/14/2022 Number of Days to Update: 83	Source: Department of Environment, Great Lakes, and Energy Telephone: 517-241-1300 Last EDR Contact: 04/01/2022 Next Scheduled EDR Contact: 07/11/2022 Data Release Frequency: Varies	
		s. The UIC Program is responsible for regulating the construction, vells that place fluids underground for storage or disposal.	
	Date of Government Version: 10/18/2021 Date Data Arrived at EDR: 10/26/2021 Date Made Active in Reports: 01/18/2022 Number of Days to Update: 84	Source: Department of Environment, Great Lakes, and Energy Telephone: 517-241-1515 Last EDR Contact: 04/18/2022 Next Scheduled EDR Contact: 08/01/2022 Data Release Frequency: Quarterly	
	WDS: Waste Data System The Waste Data System (WDS) tracks activitie Waste, and Liquid Industrial Waste programs.	es at facilities regulated by the Solid Waste, Scrap Tire, Hazardous	
	Date of Government Version: 11/23/2021 Date Data Arrived at EDR: 11/29/2021 Date Made Active in Reports: 02/14/2022 Number of Days to Update: 77	Source: Department of Environment, Great Lakes, and Energy Telephone: 517-284-6562 Last EDR Contact: 02/14/2022 Next Scheduled EDR Contact: 05/30/2022 Data Release Frequency: Varies	
	PCS ENF: Enforcement data No description is available for this data		
	Date of Government Version: 12/31/2014 Date Data Arrived at EDR: 02/05/2015 Date Made Active in Reports: 03/06/2015 Number of Days to Llodate: 29	Source: EPA Telephone: 202-564-2497 Last EDR Contact: 03/31/2022 Next Scheduled EDR Contact: 07/18/2022	

Next Scheduled EDR Contact: 07/18/2022

Data Release Frequency: Varies

Number of Days to Update: 29

PCS: Permit Compliance System

PCS is a computerized management information system that contains data on National Pollutant Discharge Elimination System (NPDES) permit holding facilities. PCS tracks the permit, compliance, and enforcement status of NPDES facilities.

Date of Government Version: 07/14/2011	Source: EPA, Office of Water
Date Data Arrived at EDR: 08/05/2011	Telephone: 202-564-2496
Date Made Active in Reports: 09/29/2011	Last EDR Contact: 03/31/2022
Number of Days to Update: 55	Next Scheduled EDR Contact: 07/18/2022
	Data Release Frequency: Semi-Annually
	· · · ·

PCS INACTIVE: Listing of Inactive PCS Permits An inactive permit is a facility that has shut down or is no longer discharging.

Date of Government Version: 11/05/2014Source: EPADate Data Arrived at EDR: 01/06/2015Telephone: 202-564-2496Date Made Active in Reports: 05/06/2015Last EDR Contact: 03/31/2022Number of Days to Update: 120Next Scheduled EDR Contact: 07/18/2022

MINES MRDS: Mineral Resources Data System Mineral Resources Data System

> Date of Government Version: 04/06/2018 Date Data Arrived at EDR: 10/21/2019 Date Made Active in Reports: 10/24/2019 Number of Days to Update: 3

Source: USGS Telephone: 703-648-6533 Last EDR Contact: 02/24/2022 Next Scheduled EDR Contact: 06/06/2022 Data Release Frequency: Varies

Data Release Frequency: Semi-Annually

EDR HIGH RISK HISTORICAL RECORDS

EDR Exclusive Records

EDR MGP: EDR Proprietary Manufactured Gas Plants

The EDR Proprietary Manufactured Gas Plant Database includes records of coal gas plants (manufactured gas plants) compiled by EDR's researchers. Manufactured gas sites were used in the United States from the 1800's to 1950's to produce a gas that could be distributed and used as fuel. These plants used whale oil, rosin, coal, or a mixture of coal, oil, and water that also produced a significant amount of waste. Many of the byproducts of the gas production, such as coal tar (oily waste containing volatile and non-volatile chemicals), sludges, oils and other compounds are potentially hazardous to human health and the environment. The byproduct from this process was frequently disposed of directly at the plant site and can remain or spread slowly, serving as a continuous source of soil and groundwater contamination.

Date of Government Version: N/A Date Data Arrived at EDR: N/A Date Made Active in Reports: N/A Number of Days to Update: N/A Source: EDR, Inc. Telephone: N/A Last EDR Contact: N/A Next Scheduled EDR Contact: N/A Data Release Frequency: No Update Planned

EDR Hist Auto: EDR Exclusive Historical Auto Stations

EDR has searched selected national collections of business directories and has collected listings of potential gas station/filling station/service station sites that were available to EDR researchers. EDR's review was limited to those categories of sources that might, in EDR's opinion, include gas station/filling station/service station establishments. The categories reviewed included, but were not limited to gas, gas station, gasoline station, filling station, auto, automobile repair, auto service station, service station, etc. This database falls within a category of information EDR classifies as "High Risk Historical Records", or HRHR. EDR's HRHR effort presents unique and sometimes proprietary data about past sites and operations that typically create environmental concerns, but may not show up in current government records searches.

Date of Government Version: N/A Date Data Arrived at EDR: N/A Date Made Active in Reports: N/A Number of Days to Update: N/A Source: EDR, Inc. Telephone: N/A Last EDR Contact: N/A Next Scheduled EDR Contact: N/A Data Release Frequency: Varies

EDR Hist Cleaner: EDR Exclusive Historical Cleaners

EDR has searched selected national collections of business directories and has collected listings of potential dry cleaner sites that were available to EDR researchers. EDR's review was limited to those categories of sources that might, in EDR's opinion, include dry cleaning establishments. The categories reviewed included, but were not limited to dry cleaners, cleaners, laundry, laundromat, cleaning/laundry, wash & dry etc. This database falls within a category of information EDR classifies as "High Risk Historical Records", or HRHR. EDR's HRHR effort presents unique and sometimes proprietary data about past sites and operations that typically create environmental concerns, but may not show up in current government records searches.

Date of Government Version: N/A Date Data Arrived at EDR: N/A Date Made Active in Reports: N/A Number of Days to Update: N/A Source: EDR, Inc. Telephone: N/A Last EDR Contact: N/A Next Scheduled EDR Contact: N/A Data Release Frequency: Varies

EDR RECOVERED GOVERNMENT ARCHIVES

Exclusive Recovered Govt. Archives

RGA PART 201: Recovered Government Archive State Hazardous Waste Facilities List The EDR Recovered Government Archive State Hazardous Waste database provides a list of SHWS incidents derived from historical databases and includes many records that no longer appear in current government lists. Compiled from Records formerly available from the Department of Environmental Quality in Michigan.

Date of Government Version: N/A	Source: Department of Environment, Great Lakes, and Energy
Date Data Arrived at EDR: 07/01/2013	Telephone: N/A
Date Made Active in Reports: 12/24/2013	Last EDR Contact: 06/01/2012
Number of Days to Update: 176	Next Scheduled EDR Contact: N/A
	Data Release Frequency: Varies

RGA LF: Recovered Government Archive Solid Waste Facilities List

The EDR Recovered Government Archive Landfill database provides a list of landfills derived from historical databases and includes many records that no longer appear in current government lists. Compiled from Records formerly available from the Department of Environmental Quality in Michigan.

Date of Government Version: N/A	Source: Department of Environment, Great Lakes, and Energy
Date Data Arrived at EDR: 07/01/2013	Telephone: N/A
Date Made Active in Reports: 01/13/2014	Last EDR Contact: 06/01/2012
Number of Days to Update: 196	Next Scheduled EDR Contact: N/A
	Data Release Frequency: Varies

RGA LUST: Recovered Government Archive Leaking Underground Storage Tank The EDR Recovered Government Archive Leaking Underground Storage Tank database provides a list of LUST incidents derived from historical databases and includes many records that no longer appear in current government lists. Compiled from Records formerly available from the Department of Environmental Quality in Michigan.

Date of Government Version: N/A Date Data Arrived at EDR: 07/01/2013 Date Made Active in Reports: 12/24/2013 Number of Days to Update: 176 Source: Department of Environment, Great Lakes, and Energy Telephone: N/A Last EDR Contact: 06/01/2012 Next Scheduled EDR Contact: N/A Data Release Frequency: Varies

OTHER DATABASE(S)

Depending on the geographic area covered by this report, the data provided in these specialty databases may or may not be complete. For example, the existence of wetlands information data in a specific report does not mean that all wetlands in the area covered by the report are included. Moreover, the absence of any reported wetlands information does not necessarily mean that wetlands do not exist in the area covered by the report.

Facility and manifest data. Manifest is a docu transporters to a tsd facility.	ment that lists and tracks hazardous waste from the generator through
Date of Government Version: 11/11/2021 Date Data Arrived at EDR: 11/12/2021 Date Made Active in Reports: 02/01/2022 Number of Days to Update: 81	Source: Department of Energy & Environmental Protection Telephone: 860-424-3375 Last EDR Contact: 02/11/2022 Next Scheduled EDR Contact: 05/23/2022 Data Release Frequency: No Update Planned
NJ MANIFEST: Manifest Information Hazardous waste manifest information.	
Date of Government Version: 12/31/2018 Date Data Arrived at EDR: 04/10/2019 Date Made Active in Reports: 05/16/2019 Number of Days to Update: 36	Source: Department of Environmental Protection Telephone: N/A Last EDR Contact: 04/07/2022 Next Scheduled EDR Contact: 07/18/2022 Data Release Frequency: Annually
NY MANIFEST: Facility and Manifest Data Manifest is a document that lists and tracks h facility.	azardous waste from the generator through transporters to a TSD
Date of Government Version: 01/01/2019 Date Data Arrived at EDR: 10/29/2021 Date Made Active in Reports: 01/19/2022 Number of Days to Update: 82	Source: Department of Environmental Conservation Telephone: 518-402-8651 Last EDR Contact: 01/28/2022 Next Scheduled EDR Contact: 05/09/2022 Data Release Frequency: Quarterly
PA MANIFEST: Manifest Information Hazardous waste manifest information.	
Date of Government Version: 06/30/2018 Date Data Arrived at EDR: 07/19/2019 Date Made Active in Reports: 09/10/2019 Number of Days to Update: 53	Source: Department of Environmental Protection Telephone: 717-783-8990 Last EDR Contact: 04/08/2022 Next Scheduled EDR Contact: 07/25/2022 Data Release Frequency: Annually
RI MANIFEST: Manifest information Hazardous waste manifest information	
Date of Government Version: 12/31/2020 Date Data Arrived at EDR: 11/30/2021 Date Made Active in Reports: 02/18/2022 Number of Days to Update: 80	Source: Department of Environmental Management Telephone: 401-222-2797 Last EDR Contact: 02/14/2022 Next Scheduled EDR Contact: 05/30/2022 Data Release Frequency: Annually
WI MANIFEST: Manifest Information Hazardous waste manifest information.	
Date of Government Version: 05/31/2018 Date Data Arrived at EDR: 06/19/2019 Date Made Active in Reports: 09/03/2019 Number of Days to Update: 76	Source: Department of Natural Resources Telephone: N/A Last EDR Contact: 03/02/2022 Next Scheduled EDR Contact: 06/20/2022 Data Release Frequency: Annually
	, Petrochemicals, Gas Liquids (LPG/NGL), and Specialty e (Natural Gas. Gas Liquids (LPG/NGL), and Specialty Gases

Petroleum Bundle (Crude Oil, Refined Products, Petrochemicals, Gas Liquids (LPG/NGL), and Specialty Gases (Miscellaneous)) N = Natural Gas Bundle (Natural Gas, Gas Liquids (LPG/NGL), and Specialty Gases (Miscellaneous)). This map includes information copyrighted by Endeavor Business Media. This information is provided on a best effort basis and Endeavor Business Media does not guarantee its accuracy nor warrant its fitness for any particular purpose. Such information has been reprinted with the permission of Endeavor Business Media.

Electric Power Transmission Line Data

Source: Endeavor Business Media

This map includes information copyrighted by Endeavor Business Media. This information is provided on a best effort basis and Endeavor Business Media does not guarantee its accuracy nor warrant its fitness for any particular purpose. Such information has been reprinted with the permission of Endeavor Business Media.

Sensitive Receptors: There are individuals deemed sensitive receptors due to their fragile immune systems and special sensitivity to environmental discharges. These sensitive receptors typically include the elderly, the sick, and children. While the location of all sensitive receptors cannot be determined, EDR indicates those buildings and facilities - schools, daycares, hospitals, medical centers, and nursing homes - where individuals who are sensitive receptors are likely to be located.

AHA Hospitals:

Source: American Hospital Association, Inc.

Telephone: 312-280-5991

The database includes a listing of hospitals based on the American Hospital Association's annual survey of hospitals.

Medical Centers: Provider of Services Listing

Source: Centers for Medicare & Medicaid Services

Telephone: 410-786-3000

A listing of hospitals with Medicare provider number, produced by Centers of Medicare & Medicaid Services,

a federal agency within the U.S. Department of Health and Human Services.

Nursing Homes

Source: National Institutes of Health

Telephone: 301-594-6248

Information on Medicare and Medicaid certified nursing homes in the United States.

Public Schools

Source: National Center for Education Statistics

Telephone: 202-502-7300

The National Center for Education Statistics' primary database on elementary

and secondary public education in the United States. It is a comprehensive, annual, national statistical database of all public elementary and secondary schools and school districts, which contains data that are

comparable across all states.

Private Schools

Source: National Center for Education Statistics Telephone: 202-502-7300

The National Center for Education Statistics' primary database on private school locations in the United States.

Daycare Centers: Day Care Centers, Group & Family Homes

Source: Bureau of REgulatory Services Telephone: 517-373-8300

Flood Zone Data: This data was obtained from the Federal Emergency Management Agency (FEMA). It depicts 100-year and 500-year flood zones as defined by FEMA. It includes the National Flood Hazard Layer (NFHL) which incorporates Flood Insurance Rate Map (FIRM) data and Q3 data from FEMA in areas not covered by NFHL.

Source: FEMA Telephone: 877-336-2627 Date of Government Version: 2003, 2015

NWI: National Wetlands Inventory. This data, available in select counties across the country, was obtained by EDR in 2002, 2005 and 2010 from the U.S. Fish and Wildlife Service.

State Wetlands Data: Wetlands Inventory Source: Department of Natural Resources Telephone: 517-241-2254

Current USGS 7.5 Minute Topographic Map Source: U.S. Geological Survey

STREET AND ADDRESS INFORMATION

 \hat{A} 2015 TomTom North America, Inc. All rights reserved. This material is proprietary and the subject of copyright protection and other intellectual property rights owned by or licensed to Tele Atlas North America, Inc. The use of this material is subject to the terms of a license agreement. You will be held liable for any unauthorized copying or disclosure of this material.

GEOCHECK ®- PHYSICAL SETTING SOURCE ADDENDUM

TARGET PROPERTY ADDRESS

BLUE WATER BRIDGE PLAZA PROJECT 1410 ELMWOOD STREET PORT HURON, MI 48060

TARGET PROPERTY COORDINATES

Latitude (North):	42.998959 - 42 59' 56.25"	
Longitude (West):	82.435857 - 82^ 26' 9.09"	
Universal Tranverse Mercator:	Zone 17	
UTM X (Meters):	382959.5	
UTM Y (Meters):	4761484.5	
Elevation:	601 ft. above sea level	

USGS TOPOGRAPHIC MAP

Target Property Map:	14450102 PORT HURON, MI
Version Date:	2019
North Map:	14457545 LAKEPORT, MI
Version Date:	2019

EDR's GeoCheck Physical Setting Source Addendum is provided to assist the environmental professional in forming an opinion about the impact of potential contaminant migration.

Assessment of the impact of contaminant migration generally has two principle investigative components:

- Groundwater flow direction, and
 Groundwater flow velocity.

Groundwater flow direction may be impacted by surface topography, hydrology, hydrogeology, characteristics of the soil, and nearby wells. Groundwater flow velocity is generally impacted by the nature of the geologic strata.

GEOCHECK[®] - PHYSICAL SETTING SOURCE SUMMARY

GROUNDWATER FLOW DIRECTION INFORMATION

Groundwater flow direction for a particular site is best determined by a qualified environmental professional using site-specific well data. If such data is not reasonably ascertainable, it may be necessary to rely on other sources of information, such as surface topographic information, hydrologic information, hydrogeologic data collected on nearby properties, and regional groundwater flow information (from deep aquifers).

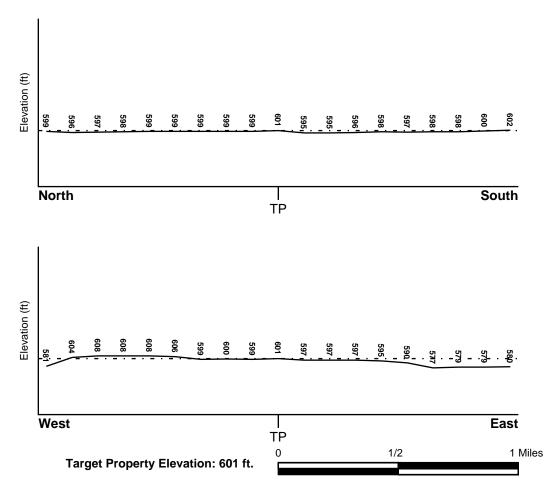
TOPOGRAPHIC INFORMATION

Surface topography may be indicative of the direction of surficial groundwater flow. This information can be used to assist the environmental professional in forming an opinion about the impact of nearby contaminated properties or, should contamination exist on the target property, what downgradient sites might be impacted.

TARGET PROPERTY TOPOGRAPHY

General Topographic Gradient: General SSE

SURROUNDING TOPOGRAPHY: ELEVATION PROFILES



Source: Topography has been determined from the USGS 7.5' Digital Elevation Model and should be evaluated on a relative (not an absolute) basis. Relative elevation information between sites of close proximity should be field verified.

GEOCHECK[®] - PHYSICAL SETTING SOURCE SUMMARY

HYDROLOGIC INFORMATION

Surface water can act as a hydrologic barrier to groundwater flow. Such hydrologic information can be used to assist the environmental professional in forming an opinion about the impact of nearby contaminated properties or, should contamination exist on the target property, what downgradient sites might be impacted.

Refer to the Physical Setting Source Map following this summary for hydrologic information (major waterways and bodies of water).

FEMA FLOOD ZONE

Flood Plain Panel at Target Property	FEMA Source Type
26147C0356D	FEMA FIRM Flood data
Additional Panels in search area:	FEMA Source Type
26147C0245D 26147C0239D 26147C0352D	FEMA FIRM Flood data FEMA FIRM Flood data FEMA FIRM Flood data
NATIONAL WETLAND INVENTORY	
NWI Quad at Target Property	NWI Electronic Data Coverage
PORT HURON	YES - refer to the Overview Map and Detail Map

HYDROGEOLOGIC INFORMATION

Hydrogeologic information obtained by installation of wells on a specific site can often be an indicator of groundwater flow direction in the immediate area. Such hydrogeologic information can be used to assist the environmental professional in forming an opinion about the impact of nearby contaminated properties or, should contamination exist on the target property, what downgradient sites might be impacted.

Site-Specific Hydrogeological Data*:		
Search Radius:	1.25 miles	
Status:	Not found	

AQUIFLOW®

Search Radius: 1.000 Mile.

EDR has developed the AQUIFLOW Information System to provide data on the general direction of groundwater flow at specific points. EDR has reviewed reports submitted by environmental professionals to regulatory authorities at select sites and has extracted the date of the report, groundwater flow direction as determined hydrogeologically, and the depth to water table.

MAP ID Not Reported LOCATION FROM TP GENERAL DIRECTION GROUNDWATER FLOW

GROUNDWATER FLOW VELOCITY INFORMATION

Groundwater flow velocity information for a particular site is best determined by a qualified environmental professional using site specific geologic and soil strata data. If such data are not reasonably ascertainable, it may be necessary to rely on other sources of information, including geologic age identification, rock stratigraphic unit and soil characteristics data collected on nearby properties and regional soil information. In general, contaminant plumes move more quickly through sandy-gravelly types of soils than silty-clayey types of soils.

GEOLOGIC INFORMATION IN GENERAL AREA OF TARGET PROPERTY

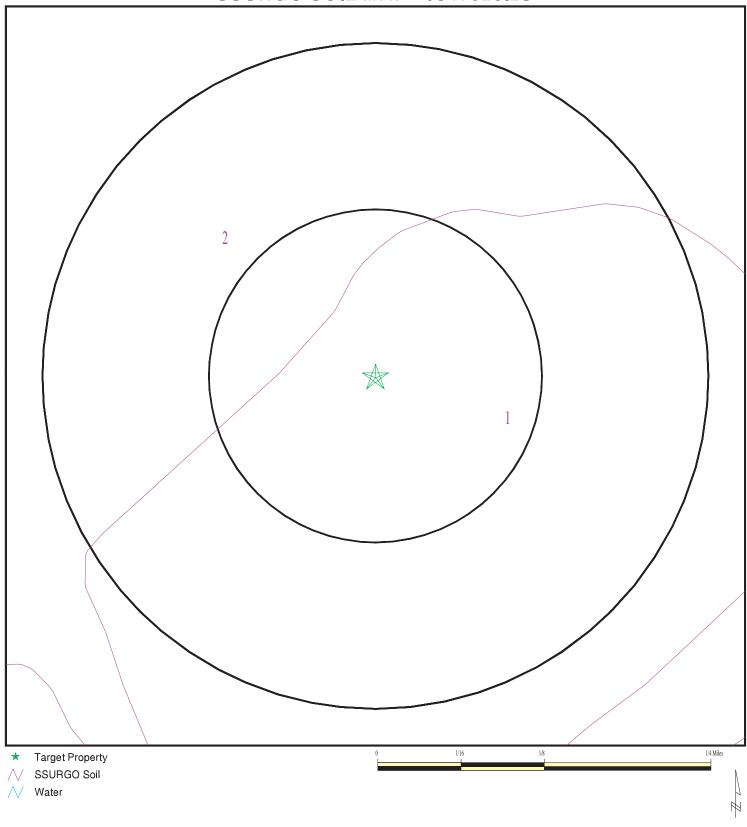
Geologic information can be used by the environmental professional in forming an opinion about the relative speed at which contaminant migration may be occurring.

ROCK STRATIGRAPHIC UNIT

GEOLOGIC AGE IDENTIFICATION

Era:	Paleozoic	Category:	Stratified Sequence
System:	Devonian		
Series:	Upper Devonian		
Code:	D3 (decoded above as Era, System & Se	eries)	

Geologic Age and Rock Stratigraphic Unit Source: P.G. Schruben, R.E. Arndt and W.J. Bawiec, Geology of the Conterminous U.S. at 1:2,500,000 Scale - a digital representation of the 1974 P.B. King and H.M. Beikman Map, USGS Digital Data Series DDS - 11 (1994).



SITE NAME:	Blue Water Bridge Plaza Project
ADDRESS:	1410 Elmwood Štreet
	Port Huron MI 48060
LAT/LONG:	42.998959 / 82.435857

CLIENT: CONTACT: INQUIRY #: DATE:	WSP Adam Heft 6947026.2s April 19, 2022 4:41 pm			
Copyright © 2022 EDR, Inc. © 2015 TomTom Rel. 2015.				

DOMINANT SOIL COMPOSITION IN GENERAL AREA OF TARGET PROPERTY

The U.S. Department of Agriculture's (USDA) Soil Conservation Service (SCS) leads the National Cooperative Soil Survey (NCSS) and is responsible for collecting, storing, maintaining and distributing soil survey information for privately owned lands in the United States. A soil map in a soil survey is a representation of soil patterns in a landscape. The following information is based on Soil Conservation Service SSURGO data.

Soil Map ID: 1	
Soil Component Name:	Londo
Soil Surface Texture:	loam
Hydrologic Group:	Class C - Slow infiltration rates. Soils with layers impeding downward movement of water, or soils with moderately fine or fine textures.
Soil Drainage Class:	Somewhat poorly drained
Hydric Status: Partially hydric	
Corrosion Potential - Uncoated Steel:	High
Depth to Bedrock Min:	> 0 inches
Depth to Watertable Min:	> 46 inches

	Soil Layer Information						
	Boundary		Classification		Saturated hydraulic		
Layer	Upper	Lower	Soil Texture Class	AASHTO Group	Unified Soil	conductivity micro m/sec	Soil Reaction (pH)
1	0 inches	7 inches	loam	Silt-Clay Materials (more than 35 pct. passing No. 200), Silty Soils.	FINE-GRAINED SOILS, Silts and Clays (liquid limit less than 50%), Lean Clay	Max: 14 Min: 1.4	Max: 8.4 Min: 7.9
2	7 inches	18 inches	clay loam	Silt-Clay Materials (more than 35 pct. passing No. 200), Silty Soils.	FINE-GRAINED SOILS, Silts and Clays (liquid limit less than 50%), Lean Clay	Max: 14 Min: 1.4	Max: 8.4 Min: 7.9
3	18 inches	61 inches	loam	Silt-Clay Materials (more than 35 pct. passing No. 200), Silty Soils.	FINE-GRAINED SOILS, Silts and Clays (liquid limit less than 50%), Lean Clay	Max: 14 Min: 1.4	Max: 8.4 Min: 7.9

Soil Map ID: 2

Soil Component Name:	Wainola
Soil Surface Texture:	fine sand
Hydrologic Group:	Class B - Moderate infiltration rates. Deep and moderately deep, moderately well and well drained soils with moderately coarse textures.
Soil Drainage Class:	Somewhat poorly drained
Hydric Status: Partially hydric	
Corrosion Potential - Uncoated Steel:	Low
Depth to Bedrock Min:	> 0 inches
Depth to Watertable Min:	> 0 inches

Soil Layer Information							
	Boundary		Classification		Saturated hydraulic		
Layer	Upper	Lower	Soil Texture Class	AASHTO Group	Unified Soil	conductivity micro m/sec	Soil Reaction (pH)
1	0 inches	9 inches	fine sand	Granular materials (35 pct. or less passing No. 200), Silty, or Clayey Gravel and Sand.	COARSE-GRAINED SOILS, Sands, Sands with fines, Silty Sand.	Max: 141 Min: 42	Max: 8.4 Min: 6.6
2	9 inches	37 inches	fine sand	Granular materials (35 pct. or less passing No. 200), Silty, or Clayey Gravel and Sand.	COARSE-GRAINED SOILS, Sands, Sands with fines, Silty Sand.	Max: 141 Min: 42	Max: 8.4 Min: 6.6
3	37 inches	61 inches	fine sand	Granular materials (35 pct. or less passing No. 200), Silty, or Clayey Gravel and Sand.	COARSE-GRAINED SOILS, Sands, Sands with fines, Silty Sand.	Max: 141 Min: 42	Max: 8.4 Min: 6.6

LOCAL / REGIONAL WATER AGENCY RECORDS

EDR Local/Regional Water Agency records provide water well information to assist the environmental professional in assessing sources that may impact ground water flow direction, and in forming an opinion about the impact of contaminant migration on nearby drinking water wells.

WELL SEARCH DISTANCE INFORMATION

DATABASE	SEARCH DISTANCE (miles)
Federal USGS	1.000
Federal FRDS PWS	Nearest PWS within 1 mile
State Database	1.000

FEDERAL USGS WELL INFORMATION

		LOCATION
MAP ID	WELL ID	FROM TP
1	USGS40000484500	1/2 - 1 Mile NE

FEDERAL FRDS PUBLIC WATER SUPPLY SYSTEM INFORMATION

MAP ID	WELL ID	LOCATION FROM TP
No PWS System Found		

Note: PWS System location is not always the same as well location.

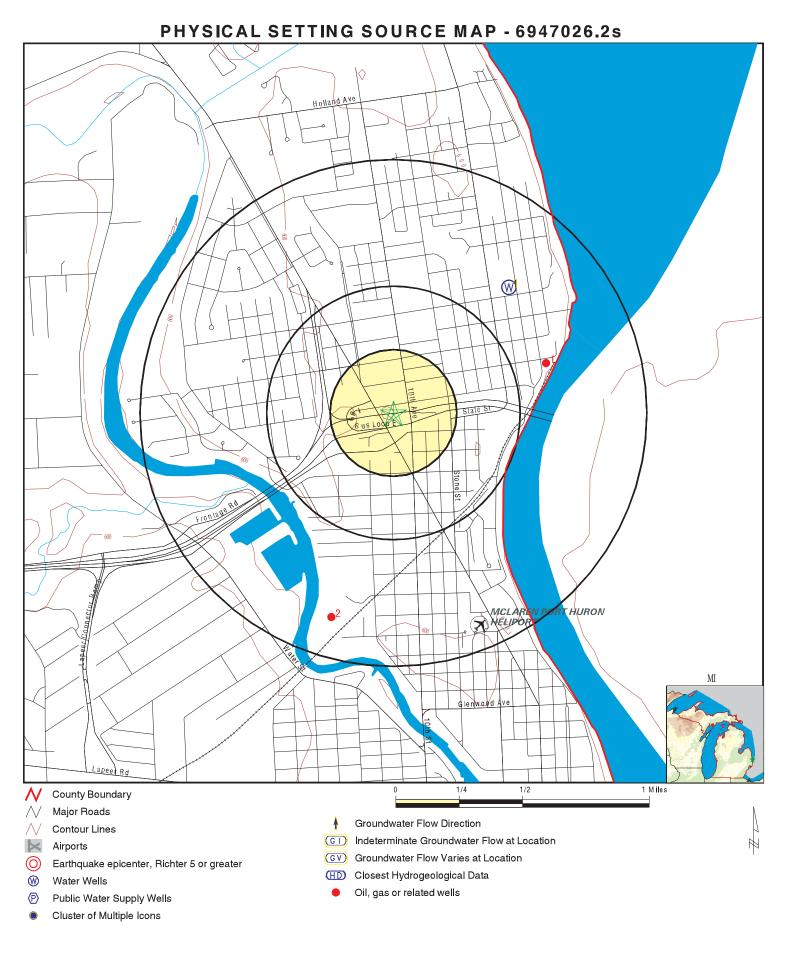
STATE DATABASE WELL INFORMATION

		LOCATION
MAP ID	WELL ID	FROM TP
No Wells Found		

OTHER STATE DATABASE INFORMATION

STATE OIL/GAS WELL INFORMATION

MAP ID	WELL ID	LOCATION FROM TP
1	MIOG12000084305	1/2 - 1 Mile ENE
2	MIOG12000084341	1/2 - 1 Mile SSW



ADDRESS:		6947026.2s April 19, 2022 4:41 pm
	Copyrig	iht © 2022 EDR, Inc. © 2015 TomTom Rel. 2015.

GEOCHECK®- PHYSICAL SETTING SOURCE MAP FINDINGS

Map ID Direction Distance Elevation			Database	EDR ID Number
1 NE 1/2 - 1 Mile Lower			FED USGS	USGS40000484500
Organization ID:	USGS-MI	Organization Name:	USG	S Michigan Water Science Cente
Monitor Location:	07N 17E 35BDD01 ST. C	LAIR CO (PALMER PARK, G1)		
Туре:	Well	Description:	Not F	Reported
HUC:	04090001	Drainage Area:	Not F	Reported
Drainage Area Units:	Not Reported	Contrib Drainage Area:	Not F	Reported
Contrib Drainage Area Unts:	Not Reported	Aquifer:	Not F	Reported
Formation Type:	Not Reported	Aquifer Type:		Reported
Construction Date:	Not Reported	Well Depth:	31	
Well Depth Units:	ft	Well Hole Depth:	34	
Well Hole Depth Units:	ft			

GEOCHECK®- PHYSICAL SETTING SOURCE MAP FINDINGS

Map ID Direction Distance

Database

EDR ID Number

MIOG12000084341

1 ÊNE 1/2 - 1 Mile

API Well #: Completion: Well Status: Slant: True Vertical Depth: Formation Tops: **Production Formation:** Lease Name: Operator #: Company Name: Surface Owner: Federally Owned Land: Plug Date:

21147004619000 0 **Plugging Approved** V 0 Not Reported DUNDEE(G) **Draper Manufacturing** 6142 Draper Manufacturing Co Not Reported 0 Not Reported

OIL_GAS MIOG12000084305

- Total Depth Drilled: Deepest Formation: Production Unit #: 1
- State Owned Land: Permit Date: H2S Concentration:

Permit #:

Well Type:

Bore Type:

Field Name:

Well #:

461 Not Reported Pre-Permit 575 DUNDEE Port Huron Not Reported

0 Not Reported 0

OIL_GAS

555

2 รรพ 1/2 - 1 Mile

API Well #: 21147005559000 Completion: 0 Well Status: **Plugging Approved** Slant: V True Vertical Depth: 0 Not Reported Formation Tops: Production Formation: Not Reported Lease Name: Michigan Sulfite Fiber Operator #: 6204 Company Name: Michigan Sulfite Fiber Co Surface Owner: Not Reported Federally Owned Land: 0 Plug Date: Not Reported

Permit #: Well Type: Bore Type: Total Depth Drilled: **Deepest Formation:** Field Name: Production Unit #: Well #: State Owned Land:

Not Reported Pre-Permit 0 Not Reported Not Reported Not Reported 1

0 Permit Date: Not Reported H2S Concentration: 0

```
TC6947026.2s Page A-11
```

GEOCHECK[®] - PHYSICAL SETTING SOURCE MAP FINDINGS RADON

AREA RADON INFORMATION

State Database: MI Radon

Radon Test Results

Zipcode Test Date		LT Sign	Result
48060	2/24/2008		0.3
48060 48060	3/24/2008 3/5/1997	< <	0.3
			0.3
48060	5/29/2007 11/7/2006	<	0.3
48060 48060	11/2/2006	< <	0.3
48060	11/20/2006	<	0.3
48060	8/22/2005	<	0.3
48060	2/17/2006	<	0.3
48060	3/22/2004		0.5
48060	2/9/2004		0.5
48060	6/16/2006		0.5
48060	11/1/2001	<	0.3
48060	7/14/2004	<	0.3
48060	12/3/2001	<	0.3
48060	1/30/2006	<	0.3
48060	2/16/1995		0.4
48060	1/23/1995		0.4
48060	4/25/1994		0.4
48060	5/22/2009	<	0.3
48060	3/6/2004	<	0.3
48060	5/24/2002	<	0.3
48060	1/18/2006	<	0.3
48060	1/11/2006	<	0.3
48060	2/6/2007	<	0.3
48060	4/25/1997	<	0.3
48060	6/30/1997	<	0.3
48060	8/4/1997	<	0.3
48060	3/27/1999		0.8
48060	12/9/1996		0.8
48060	5/7/1997		
48060	6/13/2003		
48060	2/10/1997		
48060	1/11/1997		
48060	4/27/2006		0.6
48060	10/18/2008		0.7
48060	6/11/2007		0.8
48060	12/3/2007		0.8
48060	2/15/2008		0.8
48060	4/2/2001		0.7
48060	11/24/2007		0.9
48060	7/30/2009		0.7
48060	1/19/2010		0.8 0.8
48060	1/29/2010	1/29/2010	
48060	1/5/2010	1/5/2010	
48060	2/9/2009	2/9/2009	
48060	11/12/1996		0.5
48060			

GEOCHECK[®] - PHYSICAL SETTING SOURCE MAP FINDINGS RADON

AREA RADON INFORMATION

	44/40/4000		0.5
49060	11/19/1996		0.5
48060	11/23/1996 2/28/1997		0.5 0.7
48060 48060	2/2/1997		0.7
48060	7/6/2002		0.5
48060	11/18/1998		1.5
48060	11/8/1996		1.5
48060	2/18/2000		1.5
48060	3/20/1995		1.5
48060	11/19/2001		1.4
48060	12/14/2009		1.4
48060	5/26/2007		1.4
48060	12/4/2006		1.3
48060	12/6/1996		1.2
48060	11/30/1993		1.3
48060	3/27/2007		1.2
48060	12/16/2000		1.2
48060	11/24/2004		1.2
48060	1/17/2006		1.2
48060	7/31/2006		1.2
48060	11/25/2000		1.2
48060	11/13/2006		1.0
48060	5/18/1998		1.9
48060	10/11/2008		1.8
48060	10/26/2009		1.8
48060	12/4/2006		1.8
48060	8/21/2009		1.7
48060	12/20/1996		1.6
48060	1/26/2009	<	0.3
48060	12/5/2006		4.6
48060	3/3/2007		4.7
48060	8/24/2009		5.3
48060	1/16/2007		4.8
48060	11/24/2007		4.8
48060	4/11/2007		2.0
48060	4/21/2000		2.0
48060	4/5/2007		2.4
48060	11/10/1994		2.2
48060	3/1/2007 2/13/2008		3.0
48060			3.0 2.8
48060 48060	11/9/2002 12/4/2006		2.8
48060	5/13/2006		2.7
48060	11/30/1993	<	0.3
48060	2/10/1994	<	0.3
48060	11/30/1993	<	0.3
48060	2/14/1995	<	0.3
48060	2/19/2000	<	0.3
48060	10/15/2007		3.1
48060	3/23/2009	<	0.3
48060	6/25/2004	-	3.0
48060	4/24/2009	<	0.3
48060	11/30/1993		3.4

AREA RADON INFORMATION

Federal EPA Radon Zone for ST CLAIR County: 3

Note: Zone 1 indoor average level > 4 pCi/L. : Zone 2 indoor average level >= 2 pCi/L and <= 4 pCi/L. : Zone 3 indoor average level < 2 pCi/L.

Federal Area Radon Information for Zip Code: 48060

Number of sites tested: 11

Area	Average Activity	% <4 pCi/L	% 4-20 pCi/L	% >20 pCi/L
Living Area - 1st Floor	0.673 pCi/L	100%	0%	0%
Living Area - 2nd Floor	Not Reported	Not Reported	Not Reported	Not Reported
Basement	1.290 pCi/L	100%	0%	0%

TOPOGRAPHIC INFORMATION

USGS 7.5' Digital Elevation Model (DEM)

Source: United States Geologic Survey

EDR acquired the USGS 7.5' Digital Elevation Model in 2002 and updated it in 2006. The 7.5 minute DEM corresponds to the USGS 1:24,000- and 1:25,000-scale topographic quadrangle maps. The DEM provides elevation data with consistent elevation units and projection.

Current USGS 7.5 Minute Topographic Map Source: U.S. Geological Survey

HYDROLOGIC INFORMATION

Flood Zone Data: This data was obtained from the Federal Emergency Management Agency (FEMA). It depicts 100-year and 500-year flood zones as defined by FEMA. It includes the National Flood Hazard Layer (NFHL) which incorporates Flood Insurance Rate Map (FIRM) data and Q3 data from FEMA in areas not covered by NFHL.

Source: FEMA Telephone: 877-336-2627 Date of Government Version: 2003, 2015

NWI: National Wetlands Inventory. This data, available in select counties across the country, was obtained by EDR in 2002, 2005 and 2010 from the U.S. Fish and Wildlife Service.

State Wetlands Data: Wetlands Inventory

Source: Department of Natural Resources Telephone: 517-241-2254

HYDROGEOLOGIC INFORMATION

AQUIFLOW^R Information System

Source: EDR proprietary database of groundwater flow information

EDR has developed the AQUIFLOW Information System (AIS) to provide data on the general direction of groundwater flow at specific points. EDR has reviewed reports submitted to regulatory authorities at select sites and has extracted the date of the report, hydrogeologically determined groundwater flow direction and depth to water table information.

GEOLOGIC INFORMATION

Geologic Age and Rock Stratigraphic Unit

Source: P.G. Schruben, R.E. Arndt and W.J. Bawiec, Geology of the Conterminous U.S. at 1:2,500,000 Scale - A digital representation of the 1974 P.B. King and H.M. Beikman Map, USGS Digital Data Series DDS - 11 (1994).

STATSGO: State Soil Geographic Database

Source: Department of Agriculture, Natural Resources Conservation Service (NRCS) The U.S. Department of Agriculture's (USDA) Natural Resources Conservation Service (NRCS) leads the national Conservation Soil Survey (NCSS) and is responsible for collecting, storing, maintaining and distributing soil survey information for privately owned lands in the United States. A soil map in a soil survey is a representation of soil patterns in a landscape. Soil maps for STATSGO are compiled by generalizing more detailed (SSURGO) soil survey maps.

SSURGO: Soil Survey Geographic Database

Source: Department of Agriculture, Natural Resources Conservation Service (NRCS) Telephone: 800-672-5559

SSURGO is the most detailed level of mapping done by the Natural Resources Conservation Service, mapping scales generally range from 1:12,000 to 1:63,360. Field mapping methods using national standards are used to construct the soil maps in the Soil Survey Geographic (SSURGO) database. SSURGO digitizing duplicates the original soil survey maps. This level of mapping is designed for use by landowners, townships and county natural resource planning and management.

PHYSICAL SETTING SOURCE RECORDS SEARCHED

LOCAL / REGIONAL WATER AGENCY RECORDS

FEDERAL WATER WELLS

PWS: Public Water Systems

Source: EPA/Office of Drinking Water

Telephone: 202-564-3750

Public Water System data from the Federal Reporting Data System. A PWS is any water system which provides water to at least 25 people for at least 60 days annually. PWSs provide water from wells, rivers and other sources.

PWS ENF: Public Water Systems Violation and Enforcement Data

Source: EPA/Office of Drinking Water

Telephone: 202-564-3750

Violation and Enforcement data for Public Water Systems from the Safe Drinking Water Information System (SDWIS) after August 1995. Prior to August 1995, the data came from the Federal Reporting Data System (FRDS).

USGS Water Wells: USGS National Water Inventory System (NWIS) This database contains descriptive information on sites where the USGS collects or has collected data on surface water and/or groundwater. The groundwater data includes information on wells, springs, and other sources of groundwater.

STATE RECORDS

Water Well Data

Source: Department of Environmental Quality

Telephone: 517-335-9218
 The data in this file was obtained from Wellogic, the Michigan Department of Environmental Quality Statewide Groundwater Database (SGWD). Wellogic contains approximately 425,000 water well records found within the State of Michigan, and although it represents the best available data, it cannot be considered a complete database of all the wells or well records in existence. Locations of verified municipal and private water well sites compiled from Michigan

Department of Public Health, Water Well and Pump Records. Available in the following MI counties: Calhoun, Eaton, Genesee, Ingham, Jackson, Kalamazoo, Kent, Midland, Muskegon, Oakland, Ottawaw, Saginaw, St. Clair, Washtenaw.

OTHER STATE DATABASE INFORMATION

Michigan Oil and Gas Wells Source: Department of Environmental Quality Telephone: 517-241-1528 Locations of oil and gas wells are compiled from permit records on file at the Geological Survey Division (GSD), Michigan Department of Natural Resources.

RADON

State Database: MI Radon Source: Department of Environmental Quality Telephone: 517-335-9551 Radon Test Results

Michigan Radon Test Results

Source: Department of Environmental Quality Telephone: 517-335-8037 These results are from test kits distributed by the local health departments and used by Michigan residents. There is no way of knowing whether the devices were used properly, whether there are duplicates (or repeat verification) test (i.e., more than one sample per home), etc.

Area Radon Information

Source: USGS

Telephone: 703-356-4020

The National Radon Database has been developed by the U.S. Environmental Protection Agency

(USEPA) and is a compilation of the EPA/State Residential Radon Survey and the National Residential Radon Survey. The study covers the years 1986 - 1992. Where necessary data has been supplemented by information collected at private sources such as universities and research institutions.

PHYSICAL SETTING SOURCE RECORDS SEARCHED

EPA Radon Zones Source: EPA Telephone: 703-356-4020 Sections 307 & 309 of IRAA directed EPA to list and identify areas of U.S. with the potential for elevated indoor radon levels.

OTHER

Airport Landing Facilities: Private and public use landing facilities Source: Federal Aviation Administration, 800-457-6656

Epicenters: World earthquake epicenters, Richter 5 or greater Source: Department of Commerce, National Oceanic and Atmospheric Administration

Earthquake Fault Lines: The fault lines displayed on EDR's Topographic map are digitized quaternary faultlines, prepared in 1975 by the United State Geological Survey

STREET AND ADDRESS INFORMATION

© 2015 TomTom North America, Inc. All rights reserved. This material is proprietary and the subject of copyright protection and other intellectual property rights owned by or licensed to Tele Atlas North America, Inc. The use of this material is subject to the terms of a license agreement. You will be held liable for any unauthorized copying or disclosure of this material.

APPENDIX C: AERIAL PHOTOGRAPHS

Blue Water Bridge Plaza Project

1410 Elmwood Street Port Huron, MI 48060

Inquiry Number: 6947026.8 April 21, 2022

The EDR Aerial Photo Decade Package



6 Armstrong Road, 4th floor Shelton, CT 06484 Toll Free: 800.352.0050 www.edrnet.com

Site Name:

Client Name:

04/21/22

Blue Water Bridge Plaza Projec 1410 Elmwood Street Port Huron, MI 48060 EDR Inquiry # 6947026.8 WSP 6011 W. St. Joseph Hwy, Suite 400 LANSING, MI 48917 Contact: Adam Heft



Environmental Data Resources, Inc. (EDR) Aerial Photo Decade Package is a screening tool designed to assist environmental professionals in evaluating potential liability on a target property resulting from past activities. EDR's professional researchers provide digitally reproduced historical aerial photographs, and when available, provide one photo per decade.

Search Results:				
<u>Year</u>	<u>Scale</u>	Details	Source	
2016	1"=500'	Flight Year: 2016	USDA/NAIP	
2012	1"=500'	Flight Year: 2012	USDA/NAIP	
2009	1"=500'	Flight Year: 2009	USDA/NAIP	
2006	1"=500'	Flight Year: 2006	USDA/NAIP	
1999	1"=500'	Acquisition Date: April 07, 1999	USGS/DOQQ	
1987	1"=500'	Flight Date: June 17, 1987	USDA	
1976	1"=500'	Flight Date: August 03, 1976	USGS	
1973	1"=500'	Flight Date: December 01, 1973	USGS	
1967	1"=500'	Flight Date: April 08, 1967	USGS	
1964	1"=500'	Flight Date: July 26, 1964	USDA	
1957	1"=500'	Flight Date: June 04, 1957	USDA	
1941	1"=500'	Flight Date: August 06, 1941	USDA	
1937	1"=500'	Flight Date: August 03, 1937	USGS	

When delivered electronically by EDR, the aerial photo images included with this report are for ONE TIME USE ONLY. Further reproduction of these aerial photo images is prohibited without permission from EDR. For more information contact your EDR Account Executive.

Disclaimer - Copyright and Trademark Notice

This Report contains certain information obtained from a variety of public and other sources reasonably available to Environmental Data Resources, Inc. It cannot be concluded from this Report that coverage information for the target and surrounding properties does not exist from other sources. NO WARRANTY EXPRESSED OR IMPLIED, IS MADE WHATSOEVER IN CONNECTION WITH THIS REPORT. ENVIRONMENTAL DATA RESOURCES, INC. SPECIFICALLY DISCLAIMS THE MAKING OF ANY SUCH WARRANTIES, INCLUDING WITHOUT LIMITATION, MERCHANTABILITY OR FITNESS FOR A PARTICULAR USE OR PURPOSE. ALL RISK IS ASSUMED BY THE USER. IN NO EVENT SHALL ENVIRONMENTAL DATA RESOURCES, INC. BE LIABLE TO ANYONE, WHETHER ARISING OUT OF ERRORS OR OMISSIONS, NEGLIGENCE, ACCIDENT OR ANY OTHER CAUSE, FOR ANY LOSS OF DAMAGE, INCLUDING, WITHOUT LIMITATION, SPECIAL, INCIDENTAL, CONSEQUENTIAL, OR EXEMPLARY DAMAGES. ANY LIABILITY ON THE PART OF ENVIRONMENTAL DATA RESOURCES, INC. IS STRICTLY LIMITED TO A REFUND OF THE AMOUNT PAID FOR THIS REPORT. Purchaser accepts this Report "AS IS". Any analyses, estimates, ratings, environmental risk levels or risk codes provided in this Report are provided for illustrative purposes only, and are not intended to provide, nor should they be interpreted as providing any facts regarding, or prediction or forecast of, any environmental risk for any property. Only a Phase I Environmental risk for any property is not to be construed as legal advice.

Copyright 2022 by Environmental Data Resources, Inc. All rights reserved. Reproduction in any media or format, in whole or in part, of any report or map of Environmental Data Resources, Inc., or its affiliates, is prohibited without prior written permission.

EDR and its logos (including Sanborn and Sanborn Map) are trademarks of Environmental Data Resources, Inc. or its affiliates. All other trademarks used herein are the property of their respective owners.











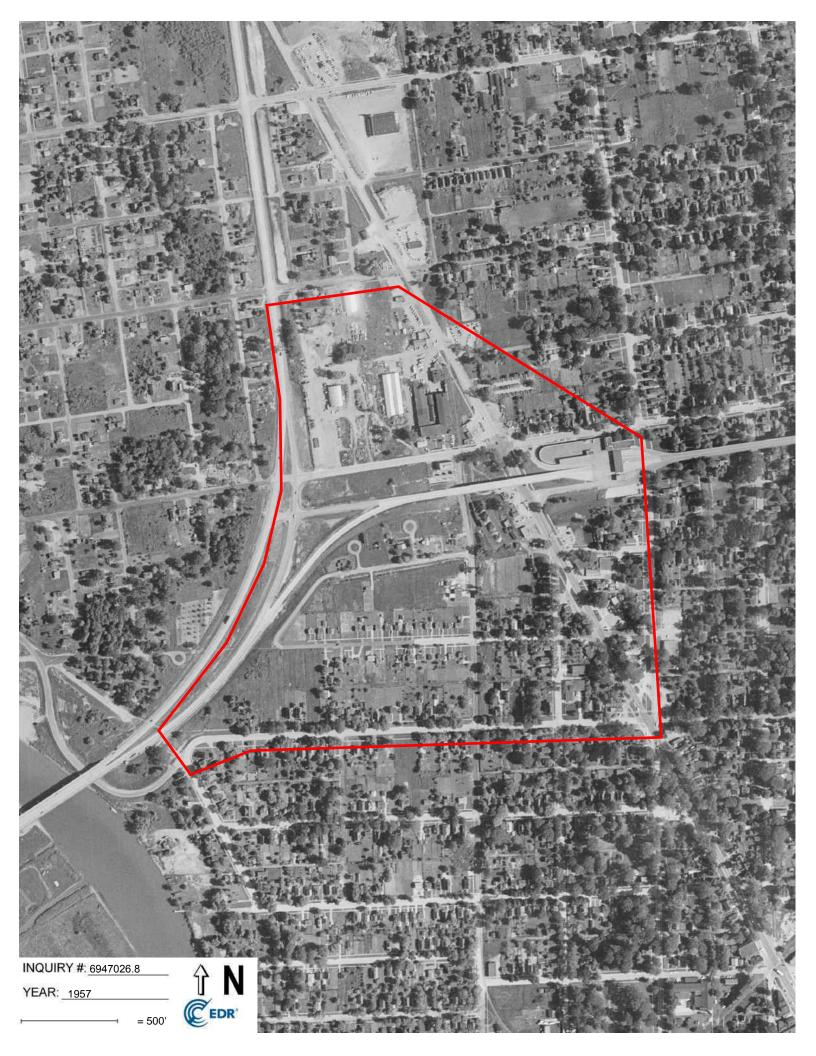
















APPENDIX D: SANBORN™ FIRE INSURANCE MAPS

Blue Water Bridge Plaza Project 1410 Elmwood Street Port Huron, MI 48060

Inquiry Number: 6947026.3 April 21, 2022

Certified Sanborn® Map Report



6 Armstrong Road, 4th floor Shelton, CT 06484 Toll Free: 800.352.0050 www.edrnet.com

04/21/22Site Name:Client Name:Blue Water Bridge Plaza ProjecWSP1410 Elmwood Street6011 W. St. Joseph Hwy, Suite 400Port Huron, MI 48060LANSING, MI 48917EDR Inquiry # 6947026.3Contact: Adam Heft

The Sanborn Library has been searched by EDR and maps covering the target property location as provided by WSP were identified for the years listed below. The Sanborn Library is the largest, most complete collection of fire insurance maps. The collection includes maps from Sanborn, Bromley, Perris & Browne, Hopkins, Barlow, and others. Only Environmental Data Resources Inc. (EDR) is authorized to grant rights for commercial reproduction of maps by the Sanborn Library LLC, the copyright holder for the collection. Results can be authenticated by visiting www.edrnet.com/sanborn.

The Sanborn Library is continually enhanced with newly identified map archives. This report accesses all maps in the collection as of the day this report was generated.

Certified Sanbo	orn Results:		
Certified Sanbo Certification # PO # Project Maps Provided 1967 1950 1911	3A95-4F88-94DD NA 31000318.001	Sanborn® Library search results Certification #: 3A95-4F88-94DD The Sanborn Library includes more than 1.2 million fire insurance maps from Sanborn, Bromley, Perris & Browne, Hopkins, Barlow and others which track historical property usage in approximately 12,000 American cities and towns. Collections searched:	
		The Sanborn Library LLC Since 1866 ^{7M}	
Limited Permission To Make Copies			

WSP (the client) is permitted to make up to FIVE photocopies of this Sanborn Map transmittal and each fire insurance map accompanying this report solely for the limited use of its customer. No one other than the client is authorized to make copies. Upon request made directly to an EDR Account Executive, the client may be permitted to make a limited number of additional photocopies. This permission is conditioned upon compliance by the client, its customer and their agents with EDR's copyright policy; a copy of which is available upon request.

Disclaimer - Copyright and Trademark Notice

This Report contains certain information obtained from a variety of public and other sources reasonably available to Environmental Data Resources, Inc. It cannot be concluded from this Report that coverage information for the target and surrounding properties does not exist from other sources. NO WARRANTY EXPRESSED OR IMPLIED, IS MADE WHATSOEVER IN CONNECTION WITH THIS REPORT. ENVIRONMENTAL DATA RESOURCES, INC. SPECIFICALLY DISCLAIMS THE MAKING OF ANY SUCH WARRANTIES, INCLUDING WITHOUT LIMITATION, MERCHANTABILITY OR FITNESS FOR A PARTICULAR USE OR PURPOSE. ALL RISK IS ASSUMED BY THE USER. IN NO EVENT SHALL ENVIRONMENTAL DATA RESOURCES, INC. BE LIABLE TO ANYONE, WHETHER ARISING OUT OF ERRORS OR OMISSIONS, NEGLIGENCE, ACCIDENT OR ANY OTHER CAUSE, FOR ANY LOSS OF DAMAGE, INCLUDING, WITHOUT LIMITATION, SPECIAL, INCIDENTAL, CONSEQUENTIAL, OR EXEMPLARY DAMAGES. ANY LIABILITY ON THE PART OF ENVIRONMENTAL DATA RESOURCES, INC. IS STRICTLY LIMITED TO A REFUND OF THE AMOUNT PAID FOR THIS REPORT. Purchaser accepts this Report "AS IS". Any analyses, estimates, ratings, environmental risk levels or risk codes provided in this Report are provided for illustrative purposes only, and are not intended to provide, nor should they be interpreted as providing any facts regarding, or prediction or forecast of, any environmental risk for any property. Only a Phase I Environmental Site Assessment performed by an environmental professional can provide information regarding the environmental risk for any property. Additionally, the information provide in this Report as legal advice.

Copyright 2022 by Environmental Data Resources, Inc. All rights reserved. Reproduction in any media or format, in whole or in part, of any report or map of Environmental Data Resources, Inc., or its affiliates, is prohibited without prior written permission.

EDR and its logos (including Sanborn and Sanborn Map) are trademarks of Environmental Data Resources, Inc. or its affiliates. All other trademarks used herein are the property of their respective owners.

Sanborn Sheet Key

This Certified Sanborn Map Report is based upon the following Sanborn Fire Insurance map sheets.



1967 Source Sheets





Volume 1, Sheet 21

1950 Source Sheets






Volume 1, Sheet 8

1911 Source Sheets



Volume 1, Sheet 8






1967




Q 4









·N

Inquiry Number: 6947026.3 April 21, 2022

Certified Sanborn® Map Report



O4/21/22Site Name:Client Name:Blue Water Bridge Plaza ProjecWSP1410 Elmwood Street6011 W. St. Joseph Hwy, Suite 400Port Huron, MI 48060LANSING, MI 48917EDR Inquiry # 6947026.3Contact: Adam Heft

The Sanborn Library has been searched by EDR and maps covering the target property location as provided by WSP were identified for the years listed below. The Sanborn Library is the largest, most complete collection of fire insurance maps. The collection includes maps from Sanborn, Bromley, Perris & Browne, Hopkins, Barlow, and others. Only Environmental Data Resources Inc. (EDR) is authorized to grant rights for commercial reproduction of maps by the Sanborn Library LLC, the copyright holder for the collection. Results can be authenticated by visiting www.edrnet.com/sanborn.

The Sanborn Library is continually enhanced with newly identified map archives. This report accesses all maps in the collection as of the day this report was generated.

Certified Sanborn Results: Certification # 3A95-4F88-94DD PO# NA 31000318.001 Project Maps Provided: Sanborn® Library search results 1967 Certification #: 3A95-4F88-94DD The Sanborn Library includes more than 1.2 million fire insurance maps from Sanborn, Bromley, Perris & Browne, Hopkins, Barlow and others which track historical property usage in approximately 12,000 American cities and towns. Collections searched: Library of Congress University Publications of America EDR Private Collection The Sanborn Library LLC Since 1866™

Limited Permission To Make Copies

WSP (the client) is permitted to make up to FIVE photocopies of this Sanborn Map transmittal and each fire insurance map accompanying this report solely for the limited use of its customer. No one other than the client is authorized to make copies. Upon request made directly to an EDR Account Executive, the client may be permitted to make a limited number of additional photocopies. This permission is conditioned upon compliance by the client, its customer and their agents with EDR's copyright policy; a copy of which is available upon request.

Disclaimer - Copyright and Trademark Notice

This Report contains certain information obtained from a variety of public and other sources reasonably available to Environmental Data Resources, Inc. It cannot be concluded from this Report that coverage information for the target and surrounding properties does not exist from other sources. NO WARRANTY EXPRESSED OR IMPLIED, IS MADE WHATSOEVER IN CONNECTION WITH THIS REPORT. ENVIRONMENTAL DATA RESOURCES, INC. SPECIFICALLY DISCLAIMS THE MAKING OF ANY SUCH WARRANTIES, INCLUDING WITHOUT LIMITATION, MERCHANTABILITY OR FITNESS FOR A PARTICULAR USE OR PURPOSE. ALL RISK IS ASSUMED BY THE USER. IN NO EVENT SHALL ENVIRONMENTAL DATA RESOURCES, INC. BE LIABLE TO ANYONE, WHETHER ARISING OUT OF ERRORS OR OMISSIONS, NEGLIGENCE, ACCIDENT OR ANY OTHER CAUSE, FOR ANY LOSS OF DAMAGE, INCLUDING, WITHOUT LIMITATION, SPECIAL, INCIDENTAL, CONSEQUENTIAL, OR EXEMPLARY DAMAGES. ANY LIABILITY ON THE PART OF ENVIRONMENTAL DATA RESOURCES, INC. IS STRICTLY LIMITED TO A REFUND OF THE AMOUNT PAID FOR THIS REPORT. Purchaser accepts this Report "AS IS". Any analyses, estimates, ratings, environmental risk levels or risk codes provided in this Report are provided for illustrative purposes only, and are not intended to provide, nor should they be interpreted as providing any facts regarding, or prediction or forecast of, any environmental risk for any property. Only a Phase I Environmental Site Assessment performed by an environmental professional can provide information regarding the environmental risk for any property. Additionally, the information provide in this Report as legal advice.

Copyright 2022 by Environmental Data Resources, Inc. All rights reserved. Reproduction in any media or format, in whole or in part, of any report or map of Environmental Data Resources, Inc., or its affiliates, is prohibited without prior written permission.

This Certified Sanborn Map Report is based upon the following Sanborn Fire Insurance map sheets.




1967 Source Sheets



Volume 1, Sheet 8





Inquiry Number: 6947026.3 April 21, 2022

Certified Sanborn® Map Report



04/21/22Site Name:Client Name:Blue Water Bridge Plaza ProjecWSP1410 Elmwood Street6011 W. St. Joseph Hwy, Suite 400Port Huron, MI 48060LANSING, MI 48917EDR Inquiry # 6947026.3Contact: Adam Heft

The Sanborn Library has been searched by EDR and maps covering the target property location as provided by WSP were identified for the years listed below. The Sanborn Library is the largest, most complete collection of fire insurance maps. The collection includes maps from Sanborn, Bromley, Perris & Browne, Hopkins, Barlow, and others. Only Environmental Data Resources Inc. (EDR) is authorized to grant rights for commercial reproduction of maps by the Sanborn Library LLC, the copyright holder for the collection. Results can be authenticated by visiting www.edrnet.com/sanborn.

The Sanborn Library is continually enhanced with newly identified map archives. This report accesses all maps in the collection as of the day this report was generated.

Certified Sanbo	orn Results:	
Certified Sanbo Certification # PO # Project Maps Provided 1967 1950 1911	3A95-4F88-94DD NA 31000318.001	Sanborn® Library search results Certification #: 3A95-4F88-94DD The Sanborn Library includes more than 1.2 million fire insurance maps from Sanborn, Bromley, Perris & Browne, Hopkins, Barlow and others which track historical property usage in approximately 12,000 American cities and towns. Collections searched:
		The Sanborn Library LLC Since 1866 ^{7M}
Limited Permission	To Make Copies	

WSP (the client) is permitted to make up to FIVE photocopies of this Sanborn Map transmittal and each fire insurance map accompanying this report solely for the limited use of its customer. No one other than the client is authorized to make copies. Upon request made directly to an EDR Account Executive, the client may be permitted to make a limited number of additional photocopies. This permission is conditioned upon compliance by the client, its customer and their agents with EDR's copyright policy; a copy of which is available upon request.

Disclaimer - Copyright and Trademark Notice

This Report contains certain information obtained from a variety of public and other sources reasonably available to Environmental Data Resources, Inc. It cannot be concluded from this Report that coverage information for the target and surrounding properties does not exist from other sources. NO WARRANTY EXPRESSED OR IMPLIED, IS MADE WHATSOEVER IN CONNECTION WITH THIS REPORT. ENVIRONMENTAL DATA RESOURCES, INC. SPECIFICALLY DISCLAIMS THE MAKING OF ANY SUCH WARRANTIES, INCLUDING WITHOUT LIMITATION, MERCHANTABILITY OR FITNESS FOR A PARTICULAR USE OR PURPOSE. ALL RISK IS ASSUMED BY THE USER. IN NO EVENT SHALL ENVIRONMENTAL DATA RESOURCES, INC. BE LIABLE TO ANYONE, WHETHER ARISING OUT OF ERRORS OR OMISSIONS, NEGLIGENCE, ACCIDENT OR ANY OTHER CAUSE, FOR ANY LOSS OF DAMAGE, INCLUDING, WITHOUT LIMITATION, SPECIAL, INCIDENTAL, CONSEQUENTIAL, OR EXEMPLARY DAMAGES. ANY LIABILITY ON THE PART OF ENVIRONMENTAL DATA RESOURCES, INC. IS STRICTLY LIMITED TO A REFUND OF THE AMOUNT PAID FOR THIS REPORT. Purchaser accepts this Report "AS IS". Any analyses, estimates, ratings, environmental risk levels or risk codes provided in this Report are provided for illustrative purposes only, and are not intended to provide, nor should they be interpreted as providing any facts regarding, or prediction or forecast of, any environmental risk for any property. Only a Phase I Environmental Site Assessment performed by an environmental professional can provide information regarding the environmental risk for any property. Additionally, the information provide in this Report as legal advice.

Copyright 2022 by Environmental Data Resources, Inc. All rights reserved. Reproduction in any media or format, in whole or in part, of any report or map of Environmental Data Resources, Inc., or its affiliates, is prohibited without prior written permission.

This Certified Sanborn Map Report is based upon the following Sanborn Fire Insurance map sheets.



1967 Source Sheets





Volume 1, Sheet 21

1950 Source Sheets






Volume 1, Sheet 8




Volume 1, Sheet 8
















Inquiry Number: 6947026.3 April 21, 2022

Certified Sanborn® Map Report



04/21/22Site Name:Client Name:Blue Water Bridge Plaza ProjecWSP1410 Elmwood Street6011 W. St. Joseph Hwy, Suite 400Port Huron, MI 48060LANSING, MI 48917EDR Inquiry # 6947026.3Contact: Adam Heft

The Sanborn Library has been searched by EDR and maps covering the target property location as provided by WSP were identified for the years listed below. The Sanborn Library is the largest, most complete collection of fire insurance maps. The collection includes maps from Sanborn, Bromley, Perris & Browne, Hopkins, Barlow, and others. Only Environmental Data Resources Inc. (EDR) is authorized to grant rights for commercial reproduction of maps by the Sanborn Library LLC, the copyright holder for the collection. Results can be authenticated by visiting www.edrnet.com/sanborn.

The Sanborn Library is continually enhanced with newly identified map archives. This report accesses all maps in the collection as of the day this report was generated.

Certified Sanbo	orn Results:	
Certified Sanbo Certification # PO # Project Maps Provided 1967 1950 1911	3A95-4F88-94DD NA 31000318.001	Sanborn® Library search results Certification #: 3A95-4F88-94DD The Sanborn Library includes more than 1.2 million fire insurance maps from Sanborn, Bromley, Perris & Browne, Hopkins, Barlow and others which track historical property usage in approximately 12,000 American cities and towns. Collections searched:
		The Sanborn Library LLC Since 1866 ^{7M}
Limited Permission	To Make Copies	

WSP (the client) is permitted to make up to FIVE photocopies of this Sanborn Map transmittal and each fire insurance map accompanying this report solely for the limited use of its customer. No one other than the client is authorized to make copies. Upon request made directly to an EDR Account Executive, the client may be permitted to make a limited number of additional photocopies. This permission is conditioned upon compliance by the client, its customer and their agents with EDR's copyright policy; a copy of which is available upon request.

Disclaimer - Copyright and Trademark Notice

This Report contains certain information obtained from a variety of public and other sources reasonably available to Environmental Data Resources, Inc. It cannot be concluded from this Report that coverage information for the target and surrounding properties does not exist from other sources. NO WARRANTY EXPRESSED OR IMPLIED, IS MADE WHATSOEVER IN CONNECTION WITH THIS REPORT. ENVIRONMENTAL DATA RESOURCES, INC. SPECIFICALLY DISCLAIMS THE MAKING OF ANY SUCH WARRANTIES, INCLUDING WITHOUT LIMITATION, MERCHANTABILITY OR FITNESS FOR A PARTICULAR USE OR PURPOSE. ALL RISK IS ASSUMED BY THE USER. IN NO EVENT SHALL ENVIRONMENTAL DATA RESOURCES, INC. BE LIABLE TO ANYONE, WHETHER ARISING OUT OF ERRORS OR OMISSIONS, NEGLIGENCE, ACCIDENT OR ANY OTHER CAUSE, FOR ANY LOSS OF DAMAGE, INCLUDING, WITHOUT LIMITATION, SPECIAL, INCIDENTAL, CONSEQUENTIAL, OR EXEMPLARY DAMAGES. ANY LIABILITY ON THE PART OF ENVIRONMENTAL DATA RESOURCES, INC. IS STRICTLY LIMITED TO A REFUND OF THE AMOUNT PAID FOR THIS REPORT. Purchaser accepts this Report "AS IS". Any analyses, estimates, ratings, environmental risk levels or risk codes provided in this Report are provided for illustrative purposes only, and are not intended to provide, nor should they be interpreted as providing any facts regarding, or prediction or forecast of, any environmental risk for any property. Only a Phase I Environmental Site Assessment performed by an environmental professional can provide information regarding the environmental risk for any property. Additionally, the information provide in this Report as legal advice.

Copyright 2022 by Environmental Data Resources, Inc. All rights reserved. Reproduction in any media or format, in whole or in part, of any report or map of Environmental Data Resources, Inc., or its affiliates, is prohibited without prior written permission.

This Certified Sanborn Map Report is based upon the following Sanborn Fire Insurance map sheets.



1967 Source Sheets





Volume 1, Sheet 1

Volume 1, Sheet 5

1950 Source Sheets





Volume 1, Sheet 5



Volume 1, Sheet 6



Volume 1, Sheet 1



Volume 1, Sheet 1




Volume 1, Sheet 5

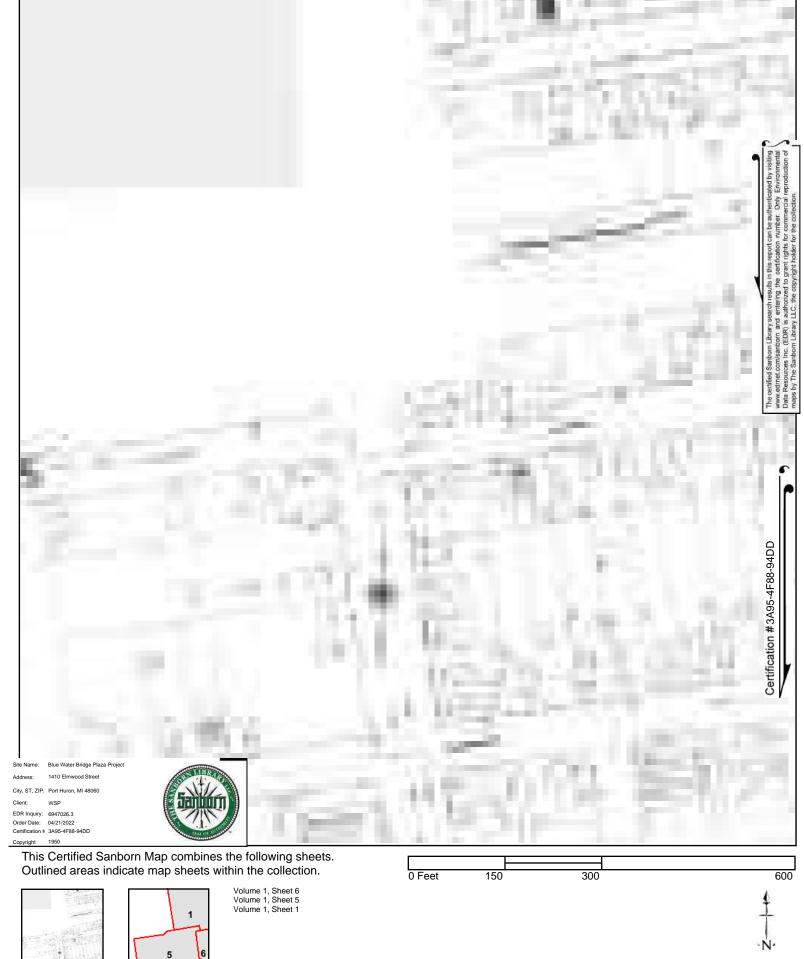


Volume 1, Sheet 6
















Inquiry Number: 6947026.3 April 21, 2022

Certified Sanborn® Map Report



04/21/22Site Name:Client Name:Blue Water Bridge Plaza ProjecWSP1410 Elmwood Street6011 W. St. Joseph Hwy, Suite 400Port Huron, MI 48060LANSING, MI 48917EDR Inquiry # 6947026.3Contact: Adam Heft

The Sanborn Library has been searched by EDR and maps covering the target property location as provided by WSP were identified for the years listed below. The Sanborn Library is the largest, most complete collection of fire insurance maps. The collection includes maps from Sanborn, Bromley, Perris & Browne, Hopkins, Barlow, and others. Only Environmental Data Resources Inc. (EDR) is authorized to grant rights for commercial reproduction of maps by the Sanborn Library LLC, the copyright holder for the collection. Results can be authenticated by visiting www.edrnet.com/sanborn.

The Sanborn Library is continually enhanced with newly identified map archives. This report accesses all maps in the collection as of the day this report was generated.

Certified Sanborn Results:		
Certification #	3A95-4F88-94DD	
PO #	NA	
Project	31000318.001	
Maps Provided:		SEAL OF AUTOMATIN
-		Sanborn® Library search results
		Certification #: 3A95-4F88-94DD
		The Sanborn Library includes more than 1.2 million fire insurance maps from Sanborn, Bromley, Perris & Browne, Hopkins, Barlow and others which track historical property usage in approximately 12,000 American cities and towns. Collections searched:
		Library of Congress
		University Publications of America
		EDR Private Collection
		The Sanborn Library LLC Since 1866™

Limited Permission To Make Copies

WSP (the client) is permitted to make up to FIVE photocopies of this Sanborn Map transmittal and each fire insurance map accompanying this report solely for the limited use of its customer. No one other than the client is authorized to make copies. Upon request made directly to an EDR Account Executive, the client may be permitted to make a limited number of additional photocopies. This permission is conditioned upon compliance by the client, its customer and their agents with EDR's copyright policy; a copy of which is available upon request.

Disclaimer - Copyright and Trademark Notice

This Report contains certain information obtained from a variety of public and other sources reasonably available to Environmental Data Resources, Inc. It cannot be concluded from this Report that coverage information for the target and surrounding properties does not exist from other sources. NO WARRANTY EXPRESSED OR IMPLIED, IS MADE WHATSOEVER IN CONNECTION WITH THIS REPORT. ENVIRONMENTAL DATA RESOURCES, INC. SPECIFICALLY DISCLAIMS THE MAKING OF ANY SUCH WARRANTIES, INCLUDING WITHOUT LIMITATION, MERCHANTABILITY OR FITNESS FOR A PARTICULAR USE OR PURPOSE. ALL RISK IS ASSUMED BY THE USER. IN NO EVENT SHALL ENVIRONMENTAL DATA RESOURCES, INC. BE LIABLE TO ANYONE, WHETHER ARISING OUT OF ERRORS OR OMISSIONS, NEGLIGENCE, ACCIDENT OR ANY OTHER CAUSE, FOR ANY LOSS OF DAMAGE, INCLUDING, WITHOUT LIMITATION, SPECIAL, INCIDENTAL, CONSEQUENTIAL, OR EXEMPLARY DAMAGES. ANY LIABILITY ON THE PART OF ENVIRONMENTAL DATA RESOURCES, INC. IS STRICTLY LIMITED TO A REFUND OF THE AMOUNT PAID FOR THIS REPORT. Purchaser accepts this Report "AS IS". Any analyses, estimates, ratings, environmental risk levels or risk codes provided in this Report are provided for illustrative purposes only, and are not intended to provide, nor should they be interpreted as providing any facts regarding, or prediction or forecast of, any environmental risk for any property. Only a Phase I Environmental Site Assessment performed by an environmental professional can provide information regarding the environmental risk for any property. Additionally, the information provide in this Report as legal advice.

Copyright 2022 by Environmental Data Resources, Inc. All rights reserved. Reproduction in any media or format, in whole or in part, of any report or map of Environmental Data Resources, Inc., or its affiliates, is prohibited without prior written permission.

Inquiry Number: 6947026.3 April 21, 2022

Certified Sanborn® Map Report



04/21/22Site Name:Client Name:Blue Water Bridge Plaza ProjecWSP1410 Elmwood Street6011 W. St. Joseph Hwy, Suite 400Port Huron, MI 48060LANSING, MI 48917EDR Inquiry # 6947026.3Contact: Adam Heft

The Sanborn Library has been searched by EDR and maps covering the target property location as provided by WSP were identified for the years listed below. The Sanborn Library is the largest, most complete collection of fire insurance maps. The collection includes maps from Sanborn, Bromley, Perris & Browne, Hopkins, Barlow, and others. Only Environmental Data Resources Inc. (EDR) is authorized to grant rights for commercial reproduction of maps by the Sanborn Library LLC, the copyright holder for the collection. Results can be authenticated by visiting www.edrnet.com/sanborn.

The Sanborn Library is continually enhanced with newly identified map archives. This report accesses all maps in the collection as of the day this report was generated.

Certified Sanbo	orn Results:	
Certified Sanbo Certification # PO # Project Maps Provided 1967 1950 1911	3A95-4F88-94DD NA 31000318.001	Sanborn® Library search results Certification #: 3A95-4F88-94DD The Sanborn Library includes more than 1.2 million fire insurance maps from Sanborn, Bromley, Perris & Browne, Hopkins, Barlow and others which track historical property usage in approximately 12,000 American cities and towns. Collections searched:
		The Sanborn Library LLC Since 1866 ^{7M}
Limited Permission	To Make Copies	

WSP (the client) is permitted to make up to FIVE photocopies of this Sanborn Map transmittal and each fire insurance map accompanying this report solely for the limited use of its customer. No one other than the client is authorized to make copies. Upon request made directly to an EDR Account Executive, the client may be permitted to make a limited number of additional photocopies. This permission is conditioned upon compliance by the client, its customer and their agents with EDR's copyright policy; a copy of which is available upon request.

Disclaimer - Copyright and Trademark Notice

This Report contains certain information obtained from a variety of public and other sources reasonably available to Environmental Data Resources, Inc. It cannot be concluded from this Report that coverage information for the target and surrounding properties does not exist from other sources. NO WARRANTY EXPRESSED OR IMPLIED, IS MADE WHATSOEVER IN CONNECTION WITH THIS REPORT. ENVIRONMENTAL DATA RESOURCES, INC. SPECIFICALLY DISCLAIMS THE MAKING OF ANY SUCH WARRANTIES, INCLUDING WITHOUT LIMITATION, MERCHANTABILITY OR FITNESS FOR A PARTICULAR USE OR PURPOSE. ALL RISK IS ASSUMED BY THE USER. IN NO EVENT SHALL ENVIRONMENTAL DATA RESOURCES, INC. BE LIABLE TO ANYONE, WHETHER ARISING OUT OF ERRORS OR OMISSIONS, NEGLIGENCE, ACCIDENT OR ANY OTHER CAUSE, FOR ANY LOSS OF DAMAGE, INCLUDING, WITHOUT LIMITATION, SPECIAL, INCIDENTAL, CONSEQUENTIAL, OR EXEMPLARY DAMAGES. ANY LIABILITY ON THE PART OF ENVIRONMENTAL DATA RESOURCES, INC. IS STRICTLY LIMITED TO A REFUND OF THE AMOUNT PAID FOR THIS REPORT. Purchaser accepts this Report "AS IS". Any analyses, estimates, ratings, environmental risk levels or risk codes provided in this Report are provided for illustrative purposes only, and are not intended to provide, nor should they be interpreted as providing any facts regarding, or prediction or forecast of, any environmental risk for any property. Only a Phase I Environmental Site Assessment performed by an environmental professional can provide information regarding the environmental risk for any property. Additionally, the information provide in this Report as legal advice.

Copyright 2022 by Environmental Data Resources, Inc. All rights reserved. Reproduction in any media or format, in whole or in part, of any report or map of Environmental Data Resources, Inc., or its affiliates, is prohibited without prior written permission.

This Certified Sanborn Map Report is based upon the following Sanborn Fire Insurance map sheets.



1967 Source Sheets





Volume 1, Sheet 11



Volume 1, Sheet 21

1950 Source Sheets





Volume 1, Sheet 5



Volume 1, Sheet 11



Volume 1, Sheet 5



Volume 1, Sheet 11

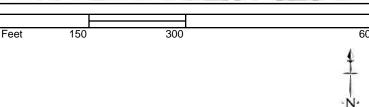










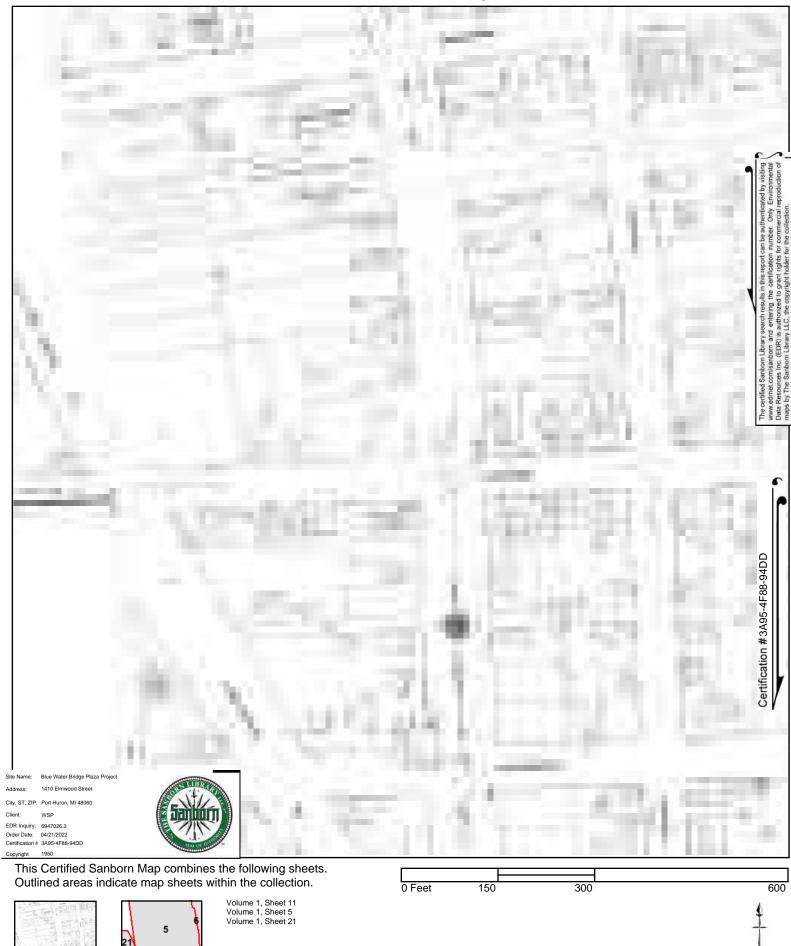


1967



11

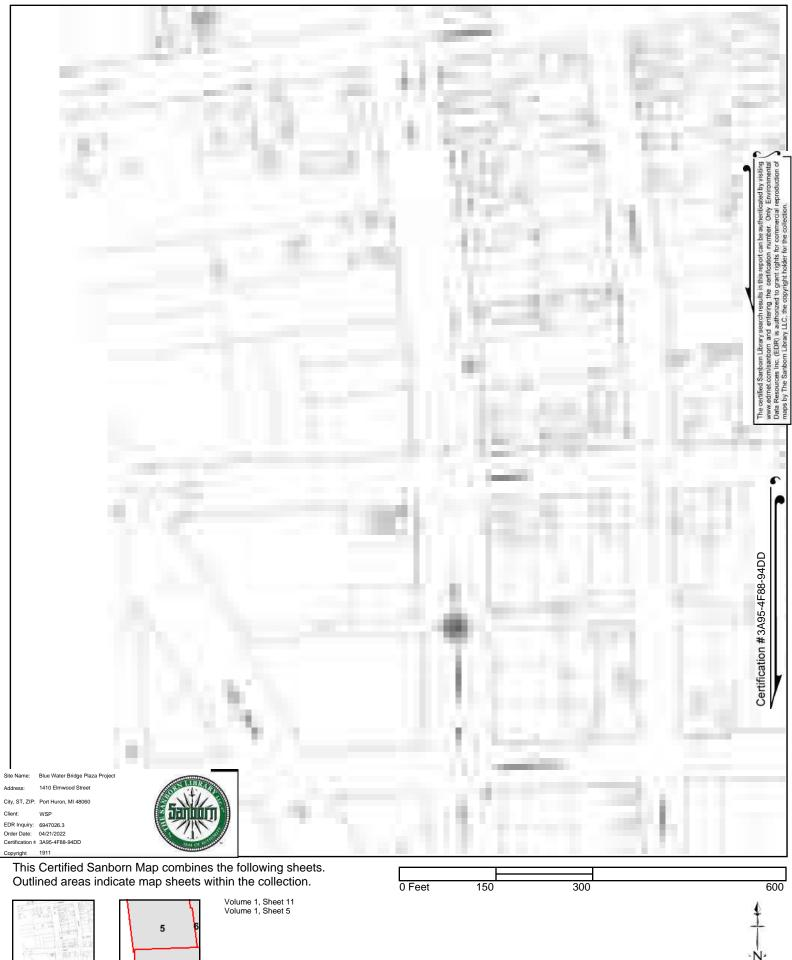
95



٠N



11



1911

Inquiry Number: 6947026.3 April 21, 2022

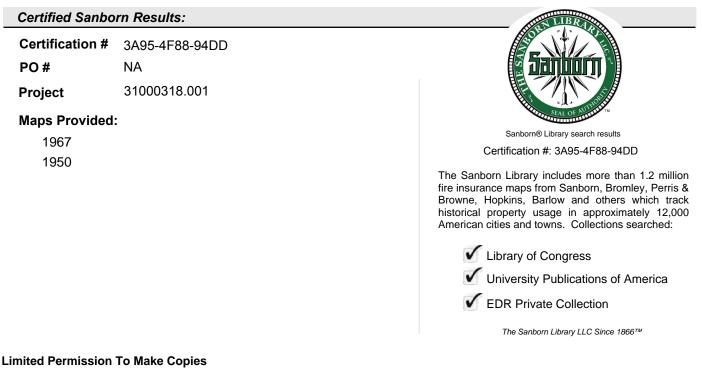
Certified Sanborn® Map Report



O4/21/22Site Name:Client Name:Blue Water Bridge Plaza ProjecWSP1410 Elmwood Street6011 W. St. Joseph Hwy, Suite 400Port Huron, MI 48060LANSING, MI 48917EDR Inquiry # 6947026.3Contact: Adam Heft

The Sanborn Library has been searched by EDR and maps covering the target property location as provided by WSP were identified for the years listed below. The Sanborn Library is the largest, most complete collection of fire insurance maps. The collection includes maps from Sanborn, Bromley, Perris & Browne, Hopkins, Barlow, and others. Only Environmental Data Resources Inc. (EDR) is authorized to grant rights for commercial reproduction of maps by the Sanborn Library LLC, the copyright holder for the collection. Results can be authenticated by visiting www.edrnet.com/sanborn.

The Sanborn Library is continually enhanced with newly identified map archives. This report accesses all maps in the collection as of the day this report was generated.



WSP (the client) is permitted to make up to FIVE photocopies of this Sanborn Map transmittal and each fire insurance map accompanying this report solely for the limited use of its customer. No one other than the client is authorized to make copies. Upon request made directly to an EDR Account Executive, the client may be permitted to make a limited number of additional photocopies. This permission is conditioned upon compliance by the client, its customer and their agents with EDR's copyright policy; a copy of which is available upon request.

Disclaimer - Copyright and Trademark Notice

This Report contains certain information obtained from a variety of public and other sources reasonably available to Environmental Data Resources, Inc. It cannot be concluded from this Report that coverage information for the target and surrounding properties does not exist from other sources. NO WARRANTY EXPRESSED OR IMPLIED, IS MADE WHATSOEVER IN CONNECTION WITH THIS REPORT. ENVIRONMENTAL DATA RESOURCES, INC. SPECIFICALLY DISCLAIMS THE MAKING OF ANY SUCH WARRANTIES, INCLUDING WITHOUT LIMITATION, MERCHANTABILITY OR FITNESS FOR A PARTICULAR USE OR PURPOSE. ALL RISK IS ASSUMED BY THE USER. IN NO EVENT SHALL ENVIRONMENTAL DATA RESOURCES, INC. BE LIABLE TO ANYONE, WHETHER ARISING OUT OF ERRORS OR OMISSIONS, NEGLIGENCE, ACCIDENT OR ANY OTHER CAUSE, FOR ANY LOSS OF DAMAGE, INCLUDING, WITHOUT LIMITATION, SPECIAL, INCIDENTAL, CONSEQUENTIAL, OR EXEMPLARY DAMAGES. ANY LIABILITY ON THE PART OF ENVIRONMENTAL DATA RESOURCES, INC. IS STRICTLY LIMITED TO A REFUND OF THE AMOUNT PAID FOR THIS REPORT. Purchaser accepts this Report "AS IS". Any analyses, estimates, ratings, environmental risk levels or risk codes provided in this Report are provided for illustrative purposes only, and are not intended to provide, nor should they be interpreted as providing any facts regarding, or prediction or forecast of, any environmental risk for any property. Only a Phase I Environmental Site Assessment performed by an environmental professional can provide information regarding the environmental risk for any property. Additionally, the information provide in this Report as legal advice.

Copyright 2022 by Environmental Data Resources, Inc. All rights reserved. Reproduction in any media or format, in whole or in part, of any report or map of Environmental Data Resources, Inc., or its affiliates, is prohibited without prior written permission.

This Certified Sanborn Map Report is based upon the following Sanborn Fire Insurance map sheets.



1967 Source Sheets




Volume 1, Sheet 95




Volume 1, Sheet 95









Inquiry Number: 6947026.3 April 21, 2022


Certified Sanborn® Map Report



O4/21/22Site Name:Client Name:Blue Water Bridge Plaza ProjecWSP1410 Elmwood Street6011 W. St. Joseph Hwy, Suite 400Port Huron, MI 48060LANSING, MI 48917EDR Inquiry # 6947026.3Contact: Adam Heft

The Sanborn Library has been searched by EDR and maps covering the target property location as provided by WSP were identified for the years listed below. The Sanborn Library is the largest, most complete collection of fire insurance maps. The collection includes maps from Sanborn, Bromley, Perris & Browne, Hopkins, Barlow, and others. Only Environmental Data Resources Inc. (EDR) is authorized to grant rights for commercial reproduction of maps by the Sanborn Library LLC, the copyright holder for the collection. Results can be authenticated by visiting www.edrnet.com/sanborn.

The Sanborn Library is continually enhanced with newly identified map archives. This report accesses all maps in the collection as of the day this report was generated.



WSP (the client) is permitted to make up to FIVE photocopies of this Sanborn Map transmittal and each fire insurance map accompanying this report solely for the limited use of its customer. No one other than the client is authorized to make copies. Upon request made directly to an EDR Account Executive, the client may be permitted to make a limited number of additional photocopies. This permission is conditioned upon compliance by the client, its customer and their agents with EDR's copyright policy; a copy of which is available upon request.

Disclaimer - Copyright and Trademark Notice

This Report contains certain information obtained from a variety of public and other sources reasonably available to Environmental Data Resources, Inc. It cannot be concluded from this Report that coverage information for the target and surrounding properties does not exist from other sources. NO WARRANTY EXPRESSED OR IMPLIED, IS MADE WHATSOEVER IN CONNECTION WITH THIS REPORT. ENVIRONMENTAL DATA RESOURCES, INC. SPECIFICALLY DISCLAIMS THE MAKING OF ANY SUCH WARRANTIES, INCLUDING WITHOUT LIMITATION, MERCHANTABILITY OR FITNESS FOR A PARTICULAR USE OR PURPOSE. ALL RISK IS ASSUMED BY THE USER. IN NO EVENT SHALL ENVIRONMENTAL DATA RESOURCES, INC. BE LIABLE TO ANYONE, WHETHER ARISING OUT OF ERRORS OR OMISSIONS, NEGLIGENCE, ACCIDENT OR ANY OTHER CAUSE, FOR ANY LOSS OF DAMAGE, INCLUDING, WITHOUT LIMITATION, SPECIAL, INCIDENTAL, CONSEQUENTIAL, OR EXEMPLARY DAMAGES. ANY LIABILITY ON THE PART OF ENVIRONMENTAL DATA RESOURCES, INC. IS STRICTLY LIMITED TO A REFUND OF THE AMOUNT PAID FOR THIS REPORT. Purchaser accepts this Report "AS IS". Any analyses, estimates, ratings, environmental risk levels or risk codes provided in this Report are provided for illustrative purposes only, and are not intended to provide, nor should they be interpreted as providing any facts regarding, or prediction or forecast of, any environmental risk for any property. Only a Phase I Environmental Site Assessment performed by an environmental professional can provide information regarding the environmental risk for any property. Additionally, the information provide in this Report as legal advice.

Copyright 2022 by Environmental Data Resources, Inc. All rights reserved. Reproduction in any media or format, in whole or in part, of any report or map of Environmental Data Resources, Inc., or its affiliates, is prohibited without prior written permission.

This Certified Sanborn Map Report is based upon the following Sanborn Fire Insurance map sheets.



1967 Source Sheets

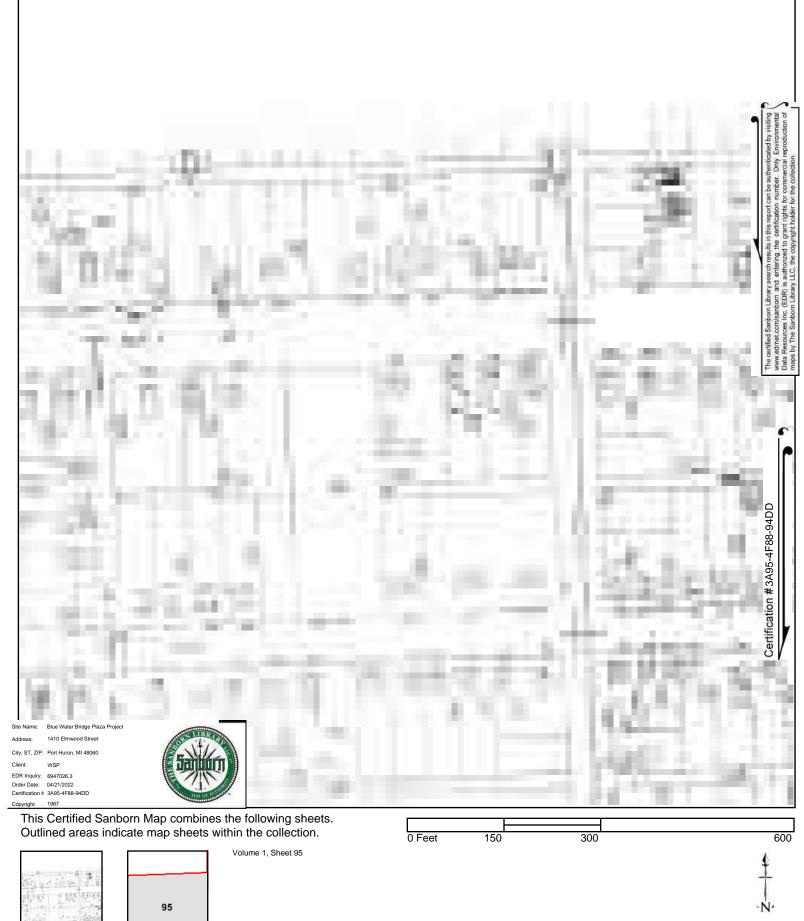


Volume 1, Sheet 95

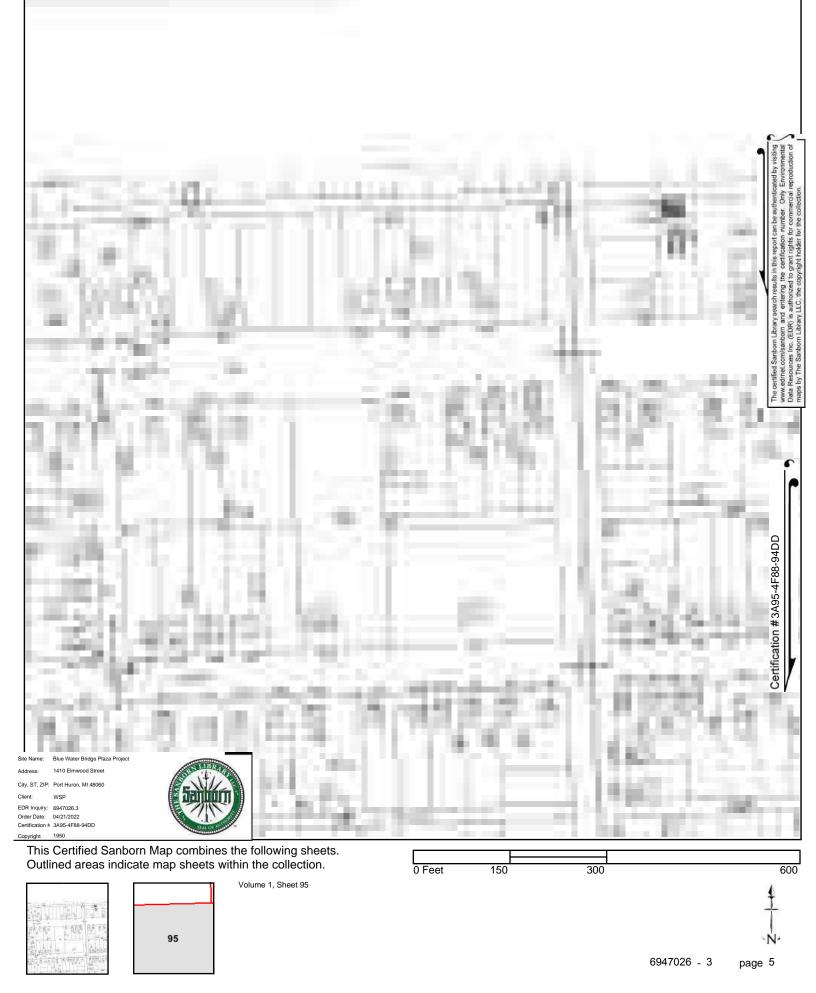


Volume 1, Sheet 95









Inquiry Number: 6947026.3 April 21, 2022

Certified Sanborn® Map Report



04/21/22Site Name:Client Name:Blue Water Bridge Plaza ProjecWSP1410 Elmwood Street6011 W. St. Joseph Hwy, Suite 400Port Huron, MI 48060LANSING, MI 48917EDR Inquiry # 6947026.3Contact: Adam Heft

The Sanborn Library has been searched by EDR and maps covering the target property location as provided by WSP were identified for the years listed below. The Sanborn Library is the largest, most complete collection of fire insurance maps. The collection includes maps from Sanborn, Bromley, Perris & Browne, Hopkins, Barlow, and others. Only Environmental Data Resources Inc. (EDR) is authorized to grant rights for commercial reproduction of maps by the Sanborn Library LLC, the copyright holder for the collection. Results can be authenticated by visiting www.edrnet.com/sanborn.

The Sanborn Library is continually enhanced with newly identified map archives. This report accesses all maps in the collection as of the day this report was generated.

Certified Sanbo	orn Results:	
Certified Sanbo Certification # PO # Project Maps Provided 1967 1950 1911	3A95-4F88-94DD NA 31000318.001	Sanborn@Library search results Certification #: 3A95-4F88-94DD The Sanborn Library includes more than 1.2 million fire insurance maps from Sanborn, Bromley, Perris & Browne, Hopkins, Barlow and others which track historical property usage in approximately 12,000 American cities and towns. Collections searched: Image: Collection of Congress Image: Collection of Congress
		EDR Private Collection
Limited Permission	To Make Copies	The Sanborn Library LLC Since 1866™

WSP (the client) is permitted to make up to FIVE photocopies of this Sanborn Map transmittal and each fire insurance map accompanying this report solely for the limited use of its customer. No one other than the client is authorized to make copies. Upon request made directly to an EDR Account Executive, the client may be permitted to make a limited number of additional photocopies. This permission is conditioned upon compliance by the client, its customer and their agents with EDR's copyright policy; a copy of which is available upon request.

Disclaimer - Copyright and Trademark Notice

This Report contains certain information obtained from a variety of public and other sources reasonably available to Environmental Data Resources, Inc. It cannot be concluded from this Report that coverage information for the target and surrounding properties does not exist from other sources. NO WARRANTY EXPRESSED OR IMPLIED, IS MADE WHATSOEVER IN CONNECTION WITH THIS REPORT. ENVIRONMENTAL DATA RESOURCES, INC. SPECIFICALLY DISCLAIMS THE MAKING OF ANY SUCH WARRANTIES, INCLUDING WITHOUT LIMITATION, MERCHANTABILITY OR FITNESS FOR A PARTICULAR USE OR PURPOSE. ALL RISK IS ASSUMED BY THE USER. IN NO EVENT SHALL ENVIRONMENTAL DATA RESOURCES, INC. BE LIABLE TO ANYONE, WHETHER ARISING OUT OF ERRORS OR OMISSIONS, NEGLIGENCE, ACCIDENT OR ANY OTHER CAUSE, FOR ANY LOSS OF DAMAGE, INCLUDING, WITHOUT LIMITATION, SPECIAL, INCIDENTAL, CONSEQUENTIAL, OR EXEMPLARY DAMAGES. ANY LIABILITY ON THE PART OF ENVIRONMENTAL DATA RESOURCES, INC. IS STRICTLY LIMITED TO A REFUND OF THE AMOUNT PAID FOR THIS REPORT. Purchaser accepts this Report "AS IS". Any analyses, estimates, ratings, environmental risk levels or risk codes provided in this Report are provided for illustrative purposes only, and are not intended to provide, nor should they be interpreted as providing any facts regarding, or prediction or forecast of, any environmental risk for any property. Only a Phase I Environmental Site Assessment performed by an environmental professional can provide information regarding the environmental risk for any property. Additionally, the information provide in this Report as legal advice.

Copyright 2022 by Environmental Data Resources, Inc. All rights reserved. Reproduction in any media or format, in whole or in part, of any report or map of Environmental Data Resources, Inc., or its affiliates, is prohibited without prior written permission.

EDR and its logos (including Sanborn and Sanborn Map) are trademarks of Environmental Data Resources, Inc. or its affiliates. All other trademarks used herein are the property of their respective owners.

Sanborn Sheet Key

This Certified Sanborn Map Report is based upon the following Sanborn Fire Insurance map sheets.



1967 Source Sheets





Volun

1950 Source Sheets



Volume 1, Sheet 11



Volume 1, Sheet 95



Volume 1, Sheet 95



Volume 1, Sheet 13

1911 Source Sheets




Volume 1, Sheet 11



Volume 1, Sheet 13






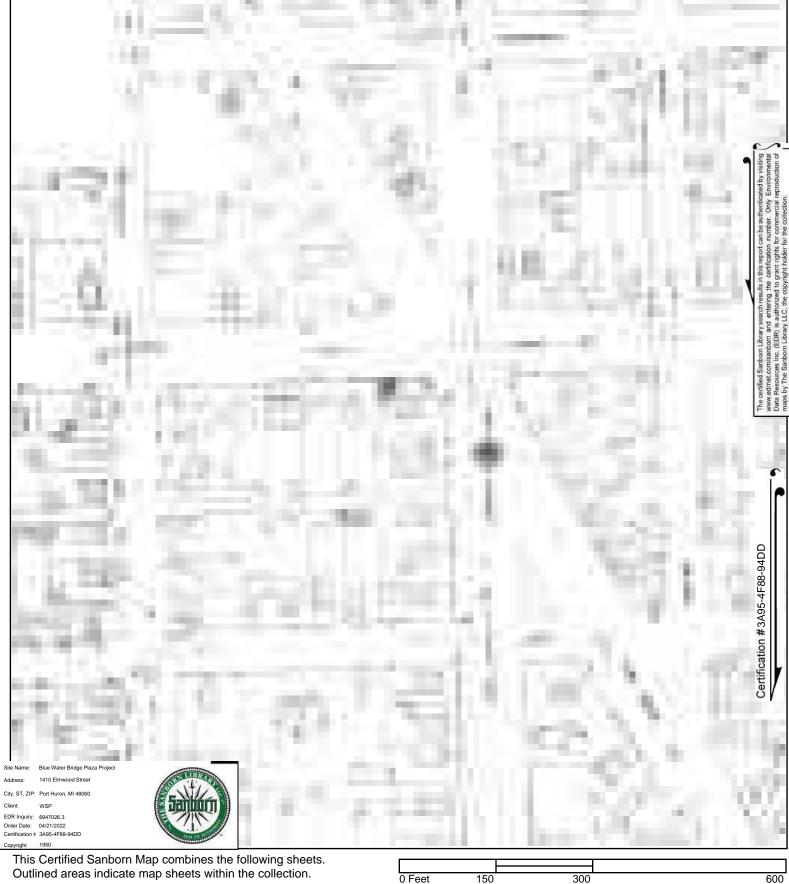








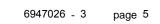














·N·







13

N

APPENDIX E: HISTORIC TOPOGRAPHIC MAPS

Blue Water Bridge Plaza Project 1410 Elmwood Street Port Huron, MI 48060

Inquiry Number: 6947026.4 April 19, 2022

EDR Historical Topo Map Report with QuadMatch™



6 Armstrong Road, 4th floor Shelton, CT 06484 Toll Free: 800.352.0050 www.edrnet.com

EDR Historical Topo Map Report 04/19/22		
Site Name:	Client Name:	
Blue Water Bridge Plaza Projec	WSP	a

Blue Water Bridge Plaza Project 1410 Elmwood Street Port Huron, MI 48060 EDR Inquiry # 6947026.4 WSP 6011 W. St. Joseph Hwy, Suite 400 LANSING, MI 48917 Contact: Adam Heft



EDR Topographic Map Library has been searched by EDR and maps covering the target property location as provided by WSP were identified for the years listed below. EDR's Historical Topo Map Report is designed to assist professionals in evaluating potential liability on a target property resulting from past activities. EDRs Historical Topo Map Report includes a search of a collection of public and private color historical topographic maps, dating back to the late 1800s.

Search Res	ults:	Coordinates:	
P.O.#	NA	Latitude:	42.998959 42° 59' 56" North
Project:	31000318.001	Longitude:	-82.435857 -82° 26' 9" West
•		UTM Zone:	Zone 17 North
		UTM X Meters:	382962.81
		UTM Y Meters:	4761699.44
		Elevation:	601.48' above sea level
Maps Provid	ded:		
2019	1961		
2017	1952		
2016	1949		
2014	1939		
1991			
1976, 197	8		
1973			
1968			

Disclaimer - Copyright and Trademark Notice

This Report contains certain information obtained from a variety of public and other sources reasonably available to Environmental Data Resources, Inc. It cannot be concluded from this Report that coverage information for the target and surrounding properties does not exist from other sources. NO WARRANTY EXPRESSED OR IMPLIED, IS MADE WHATSOEVER IN CONNECTION WITH THIS REPORT. ENVIRONMENTAL DATA RESOURCES, INC. SPECIFICALLY DISCLAIMS THE MAKING OF ANY SUCH WARRANTIES, INCLUDING WITHOUT LIMITATION, MERCHANTABILITY OR FITNESS FOR A PARTICULAR USE OR PURPOSE. ALL RISK IS ASSUMED BY THE USER. IN NO EVENT SHALL ENVIRONMENTAL DATA RESOURCES, INC. BE LIABLE TO ANYONE, WHETHER ARISING OUT OF ERRORS OR OMISSIONS, NEGLIGENCE, ACCIDENT OR ANY OTHER CAUSE, FOR ANY LOSS OF DAMAGE, INCLUDING, WITHOUT LIMITATION, SPECIAL, INCIDENTAL, CONSEQUENTIAL, OR EXEMPLARY DAMAGES. ANY LIABILITY ON THE PART OF ENVIRONMENTAL DATA RESOURCES, INC. IS STRICTLY LIMITED TO A REFUND OF THE AMOUNT PAID FOR THIS REPORT. Purchaser accepts this Report "AS IS". Any analyses, estimates, ratings, environmental risk levels or risk codes provided in this Report are provided for illustrative purposes only, and are not intended to provide, nor should they be interpreted as providing any facts regarding, or prediction or forecast of, any environmental risk for any property. Only a Phase I Environmental Site Assessment performed by an environmental professional can provide information regarding the environmental risk for any property. Additionally, the information provided in this Report is not to be construed as legal advice.


Copyright 2022 by Environmental Data Resources, Inc. All rights reserved. Reproduction in any media or format, in whole or in part, of any report or map of Environmental Data Resources, Inc., or its affiliates, is prohibited without prior written permission.

EDR and its logos (including Sanborn and Sanborn Map) are trademarks of Environmental Data Resources, Inc. or its affiliates. All other trademarks used herein are the property of their respective owners.

Topo Sheet Key

This EDR Topo Map Report is based upon the following USGS topographic map sheets.

2019 Source Sheets



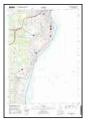


Port Huron

7.5-minute, 24000

7.5-minute, 24000

2017 Source Sheets





Port Huron

7.5-minute, 24000

7.5-minute, 24000

2016 Source Sheets



Lakeport

7.5-minute, 24000

2014 Source Sheets



Port Huron

7.5-minute, 24000



7.5-minute, 24000

Topo Sheet Key

This EDR Topo Map Report is based upon the following USGS topographic map sheets.

1991 Source Sheets



Port Huron

7.5-minute, 24000 Aerial Photo Revised 1986

1976, 1978 Source Sheets





Lakeport

Port Huron

7.5-minute, 24000 Aerial Photo Revised 1976 7.5-minute, 24000 Aerial Photo Revised 1973

1973 Source Sheets



Port Huron

7.5-minute, 24000 Aerial Photo Revised 1973

1968 Source Sheets



Port Huron

7.5-minute, 24000 Aerial Photo Revised 1967

Topo Sheet Key

This EDR Topo Map Report is based upon the following USGS topographic map sheets.

1961 Source Sheets



Lakeport

7.5-minute, 24000 Aerial Photo Revised 1958

1952 Source Sheets



Port Huron

7.5-minute, 24000

1949 Source Sheets



Port Huron

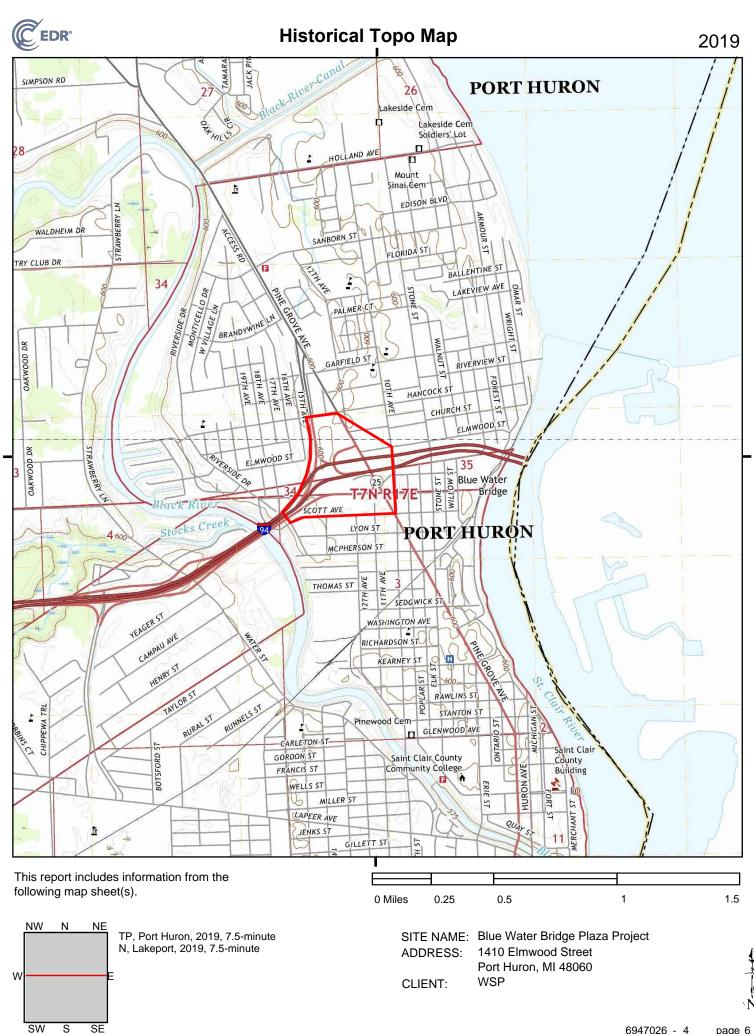
7.5-minute, 24000

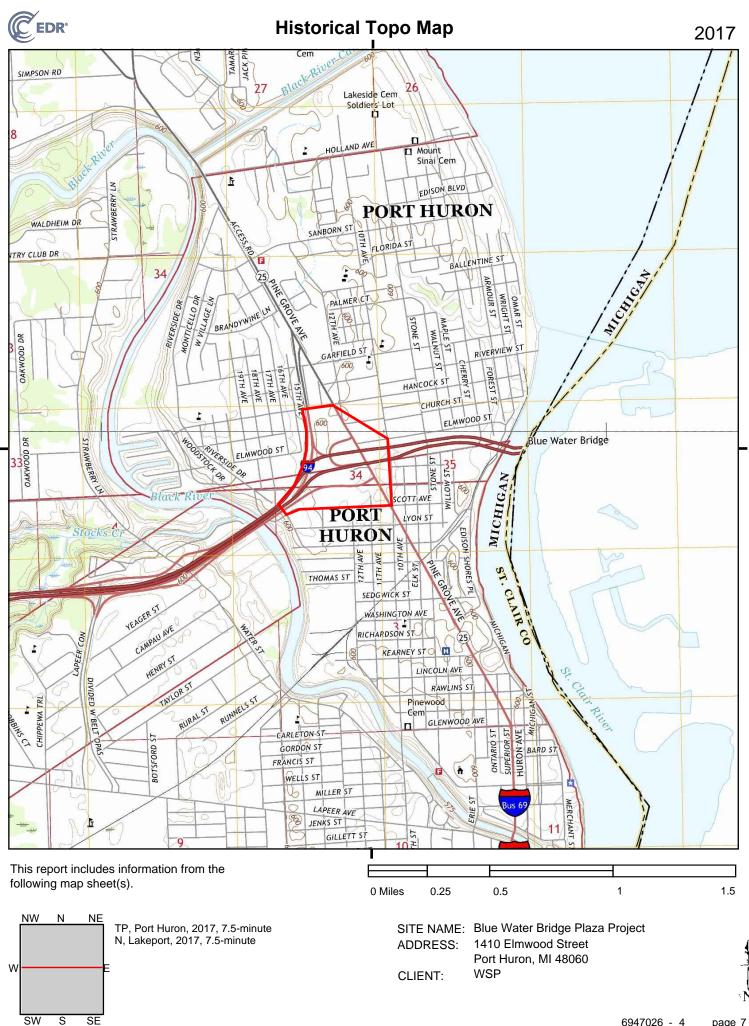
1939 Source Sheets

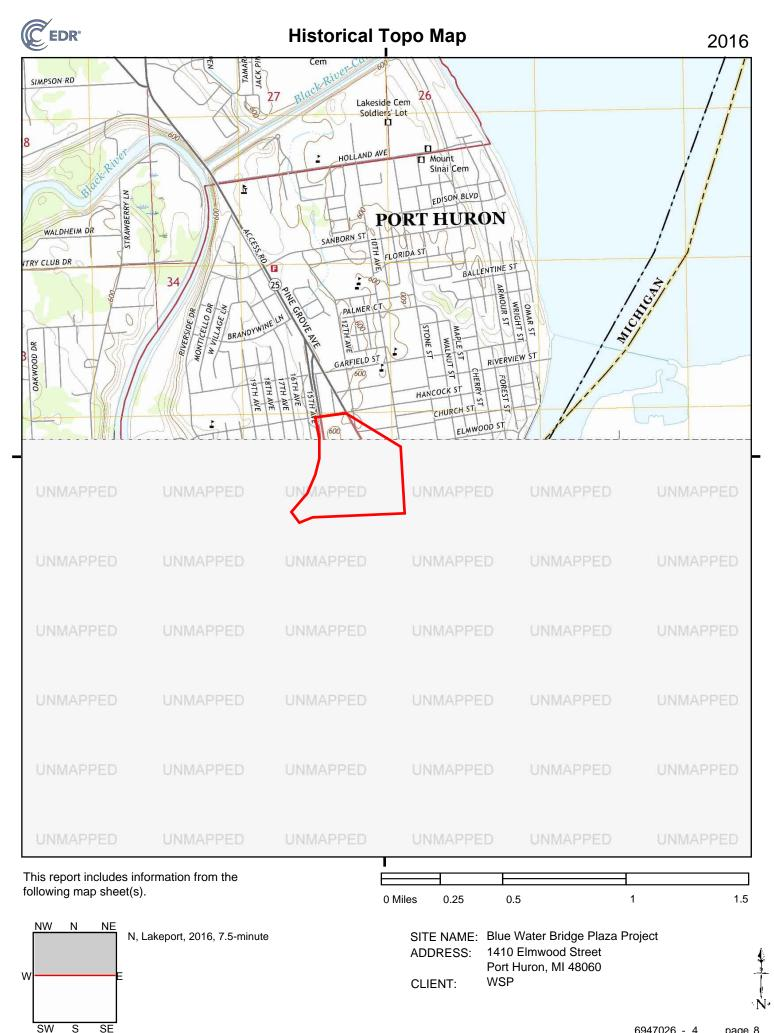


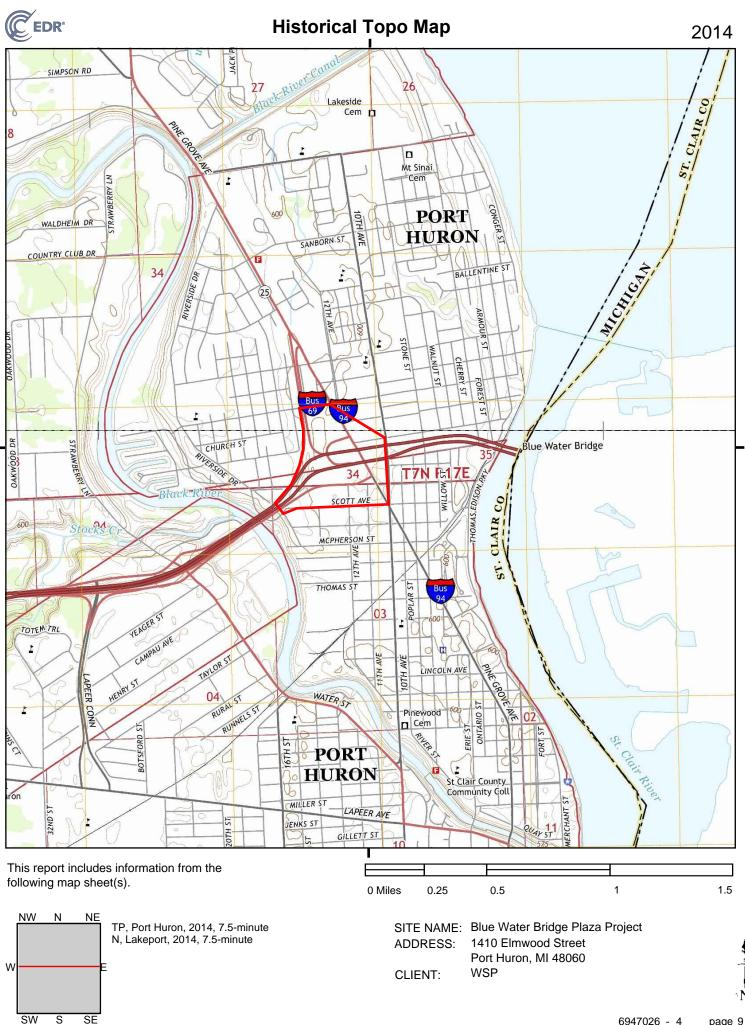
Port Huron

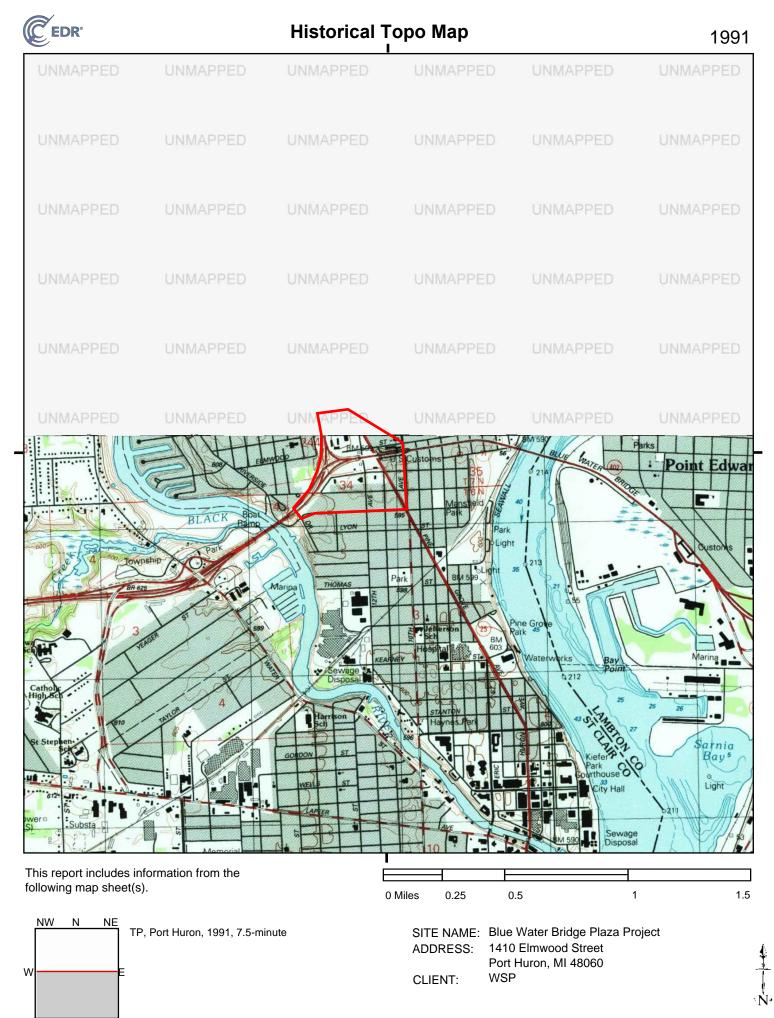
7.5-minute, 24000











SW

S

SE

6947026 - 4

page 10



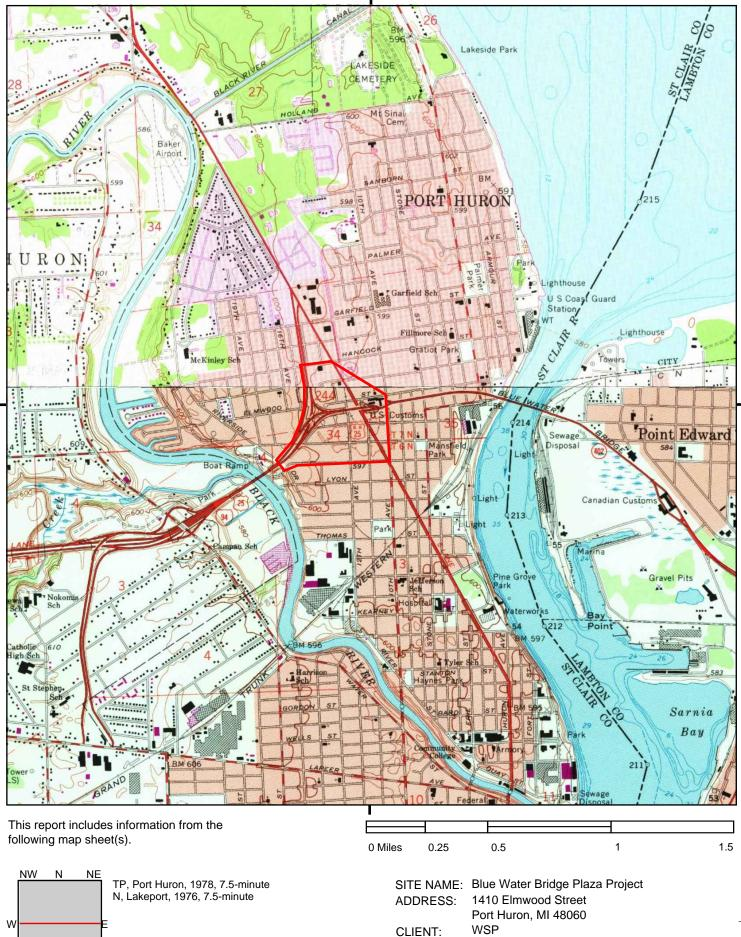
SW

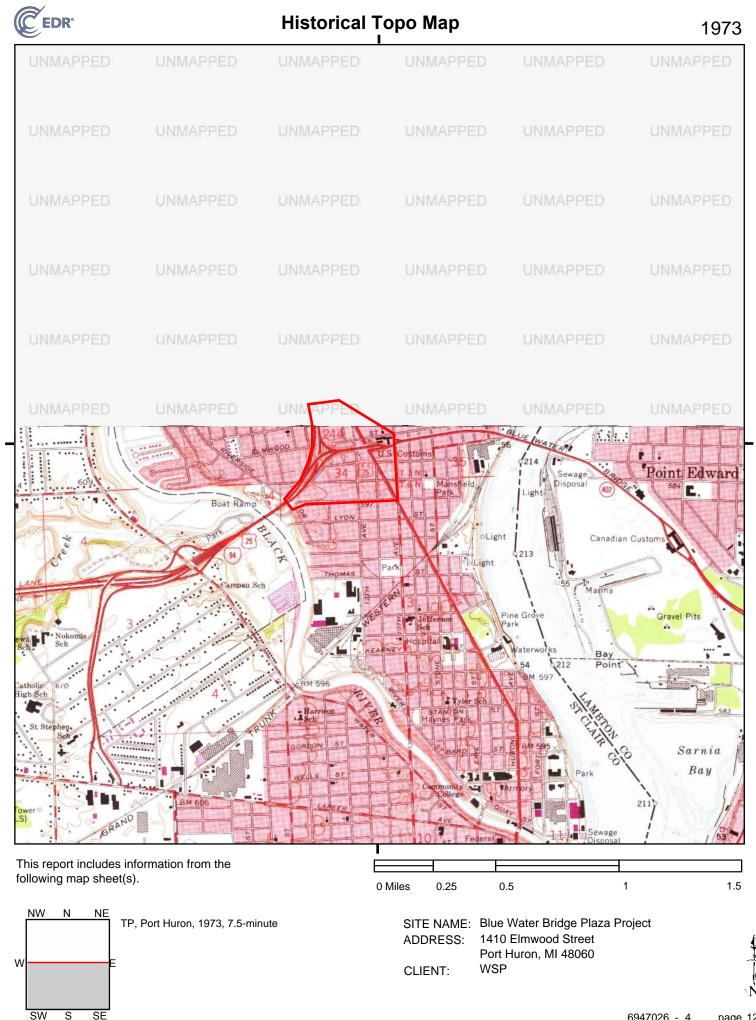
S

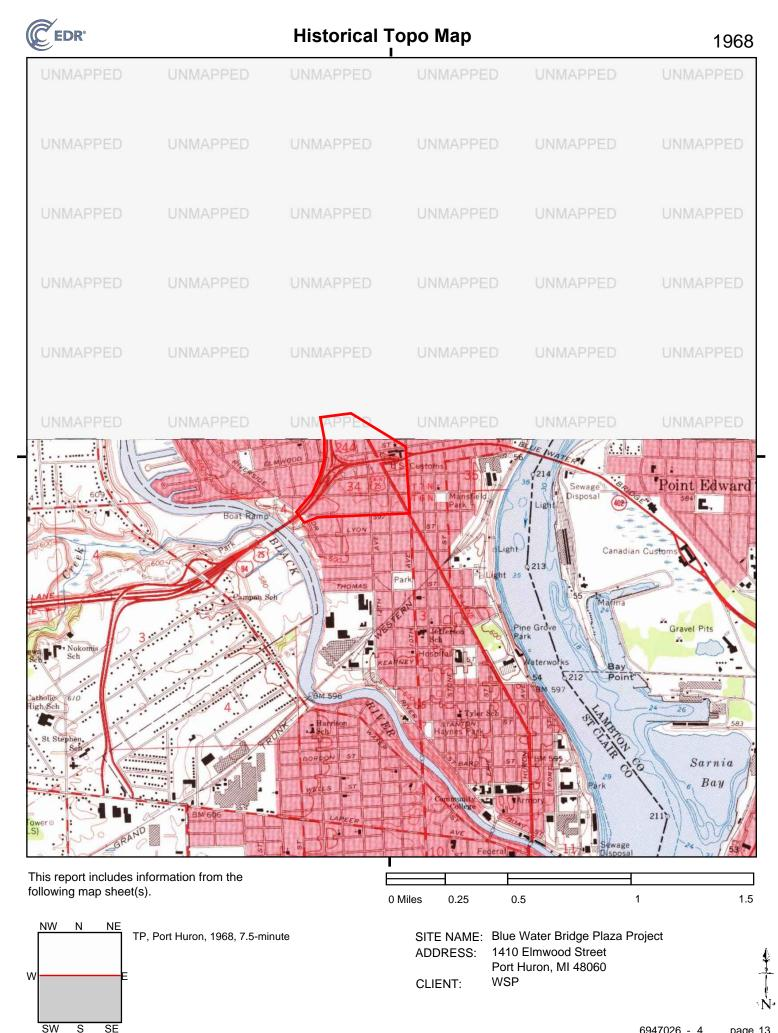
SE

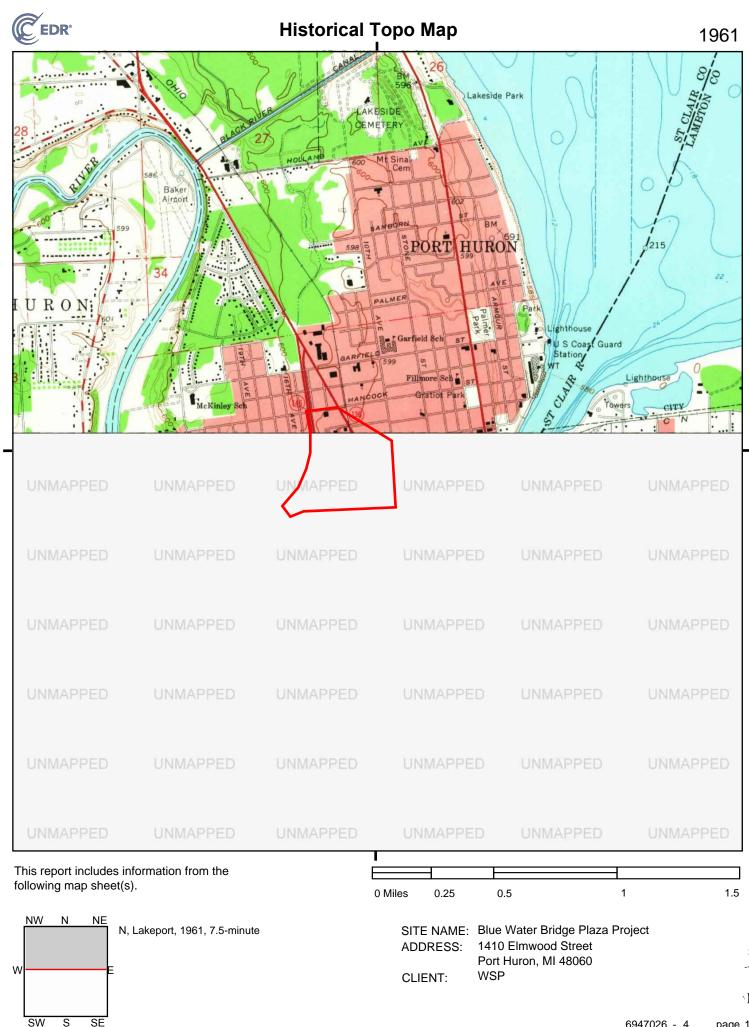
Historical Topo Map

1976, 1978



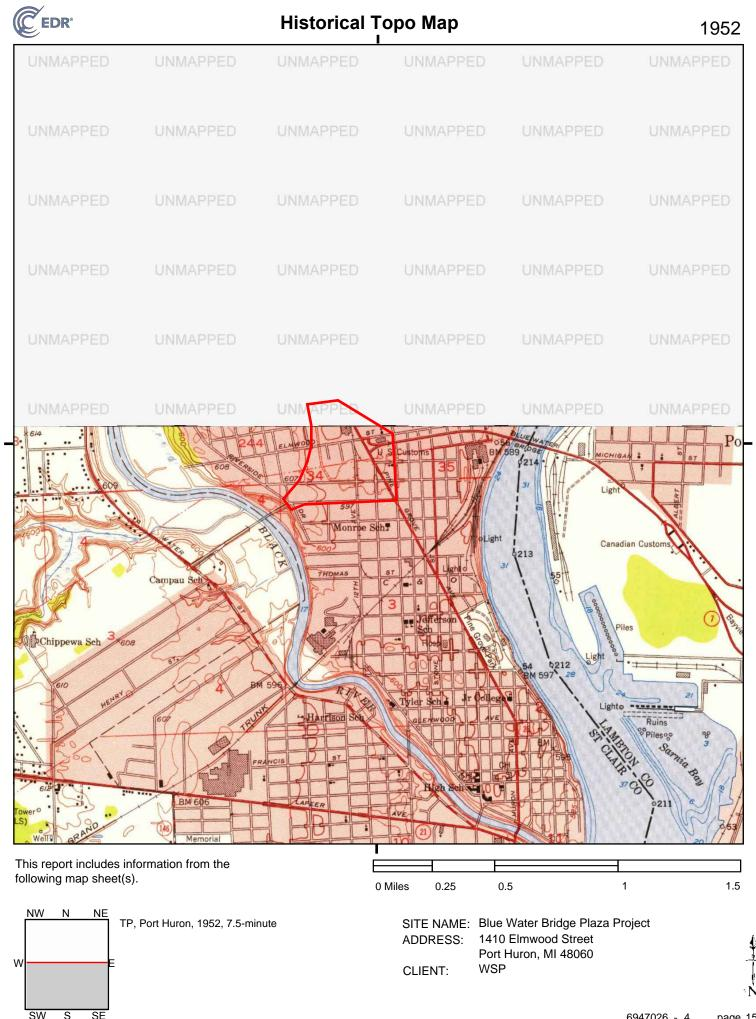


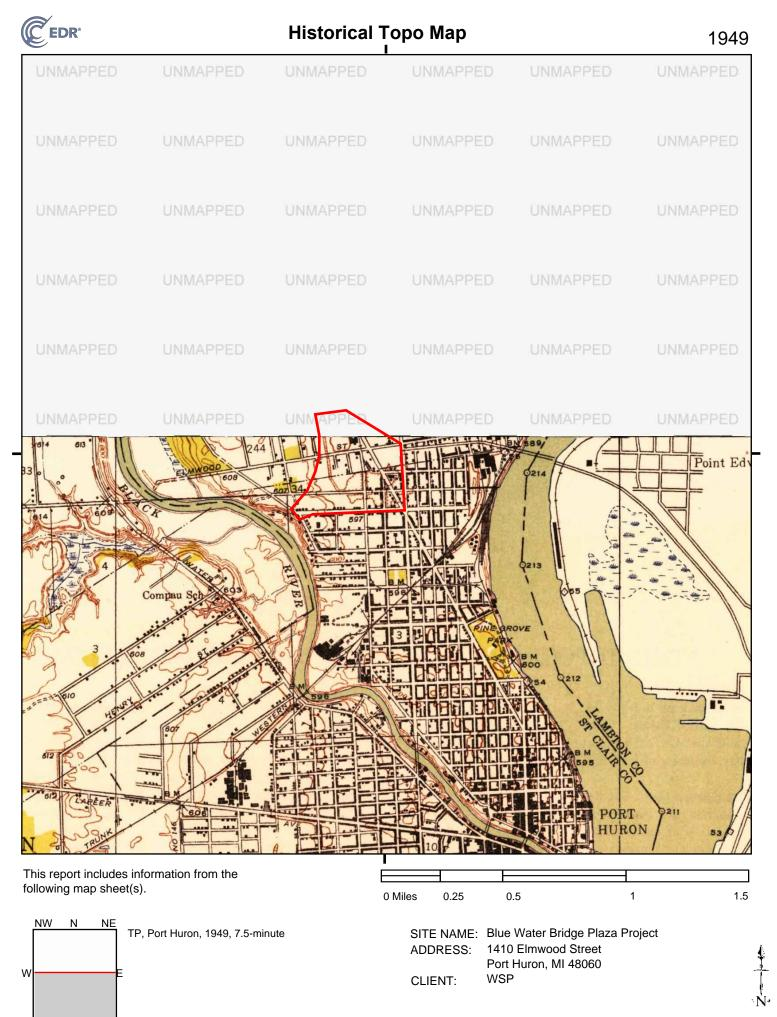




SW

S

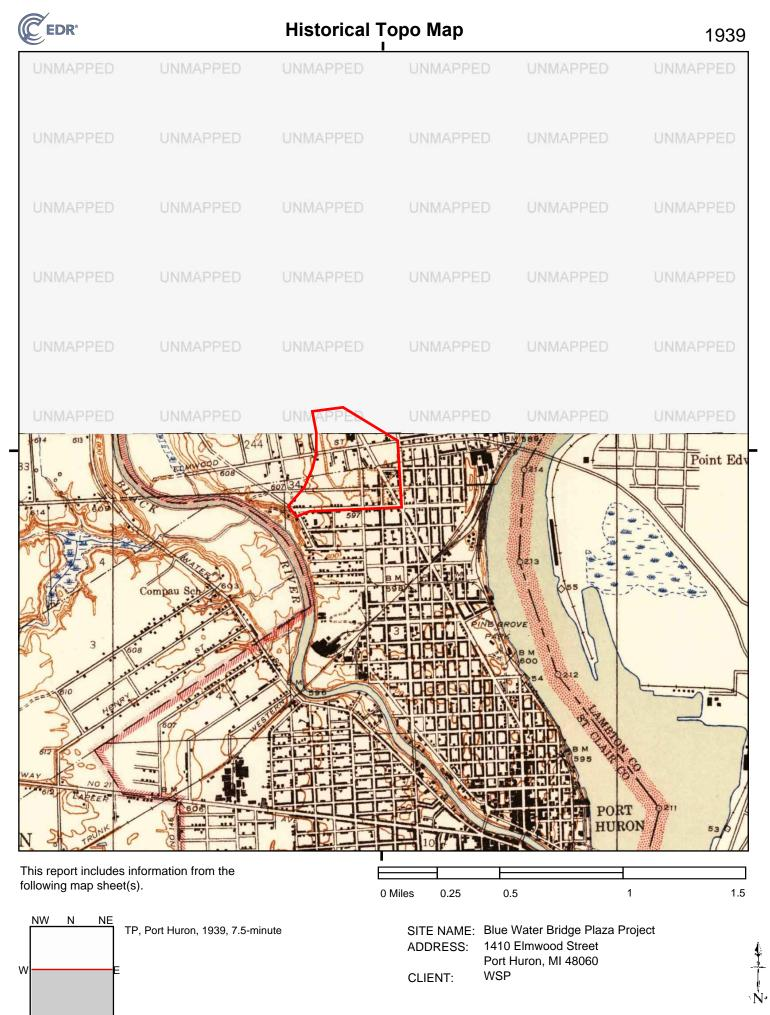




SW

S

SE



SW

S

SE

APPENDIX F: CITY DIRECTORY INFORMATION

Blue Water Bridge Plaza Project 1410 Elmwood Street Port Huron, MI 48060

Inquiry Number: 6947026.5 April 26, 2022

The EDR-City Directory Image Report



6 Armstrong Road Shelton, CT 06484 800.352.0050 www.edrnet.com

TABLE OF CONTENTS

SECTION

Executive Summary

Findings

City Directory Images

Thank you for your business. Please contact EDR at 1-800-352-0050 with any questions or comments.

Disclaimer - Copyright and Trademark Notice

This Report contains certain information obtained from a variety of public and other sources reasonably available to Environmental Data Resources, Inc. It cannot be concluded from this Report that coverage information for the target and surrounding properties does not exist from other sources. NO WARRANTY EXPRESSED OR IMPLIED, IS MADE WHATSOEVER IN CONNECTION WITH THIS REPORT. ENVIRONMENTAL DATA RESOURCES, INC. SPECIFICALLY DISCLAIMS THE MAKING OF ANY SUCH WARRANTIES, INCLUDING WITHOUT LIMITATION, MERCHANTABILITY OR FITNESS FOR A PARTICULAR USE OR PURPOSE ALL RISK IS ASSUMED BY THE USER. IN NO EVENT SHALL ENVIRONMENTAL DATA RESOURCES, INC. BE LIABLE TO ANYONE, WHETHER ARISING OUT OF ERRORS OR OMISSIONS, NEGLIGENCE, ACCIDENT OR ANY OTHER CAUSE, FOR ANY LOSS OR DAMAGE, INCLUDING, WITHOUT LIMITATION, SPECIAL, INCIDENTAL, CONSEQUENTIAL, OR EXEMPLARY DAMAGES. ANY LIABILITY ON THE PART OF ENVIRONMENTAL DATA RESOURCES, INC. IS STRICTLY LIMITED TO A REFUND OF THE AMOUNT PAID FOR THIS REPORT. Purchaser accepts this Report "AS IS". Any analyses, estimates, ratings, environmental risk levels or risk codes provided in this Report are provided for illustrative purposes only, and are not intended to provide, nor should they be interpreted as providing any facts regarding, or prediction orforecast of, any environmental risk for any property. Only a Phase I Environmental Site Assessment performed by an environmental professional can provide information regarding the environmental risk for any property. Additionally, the information provided in this Report is not to be construed as legal advice.

Copyright 2020 by Environmental Data Resources, Inc. All rights reserved. Reproduction in any media or format, in whole or in part, of any report or map of Environmental Data Resources, Inc. or its affiliates is prohibited without prior written permission.

EDR and its logos (including Sanborn and Sanborn Map) are trademarks of Environmental Data Resources, Inc. or its affiliates. All other trademarks used herein are the property of their respective owners.

EXECUTIVE SUMMARY

DESCRIPTION

Environmental Data Resources, Inc.'s (EDR) City Directory Report is a screening tool designed to assist environmental professionals in evaluating potential liability on a target property resulting from past activities. EDR's City Directory Report includes a search of available city directory data at 5 year intervals.

RECORD SOURCES

EDR's Digital Archive combines historical directory listings from sources such as Cole Information and Dun & Brad street. These standard sources of property information complement and enhance each other to provide a more comprehensive report.

EDRis licensed to reproduce certain City Directory works by the copyright holders of those works. The purchaser of this EDR City Directory Report may include it in report(s) delivered to a customer. Reproduction of City Directories without permission of the publisher or licensed vendor may be a violation of copyright.



RESEARCH SUMMARY

The following research sources were consulted in the preparation of this report. A check mark indicates where information was identified in the source and provided in this report.

<u>Year</u>	<u>Target Street</u>	Cross Street	<u>Source</u>
2017	\checkmark	$\overline{\mathbf{A}}$	EDR Digital Archive
2014	\checkmark	\checkmark	EDR Digital Archive
2010	\checkmark	\checkmark	EDR Digital Archive
2005	\checkmark	\checkmark	EDR Digital Archive
2000	\checkmark	\checkmark	EDR Digital Archive
1995	\checkmark	$\overline{\mathbf{A}}$	EDR Digital Archive
1992	\checkmark	\checkmark	EDR Digital Archive
1985	\checkmark	$\overline{\mathbf{A}}$	Polk's City Directory
1980	\checkmark	$\overline{\mathbf{A}}$	Polk's City Directory
1975	\checkmark	$\overline{\mathbf{A}}$	Polk's City Directory
1970	\checkmark	$\overline{\mathbf{A}}$	Polk's City Directory
1966	\checkmark	$\overline{\mathbf{A}}$	Polk's City Directory
1963	\checkmark	$\overline{\mathbf{A}}$	Polk's City Directory
1933	\checkmark	\checkmark	Polk's City Directory
1930	\checkmark	\checkmark	Polk's City Directory

<u>Year</u>

Target Street Cross Street

<u>Source</u>

TARGET PROPERTY STREET

1410 Elmwood Street Port Huron, MI 48060

<u>Year</u>	<u>CD Image</u>	<u>Source</u>
ELMWOOD	<u>) ST</u>	
2017	pg A4	EDR Digital Archive
2014	pg A15	EDR Digital Archive
2010	pg A28	EDR Digital Archive
2005	pg A40	EDR Digital Archive
2000	pg A52	EDR Digital Archive
1995	pg A66	EDR Digital Archive
1992	pg A79	EDR Digital Archive
1985	pg A93	Polk's City Directory
1985	pg A94	Polk's City Directory
1980	pg A100	Polk's City Directory
1975	pg A107	Polk's City Directory
1975	pg A108	Polk's City Directory
1970	pg A114	Polk's City Directory
1966	pg A119	Polk's City Directory
1963	pg A126	Polk's City Directory
1963	pg A127	Polk's City Directory
1933	pg A134	Polk's City Directory
1930	pg A140	Polk's City Directory
1930	pg A141	Polk's City Directory

Source

CROSS STREETS

<u>CD Image</u>

<u>Year</u>

<u>11TH AVE</u>		
2017	pg.A2	EDR Digital Archive
2014	pg.A12	EDR Digital Archive
2010	pg. A25	EDR Digital Archive
2005	pg. A37	EDR Digital Archive
2000	pg.A49	EDR Digital Archive
1995	pg.A63	EDR Digital Archive
1992	pg. A77	EDR Digital Archive
1985	pg. A91	Polk's City Directory
1985	pg.A92	Polk's City Directory
1980	pg.A98	Polk's City Directory
1980	pg.A99	Polk's City Directory
1975	pg.A105	Polk's City Directory
1975	pg.A106	Polk's City Directory
1970	pg. A112	Polk's City Directory
1970	pg. A113	Polk's City Directory
1966	pg. A118	Polk's City Directory
1963	pg.A124	Polk's City Directory
1963	pg.A125	Polk's City Directory
1933	pg.A132	Polk's City Directory
1933	pg.A133	Polk's City Directory
1930	pg.A138	Polk's City Directory
1930	pg.A139	Polk's City Directory

HANCOCK ST

2017	pg.A6	EDR Digital Archive
2014	pg. A17	EDR Digital Archive
2010	pg.A30	EDR Digital Archive
2005	pg. A42	EDR Digital Archive
2000	pg. A54	EDR Digital Archive

<u>Year</u>	<u>CD Image</u>	<u>Source</u>
1995	pg.A68	EDR Digital Archive
1992	pg.A80	EDR Digital Archive
1985	pg.A95	Polk's City Directory
1980	pg.A101	Polk's City Directory
1980	pg.A102	Polk's City Directory
1975	pg.A109	Polk's City Directory
1970	pg. A115	Polk's City Directory
1966	pg.A120	Polk's City Directory
1966	pg.A121	Polk's City Directory
1963	pg.A128	Polk's City Directory
1963	pg.A129	Polk's City Directory
1933	pg.A135	Polk's City Directory
1930	pg.A142	Polk's City Directory

PINE GROVE AVE

2017	pg.A8	EDR Digital Archive
2014	pg.A20	EDR Digital Archive
2010	pg.A32	EDR Digital Archive
2005	pg. A44	EDR Digital Archive
2000	pg.A56	EDR Digital Archive
1995	pg. A70	EDR Digital Archive
1992	pg. A82	EDR Digital Archive
1985	pg.A96	Polk's City Directory
1985	pg. A97	Polk's City Directory
1980	pg.A103	Polk's City Directory
1980	pg.A104	Polk's City Directory
1975	pg.A110	Polk's City Directory
1975	pg. A111	Polk's City Directory
1970	pg.A116	Polk's City Directory
1970	pg. A117	Polk's City Directory
1966	pg.A122	Polk's City Directory
1966	pg.A123	Polk's City Directory
1963	pg.A130	Polk's City Directory
1963	pg.A131	Polk's City Directory

<u>CD Image</u>	<u>Source</u>
pg.A136	Polk's City Directory
pg.A137	Polk's City Directory
pg.A143	Polk's City Directory
pg.A144	Polk's City Directory
pg.A145	Polk's City Directory
	pg.A136 pg.A137 pg.A143 pg.A144

City Directory Images

Target Street

-

Source EDR Digital Archive

11TH AVE 2017

1016	STEWART ADAMS & SON HEATING
1024	HOLMES QST INC
1030	BOYCHUCK, MARY
1101	GOSTINGER, THEODORE F
1111	TINGLEY, LEWIS A
1118	WARREN, TIMOTHY S
1125	GUTCHESS, MARK A
1129	NESBITT, KIMBERLY A
1203	FULLMER, AMY E
1212	SAMSON, DALE A
1216	
1217	GREEN, SUZANN E
1222	WELTMER, JAMES A
1225	BURTCH, DANIEL E
1302	MACKENZIE, GORDON J
1310	BRACE, KELLY
1312	STINEMAN, JAMES L
1315	KESNER, JEFFERY B
1317	TILLERY, PASSO L
1321	ISAAC, RONALD D
1324	CAUGHEL, ROY E
1327	SNYZER, STANLEY
1411	WHEELIHAN, VERONICA C
1420	SAMSON, DONALD E
1501	DEVROY, JEFFREY J
1507	SANCHEZ, NATASHA
1515	BOWEN, JACK C
1523	WESTLEY, SHAWN R
1527	SMITH, CAROL
1530	KOPPEL ROBERT H CONTRACTOR
1533	SHEFFER, TOM E
1633	SPENCER, LEONA M
1703	UREEL, PATRICIA A
1707	SHEER, AMY L
1710	PETRACH, JAMES M
1713	KOON, JO A
1716	HAYES, TINA M
1722	SERGENT, CORY
1733	MCROBERTS, DANIEL W
	RIDGEWOOD CUSTOM CARPENTRY
1807	EVERETT, NOEL
1821	OTTAWAY, LILLIAN L
1822	FOSTER, ROBERT E
1831	BAKER, MARK A
1903	NOWAK, ANGELA A
1906	JOHNSTON, JASON A
1907	WHEELIHAN, SUSAN I
1913	CRANDALL, CHARLES Z
1916	DUPUIE, LAURA L
1922	RIEHL, JEFFREY T

Target Street

-

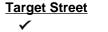
Cross Street ✓ Source EDR Digital Archive

11TH AVE

(Cont'd)

2017

1925	CANHAM, CATHERINE M
1927	JAMISON, DONALD A
1928	MCALLISTER, WILLIAM H
1929	ACKERMAN, JANAY M
2127	STATE OF MICHIGAN
2836	JOHNSON, TAMMY
2837	KREGER, KARI A
2841	NORTON, GARY H
2845	CORNELIUS, ROBERT T
2848	COURSE, MANDY L
2849	STIER, AMANDA M
2852	MAXBAUER, CAROL A
2853	MILES, KATHRYN S
2903	KERR, PENNY A
2904	MOSHER, LAURA A
2907	SMITH, SHARON A
2908	JOHNSON, SUE
2913	NEUMANN, GAIL M
2914	ATKINSON, SHERIA L
2919	MCKAY, JOANN A
2920	ARNOLD, DELO
2923	STEIN, MARK R
2926	HARRINGTON, STACEY R
2932	RUMLEY, JAMES P
2933	STEPHENS, JOAN M
3009	VINCENT, MICHELLE A
3012	BAKAY, DANIEL S
3013	PEARSON, MICHELLE K
3016	BREMERKAMP, RYAN C
3017	MCCARTY, KELSEY A
3021	BAUMANN, LORI A
3022	REMICK, JOHN C
3027	PIOTROWSKI, KASSANDRA J

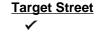


Cross Street

-

ELMWOOD ST 2017

815	BLOUNT, ORLANDO
010	SEARS, HEATHER
	SEKULA, JOE
909	BOWLES, NICHOLAS
919	MACDONALD, KEITH A
1009	HUTTON, TARA A
1021	JACOBS, RONALD C
1027	BANKSTON, DECEMBER J
1031	BAKEMAN, SAMANTHA
1111	ANTHONY, LEO
1115	FREDENDALL, JOAN E
1205	FELTON, THOMAS A
	MAY, KRISTIN D
1209	MAXWELL, CAROL D
1213	CIRKSENA, KATELYN T
1219	LOUKS, SALLY
1225	HALLER, ARISTOTTE J
1301	TOTTEN, ROSEANN A
1305	GROSS, ANDREW S
1309	ROSKEY, MARCIA L
1410	STATE OF MICHIGAN
	UNITED STATES GOVERNMENT
1904	WHITE, WILLIE R
1920	MATHEWS, JOEL C
1921	GAZDA, TINA
1922	GORINAC, ROBERT J
2002	SMITH, JEREMIAH R
2003	GORDON, MARGARET E
2007	SNIEGOCKI, DANIEL A
2008	DAWSON, CHRISTOPER D
2012	MAXON, LOREN M
2017	
2018 2021	
	PALMER, JAMIE J
2031 2101	BARNES, JOHN H HUDSON, DELLIS W
2101	DIGIUSEPPE, ROSALINE L
2102	KRAUSS, FLOYD L
2103	VAUGHN, DESIREE C
2128	CEASOR, DAVE T
2205	FENNER, JAMES T
2213	FALK, DAVID K
2224	FLAIG, RENNA J
2230	RICHTER, CHRIS A
2306	BURTWELL, COLIN
2311	OTTOBRE, OLGA
2316	KRAMER, AUSTIN J
2317	BADGER, CHRISTINA M
2318	ARCHAMBAULT, HOLLY M
2321	MULLINS, LUANA G



Cross Street

-

Source EDR Digital Archive

ELMWOOD ST 2017

2322	TAYLOR, GEORGE J
2403	LANDON, MICHAEL T
2406	POWERS, MONICA
2412	BEARMAN, FRED A
2413	PETHO, JIM
2417	PAPINAW, NATHAN L
2423	GOTTSCHALK, HALEY S
2514	KIDD, JANE E
2522	KEARNEY, JAMES H
2604	WORDEN, WILLIAM J
2610	BLOCK, CHARLES R
2715	PETTEE, RYAN C
2716	CANTWELL, BRENT
2804	ALLEN, TERRANCE W
2816	LUCAS, JAMES P
2835	HALL, NATHAN C
2838	CLOSS, ALWYN R
2839	AINSWORTH, RONALD
2847	LIPINSKI, DANN
2854	BLONDE, RICHARD P
2857	RANDALL, PAT R
2900	BAUER, JOSEPH
2905	COPPING, JAMES W
2912	CHARGOT, MICHAEL E
2926	CHEUNG, SIOE D
2927	BAUER, JOSEPH

-

HANCOCK ST 2017

509	MUCHA, IAN L
608	WALKER, BRENDA L
611	HINKLEY, MELISSA S
717	SANCHEZ, ROY
905	BLAND, EDWARD T
915	MASON, SARAH L
919	MCCLARTY, BARBARA
921	SAGE, TINA M
1015	BROWN, DAVID R
1018	ROBINSON, CRYSTAL M
1019	SCHINDLER, DAVID J
1104	BAIER, NATHAN
1115	NUTT, CLARENCE L
1116	BACON, JEANIE
	ZIMMER, RONALD
1119	PIONK, KAREN L
1124	YOUNG, MARGARET F
1201	BROWN, KATHERINE M
	KATHYS CHILD CARE
1202	NIEVES, KAREN
1206	LAGROW, JOSEPH
1207	VANDERGRIFF, CHESTER
1212	ROBERTS, GEOFFREY W
1215	BENTON, JAMES B
	MCGUFFIN, TYLER
1221	CHAMPALINE, BRIAN A
	ELLIS, ALLAN
	HAYES, DARCY
1222	MADISON, VICKY L
1301	BURKE, DAMION A
1304	FREDENDALL, LAWRENCE D
1314	CARMAN, MARY J
1319	HERMAN, TED W
1320	SMITH, MICHAEL S
1417	BEAN, VIRGIL
1429	SMITH, MARK D
1525	SMITH MICHAEL D FUNRL
1527	FIRST MICHIGAN BANK
	TALMER BANK & TRUST
1700	WENDYS
1718	PORT HURON LANES
1720	QUALITY INN
1905	HILLAKER, RICHARD D
1919	DIGGS, THOMAS E
2007	YECKS, DEAN E
2010	HINCHEN, NOREEN E
2014	WILLIAMS, LYNN M
2017	PERLEY, MARION A
2020	PORTIS, ANTHONY D
2108	STOREY, ANDREW

-

HANCOCK ST 2017

2112	SILK, JANET M
2114	HARRISON, ROBERT H
2115	INNOVATIVE HOUSING
2203	KANTZ, MICHELLE D
2208	TAYLOR, ROSEMARY J
2210	HAHN, SHERRIE L
2215	GROVE, CHRISTOPHER I
2304	JOES PARTY STOP
2305	JOLLY, KARY J
2311	ADUNN RITE
	THOMPSON, ROBIN L
2314	JACKSON, MARK T
2317	WEBB, ANDREA E
2405	QUANT, HOWARD
2416	FOWLER, DON R
2417	STEWART, JESSICA A
2421	CORONADO, LEONARDO F
2422	ORBAN, CHRISTOPHER R
2503	SENDZIK, WILLIAM W
2504	WILCOX, CHARLES L
2508	OGINSKY, ANTHONY M
2511	MIRELES, LAWRENCE R
2520	TENNISWOOD, CHARLES R
2602	SEMROW, JOSH A
2614	SIRACO, LOUIS
2615	PORT HURON AREA SCHOOL DISTRICT BOAR
2713	BASRAI, MARY K
2716	COGLEY, MICHAEL P

-

Source EDR Digital Archive

PINE GROVE AVE 2017

805	SPEEDY Q MARKETS
817	BLACK BLACK & BLACK LAW OFFICES
829	MILLER MAYTAG HOME APPLIANCE CENTER
917	BANKS BAIL BONDS
	GREAT LAKES LEGAL TEAM PLC
918	ADVANCED COMPUTERS
	ADVANCED NET
919	SIN CITY
	DR NORBERT P CZAIKOWSKI MD PC
	EYE CARE CENTER
	JAMES R VALICE MD
	M MAHDI BASHA DO
	SCOTT W BARTON DO
1024	
	TAYLOR, JESSIE M
1101	ADVANTAGE APPRAISAL
	KEARNS INSURANCE AGENCY INC
	KEARNS REAL ESTATE
1111	HEBNER, JACK H
	LONSBY, LARRY J
	SHARI SMITH COUNSELING
1204	CITY OF PORT HURON
1221	COUNTY OF ST CLAIR
	HEALTHACCESS HEALTH INFORMATION AND
	HURON MEDICAL
	PORT HURON HOSPITAL
1231	ADVANCED ORTHOPEDICS
	BASSAM MD NASR FACP
	DEMIAN NAGUIB MD
	KAVITA TUMMA MD
	LEONARD KARADIMAS DO
	MARWAN SHUAYTO MD
	NEUROLOGY CENTER OF MICHIGAN
	PHYSICIAN HEALTHCARE NETWORK
	PHYSICIANS HEALTHCARE NETWORK
	ROBERT L BAUER DO
1414	DANIELS TAX OFFICE
1418	BLUE WATER CITY CAB
	CITY CAB AIRPORT SHUTTLE SERVICE
1421	WITTLIFF INSURANCE AGENCY
1423	MCNAMEE INJURY & DISABILITY LAW
1434	SWEET, KAY A
1436	KRAFFT, TRACY L
	ORR, MEGAN A
1522	ANTHONY W BOUTT MD
	HURON SURGICAL CLINIC PC
	WALID DEMASHKIEH MD
	ZUBIN BHESANIA MD
1530	BLUE WATER GUARDIANSHIP SERVICES
	STERLING HEARING CENTER

-

Source EDR Digital Archive

(Cont'd)

	PINE GROVE AVE	2017
1530	THE ARC OF ST CLAIR COUNTY	
	VISITING ANGELS	
	WAYNE BOUCHER INVESTMENT BROKER	
	WILLIAM F SCHIEMAN III ATTY	
1535	PALMS KRYSTAL BAR & GRILL	
1600	ERNEST CAMERA SHOPPE	
1605	BENOITS STOCK OUTLET STORE	
1621	WARWICK MASK COMPANY	
1625	ON HOLD PROMOTION	
1635	MEHARGS PITSTOP PARTY SHOP	
1703	TAILORING BY ROBIN	
1707		
1711	VFW VETERANS OF FOREIGN WARS	
1721	MEREDITH FINANCIAL RESEARCH	
1737		
1806	SHEAR PROFESSIONAL	
1808	ALLSTATE	
1810	RUTKOWSKI TED REAL ESTATE INC	
1814	FYE, BRIAN	
	LAKE HURON VETERINARY CLINIC PC	
1831	TIMOTHY M GRONDIN DC	
	TOTAL HEALTH CHIROPRACTIC	
1834		
1837		
1912		
4040	LILLYS GAS STATIONS	
1918 2037		
2037 2321	TROY CLEANERS CONCERT TECHNOLOGIES	
2321	FEDEX	
	LIVINGSTON INTERNATIONAL	
	UNITED STATES GOVERNMENT	
	US FISH & WILDLIFE SERVICE	
	WILLSON INTERNATIONAL INC	
2402	CENTRAL TRANSPORT	
2425	AMMEX TAX & DUTY FREE SHOPS INC	
2509		
2516	CAWOOD AUTO SALES	
2010	CAWOOD HONDA	
2539	SUNRISE STORES	
2621	SPEEDWAY	
2626	TIM HORTONS	
2636	BECHTELL WHOLESALE	
2700	ALLEGIANCE INSURANCE AGENCY IX INC	
	FAMILY DOLLAR	
	PORT HURON MUSIC CENTER	
	VECTOR MARKETING	
2703	HYDROPONICS HIGHWAY	

WILTONS TV & APPLIANCE

-

PINE GROVE AVE

2709	TECHNO GEEKS
	THE DOGGY BARBER
2731	ANDERSONS PRO BAIT LLC
	PHOTO FACTORY
2740	INNOVATIVE TELESERVICES INC
2741	WALSHS PARTY STORE
2830	MAIN STREET DANCE CONNECTION
2832	MR VAPOR
2836	PAYLESS SHOESOURCE
	HAIR STOP
2840	
2842	COLONIAL RESTAURANT
2844	JETS PIZZA
2848	AMAZING ALKALINE WATER
2850	CHRISTOPHERS DESIGN STUDIO
2852	
2856	AMCO GROUP
	SHELL
2858	HEALTH & WELLNESS CENTER
2866	AMIGOS
2908	DAYS INN
	DAYS INN PORT HURON
2910	
2916	GRANT SMITH INSURANCE AGENT
2918	BAIL BOND FUGITIVE RECOVERY ACADEMY
2920	DAVID B FORSTER CPA LLCPORT HURON
0000	KAREN A FARR CPA CLAWSON FINANCIAL SERVICES
2928	
	FINANCIAL SERVICES CLAWSON VIP HAIR LOUNGE
2932	ADVANTAGE COUNSELING & EDUCATIONAL S
2932	BRIAN S DUDA FINANCIAL
2936	OHARE JASON INSURANCE AGENCY
2930	GRANT SMITH LUTCF
2930	GRANT SMITH LOTOF GRANT SMITH INDEPENDENT HEALTH INSU
3019	GRAZIADEI, KEITH
3013	KRUEGER, ALEXIS
3033	BRIGGS, MICHELLE
3033	HITCHINGS, CORAL J
3109	HOLMES, TERRI L
3103	JAQUETTE, DAVID B
3121	LEACH, DONALD B
3125	BACKSTROM, CAROL J
3131	CLINE, CYNTHIA C
3213	EGAN, RYAN P
3213	NORTH, MICHAEL J
3233	GARDNER, LEONARD G
3233	GUINN, JAMES K
3239	COLONIAL WOODS MISSIONARY CHURCH
3240 3243	PARMANN, MARY J
0240	$\mathbf{F}_{\mathbf{A}} = \mathbf{A} \mathbf{A} \mathbf{A} \mathbf{A} \mathbf{A} \mathbf{A} \mathbf{A} \mathbf{A}$

Cross Street

Source EDR Digital Archive

	- <i>V</i>		DR Digital Archive
	PINE GROVE A	VE 2017	7 (Cont'd)
3249	CIUL, JOE L		
3253	BUDGELL, ROBERT E		
3309	BUCKHANA, RICHARD V		
3313	ROWSE, DARELL C		
3321	LANGOLF, DANIEL W		
3325	LAGROW, JOSEPH R		
3331	BOUGHNER, DARREL C		
3335	MILBURN, RICHARD		
3341	RUMPTZ, LACEY		
3347	KINNEE, PATRICIA K		
3351	BERNUM, WILLIAM E		
3357	BONNEY, IDA M		
3401	HILT, MATTHEW R		
3407	FAULKNER, JOVAN R		
3413	SHANKS, BYRON M		
3419	ROSADO, TONY R		
3423	FORSTER, JEFFERY G		
3429	FERRIS, CRYSTAL A		
3435	MULLINS, JASON		
3502	ARBYS		
3504	BUGER KING		
3506	ADVANCE AMERICA CASH ADVANCE		
3510	CONTINENTAL HOME CENTERS		
3511	HULLETTS FARM MARKET & GREENHO	USE	
3515	EASTERN MICHIGAN RECOVERY		
3520	CUTTING EDGE HEALTH & FITNESS		
	M D GORGE & CO		
3524	BLUE WATER HABITAT RE STORE		
3530	CVS PHARMACY		
3534			
3536	SALLY BEAUTY SUPPLY		
3538			
3540	MANCINOS PIZZA & GRINDERS		
3543	REALTY EXECUTIVES INTERNATIONAL		
3550	MEDEXPRESS WIRELESSPCS MT LLC		
3552	GREAT WALL CHINESE RESTAURANT		
3554 3555	AQUA BLU TRANSPORTATION		
3000	TWISTED OAKS		
3560	MARY LYNN BEALS RN CCM		
3578	SUNRISE CONVENIENCE STORE		
3584	BURGER KING		
3585	KRISTIS KLOSET		
0000			

3600 FORD NORTHGATE

-

4040	
1016	
1024	
1030	
1101	
1106	
1111	
1114	BAILEY, DONIETA C
	RICHARDS, JAMES A
1115	
1116	
1118	
1121	
1125	BROADUS, JOHNATHAN
4400	
1129	,
1203	
1212	,
1215	
1216	
1217	
1222	
1227	
1229	,
1302 1310	
1310	
1312	
1317	
1321	
1324	
1324	
1327	
1411	GILL, MICHAEL D
1420	SAMSON, DONALD E
1501	
1507	
1515	
1521	
1523	
1527	
1530	
1533	
1621	
	HENRY L MEYERS MOVING & STORAGE INC
1633	
1703	
1707	-
1710	
1713	-
1716	
-	,

-

11TH AVE 2014

1722	TERPENING, KEVIN
1733	MCROBERTS, DOUGLAS W
	RIDGEWOOD CUSTOM CARPENTRY
1807	SLADE, BROOKE A
1814	PARMANN, CARY D
1815	OCCUPANT UNKNOWN,
1821	SAXARRA, TAMMY L
1822	FOSTER, ROBERT E
1825	GOSSMAN, KEVIN C
1831	SHARROW, DENNIS
1903	NOWAK, ANGELA A
1906	JOHNSTON, JASON A
1907	WHEELIHAN, SUSAN I
1913	HARWOOD, JENNY R
	PULLIAM, KATHY
1916	SMITH, LAURA L
1922	RIEHL, JEFFREY T
1925	CANHAM, CATHERINE M
1927	JAMISON, DONALD A
1928	MCALLISTER, WILLIAM H
1929	ROGERS, ROBERT
1932	CECKOWSKI, RANDY S
2033	PARKER, STACIE A
2103	HYSLOP, TINA M
2832	COLLINS, MELODY M
2833	MURPHY, SEAN R
2836	CORNELIUS, GERALD M
2837	KREGER, KARI A
2841	NORTON, GARY H
2844	HARRINGTON, ANN M
2845	CORNELIUS, ROBERT T
2848	COURSE, MANDY L
2849	OCCUPANT UNKNOWN,
2852	MAXBAUER, CAROL A
2853	MILES, KATHRYN S
2903	OCCUPANT UNKNOWN,
2904	MOSHER, LAURA A
2907	OCCUPANT UNKNOWN,
2908	JOHNSON, SUE
2913	NEUMANN, GAIL M
2914	ATKINSON, SHERIA L
2919	MCKAY, JOANN A
2920	ARNOLD, JESSE R
2926	MONARCH, WENDY E
2927	COPPING, JAMES W
2928	OCCUPANT UNKNOWN,
2932	RUMLEY, JAMES P
2933	STEPHENS, JOAN M
3009	VINCENT, MICHELLE A
3012	BAKAY, DANIEL S

	Targ	et	Street	
--	------	----	--------	--


(Cont'd)

11TH AVE 2014

- 3013 PIERSON, MICHELLE3017 MCCARTY, KELSEY L
- 3021 RUTKOFSKE, DANIEL J

-


- 3022 REMICK, JOHN C
- 3027 OCCUPANT UNKNOWN,
- 3028 LIGHT, KELLY



-

ELMWOOD ST 2014

811	SCHULZ, REVINA
815	CARPENTER, GAIL S
	SEKULA, JOE
909	RICH, LAURA
919	MCDONALD, KEITH
1009	HUTTON, TARA A
1021	JACOBS, RONALD C
1027	BANKSTON, DECEMBER J
1031	NORUP, SAMANTHA N
1111	ANTHONY, LEO
1115	FREDENDALL, JOAN E
1125	BRADT, BARENT D
1205	ELLIS, NICK D
	FELTON, ANTHONY
	PYWELL, ROBERT E
1209	MAXWELL, CAROL D
1213	CIRKSENA, ERIC D
1219	OCCUPANT UNKNOWN,
1225	HALLER, ANGELA
1301	CHRISTIE, JEANNE A
1305	GROSS, CHRISTOPHER
1309	ROSKEY, MARCIA L
1410	STATE OF MICHIGAN
	UNITED STATES GOVERNMENT
	UNITED STATES GOVERNMENT CUSTOMS AND
1433	
1509	
1904	WHITE, WILLIE R
1909	PRIVETTE, MARK S
1910 1017	BLAND, MARY T
1917	OCCUPANT UNKNOWN,
1920 1921	MATHEWS, JOEL C HERRIMAN, JAMES
1921	GORINAC, ROBERT J
1922	OCCUPANT UNKNOWN,
2002	SMITH, JEREMIAH R
2002	GORDON, MARGARET E
2000	SAMUELS, KIMBERLY E
2008	SCHNECK, JACQUELI
2012	MAXON, LOREN M
2017	HALL, AMY L
	TAYLOR, NELLIE
2018	SMITH, DANIEL B
2021	PALMER, BARBARA E
2028	DELANO, SHAWN R
2031	JANSEN, KIMBERLY N
2101	OCCUPANT UNKNOWN,
2102	DIGIUSEPPE, ROSALINE L
2103	KRAUSS, FLOYD L
2104	VAUGHN, GEORGE W



Cross Street

-

Source EDR Digital Archive

ELMWOOD ST 2014

2128 2205	CEASOR, SHAUN D FENNER, JAMES T
2205	FALK, DAVID K
2213	OCCUPANT UNKNOWN,
2219	FLAIG, RENNA J
2224	RICHTER, CHRIS A
2230	ANDERSON, RALPH L
2305	TAIT, MARVIN E
2300	OTTOBRE, OLGA
2316	BASKA, CHELSEA L
2310	KARVONEN, MELISSA L
2317	GRIFFIN, NICOLE
2318	HENGEMUEHLE, JAMES M
-	LANDON, MICHAEL T
2403 2406	POWERS, MONICA
	-
2412 2413	BEARMAN, FRED A PETHO, JIM
2413	OCCUPANT UNKNOWN,
2417	GOTTSCHALK, HALEY S
2423 2514	KIDD, JANE E
2514	NAWROCKI, MICHAEL A
2515	KEARNEY, JAMES H
2604	WORDEN, WILLIAM J
2604 2609	WOODS, BARRY G
2609 2610	BLOCK, CHARLES R
2010	PETTEE, RYAN C
2715	CANTWELL, BRENT
2804	ALLEN, TERRANCE W
2816	LUCAS, NICHOLAS F
2822	LEIBINGER, ROBERTA J
2830	TORRES, JOSE C
2835	TAGLIAVIA, DEAN A
2838	MIKOLAYEK, JASON M
2839	GUSKE, JUSTIN M
2846	SANDLER, HOWARD J
2840 2847	LIPINSKI, DANN
2854	BLONDE, RICHARD P
2857	RANDALL, PAT R
2900	OCCUPANT UNKNOWN,
2905	COPPING, MATTHEW J
2912	CHARGOT, MICHAEL E
2912	PAOLETTI, RACHEL E
2926	CHEUNG, SIOE D
2927	WERNER, MICHAEL A
2929	OCCUPANT UNKNOWN,
2020	

-

HANCOCK ST 2014

509	KOOIKER, MELISSA J
608	OCCUPANT UNKNOWN,
611	WOLFE, ERICA L
615	MCLAREN, TRACI L
709	KRAMP, ROSEANNA
703	SANCHEZ, ROY
719	LYNCH, JAMIE R
	BLAND, EDWARD T
905 012	OCCUPANT UNKNOWN,
913 015	
915	
919	LADUKE, JENNIFER
004	MCCLARTY, BARBARA
921	WADE, DEANNA M
1012	HILLER, GINA
1015	SHORT, BLAKE A
1018	ROBINSON, CRYSTAL M
1019	WHITEBREAD, CARO
1023	BAKER, DAVID
1102	SOVEREEN, ROSEMARIE
1104	BAIER, NATHAN
1115	NUTT, CLARENCE L
1116	HINE, JESSE S
	MURPHY, RYAN
	ZIMMER, RONALD
1119	ADOLPH, STEVEN A
1123	JEWELL, SARAH J
1124	YOUNG, MARGARET F
1201	KATHYS CHILD CARE
	OCCUPANT UNKNOWN,
1202	NIEVES, KAREN
1206	MOSES, CALVIN L
1207	FOUNTAIN, CHRISTOPHER E
	OCCUPANT UNKNOWN,
	TODD, JOHN J
1211	OCCUPANT UNKNOWN,
1212	OCCUPANT UNKNOWN,
1215	BENTON, JAMES B
	LEVENE, VALERIE A
	WALKER, JAPANNA R
1216	MCDANIEL, TAMMY
1221	CHAMPALINE, BRIAN A
	DISTELRATH, INA
	ELLIS, ALLAN
1222	FORTON, WENDY L
1301	BURKE, TIMOTHY
1304	FREDENDALL, EILEEN M
1307	WIEBE, ANN
1311	OCCUPANT UNKNOWN,
1314	DEVALLE, ELAINE A
1319	HERMAN, TED W

-

(Cont'd)

HANCOCK ST 2014

1320	SMITH, MICHAEL S
1417	BEAN, VIRGIL
1429	SMITH, MARK D
1506	OCCUPANT UNKNOWN,
1511	OCCUPANT UNKNOWN,
1516	DOMMER, CATHERINE
1525	SMITH ARTHUR C FUNRL
	SMITH FAMILY FUNERAL HOME
	SMITH MICHAEL D FUNRL
1527	FIRST MICHIGAN BANK
1700	CHERRY CREEK CORP WENDYS 216
1718	BOWLERS EDGE PORT HURON LANES
	PORT HURON LANES
1720	QUALITY INN
	QUALITY INN & SUITES
1905	HILLAKER, RICHARD D
1919	ADAMS, LISA K
2007	YECKS, DEAN E
2010	HINCHEN, NOREEN E
2014	WILLIAMS, LYNN M
2017	PERLEY, KIRK W
2108	OCCUPANT UNKNOWN,
2112	SILK, JANET M
2112	YARGER, LINDA D
2203	STEPHENSON, JENNIFER L
2203	TAYLOR, ROSEMARY J
2200	HAHN, SHERRIE L
2210	OCCUPANT UNKNOWN,
2213	OCCUPANT UNKNOWN,
2304	JOES PARTY STOP
2304 2305	JOLLY, KARY J
2305	OCCUPANT UNKNOWN,
2308	A DUNN RITE
2311	
0044	
2314	OCCUPANT UNKNOWN,
2317	
2404	OCCUPANT UNKNOWN,
2405	QUANT, HOWARD
2416	FOWLER, DON R
2417	OCCUPANT UNKNOWN,
2421	CORONADO, LEONARDO F
2422	ORBAN, CHRISTOPHER R
2504	WILCOX, CHARLES L
2508	BATEMAN, GERALD E
2511	MIRELES, LAWRENCE R
2520	CORRY, PATRICIA L
2602	GRACE, NATHANIEL E
2614	HATHAWAY, DONNA M
2615	PORT HURON AREA SCHOOL DISTRICT BOAR
2616	CURTIS, DAVID W

Cross Street ✓ Source EDR Digital Archive

(Cont'd)

HANCOCK ST 2014

2713 BASRAI, PATRICIA L

-

2716 COGLEY, MICHAEL F

-

PINE GROVE AVE 2014

817	BLACK BLACK & BLACK LAW OFFICE
829	MILLER MAYTAG HOME APPLIANCE CENTER
917	BANKS BAIL BONDS
	BANKS-WILLIAMS, KRYSTAL L
918	ADVANCED COMPUTERS
	ADVANCED NET
	GARRETTSON, TRAVIS
919	SIN CITY
933	TIMETRAK SYSTEMS
1000	BARTON SCOTT W DO
	BASHA MAHDI M DO
	CZAJKOWSKI NORBERT P MD PC
	EYE CARE CENTER OF PORT HURON
	VALICE JAMES R MD
1024	BEAUVAIS, ADRIENNE R
	TAYLOR, JESSIE M
1028	ROSSOW CHRISTOPHER DR
	ROSSOW CHRISTOPHER M DDS PLLC
1101	ANTER, JOSEPH
	KEARNS INSURANCE AGENCY INC
	KEARNS REAL ESTATE
1111	LONSBY, LARRY J
	YOUNG, SUZANN M
1204	CITY OF PORT HURON
1221	COUNTY OF ST CLAIR
	EMERGENCY CENTER
	HEALTHACCESS HEALTH INFORMATION AND
	PORT HURON HOSPITAL MENTAL HEALTH SE
1231	ADVANCED ORTHOPEDICS
	ADVANCED ORTHOPEDICS PHYSICAL THERAP
	ALJANABI HASAN MD
	ARTINIAN VASKEN MD
	ARTINIAN, VASKEN
	BASHA MICHAEL A DO
	HAIDAR ALI MD
	HAIDAR ALI MD FCCP
	KARADIMAS LENOARD DR
	LUKAS TIMOTHY DR
	NAGUIB DEMIAN MD
	NASR BASSAM MD
	PRECISION COMPUTER SOLUTIONS
	SHUAYTO MARWAN MD
	TUMMA KAVITA MD
1414	DANIELS TAX OFFICE
	DANIELS, THOMAS
1418	CITY CAB AIRPORT SHUTTLE SERVICE
	CITY CAB OF PORT HURON INC
1421	
1423	MCNAMEE MICHAEL

-

Source EDR Digital Archive

PINE GROVE AVE

1430	GOLDEN CROWN CATERING
	RIGHT TO LIFE
	SAINT CLAIR COUNTY RIGHT TO LIFE
1434	SWEET, KAY
1436	ORR, MEGAN A
	PLAIN, SARAH
1522	BRETTSCHNEIDER FRANK DO FAOCO
	HEARING & BALANCE CENTER OF PORT H
	HURON SURGICAL CLINIC
	OBERMYER NEAL MD FACS
	PORT HURON EAR NOSE & THROAT
1530	BLUE WATER GUARDIANSHIP SERVICES
	SCHIEMAN WILLIAM F III ATTY
	STERLING HEARING CENTER PORT HURON
	VISITING ANGELS
1535	CHICKEN IN THE ROUGH
	PALMS KRYSTAL BAR & GRILL
1600	ERNEST CAMERA SHOPPE
1605	BEINOTS STOCK OUTLET STORE
	BEIRNOTS CARPET ONE
1615	PINE GROVE CLEANERS
1621	WARWICK MASK COMPANY
1625	ON HOLD PROMOTION
1635	MEHARGS PITSTOP PARTY SHOP
1643	PLUMMER, ROBIN F
1703	ACKLEY, SAMANTHA
	KIRBY
1707	TAILORING BY ROBIN
1711	SCHOOR CHARLES VFW POST 796
1721	MEREDITH FINANCIAL RESEARCH
	MEREDITH TAX SERVICE
	SIGMA FINANCIAL CORP
1723	OCCUPANT UNKNOWN,
1806	SHEAR PROFESSIONAL
1808	ALLSTATE
	RUSTY FOURNIER ALLSTATE INSURANCE
1810	APPRAISERS & CONSULTANTS INC
	RUTKOWSKI TED REAL ESTATE INC
1814	FYE, BRIAN
1824	ATTORNEYS TITLE AGENCY LLC
1825	BANK OF AMERICA
1831	GRONDIN TIMOTHY M DC
	TOTAL HEALTH CHIROPRACTIC
1834	STATE FARM INSURANCE
1837	RYANS PARTY STORE
1912	
4040	LILLYS GAS STATIONS
1918	DEZIGNZ HAIR STUDIO
1922	HEALTH & HARMONY THERAPEUTIC MASSAGE

-

Source EDR Digital Archive

PINE GROVE AVE

E 2014 (Cont'd)

1936 2037 2111 2321	ADVASURE INSURANCE AGENCY TROY CLEANERS VICKERY, ROBERT ADT SECURITY SERVICES
	COLE INTERNATIONAL USA INC CATARACT
	CONCERT TECHNOLOGIES
	DHL DANZAS FAX FAX
	FEDEX TRADE NETWORKS LIVINGSTON INTERNATIONAL
	RUSSELL A FARROW
	UNITED STATES GOVERNMENT
	US FISH & WILDLIFE SERVICE
	WILLSON INTERNATIONAL INC
2402	CENTRAL TRANSPORT
2425	
2509	MCDONALDS
2516	CAWOOD AUTO CO
	CAWOOD AUTO SALES
	CAWOOD HONDA
	HERTZ
2539	
2616	
2621	
2626	RADIANT COMMUNICATIONS TIM HORTONS
2636	BECHTELL WHOLESALE
2030	
2100	PORT HURON MUSIC CENTER
2703	
2709	THE DOGGY BARBER
2727	CHASE
	CHASE BANK
2731	ANDERSONS PRO BAIT LLC
	PHOTO FACTORY
	TRIPLE A CLEANING & MAINTENANCE LL
2740	INNOVATIVE TELESERVICES INC
2741	WALSHS PARTY STORE
2830	MAIN STREET DANCE CONNECTION
2832	
2836	PAYLESS SHOESOURCE HAIR STOP
2838 2840	TUDHOPE OPTICAL
2840	COLONIAL RESTAURANT
2844	JETS PIZZA
2848	ADT SECURITY SERVICES
2010	ADVANCED ELECTROLYSIS CLINIC
	AMAZING ALKALINE WATER
2850	CHRISTOPHERS DESIGN STUDIO
2856	AMCO GROUP
2858	HEALTH & WELLNESS CENTER

-

Cross Street ✓ Source EDR Digital Archive

PINE GROVE AVE

2014	(Cont'd)
------	----------

2866	AMIGOS
	COLONIAL RED PEPPER THE
2908	COLONIAL INN
	DAYS INN
	TERRACE APARTMENTS
2910	RITEAID PHARMACY PORT HURON
2916	HG MOAK REAL ESTATE
2918	BAIL BOND FUGITIVE RECOVERY ACADEMY
2920	DAVID B FORSTER CPA LLC PORT HURON
	FORSTER DAVID B CPA
2928	BESSETTE, RHONDA J
	BLISS HAIR GALLERY
	RHOVELLTOS FLOWERS & GIFTS
2930	ALLEN, G
2934	HECK JACK C DDS
2936	OHARE JASON INSURANCE AGENCY
2938	SMITH GRANT INDEPENDENT HEALTH INSU
	SMITH & GRANT LUTCF
	SMITH GRANT INSURANCE AGENT
3019	GRAZIADEI, KATHLEEN M
3027	ZIMMER, STEVE J
3033	OCCUPANT UNKNOWN,
3037	HITCHINGS, CORAL J
3109	SCHRADER, MATTHEW C
3117	OCCUPANT UNKNOWN,
3121	LEACH, DONALD B
3125	BACKSTROM, CAROL J
3131	COWPER, DAROLD F
3213	EGAN, RYAN
3221	NORTH, MICHAEL J
3225	TORRICELLI, JEFFREY M
3231	MILLER, THERESA L
3233	GARDNER, LEONARD G
3239	GUINN, JAMES K
3240	COLONIAL WOODS MISSIONARY CHURCH
3243	PARMANN, MARY J
3249	OCCUPANT UNKNOWN,
3253	NANCY, BUDGELL
3309	KALLAL, JENNIFER K
3321	LANGOLF, DANIEL W
3325	LAGROW, JOSEPH R
3331	BOUGHNER, DARREL C
3335	MILBURN, RICHARD
3341	RUMPTZ, STEPHEN J
3347	KINNEE, PATRICIA A
3351	BERNUM, WILLIAM E
3357	BONNEY, IDA
3401	
3403	OCCUPANT UNKNOWN,
3407	FAULKNER, JOVAN R

-

Source EDR Digital Archive

PINE GROVE AVE

3413	SHANKS, BYRON M
3419	ROSADO, ANTHONY R
3423	FORSTER, JEFFERY G
3429	FERRIS, CRYSTAL A
3435	CHURCHILL, DEBRA A
3437	OCCUPANT UNKNOWN,
3502	ARBYS
3503	OCCUPANT UNKNOWN,
3506	ADVANCE AMERICA CASH ADVANCE
3511	HULLETTS FARM MARKET & GREENHOUSE
3515	EASTERN MICHIGAN RECOVERY
	INSURANCE CONNECTION INC THE
	LIGHTHOUSE INN
3519	LEDESMA, DANIEL J
3520	CUTTING EDGE HEALTH & FITNESS
	MD GORGE & CO
3521	DAVINCI TATTOO
3528	HONEYBAKED HAM
3534	
3536	SALLY BEAUTY SUPPLY
3540	MANCINOS PIZZA & GRINDERS
3543	
	RADIOSHACK
3554	
3555	AQUA BLU TRANSPORTATION
	TWISTED OAKS
3560	
3568	
3578	
3584	
3585	KRISTIS KLOSET
3600	FORD NORTHGATE
	NORTHGATE FORD INC

-

1030	RUSSELL, ADAM K
1101	
1106	BELL, ALLEN R
1100	COUCKE, ESPERANZA M
	KRAFT, JENNIFER L
1111	OCCUPANT UNKNOWN,
1111	
1114	RICHARDSON, CHAD C
	WARD, BRANDY J
1115	WALSH, ANGELA M
1116	KLEIN, ANDREW J
1118	
1119	LEVEY, MICHAEL C
1121	HERNANDEZ, CHERISH A
1125	GUTCHESS, MARK A
1129	FEILER, AMY
1203	FLEMING, GINA M
1212	SAMSON, DALE A
1215	TETREAU, CHARLES D
1216	JOHNSTON, JED S
1217	GREEN, SUZANN E
1222	WELTMER, JAMES A
1225	BURTCH, WILLIAM D
1227	GREEN, SANDRA
1229	ALEXANDER, ANTHONY
1310	WEBER, STEVE
1312	STINEMAN, JAMES L
1315	KESNER, JEFFERY B
1317	HARRIS, SHANNON M
1321	ISAAC, RONALD D
1324	CAUGHEL, ROY E
1326	MORGAN, ELIZABETH
1327	OCCUPANT UNKNOWN,
1411	OCCUPANT UNKNOWN,
1418	WARDLE, EDWARD A
1420	SAMSON, DONALD E
1501	DEVROY, JEFFREY N
1507	SANCHEZ, RICHARD
1515	BOWEN, ROBERT W
1521	EVENSON, THOR E
1523	WESTLEY, JAMES R
1527	OCCUPANT UNKNOWN,
1530	B & J KOPPEL INVESTMENTS
	ROBERT H KOPPEL CONTRACTOR
1533	SHEFFER, MELANIE A
1621	HENRY L MEYERS MOVING & STGE
	OCCUPANT UNKNOWN,
1633	WOODS, JOHN P
1703	MULLALLY, JEAN M
1707	KEARNS, MATTHEW E
	,

-

(Cont'd)

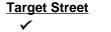
1710	PETRACH, JAMES M
1713	COLEMAN, SCOTT
1716	FOUNTAIN, SHANE
1721	OCCUPANT UNKNOWN,
1722	TERPENING, MARY E
1733	MCROBERTS, DOUGLAS W
	RIDGEWOOD CUSTOM CARPENTRY
1807	OCCUPANT UNKNOWN,
1814	HERRMANN, MATT R
1821	BARNES, LISA M
1822	FOSTER, ROBERT E
1825	GOSSMAN, KEVIN C
1831	SHARROW, ERICA L
1903	TILLERY, MARIO
1906	JOHNSTON, JASON A
1907	KESTNER, ROSE M
	WHEELIHAN, SUSAN I
1913	HARWOOD, JENNY R
1922	- /
1925	CANHAM, EUGENE
1927	JAMISON, DONALD A
1928	MCALLISTER, WILLIAM H
1929	ELLIS, MARK A
1932	CECKOWSKI, RANDY S
2016	
2021	DAY, ALICIA M
2022	STEWART ADAMS & SONS HTG & AC
2027	OCCUPANT UNKNOWN,
2033	
2402	ROBERTS FREDRIC B PHD PROVOST, LUCAN D
2103 2107	OCCUPANT UNKNOWN,
2107	TRANSPORTATION DEPT
2832	FITCHETT, MARK L
2832	FONTEND, KELLI J
2836	CORNELIUS, GERALD M
2837	KREGER, KARI A
2840	TUMMINELLO, TANYA
2841	NORTON, GARY H
2844	HARRINGTON, ANN M
2845	CORNELIUS, ROBERT T
2848	COURSE, MANDY L
2849	SMITH, TRACY A
2852	MAXBAUER, CAROL A
2853	MILES, KATHRYN S
2903	KERR, PENNY A
2904	MOSHER, LAURA A
2907	SMITH, SHARON A
2908	JOHNSON, CAROLYN S
	,

-

Cross Street ✓ Source EDR Digital Archive

(Cont'd)

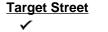
2913	NEUMANN, GAIL M
2914	REVNEW, JEAN L
2919	MCKAY, JOANN A
2920	ARNOLD, JESSE R
2923	STEIN, MARK R
2926	WAGLEY, MARK E
2927	COPPING, JAMES W
2928	OCCUPANT UNKNOWN,
2932	OCCUPANT UNKNOWN,
2933	STEPHENS, JOAN M
3008	OCCUPANT UNKNOWN,
3009	VINCENT, MICHELE A
3012	BAKAY, DANIEL S
3013	DAY, CARRIE E
3016	BISHOP, LAURA L
3017	HURREN, SCOTT J
3021	OCCUPANT UNKNOWN,
3022	REMICK, JOHN C
3027	WESSEL, MADELYNN C
3028	LIGHT, KELLY



-

ELMWOOD ST 2010

811 815	HALL, HEATHER E HEERING, SHELLEY B
909	ZAUNER, JON J MAPLE, RAYMOND
913	OCCUPANT UNKNOWN,
919	MCDONALD, KEITH
1009	OCCUPANT UNKNOWN,
1021	JACOBS, SHARON A
1027	HASKINS, LASHAWN
1111	ANTHONY, LEO J
1115	FREDENDALL, JOAN E
1125	BRADT, STORM J
	KOVATCH, FRANK L
	TETREAU, JASON S
1205	ELLIS, NICK D
	MOUSSEAU, RJ P
1209	MAXWELL, CAROL D
1213	CIRKSENA, ERIC
1219	WILLIAMSON, THOMAS
1225	FLEMING, BRIDGET D
1301	COTTON, R
1305	GROSS, DAVID J
1309	ROSKEY, MARCIA L
1410	TRANSPORTATION DEPT
4004	
1904	WHITE, WILLIE R
1909	PRIVETTE, MARK S
1910 1917	THORNTON, KIM S HARVEY, CHRIS
1917	MATHEWS, ELIZABETH M
1920	OCCUPANT UNKNOWN,
1921	BLAST IT POWERWASHING
1022	OCCUPANT UNKNOWN,
1924	BEARDEN, DAVID M
2002	SMITH, JEREMIAH R
2003	GORDON, MARGARET E
2007	SAMUELS-HERM, SANDRA L
2008	SCHNECK, JACQUELI
2012	NICHOLS, LATISHA K
2017	HILL, KASEY
2018	SMITH, DANIEL
2021	PALMER, EDISON J
2028	OCCUPANT UNKNOWN,
2031	JANSEN, KIMBERLY N
2101	HUDSON, DELLIS W
2102	DIGIUSEPPE, ROSALINE L
2103	KRAUSS, FLOYD L
2104	CERMENO, JOSE
2128	HASTINGS, DIANA L FENNER, JAMES T
2205	I LININER, JAIVIES I



Cross Street

-

Source EDR Digital Archive

ELMWOOD ST 2010

2213	FALK, DAVID K
2219	DICKINSON, CHRISTOPHER S
2224	BACON, FRANK
2230	RICHTER, BETTY M
2305	ANDERSON, MATT G
2306	TAIT, MARVIN E
2311	MAKI, KRISSA K
2317	STRAHAN, LARRY J
2318	ARCHAMBAULT, HOLLY M
2321	HENGEMUEHLE, MIKE
2322	HOWE, RONALD M
	TAYLOR, GEORGE J
2403	LANDON, MICHAEL T
2406	MITCHELL, OLLIE B
2412	BEARMAN, FRED A
2413	PETHO, KIMBERLY A
2417	POWELL, ANDRAE T
2423	MIDDLETON, JAMES A
2514	KIDD, GEORGE H
2515	OCONNOR, DENNIS J
2522	KEARNEY, JAMES H
2604	WORDEN, WILLIAM J
2604	TRESS, LEONARD L
2610	BLOCK, CHARLES R
2010	PETTEE, MELINDA H
2715	CANTWELL, KRIS L
	ALLEN, TERRANCE W
2804 2816	LUCAS, NICHOLAS F
2822	HAZARD, KRISTI E
2835	TAGLIAVIA, DEAN A
2838	OCCUPANT UNKNOWN,
2839	FIELD, S
2846	SANDLER, HOWARD J
2847	LIPINSKI, DARIN J
2854	BLONDE, RICHARD P
2857	RANDALL, PAT R
2900	KLOCEK, JAMES E
2905	COPPING, JAMES W
2912	CHARGOT, MICHAEL E
	INSURANCE MARKET INC
2913	PAOLETTI, RACHEL
2926	CHEUNG, SIOE D
2927	WERNER, MICHAEL A
2929	MADDEN, JESSE L
2937	SLINGERLAND, DONDRA L

-

HANCOCK ST 2010

509	KOOIKER, MELISSA J
608	WALKER, BRENDA L
615	HENDRICKS, STEPHANIE
709	HATT, BREIANN
700	KANKCZMERAC, S
111	
740	SANCHEZ, ROY
719	GOFF, ZORATY D
905	HAUNSTEIN, EMILY
	RASOOL, GARTH
	TARASKIN, K
915	MESSINA, DEAN M
919	MCCLARTY, BARBARA
921	WADE, DEANNA M
1012	SNYDER, STACY E
1015	WARNER, CHRISTA K
1018	MCMILLIAN, DEVON
1010	WHITEBREAD, CAROLINE A
1023	OCCUPANT UNKNOWN,
1102	SHERBUTT, ELISABETH
1104	BAIER, NATHAN
1115	NUTT, CLARENCE
1116	HALL, MORGAN
	JOHNSTEN, JAMES
	MURPHY, RYAN
	VERMULEN, ANN M
	ZIMMER, RONALD
1119	GRIMES, FRANKLIN
1123	OCCUPANT UNKNOWN,
1123	YOUNG, MARGARET F
	BARTON, TINA L
1201	
1202	NIEVES, K
1206	PUNG, DANIAL J
1207	SUARZ, M
	VANDERFRIFF, CHESTER R
1211	OCCUPANT UNKNOWN,
1212	ROBERTS, GEOFFREY W
1215	BUCK, LARRY
	KARL, PAUL A
	LEVENE, THOMAS
	RAPSON, JOHN
1216	ERARD, DWAYNE
1222	OCCUPANT UNKNOWN,
1301	TUNNINGLY, GEORGE B
1304	FREDENDALL, LAWRENCE D
1307	OCCUPANT UNKNOWN,
1311	NAPOLITAN, KEVIN G
1314	ANGELL, TODD E
1319	HERMAN, TED W
1320	SMITH, CHRISTOPHER B
1429	SMITH, MARK D

-

HANCOCK ST 201

0	(Cont'd)
---	----------

1506	THOMAS, PAUL J
1525	SMITH FAMILY FUNERAL HOME
	CITIZENS FIRST SAVINGS BANK
1527	
1700	WENDYS
1718	PHMI CORP
	PORT HURON LANES
1719	CHICKEN SHACK RESTAURANT
1720	HOLIDAY INN EXPRESSPORT HURON
1905	HILLAKER, RICHARD D
1919	ADAMS, LISA K
2007	YECKS, DEAN E
2010	BLIMKE, KATHERINE K
2014	WILLIAMS, LARRY D
2017	PERLEY, ELIZABETH N
2020	LUMPFORD, SHEILA K
2107	OCCUPANT UNKNOWN,
2108	CATANZARO, DAN V
2112	SILK, JANET M
2114	YARGER, LINDA D
2203	MEDFORD, TOBY M
2204	
2210	HAHN, SHERRIE L
2222	MCKINCH, STEVEN R
2304	ARMSTRONG, KATHY A
	JOES PARTY STOP
2305	BEEM, JAMES P
2308	REESE, BRAD J
2311	DUNN RITE DRAINS & SEWER RPRS
	OCCUPANT UNKNOWN,
2314	AGUINAGA, MICHAEL
2317	
2404	SANCHEZ, SHAWN
-	
2405	PARR, MATTHEW L
2416	FOWLER, DON R
2417	FOX, STEVEN C
2421	CORONADO, LEONARDO F
2503	KING, IVAN I
2504	WILCOX, CHARLES L
2508	BATEMAN, GERALD E
2511	MIRELES, LAWRENCE R
2520	TENNISWOOD, CHARLES R
	GRACE, NATHANIEL E
2602	
2614	OCCUPANT UNKNOWN,
2615	CRULL ELEMENTARY SCHOOL
	MC KINLEY ELEMENTARY SCHOOL
2616	CURTIS, DAVID W
2713	BASRAI, MARY K
2716	COGLEY, MICHAEL F

-

PINE GROVE AVE 2010

817	BLACK BLACK & BLACK
	BLACKBLACK&BLACKCOM
829	MILLER MAYTAG HM APPLIANCE CTR
917	BANKS BAIL BONDS
	CALVERT BAIL BONDS
	CORNELL, A
	FOLEY, LINDA
010	
918	ADVANCED COMPUTERS
010	GARRETTSON, TRAVIS SIN CITY
919 920	BLUE WATER GLASS INC
	EYE CARE CTR OF PORT HURON
	JONES, KATHRYN E
1024	ROSSOW CHRISTOPHER DDS
1101	ANTER, JOSEPH
1111	DAVID, PATRICIA A
	DAVIES, HARLAN
	LONSBY, LARRY
	OPPLIGER LAW FIRM
1200	PORT HURON WATER TREATMENT
1221	EMERGENCY CENTER
	KOSS SARAH L
	KUT MICHELLE K
	LANE PATSY H
	MESS LILLIAN E
	MOLLAN TRACY L
	PORT HURON HOSP PHARM PLACE
	PORT HURON HOSPITAL
	SCHILL WENDY A
	ST CLAIR COUNTY MED EXAMINER
	TOMASZEWSKI CHRISTINE E
	TRI HOSPITAL MRI CTR
	WETZEL VALERIE
	WOMENS WELLNESS
1231	ADVANCED ORTHOPEDICS PHYSICAL
4007	PHYSICIAN HEALTHCARE NETWORK
1327	VARGO, NICHOLAS
1337	MORRISON, GAIL I
1414	
1418	CITY CAB OF PORT HURON
1421	SHARON PARRISH LAW OFFICES
1400	
1430 1434	
1434 1436	LAFFERTY, JENNIFER SHAW, MONICA
1436	HURON SURGICAL CLINIC
IJZZ	PORT HURON EAR NOSE & THROAT
	PORT HURON LASER CTR

-

Source EDR Digital Archive

PINE GROVE AVE

1530	CALDERON HERMINIO MD
	CARPENTER CHIROPRACTIC
	CLIVE PETER JOHN MD
	DEVON TITLE
	FAHIM IBRAHIM PC
	MAUCH EDWARD J MD
	MC KESSON CORP
	REAL ESTATE MASTERS OF AMERICA
	ROE, RONALD
	SONUS HEARING CARE CTR
	XRAY ASSOCIATES
1535	CHICKEN IN THE ROUGH
	PALMS KRYSTAL BAR & GRILL
1600	ERNEST CAMERA SHOPPE
1605	BIERNOTS STOCK OUTLET STORE
	CARPET ONE BIERNOTS
1615	PINE GROVE CLEANERS
1621	WARWICK MASK & EQUIPMENT INC
1625	ON HOLD PROMOTION
1635	MEHARGS PITSTOP PARTY SHOP
1703	BILLS VACUUM CLEANER SHOP
	KIRBY CO
	SHAGENE, ROBERT J
1711	VETERANS OF FOREIGN WARS
1721	MEREDITH FINANCIAL RESEARCH
	MEREDITH TAX SVC
	SIGMA FINANCIAL CORP
1737	OCCUPANT UNKNOWN,
1806	SHEAR PROFESSIONAL
1808	ALLSTATE INSURANCE
	ALLSTATE INSURANCE CO
1810	TED RUTKOWSKI REAL ESTATE INC
1814	FYE, BRIAN
1824	UPS SUPPLY CHAIN SOLUTIONS
1825	BANK OF AMERICA
1830	QUALITY MATTRESSES
1831	TOTAL HEALTH CHIROPRACTIC
1834	OCCUPANT UNKNOWN,
	PETZ INSURANCE INC
	STATE FARM BANK
1837	RYANS PARTY STORE
1912	ADMIRAL PETROLEUM CO
1918	DEZIGNZ HAIR STUDIO
1922	HEALTH & HARMONY THERAPEUTIC
4000	THERAPEUTIC ALTERNATIVE
1936	ADVASURE INSURANCE
2023	CAMPAU AUTO SALES
0444	ECONO CAR RENTALS LLC
2111	
2136	AURELIA TRUCKING CO

-

Cross Street ✓ Source EDR Digital Archive

(Cont'd)

PINE GROVE AVE 2010

2321	AFFILIATED CUSTOM BROKERS USA
	AIR EXPRESS
	BCB INTL INC
	BUCKLAND GLOBAL TRADE SVC
	CATARACT CUSTOMHOUSE BROKERAGE
	EXPEDITORS INTERNATIONAL
	FEDEX TRADE NETWORKS
	NORMAN G JENSEN INC
	PBBUSA INC
	RUSSELL A FAROW
	TRANS AMERICAN CUSTOMHOUSE
	UPS FREIGHT
	US CUSTOMS SVC
	US FOOD & DRUG ADMINISTRATION
2402	CENTRAL TRANSPORT PORT HURON
2425	AMMEX TAX & DUTY FREE SHOPS
2509	MC DONALDS
2516	CAWOOD AUTO
2539	AMOCO EXPRESS FOOD DEPOT
2560	NANSON, GARY J
2621	TOTAL PETROLEUM INC
2626	RADIANT COMMUNICATIONS
	TIM HORTONS
2636	BECHTELL WHOLESALE
2700	BLONDIES HAIR SALON
	FAMILY DOLLAR STORE
	MERCHANTS DELIVERY SVC INC
	PORT HURON MUSIC CTR
2703	WILTONS TV & APPLIANCE
2709	DOGGY BARBER
2731	ANDERSON PRO BAIT LLC
	PHOTO FACTORY
2740	INNOVATIVE TELESERVICES INC
2741	WALSHS PARTY STORE
2830	MAIN STREET DANCE CONNECTION
2832	BUILD A BOARD
	PHONES PLUSALL STAR WIRELESS
2836	PAYLESS SHOE SOURCE
2838	HAIR STOP
2840	TUDHOPE OPTICAL CO
2842	COLONIAL RESTAURANT
2844	JETS PIZZA
2846	COLONIAL LAUNDRY
2850	CHRISTOPHERS FLOWERS
2852	WHITE CASTLE
2854	BULK FOOD WAREHOUSE
2856	KMA OIL
2866	AMIGOS MEXICAN RESTAURANT
2908	
2910	
2010	

-

(Cont'd)

PINE GROVE AVE 2010

0040	
2916	
2918	BUDGET BAIL BOND AGENCY LLC
2920	FARR KAREN A CPA
0000	FORSTER DAVID B CPA
2928	
	RHOVELLTOS FLOWERS & GIFTS
0000	
2930	KOHANOV PHILLIP A OD ODGERS RICHARD E DDS
2932	HECK JACK C DDS
2934 2936	JOHN GILBERT AGENCY
2930	
2930 2940	D A RESIDENTIAL
2940 3019	GRAZIADEI, KATHLEEN M
3019	ZIMMER, STEVE J
3033	MOSER, WILLIAM J
3037	HITCHINGS, CORAL J
3109	OCCUPANT UNKNOWN,
3113	R D PHOTOGRAPHY
3117	OCCUPANT UNKNOWN,
3121	LEACH, DONALD B
3125	BACKSTROM, CAROL J
3131	COWPER, DAROLD F
3213	EAGEN, RYAN P
3221	NORTH, MICHAEL J
3225	OCCUPANT UNKNOWN,
3231	MILLER, THERESA L
3233	GARDNER, LEONARD G
3239	GUINN, JAMES K
3240	COLONIAL WOODS MSSNRY CHURCH
3243	PARMANN, MARY
3249	SCOTT, HELEN D
3253	BUDGELL, ROBERT E
	BUDGELLS PERFORMANCE PLUS
3303	OCCUPANT UNKNOWN,
3309	KALLAL, JENNIFER K
3313	ROWSE, DARELL C
3321	LANGOLF, DANIEL W
3325	LAGROW, JOSEPH R
3331	BOUGHNER, DARREL
3335	MILBURN, RICHARD A
3341	OCCUPANT UNKNOWN,
3347	KINNEE, PATRICIA A
3351	BERNUM, WILLIAM E
3357	BONNEY, IDA M
3401	
3403	HAMILTON, CHRISTOPHER Q
3407	KRUEGER, KEVIN G
3413	SHANKS, BYRON M
3419	ROSADO, ANTHONY R

-

Source EDR Digital Archive

PINE GROVE AVE

3423	FORSTER, JEFF G
3429	FERRIS, CRYSTAL A
3437	OCCUPANT UNKNOWN,
3503	MIRON, JAY E
3504	PORT HURON HOSP PHYSICAL THRPY
3506	ADVANCE AMERICA
3510	AARONS SALES & LEASE OWNERSHIP
3511	HULLETTS FARM MARKET
3514	FASHION BUG
3515	ADVANCED ELECTROLYSIS CLINIC
	BUY CANADIAN RX
	COMFORT KEEPERS
	EASTERN MICHIGAN RECOVERY
	G & G MARKETING
	MICHIGAN BUSINESS ACCOUNTING
	WINSHALL WILLIAM
3519	SQUIRES, NORMAN F
3520	CUTTING EDGE HEALTH & FITNESS
3521	DAVINCI TATTOO
3530	CVS PHARMACY
3534	DOLLAR BILLS
3536	SALLY BEAUTY SUPPLY
3538	BO RICS
3540	MANCINOS PIZZA & GRINDERS
3543	HOME TOWNE REALTY CO
	NERDS ON SITE INC
	PIT STOP COMPUTER REPAIRS
3550	BLOCKBUSTER VIDEO
3552	
3554	GREAT WALL CHINESE RESTAURANT
3555	ALF INSURANCE AGENCY
3560	CEPEDA, TINACIA
	GRAHAM, DONALD M
	MEDLIFE RESOURCE
	THORNTON DONALD MD
	UPS STORE
3562	HOLLYWOOD NAILS
3578	SUNRISE CONVENIENCE STORE INC
3584	BURGER KING
3585	KRISTIS KLOSET

-

Source EDR Digital Archive

1010	
1016	YOUNG SIGN CO
1030	BOWERS, PATRICK F
1101	OCCUPANT UNKNOWN,
1106	COUCKE, ESPERANZA M
1111	
1114	RICHARDSON, CHAD
1115	OCCUPANT UNKNOWN,
1116	KLEIN, ANDREW J
1118	
1119	
1121	HERNANDEZ, CHERISH A
1125	GUTCHESS, MARK A
1129	
1203	
1212	SAMSON, DALE A
1215	TETREAU, CHARLES D
1216	JOHNSTON, JED S
1217	
1222	
4005	
1225	BURTCH, EDWARD E
1227	
1229	SMITH, DAVID J
1302	DOVE, GERALD
4045	GRENON, BRANDON
1315	
1317	PENNINGTON, JOSEPH
1321	ISAAC, RONALD D
1324	
1326 1327	OSIECZONEK, RONALD L KOTOWSKY, SHANNON K
1327	WHEELIHAN, VERONICA C
1411	WARDLE, EDWARD A
1410	SAMSON, DONALD E
1420	DEVROY, JEFFREY N
1507	OCCUPANT UNKNOWN,
1515	DUENAZ, TAMMI K
1521	OCCUPANT UNKNOWN,
1523	CLARK, CASSIE
1525	DOWEN, BRIAN S
1530	KOPPEL ROBERT H CONTRACTOR
1533	OCCUPANT UNKNOWN,
1621	OCCUPANT UNKNOWN,
1633	HICKMAN, KIMBERLY A
1703	UREEL, EMIL F
1703	LOXTON, GREG
1710	PETRACH, JAMES M
1713	KRAMPIEN, JAMES E
1716	HAYES, ALLEN J

-

Cross Street ✓

2005

Source EDR Digital Archive

11TH AVE

1721	GRAY, LUCY E
1722	TERPENING, MICHAEL
1733	MCROBERTS, DOUGLAS W
	RIDGEWOOD CUSTOM CARPENTRY
1807	SETTER, ARTHUR J
1814	PARMANN, CARY D
1815	THORNTON, MIKE J
1821	BARNES, LISA M
1822	FOSTER, ROBERT E
1825	GOSSMAN, KEVIN C
1831	BUMP, THOMAS L
1906	JOHNSTON, JASON A
1907	WHEELIHAN, FRANK A
1913	ROSS, TERRANCE A
1916	TOLER, JAN
1922	RIEHL, JEFFREY T
1925	CANHAM, EUGENE
1927	JAMISON, DONALD A
1932	CECKOWSKI, RANDY S
2016	BCM SHOE REPAIR
2021	CASTILLO, ERNEST J
2027	SAYER, CHRIS
2033	ARCIER, ANN
	CENTER FOR PERSONAL GROWTH PC
	DR FRED ROBERTS
	JOHN SARCAR MD
2103	VISGA, NANCY L
2107	OFARRELL, JOHN R
2127	MICHIGAN DEPARTMENT OF TRANSPORTATIO
2836	OCCUPANT UNKNOWN,
2837	OCCUPANT UNKNOWN,
2840	MAUS, LUCAS J
2841	OLARY, LAURA
2845	CORNELIUS, ROBERT
2848	OCCUPANT UNKNOWN,
2849	STOKAN, ELTON M
2852	MAXBAUER, CAROL A
2853	BRINKER, KATHRYN S
2903	OCCUPANT UNKNOWN,
2904	MCCRORY, GARY F
2907	SMITH, SHARON A
2908	JOHNSON, CAROLYN S
2913	NEUMANN, HERMAN O
2914	REVNEW, JEAN L
2919	MCKAY, JOANN A
2920	ARNOLD, JESSE R
2923	STEIN, MARK R
2926	SCHATZBERG, WAYNE R
2927	LAWRENCE, D W
2928	WELLMAN, CARLETON S

Cross Street ✓ Source EDR Digital Archive

11TH AVE

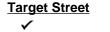
(Cont'd)

2005

2932 OCCUPANT UNKNOWN,

_

- 3008 COBURN, JOHN R
- 3012 BAKAY, DANIEL S
- 3013 DAY, CARRIE E
- 3016 BISHOP, LAURA L
- 3017 LABRANCHE, RITA M
- 3021 VOJTASAK, DORTHA M
- 3022 REMICK, JOHN C
- 3027 WESSEL, MADELYNN C
- 3028 SUTTON, ALLEN D

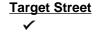


Cross Street

-

ELMWOOD ST 2005

815	BROWN, MICHELLE
	WEEDMAN, GORDON A
909	RAYMOND, M
913	OCCUPANT UNKNOWN,
919	HAYNER, GLENN
1009	MENDOZA, RODNEY F
1021	JACOBS, SHARON A
1027	SMAFIELD, MARY
1111	GROH, GARY
1115	FREDENDALL, JOAN E
1125	BRANDT, R
1205	BOWMAN, CECIL A
	LATOSZKIEWICZ, RONALD
	MAY, KRISTIN D
1209	MAXWELL, CAROL
1213	MCKINSTRY, ERIC
1219	OCCUPANT UNKNOWN,
1225	HASKELL, ERICKA
1301	TOTTEN, ROSEANN
1305	GROSS, DAVID J
1309	ROSKEY, MARCIA L
1410	DEPARTMENT HOMELAND SEC BCBP
	PORT HURON CITY
	STATE OF MICHIGAN DEPT OF TRANSPIRAT
	UNITED STATES GOVERNMENT
1433	OCCUPANT UNKNOWN,
1501	TRANSBORDER FREIGHT FORWARDING INC
1509	
1904	BREWER, JAMIE M
1909	PRIVETTE, MARK S
1910	THORNTON, KIM S
1917	OCCUPANT UNKNOWN,
1920	
1921	HUTCHINS, ROBERT P
4000	ROBERT P HUTCHINSON
1922	
1924	PIDWELL, JUDY
2003	GORDON, RICHARD L
2007	SAMUELS-HERM, SANDRA L
2008	STEROSKY, WILLIAM J
2012	OCCUPANT UNKNOWN,
2017	BAILEY, LARRY J
2018	
2021	PALMER, EDISON J
2028	
2031	COLEMAN, GREGORY C
2101	OCCUPANT UNKNOWN,
2102	DIGIUSEPPE, ROSALINE L
2103	
2104	WILLE, CHRISTINA O



Cross Street

-

Source EDR Digital Archive

ELMWOOD ST 2005

2128	HASTINGS, DIANA L
2205	FENNER, JAMES T
2213	OCCUPANT UNKNOWN,
2219	DICKINSON, WILLIAM H
2224	ROBB, DAVID M
2230	RICHTER, BETTY M
2305	MECHAN, FREDERICK C
2306	TAIT, MARVIN E
2311	TALLMADGE, KATHRYN
2316	OCCUPANT UNKNOWN,
2317	STRAHAN, LARRY
2318	COSGROVE, JUSTIN G
2321	MULLINS, LUANA G
	MUSICIANARY SOUND
2322	TAYLOR, GEORGE J
2403	LANDON, MICHAEL
2406	MITCHELL, KAREN D
2412	BEARMAN, FRED A
2413	PETHO, KIMBERLY A
2417	OCCUPANT UNKNOWN,
2423	MIDDLETON, JAMES A
2514	KIDD, GEORGE H
2515	OCONNOR, DENNIS J
2522	KEARNEY, JAMES H
2604	WORDEN, KIM
2609	TRESS, LEONARD L
2610	HORR, STEPHANIE M
2715	OCCUPANT UNKNOWN,
2716	CANTWELL, BRENT
2804	POSTILL & ASSOCS LLC
	POSTILL, CAROL A
2816	LUCAS, NICHOLAS F
2822	OCCUPANT UNKNOWN,
2835	TAGLIAVIA, DEAN A
2838	MIKOLAYEK, MICHAEL J
2839	FIELD, S
2846	SANDLER INVESTMENTS LLC
	SANDLER, HOWARD J
	SANDLERS PARTY STORE & MORE
2847	LIPINSKI, DARIN J
2854	BLONDE, RICHARD P
2857	RANDALL, PAT
2900	KLOCEK, JAMES E
2905	COPPING, JAMES W
2912	CHARGOT, MICHAEL E
2913	CARMODY, JAMES E
2926	OCCUPANT UNKNOWN,
2927	WERNER, MICHAEL A
2929	MADDEN, JESSE L
2937	SLINGERLAND, EDWARD V

-

HANCOCK ST 2005

509	WIRTH, TODD C
608	PERKINS, KAREN L
611	ARNOLD, REAN L
615	BURNS, CHARLES
709	SCOTT, ANGELA
717	SANCHEZ, ROY
719	OCCUPANT UNKNOWN,
	-
721	HORAK, DONNA
905	JONES, EUGENE H
913	DUPUIE, RON D
915	HAMILTON, ROBERT
919	OCCUPANT UNKNOWN,
921	OCCUPANT UNKNOWN,
1012	OCCUPANT UNKNOWN,
1015	MARTIN, ELIZABETH A
1018	TOMLINSON, VICTORIA M
1019	SCHINDLER, DEANA M
1023	JOHNSON, CARLA
1102	PORTER, BURTON I
1104	OCCUPANT UNKNOWN,
1115	WALLING, CLINT
1116	COLEMAN, SAMUEL
	DELONG, MICHAEL
1119	
1120	ENDELMAN, DARLENE
1123	MCCLELLAN, JAMES E
1124	YOUNG, MARGARET F
1201	MCCRAY, EDWARD C
1202	WARNE, MARIE C
1206	OCCUPANT UNKNOWN,
1207	GOMES, JEANIE
	KAZOR, DANIAL A
	OCCUPANT UNKNOWN,
	ZEROS, NANCY I
1212	FIEDLER, LARRY D
1215	BALHOFF, TANA L
	BENTON, JAMES B
	FENNER, JOELLA
	VERMEULEN, GLEN
1016	
1216	
1221	CLINE, CLINE M
	HILGENDORF, KIMBERLY
	JEFFERSON, GERALD
1222	KRAUSER, HENRIETTA F
1301	TUNNINGLY, GEORGE B
1304	FREDENDALL, LAWRENCE D
1307	VANDERGRIFF, CHESTER R
1311	NAPOLITAN, KEVIN
1314	ANGELL, TODD E
1319	HERMAN, TED W
1320	SMITH, CHRISTOPHER B

-

Source EDR Digital Archive

(Cont'd)

HANCOCK ST 2005

1417	OCCUPANT UNKNOWN,
1420	BOB VINING SIGNS & PAINTING
	VINING, ROBERT E
1429	SMITH, MARK D
1506	THOMAS, PAUL J
1511	JONES, LOUIS E
1527	CITIZENS FIRST SAVINGS BANK
1719	CHICKEN SHACK
1720	HOLIDY INN EXPRESS HOTEL & SUITES
1905	HILLAKER, RICHARD D
1919	BULGRIEN, J G
2010	HINCHEN, NOREEN E
2014	OCCUPANT UNKNOWN,
2017	PERLEY, ELIZABETH N
2020	LUMPFORD, SHEILA K
2107	RANDALL, IRENE L
2108	CATANZARO, DAN V
2112	SILK, JANET M
2114	YARGER, LYNN E
2203	STEPHENSON, TODD E
2204	OCCUPANT UNKNOWN,
2208	TAYLOR, ROSEMARY
2210	HAHN, SHERRIE L
2215	GROVE, WILLIAM A
2222	OCCUPANT UNKNOWN,
2302	ARMSTRONG, KATHY A
2305	BEEM, JAMES P
2308	REESE, I
2311	THOMPSON, CHRISTOPHER S
2314	AGUINAGA, MICHAEL
2317	HAND, LINDA L
2404	KNOWLES, WILLIAM H
2405	PARR, ELIZABETH G
2416	FOWLER, DON
2417	MICKEY R BLAIR REV
	OCCUPANT UNKNOWN,
2421	CHURCHILL, ANDREA L
2422	PEMBERTON, STEPHEN
2503	KING, IVAN I
2504	WILCOX, CHARLES L
2508	BATEMAN, GERALD E
2511	HAGLE, J
2520	TENNISWOOD, CHARLES R
2602	GRACE, JESSICA
2614	HATHAWAY, DONNA M
2615	HOWARD CRULL PRIME TIME
2616	CURTIS, DAVID W
2713	BASRAI, MARY K
2716	OCCUPANT UNKNOWN,

-

Cross Street ✓ Source EDR Digital Archive

PINE GROVE AVE 2005

817	BLACK AND BLACK PLLC
-	BLACK BLACK & BLACK COM CRIMINAL SPE
	BLACK LAW FIRM
	BLACK LAW OFFICES
	NAS LABS INC
829	MAYTAG HOME APPLIANCE CTR
020	MILLER MAYTAG HOME APPLIANCE CENTER
917	BRUSKE, STEVEN
017	CALVERT BAIL BONDS
	CORNELL, A
918	ADVANCED NET S
510	MOOR, TOM
920	CHAMBER OF COMMERCE
520	THE GREATER PORT HURON AREA CHAMBER
933	TIMETRAK SYSTEMS INC
1000	DAN C DELIGIANIS MD
1000	
1024	
1028	KEARNS REAL ESTATE INC
1101	OCCUPANT UNKNOWN,
1111	CAPIZZO, KIMBERLY
	FIRST INDEPENDENT INSURANCE AGENCY
	PEASE, ROBERT F
	PIONEER STATE MUTUAL INSURANCE
1221	EMERGENCY CENTER
1221	PARKVIEW PROPERTY MANAGEMENT
	PORT HURON HOSPITAL
	SUPERIOR CONSULTANT
	TRI HOSPITAL MRI CENTER
	WILLOW ENTERPRISES INC
1323	FOREE, DENISE M
1525	MARSH, DAVID
	MILLER, RACHEL
1327	CAUGHEL, ROY E
1321	PEYERK, JULIE M
	VARGO, NICHOLAS
1329	ASTALOS, JULIE M
1329	MORRIS, DAVID P
	ROGAN, GARY M
	WILSON, SHIRLEY J
1337	MORRISON, GAIL I
1557	NARRING, JOHN C
	SHAFRAN, CAROL A
1414	MCDONALD, NEIL D
1414	PEOPLES CITY CAB
1418	PARRISH SHARON M
1421	SAINT CLAIR COUNTY RIGHT TO LIFE
1430	SAINT CLAIR COUNTY RIGHT TO LIFE STU BROWN BUILDERS INC
1436	STO BROWN BUILDERS INC SNELL, PAT S
1436	BOUTT ANTHONY W MD
IJZZ	

-

Cross Street ✓ Source EDR Digital Archive

2005

(Cont'd)

PINE GROVE AVE

1522	HURON SURGICAL CLINIC
	PORT HURON ENT
1530	BOO YEAH LLC
	FLOYD MALCOLM V
	JODI SMITH
	LAKEVIEW CHIROPRACTIC
	LYNN DIONNE
	OPPLIGER, DAVID
	REAL ESTATE MASTERS OF AMERICA INC
	SONUS
	WHITEMAN SHORT JOHNSON LLC
1535	CHICKEN IN THE ROUGH
1600	ERNEST CAMERA SHOPPE
1602	SPADAFORE, PAUL J
1615	PINE GROVE CLEANERS
1621	THE SEWING ROOM
1623	OCCUPANT UNKNOWN,
1627	NORTHLAND SHOE CENTER
	PIT STOP PARTY STORE
1703	KIRBY IN PORT HURON SALES & SERVICE
	KIRBY SALES & SERVICE
	SHAGENE, ROBERT J
1707	AM ENTERPRISES
1711	SCHOOR CHARLES VFW POST 796
1721	
1723	
1727	
1737	GOULD, TERRA N
1806	SHEAR PROFESSIONAL
1808	
	LANDSCULPTOR THE
	STREETER, CHARLES L
	WERNER CO
1810	MASTERS HOME IMPROVEMENTS
	RUTKOWSKI TED REAL ESTATE INC
1814	OCCUPANT UNKNOWN,
1820	CHIC SUITE
1824	UPS SUPPLY CHAIN SOLUTIONS
1831	
1834	
4040	OCCUPANT UNKNOWN,
1912	LILLYS GAS STATIONS
4000	SUNRISE INC
1922	HEALTH & HARMONY THERAPEUTIC MASSAGE
1924	BLUE CROSS BLUE SHLD OF MCHGN
1933	PORT HURON MATTRESS & MORE
1934	DIETRICH & CASSAVAUGH PC
1936	
1982	
2023	CAMPAU AUTO SALES INC

-

Cross Street ✓ Source EDR Digital Archive

PINE GROVE AVE 2005 (Cont'd)

0000	
2030	,
2034	RENEWALL CHRISTIAN COUNSELING & MINI
2111	
2321	
	BUCKLAND CUSTOMSHOUSE BROKERS
	BUFFALO CUSTOMHOUSE BROKERAGE
	CATARACT CUSTOMHOUSE BROKERAGE INC
	CIRCLE INTERNATIONAL INC
	DANZAS AEI
	DELL WILL
	EAGLE GLOBAL LOGISTICS
	FARROW RUSSELL A INC
	LIBERTY CUSTOMS BROKERAGE INC
	MC AFEE E C CO CUSTOMHOUSE BRK
	MCAFEE EC CO INC
	NORMAN G JENSEN INC
	PBB GLOBAL LOGISTICS INC
	TRANS AMERICAN CUSTOMHOUSE BROKER IN
	TRANS OVERSEAS CORP
	UPS FREIGHT SERVICES INC
2425	OCCUPANT UNKNOWN,
	WORLD DUTY FREE
2432	USA SUPER MART
2505	OLDFORD GENE & ASSOCIATES
2516	BARRETT INVESTMENTS LLC
	CAWOOD AUTO CO
	CAWOOD PONTIAC
	KAY WOOD AUTO CAR AND DLRSHP
2539	AMOCO EXPRESS FOOD DEPOT
2621	SPEEDWAY EMRO MARKETING INC
	TOTAL PETROLEUM INC
2626	JEFF JEN INC
	WENDYS INTERNATIONAL INC
	WENDYS OLD FASHIONED
2636	BECHTELL WHOLESALE
2700	FAMILY DOLLAR
	PASTIME HOBBIES
2727	BANK ONE
	BANK ONE NATIONAL ASSN CHICAGO
2731	ANDERSONS POR BAIT LLC
	PHOTO FACTORY THE
2836	PAYLESS SHOESOURCE
2842	COLONIAL RESTAURANT
2844	OJSK INC
2850	BEN FRANKLIN STORE
	PARTY MAGIC
2852	WHITE CASTLE
2854	BULK FOOD WAREHO
	FREVAL INC

-

Cross Street ✓ Source EDR Digital Archive

2005

PINE GROVE AVE

2908	DAYS INN
	PINE GROVE CORP
2910	RITE AID PHARMACY # 4574
2916	MOAK HARRY REAL ESTATE INC
2918	A 1 24 HOUR ANSWERING SERVICE INC
	PREMIER INVSTGTN SRVC LLC
2920	MAXWELL, KENNETH
	SWELL SOFTWARE INC
2924	BAUER GEORGE A DDS
2928	BESSETTE, RHONDA
	BLISS HAIR GALLERY
	BUY CANADIAN RX
	CLAWSON FINANCIAL SERVICES
	G & G MARKETING
	R D PHOTOGRAPHY
2930	DR KOHANOV OD
	LORD & VANDERHEUVEL PLLC
	LORD SAMANTHA ATTORNEY
	ROBERT BUECHLER ATTORNEY AT LAW
2932	
2938	
2027	
3027	,
3033	DAGG, TOM O
3037	
3109 3117	ROWLEY, NORMAN O JAQUETTE, DIXIE L
3121	LEACH, DONALD B
3121	OBRIEN, MATTHEW M
3131	COWPER, DAROLD F
3213	SZYSKA, BRANDON S
3221	
3225	TORRICELLI, JEFFREY M
3231	MILLER, DAVID R
3233	GARDNER, LEONARD G
3239	WEIKAL, MARVIN E
3240	COLONIAL WOODS MISSIONARY CHURCH
3243	GUSTKE, ULA L
3249	SCOTT, Á
3253	OCCUPANT UNKNOWN,
3303	HOLZBERGER, JOSEPH J
3313	WEISS, LINDA S
3321	FEILER, MICHAEL F
3325	LAGROW, JOSEPH R
3331	KERRIGAN, ROBERT A
3335	MILBURN, RICHARD A
3341	RUMPTZ, STEPHEN J
3347	WEIS, PATRICIA A
3351	BERNUM, WILLIAM E
3357	BONNEY, THOMAS J

-

Source EDR Digital Archive

2005

PINE GROVE AVE

3514	KRUEGER, KEVIN G SHANKS, BYRON M LOTTNER, DONALD C STEELE, JULIE A GRAHAM, KARL A OCCUPANT UNKNOWN, BAUMAN, JAMES E HOLLYWOOD NAILS
3517	BIELECKI, VINCENT M
	FARMER JACK
	FARMER JACK PHARMACY # 776
3528	RENT A CENTER
3530	
3534	DOLLAR BILLS
3536	
3543	HOME TOWNE REALTY CO
3552	SPRINT SPECTRUM
	GREAT WALL CHINESE RESTAURANT
	ALF INSURANCE AGENCY OF PORT HURON
3558	
3560	DEPENDABLE MEDICAL STAFFING INC
	MATHPATH
	SPRAGG, ROBERT C
	ULTIMATE PRODUCTS
3568	ROSS MEDICAL EDUCATION CENTER
3578	SUNRISE CONVENIENCE STORE
3584	
3585	
3600	NORTHGATE FORD L M INC

-

11TH AVE 2000

1016	YOUNG SIGN
1101	GOSTINGER, T F
1106	COUCKE, VINCE
1110	OCCUPANT UNKNOWN,
1111	OCCUPANT UNKNOWN,
1114	DEVROY, MYRTLE L
1115	MOORE, DENNIS
1116	OCCUPANT UNKNOWN,
1118	CAMERON, MILDRED
1119	VANDEVOORDE, CHARLES
1121	OCCUPANT UNKNOWN,
1125	GUTCHESS, MARK
1129	ROWBOTHAM, I
1203	FLEMING, GINA
1212	SAMSON, DALE
1215	SHARROW, LISA
1216	SHEFFER, HOWARD J
1217	OCCUPANT UNKNOWN,
1222	OCCUPANT UNKNOWN,
1227	OCCUPANT UNKNOWN,
1229	LEFEBVER, ROGER
1310	SMEDLEY, ROSE
1315	KESNER, JEFFERY
1317	ROCK, ROBERT C
1321	ISAAC, RONALD
1324	OCCUPANT UNKNOWN,
1326	OCCUPANT UNKNOWN,
1418	WARDLE, EDWARD
1420	SAMSON, DONALD E
1501	DEVROY, JACKIE
1507	HELTON, CARL W
1515	MUNROE, ALAN C
1521	EVENSON, THOR V
1523	OCCUPANT UNKNOWN,
1527	HAZEL, BONNIE
1530	KOPPEL ROBERT H CONTRACTOR
	WILLIAMSON, JERRY
1533	SHEFFER, TOM
1621	ALLIED VAN LINES AGENT
	MEYERS HENRY L MOVING & STORAGE INCORPORATED
1633	PATON, REBECCA
1703	UREEL, EMIL
1707	TALLANT, JOHN P
1713	CARROTHERS, ROBERT
1716	TAYLOR, L
1721	GRAY, ROBERT
1722	OCCUPANT UNKNOWN,
1733	WHITE, MARK L
1807	ULLRICH, GLADYS C
1814	PARMANN, CARY

-

Cross Street ✓ Source EDR Digital Archive

11TH AVE

(Cont'd)

2000

1815	THORNTON, MIKE
1821	MASKELL, RODNEY
1822	FOSTER, ROBERT E
1825	LATTERELL, JAMES A
1831	BUMP, THOMAS L
1903	OCCUPANT UNKNOWN,
1906	TILNEY, M
1907	MCFARLAND, D
1913	MICALLEF, ANTHONY C
1916	SMITH, LAURA
1922	RIEHL, JEFFREY
1925	CANHAM, EUGENE
1927	JAMISON, DONALD
1928	MCALLISTER, DEBORAH
1929	REED, ROBERT R
1932	SOLOMON, KELLY
2016	MAGNA INVESTMENTS
	REGENCY INTERNATIONAL CORPORATION
2021	CASTILLO, ERNEST
2022	ADAMS, MICHAEL S
	EASY RIDER AUTO SALES & RENTAL
2027	SAYER, CHRIS
2033	FAN ERIC C D O
	WILKINS TIMOTHY J DDS MS OFFICE
2103	VISGA, NANCY
2107	OFARRELL, JOHN
2127	BRIDGE RESTAURANT
2833	BARR, E
2840	BERRY, JOHN
2841	ROOT, WILLIAM L
2844	WYNNE, HELEN J
2845	OCCUPANT UNKNOWN,
2848	SMITH, CECIL
2849	STOKAN, ELTON
2852	MCCLELLAND, V L
2853	MILES, KATHRYN S
2903	MEYERS, KYRA
2904	MCCRORY, HELEN D
2907	OCCUPANT UNKNOWN,
2908	JOHNSON, C S
2913	NEUMANN, HERMAN O
2914	REVNEW, JEAN
2919	OCCUPANT UNKNOWN,
2920	ARNOLD, JESSE R
2923	STEIN, MARK
2926	SCHATZBERG, LISA
2927	OCCUPANT UNKNOWN,
2928	WELLMAN, C S
2932	RUMLEY, RICHARD J
2933	STEPHENS, ARTHUR A

|--|

11TH AVE


(Cont'd)

2000

3008 OCCUPANT UNKNOWN,

_

- 3012 BAKAY DANIEL S REV
- BAKAY, DANIEL S
- 3013 DAY, C
- 3017 LABRANCHE, RITA M
- 3021 VOJTASAK, DORTHA M
- 3022 REMICK, JOHN
- 3027 WESSEL, DANIEL
- 3028 SUTTON, ALLAN D



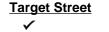
Cross Street

-

Source EDR Digital Archive

ELMWOOD ST 2000

811	PRINGLE, L
815	BOKANO, JOSEPH
	KALLAL, J K
	WAGNER, PAMELA A
909	HOFFMAN, STACY
919	HAYNER, GLENN
1009	DAGGETT, PAM
1027	Z EMERY, CRAIG A
103 <i>1</i>	KAVALESKY, DEBRA V
1111	WILDER, NICOLE
1115	5 FREDENDALL, JANE M
1125	5 BRADT, ROSE
	HADACZ, CHERYL
1205	5 BOWMAN, C
	MILLS, A
	MOUSSEAU, R J
1212	2 OCCUPANT UNKNOWN,
1213	3 SWINSON, JODI L
1219	9 SMITH, W
1225	5 ALEXANDER, ANDREW
130 <i>1</i>	SMITH, G
1305	
1309	9 ROSKEY, MARCIA
1410) MICHIGAN STATE OF
	UNITED STATES GOVERNMENT
1433	B GERSTEN, KEITH
150 <i>°</i>	AFFILIATED CUSTOM BROKERS USA INCORPORATED
	CIRCLE INTERNATIONAL INCORPORATED
	FARROW RUSSELL A US INCORPORATED
	JENSEN NORMAN G INCORPORATED
	TRANS OVERSEAS CORPORATION
1507	FRITZ COMPANIES INCORPORATED
1509	
	MCOUAT, KEVIN
1904	
1910	
1917	
1920	
192 <i>°</i>	
1922	
1924	
2002	,
2003	
2008	
2012	
2018	
202	
2028	
2031	
2101	HUDSON DELLIS W REV



Cross Street

-

Source EDR Digital Archive

ELMWOOD ST 2000

2101	HUDSON, DELLIS W
2102	WALTERSCHIED, FERNE M
2103	KRAUSS, FLOYD
2104	JOHNSON, CHRIS
2128	SCHUMAN, SHARON
2205	FENNER, JAMES
2213	FALK, DAVID K
2224	GORDON, LEWIS E
2230	RICHTER, E M
2305	MECHAN, FRED C
2306	TAIT, MARVIN
2311	OBERMESIK, DENISE D
2316	REYNOLDS, MARY
2317	SPECTRUM HARBOR INCORPORATED
	STRAHAN, SUZANNE
2318	OCCUPANT UNKNOWN,
2321	SANDERS, C
2322	FORCIER, SHAUN M
2406	OCCUPANT UNKNOWN,
2423	MIDDLETON, JAMES
2514	KIDD, GEORGE
2515	OCONNOR, DENNIS
2604	BRISCOE, DAVID P
2610	RICHERT, JEFFREY E
2715	LOUTH, A F
2716	CANTWELL, BRENT
2804	POSTILL, CAROL A
2816	LUCAS, N F
2835	AMERICAN MARINE SPECIALTY
2000	DELECTABLE YACHT CHARTERS
	KAUFKA, HENRYKA
2838	BONNER, C
2839	FIELD, S
2846	SANDLER, HOWARD J
2847	LIPINSKI, ROBERT P
2854	OCCUPANT UNKNOWN,
2004	KLOCEK, JAMES
	CHARGOT, MICHAEL E
2912 2920	BERGER, SYLVIA
2920 2927	WERNER, MICHAEL
2927 2929	MADDEN, JESSE
2929 2937	SLINGERLAND, EDWARD V
2931	JEINGERLAND, EDWARD V

-

HANCOCK ST 2000

509	WIRTH, TODD C
611	MCCOY, V A
615	BURNS, CHARLES
709	OCCUPANT UNKNOWN,
719	OCCUPANT UNKNOWN,
721	ROBBINS, RICHARD
905	JONES, MARY
913	DUPUIE, RON
915	OCCUPANT UNKNOWN,
919	LAFOREST, JANET
1012	MEAR, KEITH E
1015	MARTIN, E A
1018	ROGAN, ANNETTE
1019	MCLEAN, JOHN
1023	BRIL, THOMAS
1102	OCCUPANT UNKNOWN,
1104	WOOD, RICHARD
1115	JONES, ROBERT
1116	NURENBERG, TIMOTHY A
1119	MCQUEEN, SCOTT
1124	YOUNG, M F
1201	POST, TANYA
1202	BRYCE, RICHARD
1206	IRWIN, TIMOTHY J
1207	BLACK, M
	RICHARDS, JUDITH
1211	OCCUPANT UNKNOWN,
1212	HAMILTON, ROBERT L
1215	KILBOURNE, KAREN J
1216	GEISTER, RANDALL
1221	PICKARD, NEIL S
1222	KRAUSER, H
1301	TUNNINGLY, GEORGE
1304	FREDENDALL, L
1307	CARTER, AMANDA G
1311	CARPA, DAVID L
1314	DAY, STEVEN M
1319	HERMAN, TED
1320	OCCUPANT UNKNOWN,
1417	OCCUPANT UNKNOWN,
1420	VINING, ROBERT E
1506	OCCUPANT UNKNOWN,
1508	EAGLE, L
1511	JONES, LOUIS E
1525	ARTHUR C SMITH FUNRL
	ARTHUR, C S
	FAMILY FUNERAL
	PORT HURON FAMILY FUNERAL HOME
	SMITH FUNERAL HOMES NORTH CHAPEL
	SMITH MICHAEL D FUNRL

-

(Cont'd)

HANCOCK ST 2000

1525	SMITH, ARTHUR C
1527	CITIZENS FIRST SAVINGS BANK PORT HURON
1700	WENDYS OLD FASHIONED RESTAURANTS
1718	PHMI CORPORATION
	PORT HURON LANES
1719	LITTLE CAESARS PIZZA CARRY OUT
1720	HOLIDAY INN EXPRESS HOTEL & SUITES
1905	HILLAKER, RICHARD
1919	BULGRIEN, SAMUEL G
2014	LACHON, SUSAN
2107	RANDALL, BELMONT
2108	CATANZARO, DAN V
2112	SILK, JANET
2114	YARGER, LYNN E
2115	THROWER, MARTIN
2203	MACKENZIE, NELDA M
2204	OCCUPANT UNKNOWN,
2210	OCCUPANT UNKNOWN,
2215	GROVE, WILLIAM
2305	BEEM, JAMES P
2308	REESE, J B
2311	THOMPSON, ROBIN L
2314	AGUINAGA, MICHAEL
2404	KNOWLES, WILLIAM
2405	DEBELL, ROBERT A
2416	FOWLER, DON
2417	BLAIR MICKEY R REV
	BLAIR, MICKEY R
2421	MCCARTHY, ANDREA
2503	KING, IVAN
2504	WILCOX, CHARLES
2508	BATEMAN, GERALD E
2511	HAGLE, J
2520	TENNISWOOD, ROBERT
2602	YOUNG, JEFFERY T
2614	OCCUPANT UNKNOWN,
2615	PORT HURON AREA SCHOOL DISTRICT ELEMENTARY SCHOOLS
2616	CURTIS, DAVID
2713	BASRAI, MARY
2716	MILLER, R C

-

Source EDR Digital Archive

PINE GROVE AVE 2000

14	ST CLAIR COUNTY RIGHT TO LIFE
817	BLACK BLACK & BLACK LAW OFFICES
829	MILLER MAYTAG HOME APPLIANCE CENTER
900	MCPHAIL, LAURIE
917	SPENCER, MARILYN
919	CRESSMAN, JOHN
920	CHAMBER OF
020	PORT HURON MARYSVILLE CHAMBER OF COMMERCE GREATER
921	ROGAN ENTERPRISES
923	BLUE WATER MAP SERVICE
010	CARLISLE A B GEOLGST
	COLLINS BROTHERS OIL COMPANY
933	TIMETRAK SYSTEMS INCORPORATED
1000	CZAJKOWSKI NORBERT P MD
	DELIGIANIS DAN C MD
	EYE CENTER OF PORT HURON PC
	FRASER EYE CARE CENTER PC
	SCHARTENBERG JUDITH B MD
	SCHARTENBERG JUDITH B MD OFFICE
	VANDEVELDE RICHARD OD OFFICE
1028	BROOKS J RICHARD DDS
1101	ADVANTAGE APPRAISALS
	KEARNS INSURANCE AGENCY INCORPORATED
	KEARNS REAL ESTATE AGENCY
1111	KENT EUGENE CLU INS
	KENT, E
	PALMATEER BERNARD B OFFICE
	PALMATEER, BERNARD
	PEASE, ROBERT
1202	PORT HURON HOST LIONS CLUB
1221	EMERGENCY CENTER
	PORT HURON HOSPITAL
	PORT HURON HOSPITAL MENTAL HEALTH SERVICE
	PORT HURON HOSPITAL PATIENT FLOORS
	PORT HURON HOSPITAL SURGICAL LOUNGE
	PORT HURON HOSPITAL VOLUNTEER SERVICES
	SUBWAY TRI HOSPITAL MRI
1303	BLUE WATER NEUROLOGY CLINIC
1303	SAMUEL NALINI MD
1323	PORT HURON HOSP
1525	SWEENEY, F
1327	CAUGHEL, ROY
1527	STARKISS, ROB
1329	ASTALOS, JULIE
1020	DURRANT, DEBRA K
	ROGAN, GARY
1337	SHAFRAN, CAROL
	SHERBUTT, M L
1414	DANIELS TAX OFFICE

-

PINE GROVE AVE 2000

1414	DOUGHERTY, JUDY
	MARK HARPER MINISTRIES
1418	BROWNING CONSTUCTION
	HOCK SHOP THE
1421	MITCHELL FRANK ATTORNEY OFFICE
	PARRISH SHARON M ATTORNEY
	WITTLIFF INSURANCE AGENCY PINE GROVE AT WILLOW
1427	
	ROBERTOS BAKERY
1430	BROWN STU BUILDERS INCORPORATED
	FAULKNER, ROSS
	RIGHT TO LIFE OF ST CLAIR COUNTY
1436	SNELL, P S
1439	BLUE WATER HEARTH & HOME
1522	
1022	BRETTSCHNEIDER, F A
1530	EMPLOYEE ASSISTANCE PROGRAM IHS
1000	FLOYD MALCOLM V ATTORNEY
	FLOYD, M
	G MACMORTGAGE CORPORATION
	HALL BUSINESS SYSTEMS
	HEYBOER & FLOYD LAW OFFICE
	LAKEVIEW CHIROPRACTIC INCORPORATED
	MCMATH, BRADLEY
	REAL ESTATE MASTERS OF AMERICA INCORPORATED
	SITIZENS FEDERAL
	WILLIAMSON THOMAS J L REALTOR
1531	
1535	
1000	OCCUPANT UNKNOWN,
	PALMS KRYSTAL BAR & RESTAURANT
1536	OCCUPANT UNKNOWN,
1600	ERNEST CAMERA SHOPPE
1605	BIERNOTS CARPET CLEANING
1005	BIERNOTS CARPET ONE
	BIERNOTS HALF PRICE OUTLET
1615	PINE GROVE CLEANERS MAIN STORE
1623	RODRIGUEZ, GLORIA
1625	INSURANCE MARKET INCORPORATED
1025	KNOWLES ROBERT F INS
	ON HOLD PROMOTION
1627	
1635	EIFERTS EGGAIRY
1703	KIRBY
1703	AMISH WORLD FURNITURE
1711	
1721	
1121	SHENANDOAH ENERGY INCORPORATED
	SIGMA FINANCIAL CORPORATION
1723	SIGINA FINANCIAL CORFORATION SMITH, CHARLES A
1720	

-

Cross Street ✓ Source EDR Digital Archive

PINE GROVE AVE 2000

1727	DOOLEY KEVIN MD
1737	STEVENS, LEONARD
1806	SHEAR PROFESSIONAL HAIR DESIGNERS
1808	ALLSTATE INSURANCE COMPANIES SALES OFFICES
	LANE, REBECCA S
	PERRY DAN INS
	STREETER, CHARLES
	WALTERS, KIM
	WERNER MIKE INS
1810	APPRAISERS & CONSULTANTS INCORPORATED
	RUTKOWSKI TED REAL ESTATE INCORPORATED
1824	
1825	MICHIGAN NATIONAL BANK
1831	TACHE GEORGE E DDS PEDIATRIC DENTISTRY
1834	PETZ LARRY L INSURANCE
	STATE FARM INSURANCE AGENTS PORT HURON
1837	RYANS PARTY STORE
1912	
1918	ROSSIES
1920	ROSS I E S LEARNING CENTER
1922	
1926	GREAT LAKES CUSTOMS BROKERAGE INCORPORATED
1928	
2003	
2023	BIRTLES AUTO BUYERS
	CAMPAU AUTO SALES
2032	KLETTNER HAROLD L DENT
2034	SHAW CHIROPRACTIC
2036	
2037	
2111	GUIZAR AUTO COMPANY USED CAR
2136	LONDONS S FARM DAIRY INCORPORATED
2321	A E I CARR RELEASE STATION
	AMERI CAN CUSTOMSHOUSE BROKERS INCORPORATED
	B C B INTERNATIONAL
	BUFFALO CUSTOMHOUSE BROKERAGE
	GREAT LAKES CUSTOMS BROKERAGE INCORPORATED
	LIVINGSTON INTERNATIONAL INCORPORATED
	MCAFEE E C COMPANY CUST BRKR
	MYERS F W & COMPANY BLUE WATER BRIDGE
	P B B USA
	P B B USA INCORPORATED
	TOWER C J INCORPORATED
	TOWER GROUP INTERNATIONAL
	TRANS BORDER CUSTOMS SERVICES INCORPORATED
	U S CUSTOMS SERVICE
	UNITED STATES GOVERNMENT CUSTOMS SERVICE TRSRY DEPARTMENT
	UNITED STATES GOVERNMENT JUSTICE DEPARTMENT OF
	WILLSON INTERNATIONAL
	WILLSON INTERNATIONAL INCORPORATED

-

Cross Street ✓ Source EDR Digital Archive

PINE GROVE AVE 2000 (Cont'd)

2425	AMMEX TAX AND DUTY FREE SHOPS	
	AMMEX TAX AND DUTY FREE SHOPS INCORPORATED	
	CANAM TAX AND DUTY FREE SHOPS INCORPORATED	
	EXPEDITORS INTERNATIONAL	
2432	U S A MINI MART NO 315	
	U S A PETROLEUM CORPORATION 315	
	USA PETROLEUM CORPORATION 315	
2509	MCDONALDS RESTAURANTS	
	SOK INCORPORATED	
2511	MCDONALDS MANAGEMENT KDE INCORPORATED	
2516	CAWOOD BUICK PONTIAC HONDA	
2539	AMOCO EXPRESS FOOD DEPOT	
	EXPRESS FOOD DEPOT	
2621		
	TOTAL PETROLEUM INCORPORATED	
2626	TIM HORTONS	
2700	CORNERSTONE CHURCH THE OFFICE	
	CUSTOM COMPUTER BUSINESS & PAGING	
	FAMILY DOLLAR STORES INCORPORATED	
	HAIR DESIGNERS LU ANN LEAHY	
	KEYES SECRETERIAL SERVICE	
	LADA LARRY	
	LARIEL INCORPORATED	
	LU ANN LEAHYS HAIR DESIGNERS	
	MAGELLAN SECURITIES INCORPORATED	
	MCLEOD & HAGER SPORTS CARDS	
	PARAGON ENTERPRISES	
	PARAGON REALTY	
	PASTIME HOBBIES	
	PORT HURON ADJUSTMENT COMPANY	
	PORT HURON ADJUSTMENT COMPANY EVENINGS CALL	
	PORT HURON MUSIC CENTER	
	TOTAL FINANCIAL PLANNING INCORPORATED	
	TRANS BORDER CUSTOMS SERVICES INCORPORATED	
	TURRELL JOHN CFP	
2703	WILTONS T V & APPLIANCE	
	WILTONS TV & APPLIANCE PARTS PORT HURON	
2709	GRAMMA PAT HOME SPUN LOVE	
	HOME SPUN LOVE BY GRAMMA PAT	
2720	PERRY DRUG STORES	
2727	N BD BANK	
2731	PHOTO FACTORY THE PORT HURON	
	PRO BAIT & TACKLE	
2741	WALSHS PARTY STORE	
2830	BUSY BEAVERS MOVING & STORAGE	
2838	HAIR STOP PT HURON	
2840	TUDHOPE OPTICAL COMPANY	
2842	COLONIAL RESTAURANT	
2844		
2848	FAMILY CHRISTIAN STORES	

-

Cross Street ✓ Source EDR Digital Archive

PINE GROVE AVE 2000

2850	BEN FRANKLIN STORE
	WHITE CASTLE NBR 46
	BULK FOOD WAREHOUSE
2858	ALLSTATE INSURANCE COMPANIES SALES OFFICES
2000	OJCZYK REAL ESTATE
	PERSONNEL FOR ASSISTED LIVING
	TOLES MIKE INS
2866	AMIGOS MEXICAN RESTAURANT
2000 2908	
2906	
	DAYS INN
0040	TERRACE APARTMENTS
2910	RITE AID PHAMACIES PORT HURON
	RITE AID PHARMACIES
2916	GREENE ROBERT J II REAL ESTATE
	MOAK HARRY REAL ESTATE
2918	A AAA A1 BAIL BOND SERVICES
	A-1 24 HOUR ANSWERING SERVICE INCORPORATED
2920	EASTON JEFFREY W DDS MS MS ORTHODONTIST
	EASTON JEFFREY W DDS ORTHDNTST
2924	BAUER GEORGE A DDS
2928	CLAWSON JOHN R
	CLAWSON, JOHN R
	MANUFACTURERS LIFE INSURANCE COMPANIES MANULIFE
	NEW YORK LIFE INSURANCE COMPANY
	NYLIFE SECURITIES INCORPORATED
	VECTOR MARKETING
	WHITLEY BETTE M INCORPORATED
2930	KOHANOV PHILLIP A OD
	SERVANTS OF CHRIST CHURCH OFFICE
2932	A A A A1 BAIL BOND SERVICES LIMITED
	ADOPTION COUNS IN SERVICES
	FONT V MARIE MSW
	HURON OUTPATIENT SERVICES
	ODGERS RICHARD E DDS OFFICE
2934	HECK JACK C DENT
2936	FARMERS INSURANCE GROUP
	GILBERT JOHN AGENCY INS
2938	SMITH GRANT B INSURANCE
	SMITH, GRANT B
2940	D A RESIDENTAL
3019	GRAZIADEI, K M
3027	CUTLER, ARDIS M
3033	DAGG, GLADYS
3037	HITCHINGS, ERNEST O
3109	ROWLEY, NORMAN O
3117	WALTERS, ALICE B
3121	LEACH, DONALD
3125	SIBILLA, ROBERT R
3131	COWPER, DAROLD F
3213	MARSHALL, DALE A
0210	

-

Cross Street ✓ Source EDR Digital Archive

PINE GROVE AVE

3225	WARREN, RONALD J
3231	MILLER, DAVID R
3233	GARDNER, LEONARD
3239	WEIKAL, MARVIN
3240	COLONIAL WOODS MISSIONARY CHURCH
3249	SCOTT, C
3253	BUDGELLS PERFORMANCE PLUS
	HOLZBERGER, JOSEPH
3303	
3309	
3313	WEISS, LINDA
3321	FEILER, MICHAEL
3325	GILBERT, WILLIAM E
3331	ZIMMER, AMY E
3335	MILBURN, RICHARD A
3341	GRAZIADEI, MARIE
3347	WEIS, DALE
3351	BERNUM, WILLIAM E
3357	BONNEY, THOMAS J
3401	OLSON, GLORIA L
3403	GLEASON, C
3407	KRUEGER, CARL A
3413	SHANKS, BYRON
3419	LOTTNER, DONALD C
3423	FORSTER, JULIE A
3429	ATCHESON, C
3506	DUNKLE WILLIAM K
	DUNKLE, WILLIAM K
	NATIONWIDE INSURANCE CLAIMS
	NATIONWIDE INSURANCE WILLIAM K DUNKLE
3511	OCCUPANT UNKNOWN,
3514	FASHION BUG
3515	ABSOLUTE HEALING
0010	ADVANCED ELECTROLYSIS CLINIC
	CAROLAN JAMES A
	CAROLAN LAW OFFICE
	CATLIN EBNER & SHULTZ & ASSOCIATES
	CORKINS WILLIAM H III
	MERIDIAN CUSTOM BUILDER
	METRO AIRPORT SHUTTLE
	MICHIGAN BUSINESS CONSULTANTS INCORPORATED
	PROFESSIONAL OFFICE SUITES
~ - / -	THE INSURANCE CONNECTION INCORPORATED
3517	FORBES, MICHAEL
3519	JOHNSTON, MICHAEL
3520	BANK ONE MICHIGAN
	FARMER JACKS PHARMACY
	NBD BANK NA CUST SERVICE BRANCH LOCATIONS
3521	FAST FREDDIES TATTOOING

-

Source EDR Digital Archive

2000

PINE GROVE AVE

(Cont'd)

OCCUPANT UNKNOWN,
RENT A CENTER
ARBOR DRUGS NO 117
ARBOR DRUGS PORT HURON
DOLLAR BILLS
SALLY BEAUTY SUPPLY
BORICS HAIRCARE FOR EVERYONE
MANCINOS PIZZA & GRINDERS
CLOVERLEAF CLEANING SYSTEMS
HOME TOWNE REALTY CO
HOME TOWNE REALTY COMPANY
INTERNATIONAL SALES & SERVICES
MACDONALD AUDIO COMMUNICATIONS
BLOCKBUSTER VIDEO
RADIO SHACK A DIVISION OF TANDY CORPORATION PORT HURON
GREAT WALL CHINESE RESTAURANT
COOKIES BY DESIGN
HURON LADY
SIGNATURE MEDICAL
HOLLYWOOD NAILS
ROSS MEDICAL EDUCATION CENTER
SNRS CONV STORES & GAS STATIONS PORT HURON
SUNRISE CONVENIENCE STORE
BURGER KING
MATTRESS LIQUIDATORS

3593 WILLYS SPORTS CARDS

-

Source EDR Digital Archive

11TH AVE 1995

1016	YOUNG SIGN
1024	CLARENCE A PHILLIPS INC
1101	GOSTINGER, T F
1106	LEWIS, ROSS
1111	TINGLEY, LEWIS A
1114	WEBER, LOIS
1115	CLARK, SCOTT
1118	CAMERON, MILDRED
1119	VANDEVOORDE, CHARLES
1121	BERGMAN, DORIS J
1125	GUTCHESS, MARK
1129	SALGADO, THRESA
1203	BLAKE, DIANE
1212	SAMSON, DALE
1215	SHARROW, LISA
1216	SHEFFER, HOWARD J
1217	OCCUPANT UNKNOWNN
1222	DIONNE, MARY
1225	BURTCH, MATTHEW
1227	HENSLEY, M
1229	FAHRNER, RICHARD
1302	MILLER, BRIAN
	SORLIEN, MARLA
1310	KELLY, DONALD
1315	PROMER, B
1317	OCCUPANT UNKNOWNN
1321	ISAAC, RONALD
1324	KRENKE, JUNE J
1326	GOODWIN, MARY
1327	OCCUPANT UNKNOWNN
1420	SAMSON, DONALD E
1501	OCCUPANT UNKNOWNN
1507	HELTON, CARL W
1515	MUNROE, ALAN C
1521	EVENSON, THOR E
1523	DUDD, MARYANN
1527	YOUNG, SHARON
1530	KOPPEL CONSTRUCTION
1533	SHEFFER, TOM
1621	HENRY L MEYERS MOVING & STGE
	MEYERS, HENRY L
1633	WEINTRAUB, AKIE
1707	TALLANT, JOHN P
1713	REBITZKE, RUTH
1716	TAYLOR, L JR
1721	OCCUPANT UNKNOWNN
1733	OCCUPANT UNKNOWNN
1807	OCCUPANT UNKNOWNN
1808	WOLVIN, B P
1814	EASTWOOD, MICHAEL

-

11TH AVE

1995

1815	ROCHON, BRIDGET
1821	DANELBERG, JOEL
1822	FOSTER, ROBERT E
1825	LATTERELL, JAMES A
1831	BEJMA, CAROLE
	CABLE TECHNOLOGIES
1903	OCCUPANT UNKNOWNN
1906	WILEY, DONALD
1907	MENDOZA, RODNEY
1922	LANDSCAPE MAINTENANCE CO
	RIEHL, JEFFREY
1925	CANHAM, EUGENE
1927	JAMISON, DONALD
1928	MCALLISTER, WILLIAM H
1929	REED, ROBERT R
1932	SOLOMON, KELLY
2001	ROY G FRENCH ASSOC INC ARCH
2016	SWEENEY CLEANING SVC
2021	CORRY, SCOTT
2027	OCCUPANT UNKNOWNN
2033	TIMOTHY J WILKINS DDS
	WILKINS, TIMOTHY J
	YOUNG, JULIE M
2103	VISGA, NANCY
2107	SILVER, MARY M
2127	BRIDGE RESTAURANT
2833	HOUSTON, ROBERT
2836	THORNTON, KIM
2837	BENNETT, JUNE W
2840	AGUILAR, JOE
2841	ROOT, WILLIAM L
2844	WYNNE, HELEN J
2845	CORNELIUS, ROBERT
2848	SMITH, CECIL
2849	STOKAN, ELTON
2852	MCCLELLAND, V L
2853	CLINE, WILLIAM C
2903	SMALL, CHERYL
2904	MCCRORY, FRANCIS H
2907	OCCUPANT UNKNOWNN
2908	MARONE, MARY
2913	NEUMANN, HERMAN O
2914	REVNEW, JEAN
2919	OCCUPANT UNKNOWNN
2920	ARNOLD, JESSE R JR
2926	SCHMIDT, JULIE
2927	LAWRENCE, D W
2928	WELLMAN, C S
2932	RUMLEY, RICHARD J
3009	RICE, K L

	Targe	t Street
--	-------	----------

Cross Street ✓ Source EDR Digital Archive

11TH AVE

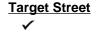
(Cont'd)

1995

- 3012 BAKAY, DANIEL S
- 3013 OCCUPANT UNKNOWNN

_

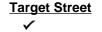
- 3016 JEWELL, KENNETH
- 3017 JAMEYFIELD, GLADYS
- LABRANCHE, RITA M
- 3021 VOJTASAK, DORTHA M
- 3022 PALMATEER, WILLIAM
- 3027 WESSEL, DANIEL
- 3028 PETTENGILL, STEVE



-

ELMWOOD ST 1995

718	FOR EVER GREEN
802	ELMWOOD DELI & PARTY SHOPPE
811	PRINGLE, L
909	HOFFMAN, C
	RAYMOND, ELROY L
913	BRISTLE, MYRTLE
919	HAYNER, GLENN
1009	VERMEULEN, ROBERT A
	WISSWELL, CHERIE
1021	JACOBS, RONALD C
1027	COTE, ROBERT
1031	OCCUPANT UNKNOWNN
1111	ANTHONY, LEO
1115	FREDENDALL, DONALD
1117	DAWSONS PARTY STORE
1125	DYSINGER, J
	FORTUSHNIAK, IVAN
1205	BOWERS, RUSSEL
1209	WURMLINGER, MICHAEL
1213	HOLMES, THOMAS
1225	GRIFFIN, SANDRA
1301	MIRFIELD, WILLIAM L
1305	GROSS, DAVID
1309	OCCUPANT UNKNOWNN
1410	TRANSPORTATION DEPT
1433	GERSTEN, KEITH
1501	BUFFALO CUSTOMHOUSE BROKERAGE
	CIRCLE INTL
	JENSEN NORMAN G INC
1507	OCCUPANT UNKNOWNN
1904	MUIR, HOWARD J
1909	KELLY, JEFFREY W
1910	LEDSWORTH, MICHAEL
1917	MORISETTE, RITA
1920	CLARK, SHARON L
1921	OCCUPANT UNKNOWNN
1922	OCCUPANT UNKNOWNN
	SIR-ROUND SOUND DJ
1924	LANGOLF, WAYNE R
2002	MURVIN, BONNIE
2003	GORDON, RICHARD L
2007	OCCUPANT UNKNOWNN
2008	HICKCOX, K A
2012	OCCUPANT UNKNOWNN
2018	LIPPERT, CRAIG H
2021	JOHNSTON, WILLIAM B
	PALMER, BARBARA
2028	MCDONALD, KELLY
2031	FAGAN, TERRY
2101	HUDSON, DELLIS W



Cross Street

-

Source EDR Digital Archive

ELMWOOD ST 1995

2102	WALTERSCHIED, FERNE M
2103	KRAUSS, FLOYD
2104	LITTLE, DONNA A
2128	SCHUMAN, SHARON
2205	FENNER, JAMES
2213	FALK, DAVID K
2224	GORDON, LEWIS E
2230	RICHTER, E M
2305	MECHAN, F C
2306	TAIT, MARVIN
2311	SEELY, PAUL
2316	HUGHES, DON
2317	STRAHAN, SUZANNE
2318	BLATT, THOMAS J
2321	TIMPANI, SHARON E
2322	OCCUPANT UNKNOWNN
2403	SAGER, BRIAN T
2406	MITCHELL, KAREN
2412	BEARMAN, F A
2413	HALIFAX, DARLA L
2423	KING, RICHARD

-

HANCOCK ST 1995

608	MARSH, DANIEL
611	ROBINSON, EUGENE
709	JOHNSON, SUSAN
717	WHITE, CLYDE
719	LEE, EILEEN
721	
	FRAZER, KIM
905	
040	
913	OCCUPANT UNKNOWNN
915	PENZIEN, MARK
921	DORTMAN, STEVEN
1012	LAMING, KARLA
1015	OCCUPANT UNKNOWNN
1018	OCCUPANT UNKNOWNN
1019	OCCUPANT UNKNOWNN
1023	LIMBERGER, DEBBIE
1102	OCCUPANT UNKNOWNN
1104	BARTLEY, EDWARD
1115	OCCUPANT UNKNOWNN
1119	SINGH, DONNA
1120	FLEMING, PAUL
1201	ATKINS, KRISTY
1202	BRYCE, RICHARD
1206	IRWIN, TIMOTHY J
1207	OSWALD, LYNDA
1211	OCCUPANT UNKNOWNN
1215	CUNNINGHAM, BRAD
1210	DEVROY, J
	EVANS, RUSSELL
	WEAVER, ASHLEY
1221	PICKARD, JEAN
1221	KRAUSER, C
1301	TUNNINGLY, GEORGE
1304	FREDENDALL, L
	CARTER, WAYNE
1307 1311	
1314	DAY, STEVEN M
1319	LOXTON, RICHARD L
1320	SMITH, GLORIA
1417	
1420	
1429	OCCUPANT UNKNOWNN
1506	COLLINS, SIDNEY
1508	OCCUPANT UNKNOWNN
1511	JONES, LOUIS E
1525	NORTH CHAPEL
1527	CITIZENS FEDERAL SAVINGS BANK
1718	PHMI CORP
	PORT HURON LANES
1719	LITTLE CAESARS PIZZA

-

HANCOCK ST 1995

1905 1919 2010 2014 2020 2107 2108	HILLAKER, RICHARD BULGRIEN, SAMUEL G HINCHEN, NOREEN E LACHON, SUSAN OCCUPANT UNKNOWNN RANDALL, BELMONT CATANZARO, DAN V
2100	SILK, JANET
2114	YARGER, LYNN E
2115	THROWER, MARTIN
2203	MACKENZIE, ALEX C
2204	REMICK, CHARLES F JR
2208	TAYLOR, R J
2210	RUCK, EVERETT
2304	THOMPSONS PARTY KEG
2305	BEEM, JAMES P
2308	REESE, JOHN B
2311	DAVIS, TIMOTHY E
	WESTON, MELISSA L
2314	AGUINAGA, MICHAEL
2404	KNOWLES, WILLIAM
2405	OCCUPANT UNKNOWNN
2416	FOWLER, DON
2421	MORAN, K M
2422	OCCUPANT UNKNOWNN
2503	KING, IVAN
2504	WILCOX, CHARLES
2508	BATEMAN, GERALD E
2511	HAGLE, J
2520	TENNISWOOD, ROBERT
2602	OCCUPANT UNKNOWNN
2614	OCCUPANT UNKNOWNN
2615	HOWARD CRULL ELEMENTARY SCHOOL
2616	MC KINLEY ELEMENTARY SCHOOL VOLLMAR, ROYCE

-

Source EDR Digital Archive

PINE GROVE AVE 1995

000	
829	
917	
040	
918	CITIZENS FOR OPPORTUNITY
	FOR EVER GREEN
920	CHAMBER OF COMMERCE
921	KELLYS DEPENDABLE TV SVC
923	CARLISLE A B
	CARLISLE A GEOLGST
	COLLINS BROS OIL CO
933	FLOYD, MALCOLM V
	HEYBOER, DAVID R
	INVEST FINANCL GRP
	LANE, CYNTHIA A
1000	DAN C DELIGIANIS MD
	EYE CENTER OF PORT HURON
	JUDITH B SCHARTENBERG MD
	NORBERT P CZAJKOWSKI MD
1024	FOX, WALTER J
	SEPSEY, CAROL A
1028	BROOKS, J R
	J RICHARD BROOKS DDS
1101	KEARNS INSURANCE INC
1103	ALESSANDRO, ROBERT
1111	KENT, EUGENE
	KINDLE, SYLVIA
	PALMATEER INSURANCE
	PALMATEER INSURANCE INC
1200	PORT HURON WATER TREATMENT
1205	MAUSOLF, K A
1303	SAMUEL, V N
	V N SAMUEL MD
1323	DONNELLON, K
	JUNGA, DOROTHY M
	NUTT, MELISSA
	VOJTASAK, DEBRA
1327	CAUGHEL, ROY
	STARKISS, ROB
1329	ASTALOS, JULIE M
	LINDSAY, MILDRED H
	ROGAN, GARY
	WILSON, SHIRLEY
1337	BRADLEY, J
	BROWN, E
	FORBES, V
1414	DOUGHERTY, JUDY
1418	HOCK SHOP
	OCCUPANT UNKNOWNN
1421	MITCHELL, FRANK
	PARRISH & MITCHELL

-

Source EDR Digital Archive

1995

PINE GROVE AVE

1421	PARRISH, SHARON M
	SHARON M PARRISH
	WITTLIFF INSURANCE
1422	OCCUPANT UNKNOWNN
1425	PINE GROVE HAIR EXPRESS
1427	OCCUPANT UNKNOWNN
	ROBERTOS BAKERY
1430	FAULKNER, ROSS
	ST CLAIR COUNTY RIGHT TO LIFE
	STU BROWN BUILDERS INC
1434	LORD, BONNIE
	WELKER, M
1436	MICK, PATRICK T
1437	ELECTRIC APPLIANCE SUPPLY CO
1441	CHALET FIREPLACE SHOP
1445	OCCUPANT UNKNOWNN
1530	CREDIT COUNSELING CTR
	EXPLORATION LTD
	HALL BUSINESS SYS
	INNOVATIVE TRAINING & MRKTNG
	LINCOLN TITLE CO
	REAL ESTATE MASTERS OF AMERICA
	REYNALDO EFREN SALON
	ROBERT L HATHON & ASSOC
1535	PALMS KRYSTAL BAR & RESTAURANT
1600	ERNEST CAMERA SHOPPE
1605	NORTHEASTERN PAINT SUPPLY
1615	PINE GROVE CLEANERS
1621	DERMA GROOM
	DUFFIES ALL BREED GROOMING
	DUFFIES DERMA GROOM
	NORMAN, DEBORAH J
1623	WOLSTENHOLME, T
1625	INSURANCE MARKET INC
	KNOWLES AGENCY INC
	KNOWLES, ROBERT F
1627	SPADAFORE, JEAN M
1635	EIFERTS EGGAIRY
1703	BILLS VACUUM CLEANR
	KIRBY VACUUM CLEANER CO
	ODLE, MARY
1711	CHARLES SCHOOR VFW
1721	MEREDITH TAX SVC
	SHENANDOAH ENERGY
1727	DOOLEY, KEVIN
	FAMILY COUNSELING GROUP
	FOX, JANET
	JANET R FOX
	KEVIN DOOLEY
	MAGIC MAID CLEANING SVC

-

Cross Street ✓ Source EDR Digital Archive

1995

PINE GROVE AVE

1727	W J R INC
1737	BOKKER, ALBERTA
1806	SHEAR PROFESSIONAL HAIR DSGNRS
1808	ALLSTATE INSURANCE
	CARD, MARSHA L
	DAN PERRY
	MIKE WERNER
1810	APPRAISERS & CONSULTANTS INC
	GERALD RUTKOWSKI
	RITKOWSKI, GERALD
	TED RUTKOWSKI REAL ESTATE
1811	OCCUPANT UNKNOWNN
1814	BALLENTINE, LEONARD
1824	CAKE SUPPLY SHOPPE
1825	
1831	GEORGE E TACHE DDS
	TACHE, GEORGE E
1834	LARRY L PETZ
	PETZ, LARRY L
	SCHEINER, M
	SEIM, JEFFREY
1837	RYANS PARTY STORE
1912	
1918	ROSS CORPORATE SERV
1922	PERFECT 10 NAIL SLN
1924	OCCUPANT UNKNOWNN
1928	EASTERN MICHIGAN APPRAISAL CO
	WITTLIFF, CANDACE M
1933	FOOT LOCKER
1936	T J MUGGS SUBS & DELI
2003	STEWART ADAMS & SON PLUMBING
	WOOD, PHYLLIS A
2023	EASY RIDER AUTO SALES & RENTAL
2030	MONTOYA, ANGELA
2032	HAROLD L KLETTNER DDS
	MONTICCIOLO V J DDS
	MONTICCIOLO, VINCENT J
2034	MONTICCIOLO, VINCENT J
	VINCENT MONTICCIOLO DDS
2037	ONE HOUR CLEANERS
2111	GUIZAR AUTO CO
2131	HART, BERNARD
2136	LONDONS FARM DAIRY INC
2148	NEWMAN, F M
2156	BEYERS, TIM
2230	FULLER, EUGENE
2236	MORRIS, PAUL
2321	AMERI CAN CUSTOMS HSE BROKERS
	BUFFALO BROKERAGE
	C J TOWER INC

-

Cross Street ✓ Source EDR Digital Archive

1995

PINE GROVE AVE

2321	CARR JOHN V&SON INC
	E C MCAFEE CO
	F W MYERS & CO
	GREAT LKS BROKERAGE
	LIVINGSTON INTL INC
	PBB USA INC
	TRANS BORDER CUSTOMS SVC
	US CUSTOMS SVC
2402	RIVERSIDE MARKET
2425	CAN AM WAREHOUSE CO
2420	CURRENCY EXCHANGE
0400	
2432	
2509	
	S O K INC
2516	CAWOOD AUTO CO
2539	MATHIS STANDARD
2621	OCCUPANT UNKNOWNN
	PORT HURON TOTAL
2626	
2636	
2700	ADVANCED COMPUTERS
2100	AMERICAN EAGLE INC
	FRENCHS BAKERY
	KEYES SECRETARIAL SVC
	LU ANN LEAHYS HAIR DESIGNERS
	MAGIC RENT TO OWN
	MC LEOD & HAGER BASEBALL CARDS
	MCLEAN, V
	MROCZEK, MICHELE
	NELSON PROPERTYS CO
	PORT HURON ADJUSTMENT CO
	PORT HURON MUSIC CTR
	TURRELL, JOHN
	VERTICAL VICS
	WARREN, JOHN R
	WOODS, CLEO
2703	CREATIVE EDUCATION
	WILTONS TV & APPLIANCE INC
	WILTONS TV & APPLNC
2720	PERRYS DISCOUNT DRUG CTR
2727	NBD BANK
2731	PHOTO FACTORY
2/01	PRO BAIT & TACKLE
2744	WALSHS PARTY STORE
2741	
2830	VOLLMERS
2836	PAYLESS SHOE SOURCE
2838	NICHOLAS & DAVID HAIR STYLISTS
2840	TUDHOPE OPTICAL CO
2842	COLONIAL MEAT SHOPPE
	COUPON CONNECTION

-

Source EDR Digital Archive

1995

PINE GROVE AVE

2844	ANNE LS INC
	DIAMONDS-N-GOLD
2848	BLUE WATER BIBLE BOOK & GIFT
2850	BEN FRANKLIN STORE
2852	NORCAM CURRENCY EXCHANGE
2854	BULK FOOD WAREHOUSE
2856	PLUMS
2858	ALLSTATE INSURANCE
	BRAD ROOT
	MIKE TOLES
2866	AMIGOS
2908	COLONIAL MOTOR INN
	NOS
	TERRACE APARTMENTS
2910	EXQUISITE CATERING
	PORT
2914	HARRY G MOAK REAL ESTATE
	MARGIE GREENE
2916	GREENE, ROBERT J II
2920	JEFFREY W EASTON DDS
2924	GEORGE A BAUER DDS
2928	BETTE M WHITLEY CO
	CLAWSON, JOHN R
	DEBBIES NAILS
2930	KOHANOV, PHILLIP A
	PHILLIP A KOHANOV OD
2931	OCCUPANT UNKNOWNN
2932	A 1 24 HOUR ANSWERING SVC INC
	RICHARD E ODGERS DDS
2934	JACK C HECK DDS
2936	JOHN GILBERT AGENCY
2938	FOOT WARD LABORATORIES
	SOLE RELIEF
2940	ADOPTION COUNSELING SVC
	FONT, V M
	HURON OUTPATIENT SVC
3019	GRAZIADEI, LOUIS A
3027	OCCUPANT UNKNOWNN
3033	OCCUPANT UNKNOWNN
3037	HITCHINGS, ERNEST O
3109	ROWLEY, NORMAN O
3117	WALTERS, ALICE B
3121	LEACH, DONALD
3125	SIBILLA, ROBERT R SR
3131	COWPER, DAROLD F
3213	OCCUPANT UNKNOWNN
3221	SNYDER, HADDOCK C
3225	WARREN, RONALD J
3231	MILLER, DAVID R
3233	OCCUPANT UNKNOWNN

-

Source EDR Digital Archive

PINE GROVE AVE

3239	WEIKAL, MARVIN
3240	CHRISTIAN COUNSLNG
	COLONIAL WOODS CTR
	COLONIAL WOODS MISSIONARY CHR
3243	GUSTKE, ULA
3249	SCOTT, C
3303	TOLES, C J
3309	CRAMER, LEROY B
	WEISS, LINDA
3313 3321	
	FEILER, MICHAEL SR
3325	GILBERT, WILLIAM E JR
3331	WARD, LYNN D
3335	MILBURN, RICHARD A
3341	GRAZIADEI, VINCENT G
3347	WEIS, DALE V
3351	BERNUM, WILLIAM E
3357	BONNEY, THOMAS J
3401	OLSON, RONALD F
3403	OCCUPANT UNKNOWNN
3413	MURRAY, LOUIS E
3419	LOTTNER, DONALD C
3423	MUSZALL, JOHN T
3435	MOEWS, JOHN
	PRESTI, TERESA
	SHELDON, A
	WALZAK S ATTY
3502	ARBYS
3504	SVEDEN HOUSE SMORGASBORD
3506	DEES TOUCH BOUTIQUE
3508	CRAZY BENZYS
3510	PIC WAY SHOES
3511	MCINTYRE, MARY N
3514	FASHION BUG
3515	ADVNCD ELECTROLYSIS
0010	CORKINS, WILLIAM H III
	FRIENDS WHO CARE
	LASHBROOK & ASSOC
	LASHBROOK & SMALLDON
	LIFE CARE OPTIONS
	SMALLDON, RICHARD
	WILLIAM CORKINS III & ASSOC
0540	WILLIAM H CORKINS III & ASSOC
3519	HANSER, BRIAN
3520	FARMER JACK MARKETS
	NBD BANK NA
3521	OCCUPANT UNKNOWNN
3528	ONE PRICED CLOTHING
3530	ARBOR DRUGS NO 117
3532	WATE MAN OF PORT HURON

-

Source EDR Digital Archive

PINE GROVE AVE

3534	DOLLAR BILLS
3536	SALLY BEAUTY SUPPLY
3538	BORICS HAIRCARE
3540	LAWRENCE JEWELERS
3543	HOME TOWN REALTY
	INTERNATIONAL SALES & SVC
3550	BLOCKBUSTER VIDEO
3552	RADIO SHACK
3554	CHEN, BIN
	GREAT WALL CHINESE RESTAURANT
3555	FARRINGTON, JANETTE
3558	TOMORROWS KEEPSAKE GIFT SHOP
3560	ARSENEAULT, J
	BARSS, T
	GOOSSENS, CATHY
	GREEN, VANICE
	HAIR, NORMA
	INGRAM, LINDA
	KENNEDY, PETER
	MACRAE, SCOTT
	MAGYAR, SHEILA
	MAIL BOXES ETC
	MAYHEW, GORDON
	MCGUINESS, TONI
	MEERE, L W
	RANKINE, DAVID R
	SCHMIDT, C L
	TWO MEN & A TRUCK INC
	WHALE, M T
	ZBIK, DALE R
3578	SUNRISE CONVENIENCE STORE INC
3584	BURGER KING
3585	MATTRESS LIQUIDATRS
3593	SPORTS CARDS PLUS
3600	NORTHGATE FORD LINCOLN MERCURY
	TIRE SHOP
3700	TIRE SHOP
3720	CRESCENT CORP
3849	BLUE WATER MENTAL HEALTH CLNC
3900	PET JUNGLE

-

Source EDR Digital Archive

11TH AVE 1992

1016	YOUNG SIGN
	PHILLIPS CLARENCE A
1106	
	GADOURY, P
1111	TINGLEY, LEWIS A
1118	CAMERON, MILDRED I
1119	VANDEVOORDE, CHARLES
1121	BERGMAN, DORIS J
1125	GUTCHESS, MARK
1212	SAMSON, FRANK JR
1212	SHEFFER, HOWARD J
1227	HENSLEY, M
1229	KUSZHEL, STEVE
1315	
1321	ISAAC, RONALD
1324	KRENKE, JUNE J
1326	MOUTOUX, ERNEST SR
1327	BEARDEN, A
1411	MIRON, EUGENE
1507	-
1515	
1521	EVENSON, THOR E
1523	SMITH, C
1530	KOPPEL R H CONTRCTR
1621	ALLIED VAN LINES
1021	MEYERS H L MOVING
	MEYERS HENRY L MVNG
	MEYERS MOVING
	MEYERS, HENRY L
1707	TALLANT, JOHN P
1713	REBITZKE, B R
1716	
1721	
1733	LOSIER, OMER
1807	ULLRICH, EARL C
1825	LATTERELL, JAMES A
1831	BEJMA, CAROLE
	CABLE TECH
1903	JONES, JOHN E
1922	LANDSCAPE MAINTNCE
1927	JAMISON, DONALD
1928	MCALLISTER, WILLIAM H
1929	REED, ROBERT R
1932	SOLOMON, KELLY
2001	FRENCH ROY G ASSOC
2016	SWEENEY CLEANING SV
2021	CORRY, SCOTT
2033	PHILLIPS, MARY A
2111	DAVIS, CAROL A
2127	BRIDGE RESTAURANT

-

Cross Street ✓ Source EDR Digital Archive

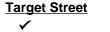
11TH AVE

(Cont'd)

1992

2836	DEGRAW, DORIS E
2837	BENNETT, J W
2841	ROOT, WILLIAM L
2844	WYNNE, HELEN J
2845	CALABRO, GARY L
2848	SMITH, CECIL
2849	STOKAN, ELTON
2852	MCCLELLAND, V L
2853	CLINE, WILLIAM C
2904	MCCRORY, FRANCIS H
2907	LESLIE, DALE C
2908	MARONE, JOSEPH
2913	NEUMANN, HERMAN O
2914	REVNEW, JEAN
2919	MCKAY, JOANN A
2920	ARNOLD, JESSE R JR
2927	LAWRENCE, D W
2928	WELLMAN, CHARLES S
2932	ROSSOW, AUGUST
3009	RICE, K L
3012	MCARTHUR, PETER
3013	ZINSER, E M
3017	JAMEYFIELD, GLADYS
	LABRANCHE, RITA M
3021	VOJTASAK, DORTHA M
3027	WESSEL, DANIEL
47407	

17107 TALLANT, JOHN P



ELMWOOD ST 1992

718 802 811 919 1111 1115 1117 1125 1209 1213 1225 1309 1410 1433 1501	AL FOR-EVER GREEN CENTRAL BLASTING ELMWOOD DELI SHOPPE PRINGLE, L HAYNER, GLENN ANTHONY, LEO FREDENDALL, DONALD DAWSON'S PARTY STRE KERRIGAN, MICHAEL W STEVENS, ROBERT W PARRISH, ORVILLE WALKER, FLOYD E ROSKEY, MARCIA A N DERINGER INC MCAFEE E C CO GERSTEN, KEITH AMERI-CAN BROKERS BUFFALO BROKERAGE NAHRGANG V G P B B USA INC BRKG TRANS BORDER CUST
1507 1509 1909 1917 1920 1921 1924 2002 2003 2012 2018 2021 2028 2031 2103 2104 2205 2213 2205 2213 2230 2305 2306 2311 2316 2318 2321 2406	WILLSON FREIGHT SVC ULLMAN, DONALD R KRAMPIEN, LORIMER KELLY, JEFFREY W HARMON, GARY J CLARK, SHARON L REDMOND, TIM LANGOLF, WAYNE R SHARETTE, ELMER D GORDON, RICHARD L JOHNSTON, WILLIAM B BEAUVAIS, MAURICE K PALMER, BARBARA E MCDONALD, KELLY FAGAN, TERRY KRAUSS, FLOYD LITTLE, DONNA A FENNER, JUDITH FALK, DAVID K RICHTER, E M MECHAN, F C TAIT, MARVIN SEELY, PAUL CANAVAN, DEBORAH V BLATT, THOMAS J SPENCER, SHIRLEY D PUFFER, VALERIE

-

Source EDR Digital Archive

HANCOCK ST 1992

608	GRAHAM, KURT
611	ROBINSON, EUGENE
905	FITZPATRICK, MARIA M
1012	DURANCE, M
1015	OSBORNE, JOHN H
1019	TARZWELL, EARL W
1013	GUTZMAN, WALTER SR
1025	BALES, DENNIS
1201	MCFARLANE, EUGENE W
1201	BRYCE, RICHARD
	IRWIN, TIMOTHY J
1206	
1207	WALKER, WILLIAM
1211	ALEXANDER, SANDRA L
1221	PICKARD, JEAN
1301	TUNNINGLY, GEORGE
1304	FREDENDALL, LARENCE D
1311	CARPA, DAVID L
1319	LOXTON, RICHARD L
1320	SMITH, GLORIA J
1417	GROSS, MARVIN
1420	VINING, ROBERT E
1429	SMITH, MARK
1506	COLLINS, SIDNEY
1508	THOMAS, JOHN
1511	JONES, LOUIS E
1525	SMITH FUNERAL HOMES
1527	CITIZENS FED SAVNGS
1698	DRIVE-THRU PRTY STO
1700	CAN AM WAREHOUSE
1718	PHMI CORP
	PT HURON LANES
1719	LITTLE CEASARS PZZA
1720	ECONO LODGE
1905	HILLAKER, RICHARD
1919	BULGRIEN, SAMUEL G
2014	LACHON, SUSAN D
2020	ATKINSON, L C
2108	CATANZARO, DAN V
2115	THROWER, MARTIN
2203	MACKENZIE, ALEX C
2204	REMICK, CHARLES F JR
2210	LASHBROOK, JAMES
2304	PARTY KEG & GROCERY
2004	THOMPSONS PARTY KEG
2305	BEEM, JAMES P
	FRIEDLAND, PAUL
2314 2404	
	KNOWLES, WILLIAM
2416	FOWLER, DON
2417	BLAIR MICKEY R REV
2503	KING, IVAN

Source EDR Digital Archive

HANCOCK ST 1992

(Cont'd)

2504 WILCOX, CHARLES

-

- 2614 SHARETTE, ROSCOE M
- 2615 CRULL ELEMENTARY
- 2616 CURTIS, DAVID
- 2713 BASRAI, HABIL S

Source EDR Digital Archive

PINE GROVE AVE 1992

829	MILLER APPLIANCE
917	HUFF, GEORGE R

- 920 CHAMBER OF COMMERCE
- 921 KELLYS DEPEND TV SV
- 923 BLUE WATER MAP SERV
- CARLISLE A B GEOLGS
- COLLINS BROS OIL CO 933 BURLEIGH P SHANE
- BURLEIGH P SHANE BUSH MILTON JR ATTY CURRIER JAMES R CURRIER JAS R ATTY FLOYD MALCOLM V ATY HENDERSON ROBERT J
- HEYBOER D R ATTY LANE CYNTHIA A ATTY
- LUCE HENDERSON BANK MARTINEK R J ATTY
- 1000 CZAJIKOWSKI N P MD DELIGIANIS DAN C MD EYE CARE CENTER FRASER EYE CARE CTR
- SCHARTENBERG JUDITH
- 1010 SHAPIRO D J ATTY1024 FOX, WALTER J
- SEPSEY, C A
- 1028 BOYD BRIAN DDS BROOKS J R DDS BROOKS J RICHDNDDS
- 1101 KEARNS INS AGENCY KEARNS REAL ESTATE
- 1111 BENOIT, P L KINDLE, SYLVIA PALMATEER BERNARD B PALMATEER INS AGCY PEASE, ROBERT
- 1204 PTHURON WATER PLANT
- 1205 MAUSOLF, K A
- 1303 SAMUEL V N MD SAMUEL, V N
- 1323 VANCAMP, GAIL
- 1327 STAPLETON, MAUREEN
- 1414 BLUE WATER HOBBIES
- 1418 HOCK SHOP THE
- 1421 MITCHELL FRANK JR MITCHELL, FRANK JR PARRISH & MITCHELL PARRISH S M ATTY PARRISH, SHARON M WITTLIFF INS AGCY
- 1422 MILES, KATHRYN S

-

Cross Street ✓ Source EDR Digital Archive

1992

PINE GROVE AVE

1425	PINE GROVE HAIR EXP
1427	MEHARG, KEVIN
1721	ROBERTOS BAKERY
4 4 9 9	
1430	BROWN STU BUILDERS
	FAULKNER, ROSS
	RIGHT TO LIFE
	ST CLAIR RGHT TO LF
	STU BROWN BUILDERS
1436	VILLEROT, GIAL
1437	ELECTRIC APPL SUPPY
	PORT HURON WSH MCHN
1441	CHALET FIREPLACE SH
1524	HAMBURGER STAND
1530	A N DERINGER INC
	CREDIT COUNSELING
	INNOVATIVE TRNG&MRK
	NORTH AMER BENEFIT
	REAL EST MASTERS
	WAGNER B C ACCNTING
	WILLIAMSON T J L
	WILSONS FREIGHT SVC
1535	CHICKN IN THE ROUGH
	PALMS KRYSTAL BAR
1605	COLORSOURCE PAINT
1615	PINE GROVE CLEANERS
1620	MICHIGAN NATL BANK
1625	DOMESTIC ASSAULT
1020	INSURANCE MARKET
	KNOWLES ROBERT F
	KNOWLES, ROBERT F
1635	EIFERTS EGGAIRY
1703	BILLS VACUUM CLNRS
	KIRBY
	KIRBY CO OF PT HURN
1707	CREATIVE CUTS
1711	VFW CHARLES SCHOOR
1721	MEREDITH FINANCIAL
	MEREDITH INCOME TAX
	MEREDITH TAX SVC
4707	
1727	
	DOOLEY KEVIN MD
	DOOLEY, KEVIN
	FAMILY COUNSELING
	FOX JANET ACSW
	FOX, JANET
	MAGIC MAID CLEANING
1737	THOMSON, FRED
1806	SHEAR PRO HAIR DSGN
	ALLSTATE INS CO
1808	
	DEROSIA, JAN

-

Cross Street ✓ Source EDR Digital Archive

1992

PINE GROVE AVE

1810	RUTKOWSKI TED
1824	CAKE SUPPLY SHOPPE
	SAMSON LEO REALTY
1830	MILLER REID W RL ES
1831	BLUE WATER RL EST
	TACHE GEO E DDS
	TACHE, GEORGE E
1834	PETZ LARRY L
	PETZ, LARRY L
	STATE FARM INS CO
1837	RYANS PARTY STORE
1918	MYERS F W & CO INC
1921	CLARK OIL STATION
1922	PORT HURON MEA
1022	PT HURON EDUC ASSN
1924	MICHIGAN EDUC ASSN
1021	ST CLAIR CO EDUC
1933	FOOTLOCKER
1936	T J MUGGS & SUBS
2003	ADAMS STEWART&SON
2000	DIMONS SHELL SRVC
2013	MORAN OLDSMOBILE
2020	KLETTNER H L DDS
2032	SCHROEDER R L DDS
2004	SCHROEDER, RYAN L
2036	KLETTNER, A
2030	SATTELBERG C E DDS
2037	ONE HOUR CLEANERS
2111	GUIZAR AUTO CO
2136	LONDONS FARM DAIRY
2402	RIVERSIDE MARKET
2425	CAN-AM WAREHOUSE CO
2432	U S A PETROLEUM 315
2509	MCDONALD'S RESTRNT
2000	S O K INC
2516	CAWOOD AUTO CO
	CAWOOD BUICK HONDA
2539	MATHIS STANDARD
2610	CHEKER OIL CO
2621	TOTAL PETROLEUM INC
2626	HARDEE'S RESTR
2636	DO BOY DONUTS
2700	FRENCHS BAKERY
	HAIR DESIGNERS
	JAY R M AVIATION
	KEYES SECRETARIAL
	KREATIVE KNITTING
	LU ANN LEAHYS HAIR
	MCLEOD BASEBALL
	NELSON PROPERTIES

Source EDR Digital Archive

1992

PINE GROVE AVE

0700	
2700	PORT HURON ADJUSTMT PORT HURON MUSIC
	RADIO SHACK
	RANDALL'S FLOWERS
2703	WILTONS T V & APLNC
2703	BLUE WATER AQUARIUM
2720	PERRY DRUG STORES
2727	N B D BANK
2731	PHOTO FACTORY THE
	PRO BAIT & TACKLE
2741	WALSHS PARTY STORE
2830	VOLLMER PHARMACIES
2836	PAYLESS SHOESOURCE
2838	NICHOLAS&DAVID HAIR
2840	TUDHOPE OPTICAL CO
2842	COLONIAL MEAT SHOP
2844	ANNE L INC
2848	BLUE WTR BIBLE&BOOK
2850	BEN FRANKLIN STORE
2852	NORCAM CURRENCY EXC
2854	BULK FOOD WAREHSE
2856	PLUMS
2858	ALLSTATE INS CO
2866	JUDIS BODY TAN
2908	COLONIAL MOTOR INN
	GATES PETE
0040	GATES PETE ROOFING
2910	
2916 2918	MOAK HARRY RL EST FIRST OPTOMETRY CTR
2910	FORREST C W OD
	WYCKOFF FORREST C
2920	BLUE WATER DENTAL
2020	KILE WM L DDS
	WENDELLA G K DDS
2924	BAUER GEO A DDS
2928	ABRAHAM ENTERPRISES
	CLAWSON & ASSOC
	CUSHMAN ROBT D ORTH
	CUSHMAN, ROBERT D
	MANUFACTURERS LIFE
	NEW YORK LIFE INS
	RAINBOW SALES
	TRANS WORLD RADIO
	WHITLEY BETTE M CO
2930	BOOTH THOMAS H OD
	KOHANOV P A OD
2932	A-1 ANSWERING SVC
0004	
2934	HECK JACK C DR

Source EDR Digital Archive

1992

PINE GROVE AVE

2936	FARMERS INSURANCE
	GILBERT JOHN AGCY
2938	FOOT WARD LABS THE
2940	ADOPTION COUNSELING
	FONT V MARIE MSW
	FONT, V M
	HURON OUTPATIENT SV
2010	GRAZIADEI, LOUIS A
3019	
3027	CUTLER, GORDON W
3033	DAGG, TOM
3037	HITCHINGS, ERNEST O
3109	SMITH, GERALD R
3117	WALTERS, ALICE B
3125	SIBILLA, ROBERT R SR
3131	COWPER, DAROLD F
3225	WARREN, RONALD J
3231	MILLER, DAVID R
3233	GARDNER, LEONARD
3239	WEIKAL, MARVIN E
3240	COLONIAL MISSIONARY
	COLONIAL WOODS CHUR
	COLONIAL WOODS CTR
3303	TOLES, CECIL J
3309	CRAMER, LEROY B
3313	WINGARD, PAT
3325	GILBERT, JAMES R
3331	WARD, LYNN D
3335	MILBURN, RICHARD A
3341	GRAZIADEI, VINCENT G
3351	BERNUM, WILLIAM E
3357	BONNEY, THOMAS J
3401	OLSON, RONALD F
3413	MURRAY, LOUIS E
3419	LOTTNER, DONALD C
3423	MUSZALL, JOHN T
3502	ARBYS ROAST BEEF
3504	SVEDEN HOUSE SMGSBR
3506	DEES BOUTIQUE INC
3511	MCINTYRE, MATTHEW D
3514	FASHION BUG
3515	CORKINS & ASSOC SVC
0010	CORKINS WILLIAM H
	CORKINS WM H 3RD
	CORKINS, WILLIAM H III
	LASHBROOK DALE CPA
	MICHGAN BUSINES INC
e =	SMALLDON RICHARD
3520	FARMER JACKS MARKET

-

Source EDR Digital Archive

1992

PINE GROVE AVE

3520	SINGER GORGE
	WESTERN UNION
3521	- , -
3540	LAWRENCE JEWELERS
3543	N B D BANK
3550	BLOCKBUSTER VIDEO
3578	
3584	BURGER KING CORP
3585	
3593	BLUEWATER TOBACCO
3600	NORTHGATE FORD
3650	HOT N NOW
	PONDEROSA STEAK HSE
3692	COMPLETE SHOE REPR
	NEW TOPICS HAIR
3700	TIRE SHOP THE
3720	CRESCENT CORP
3740	KOPPINGER P MOTORS
	PETE KOPPINGER MOTR
3745	
3750	
3755	CLOUSE'S AUTO CTR
3802	KENTCKY FRIED CHCKN
3805	ALEXANDERS SHELL
	KAN ROCK TIRE CO
3812	PETER LS
3822	PIZZA HUT
3829	THOMS MOTOR SALES
3841	B M I DISCOUNT AUTO
	CARQUEST DISC AUTO
3842	
3843	
3845	SUBWAY
3846	COMMERCIAL&SVNG BNK
3847	BLUE WATER MENTAL
	CO LAKESHORE ADT
	CO PT HURON AFTERCR
0040	
3848	MAJOR MUFFLER
~~ / ~	ZIEBART-CAR IMPRV
3849	LEWIS & ASSOCATES
	LEWIS ERVIN E SR
	LEWIS, ERVIN E SR
0050	REAL EST COUNSELORS
3850	AUTO SPA & MUFFLER
3851	GONDER LINDA CPA
	GONDER, LINDA
	HARVEY RYAN & ASSOC
	HARVEY, T

Source EDR Digital Archive

PINE GROVE AVE

3851	NORTHGATE CHIROPRCT
	RYAN PATRICIA CPA
	RYAN, P
	SCHNEIDER N E DC
	SCHNEIDER, NORBERT E
3852	
3853	
3855	NORTHGATE PHARMACY TRI-STATE FURNITURE
3871	
3895	
0000	MAY BILL APPLIANCE
3909	
3920	
	HAIR CONNECTION
3924	CHICKONOSKI L A
	RAYNOR OVRHEAD DOOR
3932	A-1 BAIL BOND SVCS
3939	,
3949	
3950	
3952	
3954	
2055	STATE FARM INS CO
3955	,
3961 3971	
3980	
3987	
3991	
4007	
	BRACKENS CORNER STR
4014	AHLES, WALTER T
4015	5 DONALDSON, AGNES
4017	BAYES, TERRY
4028	
4029	,
4034)
4038	
4048	
4049	,
10E /	NELSON, DENNIS
4054	
4059 4060	
4080	
4090	-
4091	-
4099	
4100	

-

Source EDR Digital Archive

1992

PINE GROVE AVE

4103	DELONG, JOHN
4108	LANGOLF, ALAN E
4113	WINCHESTER, PAMELA S
4119	N & N NOVELTY
	NICHOLS G B
4126	MACK, JUDITH E
4131	COLGAN, TIM
4136	MARRIOTT, ROBERT L
4139	FULLER, DONALD
4141	STOUTENBURG, EDMOND J
4155	MICHIGAN PET&VET SP
4156	KNOWLTON CONSTR CO
4162	SETTER, KERRY
4170	WILLARD, JULIE
4180	DOMMER, ALVIN P
4188	LAMING, LOUISE E
4190	SMITH, MARK D
4191	WILKINS, ROBERT L
4196	
4197	DELUCA, SHARON M
4207	SCHOETTLE, EMERY
4216	LYDICK, MICHAEL
4223	JEX, FENTON B
4224	MATHEWS, JACK S
4230	
4234	GREEN, HAROLD L SR
4241	FORD, BARBARA J
4244	SHERBUTT, GERALD L
4246	SEMROW, JEFFREY D GORDON, MAHLON B
4247 4250	GLENN, FREEMAN F
4250	PINE GROVE ADULT
4205	BALL, ORRIN M
4287	VIBORNY, EDWARD
4294	LEONHARD, C H
4302	
4310	NUSS, DONALD O
4311	GREAT LKS CHRSTN SC
	NORTHGATE BIBLE CHU
4316	RICHTER, CHARLES W
4330	REORGANIZED CH LDS
4348	BOULIER, LARRY T
4351	D & C GUNS
4354	FERNANDEZ, RANDALL S
4363	KADING, FRED
4366	FERGUSON, FRED
4372	SCHOETTLE, RALPH
4375	PALMATEER DRVNG SCH
	PALMATEER MARVIN J
	PALMATEER, MARVIN J

-

Cross Street ✓ Source EDR Digital Archive

1992

(Cont'd)

PINE GROVE AVE

4380	BROWN, GEORGE L
4386	SCHEONROCK, ROBERT
4394	WALKER, C
4399	BACH, CARL JR
4402	TOMLIN, JOANNE S
4412	MAXWELL, BRUCE D
4418	LOMBARDI, DANIEL L
4424	DOAN, DENNIS F
4436	DEWEY, FLOYD C
4442	DURST, OSCAR E JR
4460	NICHOLS, GILBERT B
4464	GOTTSLEBEN, WILLIAM
4474	AINSWORTH, W
4476	AINSWORTH, HAROLD W
4480	PARRISH, RUSSELL
13271	CAUGHEL, ROY
13291	ROGAN, GARY
13293	WILSON, SHIRLEY
13294	FREDERICKS, CINDI
	LINDSAY, MILDRED H
13371	BROWN, ELTHEA
13372	FORBES, V
13373	BARRETT, RICHARD
18141	BALLENTINE, LEONARD
18341	FANGER, GLEN
162312	STARK, CARROL
	SPADAFORE, JEAN M
	I CLAWSON, JOHN R
	,

Target StreetCross Street \checkmark

<u>Source</u> Polk's City Directory

11TH AVE 1985

_		4-73
	G T W R R CROSSES	
	WASHINGTON AV INTERSECTS	
	SEDGWICK INTERSECTS	
	1501 No Return	
	1507 Helton Carl W @ 982-7523	
	1515 Munroe Alan C @ 985-6044	
	1521 Evenson Thorwald E @ 985-5659	
	1523 Warren Michl A 985-5022	
	1527 F D S Electric contr 985-6246	
	Strickland Fredk D @ 985-6246	
	1530 Koppel Robert H Contractor genl	
	982-6846	
	1533 Radatz Robt C 987-6388	
	THOMAS INTERSECTS	
	1621 Meyers Henry L Moving & Storage	Inc
	982-0149	Ante
	Allied Van Lines Inc 982-0149	
	1633 Denman Charles L 987-8475	
	WHIPPLE INTERSECTS	
	1703 Ureel Emil F ©	
	1707 Tallant John P @ 985-7859	
	1713 Rebitzke Bertha R 987-2994	
	1716 Taylor Lawrence E @ 982-0223	
	1721 Grav Robt F @ 982-2234	
	1722 Reed Lynn C @ 985-8708	
	1733 Genal S 987-5526	
	MC PHERSON INTERSECTS	
	1807 Ullrich Earl C © 982-0856	
	1808 Carlson Sandra K Mrs	
	1814 Foster	
	1815 Vizdos John ©	
	1821 Allison Fredk S @	
	1822*Fusco Lynn A	
	1825 Latterell James A @ 987-3849	
	1831 Bejma Lawrence E © 987-4090	
	LYON INTERSECTS	
	And a second second second second	12
	1903*Snyder Stephen P 984-8872	
	1906*Kress Dale R 987-5317	
	1907 Perley Marilyn L 984-4080	
	1913 Vacant	
	1915 Vacant 1916 Rose Steven R © 987-4569	
	1922 Vacant	
	1925 Lewandowski Gerald J 💿	
	1927*Jamison Donald A 982-0440	
	1928 Mc Allister Wm H © 982-0506	
	1929 Reed Robt R © 982-9089	
	1932 La Hart Edwin © 982-5672	
	SCOTT AV INTERSECTS	
	2001 French R G Realty 987-4848	
	French Roy G Associates Inc Archit	ects
	987-4848	
	2016 Pop Shop Inc The bottlers 982-3722	
	2022 Vacant	
	2023 Hearn Mark	
	2026 Davis Leonard E @ 985-6872	
	2027 Sayer Chris ©	
	2033 Wilkens T J orthodontist 985-9567	
	Hogan S 982-0709	
	*Comer Timothy P 984-8494	
	MANSFIELD INTERSECTS	
	2103 No Return	
	2107 Vacant	
	2111 Dutton Betty J 987-7894	
	2115 No Return	
	2127 Bridge Family Restr 982-4007	
	PINE GROVE AV INTERSECTS	
	HARKER INTERSECTS	

Source Polk's City Directory

11TH AVE 1985

11TH AV-Contd

16-A SCHUMAKER INTERSECTS 2832 Dombroski Rose @ 985-5616 2833 Miller Richd A @ 985-4273 2836 De Graw Doris E @ 982-9748 2837 Bennett G June @ 984-3679 2840 White Mary J Mrs @ 987-2133 2841 Root Wm L @ 982-0077 2844 Wynne Helen J Mrs © 984-4957 2845 Van Buskirk Andrew M @ 982-9355 2848 Smith Hazel A Mrs @ 982-1431 2849 Stokan Elton @ 982-2878 2852 Mc Clelland Virginia L Mrs @ 982-6687 2853 Cline Mary C Mrs @ 982-6554 ROBINSON INTERSECTS 2903 Rix David A @ 985-8653 2904 Mc Crory Helen D Mrs @ 982-1318 2907 Vacant 2908 Marone Joseph C @ 985-6659 2913 Neumann Herman O @ 982-5854 2914 Revnew Jean L Mrs @ 982-2411 2919 Mc Kay Jo Ann Mrs @ 982-0826 2920 Arnold Jesse R Jr @ 982-2649 2923 Ciaramitaro Joseph M @ 984-2862 2926 Carlisle Allan T @ 982-1533 2927 Lawrence Dorothy W Mrs © 984-4691 2928 Wellman Carleton S @ 982-6561 2932 Rossow Alma M Mrs @ 982-2866 2933 Stephens Arth A @ 982-7434 PALMER CT INTERSECTS 3008 Ronan Eunice G Mrs @ 985-8691 3009 Rice Kath L @ 987-5286 3012 Mc Arthur Peter @ 987-1692 3013 Piatt Patricia E Mrs @ 985-4819 3016 Dennis Steven A @ 982-2174 3017 Jameyfield Gladys G @ 985-8227 3021 Vories Dorothy R @ 982-5426 3022 Mc Kay David M @ 987-2090 3027 Wessel Danl J @ 987-2725 3028★Varner Danl D BALLENTINE INTERSECTS

0

-

ELMWOOD ST 1985

13 ELMWOOD ST -FROM ST CLAIR **RIVER WEST TO RIVERSIDE DR 1** NORTH OF STATE ZIP CODE 48060 ARMOUR INTERSECTS FOREST INTERSECTS GRATIOT AV INTERSECTS 712 Lighthouse Bar The 985-9454 716 Vacant Vacant 717 No Return 718 Vacant CHERRY INTERSECTS 802 Elmwood Party Store gro 982-1700 Vacant 811 Pringle Laura M Mrs @ 982-8247 815 Carpenter G Mrs © 987-6625 Nichols Martin 987-3889 MAPLE INTERSECTS 909*Reid Trudy L 985-5911 *Davis Brenda L 910 Drouillard Leo F © 912 Lester Michael L 913 Rood Iva C © 982-1679 919 Hayner Glenn © 982-1679 919 Hayner Glenn © 982-4585 WALNUT INTERSECTS 1009 Day Ira © 987-8657 1014★Evenson Danl J 1021 Jacobs Ronald C @ 1024 No Return 1027*Cote Robt E 1031 Lapp Robt S II @ 987-5243 STONE INTERSECTS 1101 No Return 1110 No Return 1111 Anthony Leo J © 984-4206 1115 Fredendall Donald R @ 982-9195 1117 Dawson Party Store 982-5552 1125*Huffman Howard Jr 1125½ Keeley Francis ELK ENDS 1205★Eble Dorothy M Schaidt Mary R 1209 Stevens Robt W © 982-8389 1213 Parrish Orville J © 982-2577 1219 Dupuie Greg L 985-7576 1225 Walker Floyd E 985-3817 POPLAR ENDS 1301 No Return 1305 Gross Joseph J @ 982-7482 1309 Vacant **10TH AV INTERSECTS** 1410 Michigan Dept Of Transportation 984-3131 U S Customs (Sub Office) 985-9541 U S Immigration & Naturalization Serv 982-0493 Myers F W & Co Inc (Br) custom hse brokers 985-8191

Cross Street

<u>Source</u>

Polk's City Directory

ELMWOOD ST 1985

ELMWOOD ST-Contd Deringer A N Inc custom hse brokers 985-5184 Trans Border Customs Serv Inc custom hse brokers 987-7070 Neal Wm R Inc custom hse brokers 987-2310 Buffalo Customhouse Brokerage 987-7070 Carr J V & Son Inc custom hse brokers Tower C J & Sons Customhouse Brokers 987-2310 Mc Afee E C Co custom brokers 987-7070 Filbin W R & Co Inc (Br) custom brokers 985-5184 1433 Gersten Ernestine R Mrs @ 984-1670 1501 Schrikel Lila C Mrs © 984-1222 1507 Walters Wm W © 1509 Krampien Mary A Mrs © 982-2037 PINE GROVE AV INTERSECTS 17 M 146 BYPASS INTERSECTS 1904*Jackson Robt F 982-1161 1909★Kelly Jeffery W 1917 Harmon Gary J © 982-6190 1920 Brabaw Sandra K © 1921★Young Judith A © 1922 No Return 1924 Langolf Wayne R @ 982-0710 **16TH AV BEGINS** 2002 Sharette Mildred J Mrs @ 985-9782 2003 Gordon Richd L @ 982-4236 2007 Mc Fadden Howard C @ 985-3368 2008 Relken Marion E Mrs @ 984-3956 2012 Johnston Wm B @ 982-3815 2017 Bailey Larry J © 982-4157 2018 Ross Kazuko Mrs @ 985-7795 2021 Palmer Barbara E Mrs © 982-0251 2028 Hellerich Hugo F @ 982-9129 2031 Louie L H 987-4470 **17TH AV INTERSECTS** 2101 Schoening Kenneth R 2102 Walterschied Gary © 982-6604 2103 Kraus Floyd L @ 982-1896 2104 Little Hazel M @ 982-1852 2128 Haas Judith L 984-3646 **18TH AV INTERSECTS** 2205 Fenner James @ 985-8296 2213 Falk David K @ 985-4871 2219 Wildman A L @ 984-8866 2224 Gordon Lewis E @ 982-3190 2230 Merriman Ruth E Mrs © 982-9112 **19TH AV BEGINS** 2305 Mechan Fred C bldg contr © 984-2103 2306 Tait Marvin E @ 982-9600 2311 Symon Don F @ 984-1093 2316 No Return 2317 Brown Judy C Mrs 987-6483 2318 Catanzaro Leo @ 982-7125 2321 Spencer Shirley D @ 984-4908 2322 Taylor Geo J © 987-9163 20TH AV BEGINS 2403 Roskey Geo L @ 982-1254 2406 Shymko Douglas E @ 982-4172 2412 Bearman Fred A © 2413 Ammerman Vida E 982-5010 2417 Steward Wm R © 985-6294

Cross Street

<u>Source</u>

Polk's City Directory

HANCOCK ST 1985

HANCOCK ST-Contd 1018 Duckworth Sherry A 987-5270 1019 Tarzwell Earl W 982-1283 1023 No Return STONE INTERSECTS 1102*Muir Linda 1104 Garrity Thos 984-1964 1115*Mc Farlane Eug W 985-6462 1116*Hubble Mark 1116¹/₂ Bisnett Curtis L 987-3943 1119 Conquergood Lela L Mrs @ 982-4985 1120 Vacant 11201/2 Hamilton Robt T 1123*Merriman Clark 984-5387 1123½ No Return 1124 Young Margt F Mrs @ 982-7459 1201 No Return 1202 Bryce Richd N @ 982-9933 1206 Irwin Timothy J @ 985-8694 1207 No Return 1211*Cohoon Steph 985-7322 1212 No Return 1215 Apartments 1 Devroy Jeffry N 2 Taylor Charles E 3 Walker Betty Mrs 982-8092 4*Coleman Douglas L 1216 Gustin Dennis P 984-8823 1221 Pickard Jean B Mrs © 12211/2 Mc Leod Jean T 1222 Mc Mahon Ray A @ 982-5273 1301 Tunningly Geo B @ 984-4328 1304 Serve-All Washing Machine Service repr 984-1491 Fredendall Lawrence D @ 982-4601 1307 Mac Duff S A Mrs 987-2677 1311 Carpa David L 982-5794 1314 Howard Michl F @ 982-8161 1319 Loxton Richd L @ 984-5209 1320 De Long Donald H Jr @ 984-8088 **10TH AV INTERSECTS** 1417 Gross Marvin W @ 987-4558 1420 Vining Robt E @ 982-6524 1429 Fretenborough Lillian L ◎ 982-3160 1506 Collins Sidney C © 984-4680 1508 Thomas John W © 985-6004 1511 Jones Louis E 984-3715 1522 No Return 1524*Gilmore Steven R 984-1428 1525 Smith Arthur Funeral Home north chapel 987-2024 1527 Citizens Federal Sav & Loan Assn Of Port Huron 985-5181 12TH AV INTERSECTS 1698 Drive Thru Party Store party sup 987-1330 PINE GROVE AV INTERSECTS 1700 Can-Am Export Store liquor 987-7676 1704 Vacant 1720 Econo Lodge hotel 984-2661 Bowl At The Bridge 984-1335 1721 Little Caesars Pizza restr 985-6644 14TH AV INTERSECTS 17 M 146 BYPASS INTERSECTS **15TH AV INTERSECTS** 1905 Hillaker Richd D @ 982-2817 1919 Bulgrien Saml G @ 987-5091 **16TH AV INTERSECTS** 2007 Patrick Doug W 985-6726

2010 Rutkowski Gerald @ 982-1313 2014 Tebeau Helen Mrs 985-5768 2017*Perley Elia M 985-3909 2020 Atkinson Ruth Mrs @ 982-7585 17TH AV INTERSECTS 2107 Randall Belmont W © 982-7749 2108 Catanzaro Danl V @ 987-7059 2112 Silk Janet M 2114 Yarger Lynn E © 2115 Thrower Martin E @ 982-8448 **18TH AV INTERSECTS** 2204*Emlaw Patk J 985-7051 2208 Taylor Rosemary J 2210 No Return 19TH AV INTERSECTS 2304 Party Keg & Grocery 985-5150 2305 Beem James P @ 985-3891 2308 Vacant 2311 No Return 2314*Mc Clary Steve 982-0292 20TH AV INTERSECTS 2404 Hoffman Jerry C @ 987-3612 2405 Parr Lyndon E @ 987-8574 2416 Fowler Donald R @ 985-3055 2417★Rae Jacqueline Mrs ⊚ 2421 No Return 2422 King Carl W © 982-9962 21ST AV INTERSECTS 2503 King Ivan I @ 982-2334 2504 Wilcox Charles © 982-9971 2508 Bateman Gerald E @ 985-8949 2511 Mc Auley Cecil R @ 984-4636 2520 Tenniswood Charles R @ 984-2798 22D AV INTERSECTS 2602 Deising Paul R 2614 Sharette Roscoe M @ 982-7681 2615 Crull Howard D School 985-9505 2616 Curtis David W @ 982-5423 RIVERSIDE DR INTERSECTS 2713 Basrai Habil S @ 982-4597 2716 Kott Charles R @ 985-6322 WOODSTOCK DR INTERSECTS

HARKER ST -FROM 2140 ST CLAIR WEST

ZIP CODE 48060 901 Derrick Judy Mrs @ 984-3464 WILLOW INTERSECTS STONE INTERSECTS 1113 Chandler Diane 987-5158 11131/2 Vacant 1114 Mc Lain N Lynne 985-4263 111412 *Barr K A 985-7359 1118 Diller Danl R 982-0548 1119 Howard Kenneth @ 982-1570 ELK INTERSECTS 1209★Nichols Terry Y 1214*Nunave Linda 1219 No Return POPLAR INTERSECTS 1303 Howard Clifford R @ 982-0465 1304*Stephens Edw 1304½*Powell Sharon J 984-8517 1308*Minnie Ron L 985-6754 1309 Dingwell Thos © 1311★Kilbourna Jos Jr 987-1489 1312*Marlatt Jas P @ 982-4393 1316 No Return

-

<u>Source</u>

Polk's City Directory

PINE GROVE AVE 1985

1825*Monzo Patricia 982-7951	
1830 Miller Reid W Real Estate 987-424	2
Party House rental-party supplies	
985-7195	
1831 Family Hearing Center 985-6650	
Midas Muffler 982-0099	
Studio Photography By Michael Gr	een
987-8645 1834 State Farm Insurance Co 984-1537	
1834½ No Return	
1836 Our Corner Restaurant	
1837 Ryan's Party Store beer & wine	
982-5051	
LYON INTERSECTS	
	12
1912 Clark Super 100 gas sta 985-9297 1918 Myers F W & Co Inc custom hse	
1918 Myers F W & Co Inc custom hse	
brokers 985-8138	10
1922 Port Huron Education Assn 987-67 1924 St Clair County Education Assn	10
987-8668	
1926 Sec Of State (License Plates & Titl	
Div) (Br) 984-4164	
1928 Michigan Biomedical Laboratory	
985-6059	
1933 Kinney's Shoes 984-2320	
1934 Gestetner Corporation duplicating &	₿e
copying mach 982-5041	
1936 Vacant	
10TH AV INTERSECTS	
SCOTT AV INTERSECTS	
2003 Adams Stewart & Son Plumbing &	
Heating 982-0706	
2014 Shell Self & Full Service gas sta 985-5991	
2015 Vacant	
2023 James Olds Cadillac G M C Inc-Us	he
Cars 987-1600	cu
2030*Scriver Wayne D	
2032 Klettner Harold L dentist 982-4474	
2034 Schroeder Ryan L dentist 987-5930	
2036 Klettner Ann 987-2269	
2037 One Hour Martinizing clo clns 984-	1090
MANSFIELD INTERSECTS	
2108 London Farm Dairy (Whse) 2111 Guizar Auto Co used cars 985-5121	
2136 London's Farm Dairy Inc 984-5111	
HARKER INTERSECTS	
11TH AV INTERSECTS	
2303 Wendy's Old Fashioned Hamburger	s
982-5101	
2308 Michael's Car Center used & rental	ls
982-0174	
2340 Blue Water Bridge	
ELMWOOD INTERDOTORIO	13
ELMWOOD INTERSECTS	
2401 Tulsa Gas Station 984-4150	
2402 Sunshine Food Store gro store	
2424 Blue Water Bridge Motel 985-5253 2432 Nurenberg Auto Co used cars 987-4	040
2445 Collins & Catlin Inc genl contrs	1040
984-4125	
2447 Collins & Catlin Inc stge	
CHURCH INTERSECTS	
2505 Murray-Zimmer Inc mechanical con	tr
985-9621	
Oldford Gene & Associates mfr rep	
985-4040	
Waterbeds By Wallaceburg Woodcra	aft
retail sls 984-2080	
Speedy Printing Centers 985-3800	
2509 Mc Donald's Hamburgers 987-3374	
2516 Cawood Auto Co 097 9090	
2516 Cawood Auto Co 987-3030 2539 Mathia Standard Same 985 4700	
2539 Mathis Standard Serv 985-4700	
2539 Mathis Standard Serv 985-4700 12TH AV INTERSECTS	
2539 Mathis Standard Serv 985-4700	

-

Source Polk's City Directory

PINE GROVE AVE 1985

	E GROVE AV—Contd
	Port Huron Total gas sta 985-9209
2626	Hardee's restr 982-5157
2636	Do Boy Donut Shop 985-6714
	VERVIEW INTERSECTS
2700	Grove The shopping cntr
	Hair Designers The beauty shop
	987-7774
	Port Huron Music Center Inc 984-5081
	Mc Leod & Hager Baseball Cards
	Detroit Edison (Customer Ofc) 987-3520
	Collection The women's clo 982-8111
	Prudential Life Insurance Co 985-7152
	Fountain's Custom Drapery Shop
	985-8035
	Vacant
	Grove Video The rental & sls video
	equip 984-3990
	So-Fro Fabrics Fabric Store 982-3191
	Radio Shack 984-3851
	French's Bakery 987-3253
	Randall's For Flowers & Gifts ret sls
	984-2631
0700	지금) 파 프 표정 중사
2703	Wilton's TV & Appliances Inc 982-9549
2709	Wilton's T V & Appliances addl sp
2717	People's Bank drive in services 984-1440
0700	Revco Discount Drugs 987-3663
2120	Revco Discount Drugs 987-3663
	Knit N' Needle craft supplies 987-5780
2741	Walsh's Party Store 982-0014
	16-A
~	
GA	RFIELD INTERSECTS
2830	Colonial Shopping Center
	Vollmer Pharmacies 984-1533
2836	Marengo Stan Appliances sls & serv
2000	
aanoo aa	982-6651
2838	Nicholas & David Hair Stylists 982-6662
2840	Tudhope Optical Co 982-0614
0040	Colonial Meat Shoppe 985-6582
6044	
0011	
	Anne L's women's clo 982-7112
	Anne L's women's clo 982-7112 Econ-O-Wash Inc coin operated
	Econ-O-Wash Inc coin operated
2846	Econ-O-Wash Inc coin operated 985-9141
2846	Econ-O-Wash Inc coin operated 985-9141 Blue Water Bible & Book Store
2846 2848	Econ-O-Wash Inc coin operated 985-9141 Blue Water Bible & Book Store 985-6817
2846 2848	Econ-O-Wash Inc coin operated 985-9141 Blue Water Bible & Book Store
2846 2848	Econ-O-Wash Inc coin operated 985-9141 Blue Water Bible & Book Store 985-6817
2846 2848 2850	Econ-O-Wash Inc coin operated 985-9141 Blue Water Bible & Book Store 985-6817 Huron Variety Store Inc Ben Franklin 982-9691
2846 2848 2850 2854	Econ-O-Wash Inc coin operated 985-9141 Blue Water Bible & Book Store 985-6817 Huron Variety Store Inc Ben Franklin 982-9691 Vacant
2846 2848 2850 2854 2856	Econ-O-Wash Inc coin operated 985-9141 Blue Water Bible & Book Store 985-6817 Huron Variety Store Inc Ben Franklin 982-9691 Vacant Alexander's Shell Service 985-6777
2846 2848 2850 2854 2856	Econ-O-Wash Inc coin operated 985-9141 Blue Water Bible & Book Store 985-6817 Huron Variety Store Inc Ben Franklin 982-9691 Vacant
2846 2848 2850 2854 2856 2858	Econ-O-Wash Inc coin operated 985-9141 Blue Water Bible & Book Store 985-6817 Huron Variety Store Inc Ben Franklin 982-9691 Vacant Alexander's Shell Service 985-6777 Allstate Insurance Co 982-9507
2846 2848 2850 2854 2856 2858 2866	Econ-O-Wash Inc coin operated 985-9141 Blue Water Bible & Book Store 985-6817 Huron Variety Store Inc Ben Franklin 982-9691 Vacant Alexander's Shell Service 985-6777 Allstate Insurance Co 982-9507 Neal's Audio-Videoland stereo 987-2940
2846 2848 2850 2854 2856 2858 2866 2868	Econ-O-Wash Inc coin operated 985-9141 Blue Water Bible & Book Store 985-6817 Huron Variety Store Inc Ben Franklin 982-9691 Vacant Alexander's Shell Service 985-6777 Allstate Insurance Co 982-9507 Neal's Audio-Videoland stereo 987-2940 Colonial Photo Barn 982-7577
2846 2848 2850 2854 2856 2858 2866 2868 2908	Econ-O-Wash Inc coin operated 985-9141 Blue Water Bible & Book Store 985-6817 Huron Variety Store Inc Ben Franklin 982-9691 Vacant Alexander's Shell Service 985-6777 Allstate Insurance Co 982-9507 Neal's Audio-Videoland stereo 987-2940 Colonial Photo Barn 982-7577 Colonial Motor Inn motel 984-1522
2846 2848 2850 2854 2856 2858 2866 2868 2908	Econ-O-Wash Inc coin operated 985-9141 Blue Water Bible & Book Store 985-6817 Huron Variety Store Inc Ben Franklin 982-9691 Vacant Alexander's Shell Service 985-6777 Allstate Insurance Co 982-9507 Neal's Audio-Videoland stereo 987-2940 Colonial Photo Barn 982-7577 Colonial Motor Inn motel 984-1522
2846 2848 2850 2854 2856 2858 2866 2868 2908 2910	Econ-O-Wash Inc coin operated 985-9141 Blue Water Bible & Book Store 985-6817 Huron Variety Store Inc Ben Franklin 982-9691 Vacant Alexander's Shell Service 985-6777 Allstate Insurance Co 982-9507 Neal's Audio-Videoland stereo 987-2940 Colonial Photo Barn 982-7577 Colonial Motor Inn motel 984-1522 Docks Family Restuarant The 984-1678
2846 2848 2850 2854 2856 2858 2866 2868 2908 2910 2914	Econ-O-Wash Inc coin operated 985-9141 Blue Water Bible & Book Store 985-6817 Huron Variety Store Inc Ben Franklin 982-9691 Vacant Alexander's Shell Service 985-6777 Allstate Insurance Co 982-9507 Neal's Audio-Videoland stereo 987-2940 Colonial Photo Barn 982-7577 Colonial Motor Inn motel 984-1522 Docks Family Restuarant The 984-1678 Moak Harry G Real Estate 985-9515
2846 2848 2850 2854 2856 2858 2866 2868 2908 2910 2914 2916	Econ-O-Wash Inc coin operated 985-9141 Blue Water Bible & Book Store 985-6817 Huron Variety Store Inc Ben Franklin 982-9691 Vacant Alexander's Shell Service 985-6777 Allstate Insurance Co 982-9507 Neal's Audio-Videoland stereo 987-2940 Colonial Photo Barn 982-7577 Colonial Photo Barn 982-7577 Colonial Motor Inn motel 984-1522 Docks Family Restuarant The 984-1678 Moak Harry G Real Estate 985-9515 Vacant
2846 2848 2850 2854 2856 2858 2866 2868 2908 2910 2914 2916	Econ-O-Wash Inc coin operated 985-9141 Blue Water Bible & Book Store 985-6817 Huron Variety Store Inc Ben Franklin 982-9691 Vacant Alexander's Shell Service 985-6777 Allstate Insurance Co 982-9507 Neal's Audio-Videoland stereo 987-2940 Colonial Photo Barn 982-7577 Colonial Photo Barn 982-7577 Colonial Motor Inn motel 984-1522 Docks Family Restuarant The 984-1678 Moak Harry G Real Estate 985-9515 Vacant
2846 2848 2850 2854 2856 2858 2866 2868 2908 2910 2914 2916	Econ-O-Wash Inc coin operated 985-9141 Blue Water Bible & Book Store 985-6817 Huron Variety Store Inc Ben Franklin 982-9691 Vacant Alexander's Shell Service 985-6777 Allstate Insurance Co 982-9507 Neal's Audio-Videoland stereo 987-2940 Colonial Photo Barn 982-7577 Colonial Photo Barn 982-7577 Colonial Motor Inn motel 984-1522 Docks Family Restuarant The 984-1678 Moak Harry G Real Estate 985-9515 Vacant First Optometry Eye Care Center
2846 2848 2850 2854 2856 2858 2866 2868 2908 2910 2914 2916	Econ-O-Wash Inc coin operated 985-9141 Blue Water Bible & Book Store 985-6817 Huron Variety Store Inc Ben Franklin 982-9691 Vacant Alexander's Shell Service 985-6777 Allstate Insurance Co 982-9507 Neal's Audio-Videoland stereo 987-2940 Colonial Photo Barn 982-7577 Colonial Photo Barn 982-7577 Colonial Motor Inn motel 984-1522 Docks Family Restuarant The 984-1678 Moak Harry G Real Estate 985-9515 Vacant First Optometry Eye Care Center 984-4465
2846 2848 2850 2854 2856 2858 2866 2868 2908 2910 2914 2916 2918	Econ-O-Wash Inc coin operated 985-9141 Blue Water Bible & Book Store 985-6817 Huron Variety Store Inc Ben Franklin 982-9691 Vacant Alexander's Shell Service 985-6777 Allstate Insurance Co 982-9507 Neal's Audio-Videoland stereo 987-2940 Colonial Photo Barn 982-7577 Colonial Photo Barn 982-7577 Colonial Motor Inn motel 984-1522 Docks Family Restuarant The 984-1678 Moak Harry G Real Estate 985-9515 Vacant First Optometry Eye Care Center 984-4465 Wyckoff Forrest C optom 984-4465
2846 2848 2850 2854 2856 2858 2866 2868 2908 2910 2914 2916 2918 2920	Econ-O-Wash Inc coin operated 985-9141 Blue Water Bible & Book Store 985-6817 Huron Variety Store Inc Ben Franklin 982-9691 Vacant Alexander's Shell Service 985-6777 Allstate Insurance Co 982-9507 Neal's Audio-Videoland stereo 987-2940 Colonial Photo Barn 982-7577 Colonial Motor Inn motel 984-1522 Docks Family Restuarant The 984-1678 Moak Harry G Real Estate 985-9515 Vacant First Optometry Eye Care Center 984-4465 Wyckoff Forrest C optom 984-4465 Lees David H dentist 987-6453
2846 2848 2850 2854 2856 2858 2866 2908 2910 2914 2916 2914 2918 2918	Econ-O-Wash Inc coin operated 985-9141 Blue Water Bible & Book Store 985-6817 Huron Variety Store Inc Ben Franklin 982-9691 Vacant Alexander's Shell Service 985-6777 Allstate Insurance Co 982-9507 Neal's Audio-Videoland stereo 987-2940 Colonial Photo Barn 982-7577 Colonial Motor Inn motel 984-1522 Docks Family Restuarant The 984-1678 Moak Harry G Real Estate 985-9515 Vacant First Optometry Eye Care Center 984-4465 Wyckoff Forrest C optom 984-4465 Lees David H dentist 987-6453 Hanchon John N dentist 982-9801
2846 2848 2850 2854 2856 2858 2866 2908 2910 2914 2916 2914 2918 2918	Econ-O-Wash Inc coin operated 985-9141 Blue Water Bible & Book Store 985-6817 Huron Variety Store Inc Ben Franklin 982-9691 Vacant Alexander's Shell Service 985-6777 Allstate Insurance Co 982-9507 Neal's Audio-Videoland stereo 987-2940 Colonial Photo Barn 982-7577 Colonial Motor Inn motel 984-1522 Docks Family Restuarant The 984-1678 Moak Harry G Real Estate 985-9515 Vacant First Optometry Eye Care Center 984-4465 Wyckoff Forrest C optom 984-4465 Lees David H dentist 987-6453 Hanchon John N dentist 982-9801
2846 2848 2850 2854 2856 2858 2866 2908 2910 2914 2916 2914 2918 2918	Econ-O-Wash Inc coin operated 985-9141 Blue Water Bible & Book Store 985-6817 Huron Variety Store Inc Ben Franklin 982-9691 Vacant Alexander's Shell Service 985-6777 Allstate Insurance Co 982-9507 Neal's Audio-Videoland stereo 987-2940 Colonial Photo Barn 982-7577 Colonial Motor Inn motel 984-1522 Docks Family Restuarant The 984-1678 Moak Harry G Real Estate 985-9515 Vacant First Optometry Eye Care Center 984-4465 Wyckoff Forrest C optom 984-4465 Lees David H dentist 987-6453 Hanchon John N dentist 982-9801 Bauer Geo A dentist 985-6884
2846 2848 2850 2854 2856 2858 2866 2908 2910 2914 2916 2914 2918 2918	Econ-O-Wash Inc coin operated 985-9141 Blue Water Bible & Book Store 985-6817 Huron Variety Store Inc Ben Franklin 982-9691 Vacant Alexander's Shell Service 985-6777 Allstate Insurance Co 982-9507 Neal's Audio-Videoland stereo 987-2940 Colonial Photo Barn 982-7577 Colonial Motor Inn motel 984-1522 Docks Family Restuarant The 984-1678 Moak Harry G Real Estate 985-9515 Vacant First Optometry Eye Care Center 984-4465 Wyckoff Forrest C optom 984-4465 Lees David H dentist 987-6453 Hanchon John N dentist 982-9801 Bauer Geo A dentist 985-6884 Lakeside Learning Cntr-North tutoring
2846 2848 2850 2854 2856 2858 2858 2858 2988 2910 2914 2916 2918 2920 2922 2922	Econ-O-Wash Inc coin operated 985-9141 Blue Water Bible & Book Store 985-6817 Huron Variety Store Inc Ben Franklin 982-9691 Vacant Alexander's Shell Service 985-6777 Allstate Insurance Co 982-9507 Neal's Audio-Videoland stereo 987-2940 Colonial Photo Barn 982-7577 Colonial Motor Inn motel 984-1522 Docks Family Restuarant The 984-1678 Moak Harry G Real Estate 985-9515 Vacant First Optometry Eye Care Center 984-4465 Wyckoff Forrest C optom 984-4465 Lees David H dentist 987-6453 Hanchon John N dentist 982-9801 Bauer Geo A dentist 985-6884 Lakeside Learning Cntr-North tutoring serv 982-5600
2846 2848 2850 2854 2856 2858 2858 2988 2910 2914 2916 2918 2920 2922 2922	Econ-O-Wash Inc coin operated 985-9141 Blue Water Bible & Book Store 985-6817 Huron Variety Store Inc Ben Franklin 982-9691 Vacant Alexander's Shell Service 985-6777 Allstate Insurance Co 982-9507 Neal's Audio-Videoland stereo 987-2940 Colonial Photo Barn 982-7577 Colonial Motor Inn motel 984-1522 Docks Family Restuarant The 984-1678 Moak Harry G Real Estate 985-9515 Vacant First Optometry Eye Care Center 984-4465 Wyckoff Forrest C optom 984-4465 Lees David H dentist 987-6453 Hanchon John N dentist 982-9801 Bauer Geo A dentist 985-6884 Lakeside Learning Cntr-North tutoring serv 982-5600
2846 2848 2850 2854 2856 2858 2858 2988 2910 2914 2916 2918 2920 2922 2922	Econ-O-Wash Inc coin operated 985-9141 Blue Water Bible & Book Store 985-6817 Huron Variety Store Inc Ben Franklin 982-9691 Vacant Alexander's Shell Service 985-6777 Allstate Insurance Co 982-9507 Neal's Audio-Videoland stereo 987-2940 Colonial Photo Barn 982-7577 Colonial Motor Inn motel 984-1522 Docks Family Restuarant The 984-1678 Moak Harry G Real Estate 985-9515 Vacant First Optometry Eye Care Center 984-4465 Wyckoff Forrest C optom 984-4465 Lees David H dentist 987-6453 Hanchon John N dentist 982-9801 Bauer Geo A dentist 985-6884 Lakeside Learning Chr-North tutoring serv 982-5600 North American Benefit Assoc ins
2846 2848 2850 2854 2856 2858 2858 2988 2910 2914 2916 2918 2920 2922 2922	Econ-O-Wash Inc coin operated 985-9141 Blue Water Bible & Book Store 985-6817 Huron Variety Store Inc Ben Franklin 982-9691 Vacant Alexander's Shell Service 985-6777 Allstate Insurance Co 982-9507 Neal's Audio-Videoland stereo 987-2940 Colonial Photo Barn 982-7577 Colonial Motor Inn motel 984-1522 Docks Family Restuarant The 984-1678 Moak Harry G Real Estate 985-9515 Vacant First Optometry Eye Care Center 984-4465 Wyckoff Forrest C optom 984-4465 Lees David H dentist 987-6453 Hanchon John N dentist 982-9801 Bauer Geo A dentist 985-6884 Lakeside Learning Cntr-North tutoring serv 982-5600 North American Benefit Assoc ins 984-5041
2846 2848 2850 2854 2856 2858 2866 2868 2908 2910 2914 2916 2918 2920 2922 2922	Econ-O-Wash Inc coin operated 985-9141 Blue Water Bible & Book Store 985-6817 Huron Variety Store Inc Ben Franklin 982-9691 Vacant Alexander's Shell Service 985-6777 Allstate Insurance Co 982-9507 Neal's Audio-Videoland stereo 987-2940 Colonial Photo Barn 982-7577 Colonial Motor Inn motel 984-1522 Docks Family Restuarant The 984-1678 Moak Harry G Real Estate 985-9515 Vacant First Optometry Eye Care Center 984-4465 Wyckoff Forrest C optom 984-4465 Lees David H dentist 987-6453 Hanchon John N dentist 982-9801 Bauer Geo A dentist 985-6884 Lakeside Learning Cntr-North tutoring serv 982-5600 North American Benefit Assoc ins 984-5041 Hydro-Aer home cleaning equip sls
2846 2848 2850 2854 2856 2858 2866 2868 2908 2910 2914 2916 2918 2920 2922 2924 2922	Econ-O-Wash Inc coin operated 985-9141 Blue Water Bible & Book Store 985-6817 Huron Variety Store Inc Ben Franklin 982-9691 Vacant Alexander's Shell Service 985-6777 Allstate Insurance Co 982-9507 Neal's Audio-Videoland stereo 987-2940 Colonial Photo Barn 982-7577 Colonial Motor Inn motel 984-1522 Docks Family Restuarant The 984-1678 Moak Harry G Real Estate 985-9515 Vacant First Optometry Eye Care Center 984-4465 Wyckoff Forrest C optom 984-4465 Lees David H dentist 987-6453 Hanchon John N dentist 982-9801 Bauer Geo A dentist 985-6884 Lakeside Learning Cntr-North tutoring serv 982-5600 North American Benefit Assoc ins 984-5041 Hydro-Aer home cleaning equip sls 982-0180
2846 2848 2850 2854 2856 2858 2866 2868 2908 2910 2914 2916 2918 2920 2922 2924 2922	Econ-O-Wash Inc coin operated 985-9141 Blue Water Bible & Book Store 985-6817 Huron Variety Store Inc Ben Franklin 982-9691 Vacant Alexander's Shell Service 985-6777 Allstate Insurance Co 982-9507 Neal's Audio-Videoland stereo 987-2940 Colonial Photo Barn 982-7577 Colonial Motor Inn motel 984-1522 Docks Family Restuarant The 984-1678 Moak Harry G Real Estate 985-9515 Vacant First Optometry Eye Care Center 984-4465 Wyckoff Forrest C optom 984-4465 Lees David H dentist 987-6453 Hanchon John N dentist 982-9801 Bauer Geo A dentist 985-6884 Lakeside Learning Cntr-North tutoring serv 982-5600 North American Benefit Assoc ins 984-5041 Hydro-Aer home cleaning equip sls 982-0180
2846 2848 2850 2854 2856 2858 2866 2908 2910 2914 2916 2918 2920 2922 2924 2928	Econ-O-Wash Inc coin operated 985-9141 Blue Water Bible & Book Store 985-6817 Huron Variety Store Inc Ben Franklin 982-9691 Vacant Alexander's Shell Service 985-6777 Allstate Insurance Co 982-9507 Neal's Audio-Videoland stereo 987-2940 Colonial Photo Barn 982-7577 Colonial Motor Inn motel 984-1522 Docks Family Restuarant The 984-1678 Moak Harry G Real Estate 985-9515 Vacant First Optometry Eye Care Center 984-4465 Wyckoff Forrest C optom 984-4465 Lees David H dentist 987-6453 Hanchon John N dentist 982-9801 Bauer Geo A dentist 985-6884 Lakeside Learning Cntr-North tutoring serv 982-5600 North American Benefit Assoc ins 984-5041 Hydro-Aer home cleaning equip sls 982-0180 Booth Thos H optom 985-5600
2846 2848 2850 2854 2856 2858 2866 2908 2910 2914 2916 2918 2920 2922 2924 2928	Econ-O-Wash Inc coin operated 985-9141 Blue Water Bible & Book Store 985-6817 Huron Variety Store Inc Ben Franklin 982-9691 Vacant Alexander's Shell Service 985-6777 Allstate Insurance Co 982-9507 Neal's Audio-Videoland stereo 987-2940 Colonial Photo Barn 982-7577 Colonial Motor Inn motel 984-1522 Docks Family Restuarant The 984-1678 Moak Harry G Real Estate 985-9515 Vacant First Optometry Eye Care Center 984-4465 Wyckoff Forrest C optom 984-4465 Lees David H dentist 987-6453 Hanchon John N dentist 982-9801 Bauer Geo A dentist 985-6884 Lakeside Learning Cntr-North tutoring serv 982-5600 North American Benefit Assoc ins 984-5041 Hydro-Aer home cleaning equip sls 982-0180 Booth Thos H optom 985-5600 Trans World Radio religious
2846 2848 2850 2854 2856 2858 2866 2908 2910 2914 2916 2918 2920 2922 2924 2928 2928	Econ-O-Wash Inc coin operated 985-9141 Blue Water Bible & Book Store 985-6817 Huron Variety Store Inc Ben Franklin 982-9691 Vacant Alexander's Shell Service 985-6777 Allstate Insurance Co 982-9507 Neal's Audio-Videoland stereo 987-2940 Colonial Photo Barn 982-7577 Colonial Motor Inn motel 984-1522 Docks Family Restuarant The 984-1678 Moak Harry G Real Estate 985-9515 Vacant First Optometry Eye Care Center 984-4465 Wyckoff Forrest C optom 984-4465 Lees David H dentist 987-6453 Hanchon John N dentist 982-9801 Bauer Geo A dentist 985-6884 Lakeside Learning Cntr-North tutoring serv 982-5600 North American Benefit Assoc ins 984-5041 Hydro-Aer home cleaning equip sls 982-0180 Booth Thos H optom 985-5600 Trans World Radio religious organization 982-8841
2846 2848 2850 2854 2856 2858 2866 2908 2910 2914 2916 2918 2920 2922 2924 2928 2928	Econ-O-Wash Inc coin operated 985-9141 Blue Water Bible & Book Store 985-6817 Huron Variety Store Inc Ben Franklin 982-9691 Vacant Alexander's Shell Service 985-6777 Allstate Insurance Co 982-9507 Neal's Audio-Videoland stereo 987-2940 Colonial Photo Barn 982-7577 Colonial Motor Inn motel 984-1522 Docks Family Restuarant The 984-1678 Moak Harry G Real Estate 985-9515 Vacant First Optometry Eye Care Center 984-4465 Wyckoff Forrest C optom 984-4465 Lees David H dentist 987-6453 Hanchon John N dentist 982-9801 Bauer Geo A dentist 985-6884 Lakeside Learning Cntr-North tutoring serv 982-5600 North American Benefit Assoc ins 984-5041 Hydro-Aer home cleaning equip sls 982-0180 Booth Thos H optom 985-5600 Trans World Radio religious

<u>Source</u> Polk's City Directory

11TH AVE 1980

G T W R R CROSSES	
WASHINGTON AV INTERSECTS	
SEDGWICK INTERSECTS	
1501 Devroy Myrtle L © 987-6531 1507 Stapleton Wayne D ©	
1515 Munroe Alan C © 985-6044	
1521 Dewitt Thos K @ 987-8641	
1523 De Witt Dennis © 982-5618	
1527 F D S Electric 985-6246	
Strickland Fredk D © 985-6246	
1533 Bright Marilyn J	
THOMAS INTERSECTS 1621 Meyers Henry L Moving & Storage	
982-0149	
Allied Van Lines Inc 982-0149	
Meyers Henry L @ 982-0149	
1633 Denman Charles L	
WHIPPLE INTERSECTS	
1703★Ureel Emil F ©	
1707 Tallant John P @ 985-7859	
1713★Rebitzke Paul L © 987-4992 1716 Daft Robt E ©	
1721 Norman Emma A Mrs YU2-2234	
1722 Reed Lynn C @ YU5-8708	
1733*Corp James A 982-3128	
MC PHERSON INTERSECTS	
1807 Ullrich Earl C @ YU2-0856	
1808 Carlson Wm ©	
1814★Peterson Warren F © 982-7695	
1815*Vizdos John 1821 Allison Seth 984-2850	
1821 Allison Seth 384-2850 1822 Hutchison Jineen 987-4027	
1825 Latterell James A @ 987-3849	
1831*Bejma Lawrence E 987-4090	
LYON INTERSECTS	
1906 Bair Major 987-4216	
1907 Glenn Judy B 987-7435	
1907½ Perley Marilyn 984-4080	
1913 Wheeliham Marcia 1916 Rose Steven R © 987-4569	
1922 No Return	
1925 Lewandowski Gerald J @ 987-8354	
1927 Fenner Irene Mrs VU5-6524	
1928 Mc Allister Wm H © 982-0506	
1929 Reed Robt R © YU2-9089	
1932 La Hart Edwin © 982-5672 SCOTT AV INTERSECTS	
2001 French R G Realty 984-4400	
French Roy G Associates arch 987-4848	
Construction Programming Inc 987-3116	
2016 Pop Shop Inc The bottlers 982-3722	
2022 Thompson Acoustical & Partition Inc	
(Whse) 984-1661	
2023 Hoffman Judith 2026 Davis Leonard E 985-6872	
2027 Sayer Chris © YU2-8812	
2033 Eagle Larry R 985-6460	
2033 ¹ / ₂ Bougner Michl 985-8996	
MANSFIELD INTERSECTS	
2103 Bailey Robt R 987-2486	
2107 O'Farrell John A ©	
2111 Dutton Lawrence E 987-7894	
2115 Rock Betty J 987-9811 2127 Clock Restaurant 982-4007	
PINE GROVE AV INTERSECTS	
HARKER INTERSECTS	
1	6
SCHUMAKER INTERSECTS	
2832 Dombroski Rose © 2833 Brown Marjorie L Mrs © 982-7855	
2000 DIOWII Marjone E Mis C 502-1000	

Source Polk's City Directory

11TH AVE 1980

11TH AV—Contd 2836 De Graw Doris E

982-9748 2837 Bennett G June @ 984-3679 2840 White Mary J Mrs @ 987-2133 2841 Root Wm L @ 982-0077 2844 Wynne Helen J Mrs @ 984-4957 2845 Nabozney Donald J @ 982-2092 2848 Smith Hazel A Mrs @ 982-1431 2849 Stokan Elton @ 982-2878 2852 Williams Chas L @ 982-9418 2853 Cline Wm C @ 982-6554 **ROBINSON INTERSECTS** 2903 Draveling Eliz M Mrs music tchr 985-8217 2904 Mc Crory Helen D Mrs @ 982-1318 2908 Marone Joseph C @ 985-6659 2913 Neumann Herman O @ YU2-5854 2914 Revnew Jean L Mrs @ 982-2411 2919 Mc Kay Jo Ann Mrs @ 982-0826 2920 Arnold Jesse R Jr @ 982-2649 2923 Calabro B J @ 982-1963 2926 Carlisle Allen T @ 982-1533 2927 Lawrence Harold S @ 984-4691 2928 Wellman Carleton S @ 982-6561 2932 Rossow Aug @ 982-2866 2933 Stephens Arth A @ 982-7434 PALMER CT INTERSECTS 3008 Ronan Eunice G

985-8691 3009 Sparr Gary J @ 985-8488 3012 Cluney Wm C @ 987-5474 3013*Piatt Patricia E Mrs 985-4819 3016 No Return 3017 Jameyfield Gladys G @ 985-8227 3021 Vories Dorothy R @ 982-5426 3022 Setter Bessie L @ 3027 Wessel Danl J @ 987-2725 3028 Johnson D Jean 982-4710 BALLENTINE INTERSECTS

Target Street Cross Street ✓

-

<u>Source</u> Polk's City Directory

ELMWOOD ST 1980

ELMWOOD ST-Contd
1009 Day Ira © 987-8657
1010*Smith Mary 985-9702
10104 Depuie Greg 987-4950
1021 Jacobs Ronald C @ 987-3385
1024 La Fave Joseph R © 985-8730
1027 * Nead Robt C 987-2752 1031 Hoag Kenneth A ⊚ 987-4686
STONE INTERSECTS
1110 Jackson Randy C
1111 Anthony Leo J © 984-4206
1115 Fredendall Donald R @ 982-9195
1117 Knowles Party Store 982-5552
1125 Keeley Francis
1125½ Schattler Warren D 985-6938
ELK ENDS 1205+Gutierrez Monica 982-5525
*Cryrzk Jeanne 987-5773
1209 Stevens Robt W @ 982-8389
1213 Parrish Orville J @ 982-2577
1219 Lindberg Clara A Mrs @ 984-4698
1225 Warren Joseph Mrs © 982-6454
POPLAR ENDS
1301*Knisley Nellie M Mrs @ 982-0070
1305 Gross Joseph J @ 982-7482
1309 Nechita Shirley H Mrs 982-8646
10TH AV INTERSECTS 1410 State Hwy Dept 984-3131
U S Customs (Sub Office) 985-9541
U S Immigration & Naturalization Serv
982-0493
Myers F W & Co Inc (Br) custom hse
brokers 985-8138
Neal Wm R Inc custom hse brokers
987-2300
Towers C J & Sons Customhouse
Brokers 987-2300 1433 Gersten Ernestine R Mrs © 984-1670
1433 Gersten Ernestine R Mits © 504-1070 1501 Schrikel Lila Mrs © 984-1222
1507 Wheelihan Cecelia M Mrs © 982-5916
1509 Krampien Lorimer © 982-2037
PINE GROVE AV INTERSECTS
17
M 146 BYPASS INTERSECTS
1904★Smyrl Geo B © 982-4984 1909 Rowe David H ©
1909 Rowe David H @ 1917 Harmon Gary @ 982-6190
1920 Vacant
1921 Pressprich Arno E © 985-5039
1922 O'Dell Karen 984-5483
1924 Langolf Wayne R © 982-0710
16TH AV BEGINS
2002 Sharette Mildred J Mrs © 985-9782
2003 Gordon Richd L @ 982-4236
2007 Koppel Mark J © 987-2098 2008 Relken Marion E Mrs © 984-3956
2012 Johnston Wm B @ 982-3815
2012 Johnston win D C con concerne
2018 Ross Philip L @ 985-7795
2021 Palmer Barbara Mrs @ 982-0251
2028 Haas Max I @ 984-1640
2031*Rowley W
17TH AV INTERSECTS
2101★Hudson Dellis W ◎ 987-8036
2102 Chartier F M [©] 982-6604 2103 Krauss Floyd L [©] 982-1896
2103 Krauss Floyd L © 362-1656 2104*Little Hazel M © 982-1852
2128 No Return
18TH AV INTERSECTS
2205 Jerry Thos C © 985-8296

<u>Source</u> Polk's City Directory

HANCOCK ST 1980

MAPLE INTERSECTS
905 Vacant No Return
*Morehouse Suzzanne K 987-5053
913*Smith Brian 984-5871
915 Ashford Anita R 919 No Return
921*Mc Intyre Mark D 985-7384
WALNUT INTERSECTS
1012 Durance Randall V © 987-3430 1015 Osborne John H © YU2-7478
1013 Osborne John H @ 102-7478 1018 Vacant
1019 Tarzwell Earl W 982-1283
1023 Gutzman Walter C © 985-5090
STONE INTERSECTS 1102 No Return
1104 No Return
1115 Martin Donald @ 987-5296
1116*Myron Michl 984-5730 1116½*Ploeger Jack Jr 985-6516
1119 Conquergood Harold H @ 982-4985
1120 No Return
No Return 1123 Scriver Ronald H ©
1123 Server Rohald H @ 1124 Young Margt F Mrs @ 982-7459
1201 Mc Farlane Eug W © 985-6462
1202 Bryce Richd N © 982-9933
1206 Irwin Timothy J © 985-8694 1207 Gagne John W © 984-3561
1211 Jackson Rosalie A Mrs @ 984-4884
1212 Hamilton Robt T ©
1215 Apartments 1 No Return
2 No Return
3 No Return
4 Vacant
1216 Mc Leod Neil J © YU2-7138 1221 Pickard Jean B Mrs ©
12211/2 Mc Leod John T 982-3144
1222 Mc Mahon Ray A © 982-5273
1301 Tunningly Geo B © 984-4328 1304 Serve-All Washing Machine Service
repr 984-1491
Fredendall Lawrence D © 982-4601
1307 Butzin Harvey J © 985-5365 1311 Perry Excavating Co contrs 982-5955
Perry Patricia A Mrs © 987-8950
1314 Howard Michl F © 982-8161
1319 Loxton Richd L © 984-5209 1320 Jones Louis E © 982-8493
10TH AV INTERSECTS
1417 Gross Marvin W @ 987-4558
1420 Vining Robt E @ 982-6524
1429 Fretenborough Harry © 1506 Collins Sidney C © 984-4680
1506 Collins Sidney C © 984-4680 1508 Thomas John W © 985-6004
1511 Rathje Steph @ 982-5761
1522 Cesefske Robt L © 987-9269 1524 Kilbourne John 987-3782
1525 Smith Arthur Funeral Home north
chapel 987-2024
1527 Citizens Fed Sav & Loan Assn Of Port Huron (Br) 985-5181
1528 Cawoods (Car Lot)
12TH AV INTERSECTS
PINE GROVE AV INTERSECTS
1710 Can-Am Export Store 1719 Vacant
1720 Inn At The Bridge 984-2661
Bowl At The Bridge bowling 984-1335
14TH AV INTERSECTS

Source Polk's City Directory

HANCOCK ST 1980

HANCOCK ST-Contd 17 M 146 BYPASS INTERSECTS **15TH AV INTERSECTS** 1905 Hillaker Richd D @ 982-2817 1919 Bulgriem Saml G @ 987-5091 **16TH AV INTERSECTS** 2007 Friedland Leo A @ 982-3075 2014 Tebeau Helen Mrs 985-5768 2017 Mc Allister Wm H Jr @ 985-5946 2020 Atkinson Ruth Mrs @ 982-7585 **17TH AV INTERSECTS** 2107 Dennison Keith L @ 984-2350 2108 Catanzaro Dan V © 2112 Wood Addie Mrs @ 985-5400 2114 Yarger Lynn E @ 982-7848 2115 Thrower Martin E @ YU2-8448 **18TH AV INTERSECTS** 2203 Reid John C 982-1491 2204 Basney Larry D 987-6872 2208 Taylor Wm O 2210 See Russell K 19TH AV INTERSECTS 2304 Sun Seekers The gro 985-5942 2305 No Return 2308 Meddaugh Ruth L Mrs © 984-3935 2311★Zink Kenneth W 2314 Robb Herbert T @ 982-7983 20TH AV INTERSECTS 2404 Shereda Francis P © 2405 Smith Eliz G @ 987-8574 2416 Fowler Donald R @ 985-6202 2417 * Mosure Stewart G 987-9702 2421 Wurmlinger Neil 987-7640 2422 King Carl W @ 982-9962 21ST AV INTERSECTS 2503 King Ivan I @ 982-2334 2504 Wilcox Chas @ 982-9971 2508 Bateman Gerald E @ 985-8949 2511 Mc Auley Cecil R @ 984-4636 2520 Tenniswood Charles R

984-2798 22D AV INTERSECTS 2602 Sheldon Nancy L Mrs 982-0888 2612 Vacant 2614 Sharette Roscoe M @ YU2-7681 2615 Crull Howard D School 985-9505 2616 Rumenapp Sueann Mrs RIVERSIDE DR INTERSECTS 2713 Bosrai Habil S @ 982-4597 2716 Kott Charles R @ 985-6322 WOODSTOCK DR INTERSECTS 12

6947026.5 Page: A102

2

-

<u>Source</u> Polk's City Directory

PINE GROVE AVE 1980

	_
1723 Smith Charles A O	
1727 Block H & R Inc 982-3011	
1737 Thomson Fred © YU4-4023 MC PHERSON INTERSECTS	
1806 George's Barber Shop 982-3419	
Dwight's Quality Auto Sales 982-0050	
1806½ Wright Emma Mrs 982-2170	
1808 Lewis & Wagner accts 984-5079	
1810 Rutkowsi Ted Real Estate 984-1531	
1814*O'Neil Evelyn M 982-5159 1814½ Grimes Linda B 987-6771	
1819 Collins Engineering Co surveyors	
985-8925	
Bragg Francis	
1824 United Rent-All-Tool Rentals 985-7195	
POPLAR INTERSECTS	
1825 Ohio Company The investments	
982-8341 Artistic Barber & Beauty Supply	
984-1921	
1830 Miller Reid W Real Estate 987-4242	
1831 E R A Larry & Associates Inc real est	
987-8686	
1834 State Farm Insurance Co 984-1537	
1834½ *Merrill David E 982-4660	
1837 Open Pantry food mart 982-2466 LYON INTERSECTS	
1912 Clark Super 100 YU5-9297	
1918 Myers F W & Co Inc broker 985-8138	
1922 Port Huron Education Assn org-	
business 987-8772	
1924 St Clair County Education Assoc	
987-8668	
1926 Vacant Sec Of State (License Plates & Titles	
Div) (Br) 984-4164	
1928 Blue Water Catholic Federal Credit Un	
984-2691	
1932 Landlord Services 982-5199	
1933 Kinney's Shoes 985-9328	
1934 Gestetner Corporation 982-5041 1936 Dairy Inn 987-8195	
10TH AV INTERSECTS	
SCOTT AV INTERSECTS	
2003 Adams Stewart & Son Plumbing &	
Heating 982-0706	
2014 Self-Serve Shell Serv 985-3840	
2015*Sommerville James R 987-9731	
2023 Auto Truck Leasing Inc 985-8135 2032 Klettner Harold L dentist YU2-4474	
2032 Schroeder Ryan L dentist 987-5930	
2036 Klettner Ann 987-2269	
2037 One Hour Martinizing Inc clo clns	
984-1090	
MANSFIELD INTERSECTS	
2111 Guizar Auto Co used cars 985-5121	
2108 Sunoco Service 2136 London's Farm Dairy Inc 984-5111	
HARKER INTERSECTS	
11TH AV INTERSECTS	
2303 Wendy's Old Fashioned Hamburgers	
982-5101	
2308 Pete's Marathon Service Center	
985-5189 2314 Can Am Customs Bonded Warehouse	Co
2314 Can Am Customs Bonded Warehouse liquors 987-7676	00
2340 Blue Water Bridge 984-3131	
and have there with a second	
	13
ELMWOOD INTERSECTS	
2401 Tulsa Station No 6 gas sta 985-6508	

<u>Source</u> Polk's City Directory

PINE GROVE AVE 1980

PINE GROVE AV-Contd
2402 Pete's Car Care gas sta 985-5189
2424 Blue Water Bridge Motel 985-5253
2432 Nurenberg Auto Co used cars 987-4040
2445 Collins & Catlin Inc genl contrs
984-4125
2447 Collins & Martinek (Stge)
2451 Boat House The sls & serv 982-3500
CHURCH INTERSECTS
2505 State Vocational Rehabilitation Serv
982-8571
Murray-Zimmer Co sht mtl contr
985-9621
2509 Mc Donald's Hamburgers 987-3374
2516 Cawood Auto Co 987-3030
2539 Drouillard's Standard Serv gas sta
985-9139
12TH AV INTERSECTS
HANCOCK INTERSECTS
2610 Fill-Em-Fast gas station 985-6971
2621 Port Huron Total-Cosgrove Oil Co
985-6141
2626 Burger-Chef 982-5157
2636 Do Boy Donut Shop 985-6714
RIVERVIEW INTERSECTS
2700 Grove The shopping cntr
Hair Designers The 987-7774
Port Huron Music Center 984-5081
Detroit Edison (Appl Serv & Acct
Inquiries) 982-0111
Collection The woman's clo 982-8111
Prudential Life Insurance Co 985-7152
Town & Country Realty Of Port Huron
Inc 987-4600
Carr John V & Son Inc custom hse
brokers 987-4444
Randall's For Flowers & Gifts 984-2631
2703 Wilton's TV & Appliances Inc 982-9549
2720 Arnold's Drug & Discount Center
987-3663
2731 Little Italy Restaurant & Tavern
987-3888
2741 Walsh's Party Store gro 982-0014
16
GARFIELD INTERSECTS
2830 Colonial Shopping Center
Vollmer-Watson Pharmacies 984-1533
2834 C I T Financial Services YU5-9576
2836 Marengo Stan Appliances YU2-6651
2838 Nicholas & David Hair Stylists beauty
shop 982-6662
2840 American Handicrafts art & craft sup
982-7334
2842 Colonial Meat Shoppe 985-6582
2844 Anne L's women's clo YU2-7112
2846 Econ-O-Wash Inc coin operated
2848 Blue Water Bible & Book Store
985-6817
2850 Ben Franklin Store YU2-9691
2000 Den Franklin Store 102-9091
2854 One Upon A Time children's clo
984-4500
2856 White Ken Shell Service
2858 Allstate Insurance Co 982-9507
2866 Neal's Audioland stereo 987-2940
2868 Andreae Viking Sewing Center Inc
987-4730
2908 Johnson's Howard Motor Lodge motel
984-1522
2910 Johnson's Howard Restaurant 984-1678
2914 Moak Harry G Real Estate 985-9515

Source Polk's City Directory

11TH AVE 1975

1001 Stapleton Wayne D @ 1515 Munroe Alan C @ 985-6044 1521 Deverell Marguerite F Mrs @ YU5-7609 1523 De Witt Dennis © 982-5618 1527 Strickland Fred D @ 985-6246 1533 Bright Marilyn J THOMAS INTERSECTS 1621 Meyers Henry L Moving & Storage 982-0149 Allied Van Lines Inc 982-0149 Meyers Henry L @ 982-0149 1633 Denman Charles L WHIPPLE INTERSECTS 1703 Miron Audrey J Mrs © 987-4296 1707*Taulant John P 985-7859 1713 Nichols Gilbert C © 982-5768 1716 Daft Robt E O 1721 Norman Emma A Mrs O YU2-2234 Gray Robt F 1722 Reed Lynn C @ YU5-8708 1733 Dickson Robt L 982-6266 MC PHERSON INTERSECTS 1807 Ullrich Earl C @ YU2-0856 1808 Carlson Sandra Mrs © 985-5351 1814 Peterson Warren F @ 982-7695 1815 Wood Addie A Mrs © YU5-5400 1821 Allison Seth 984-2850 1822*Stevenson Warren C 984-1865 1825 Latterell James A @ 987-3849 1831 Bejma Lawrence E @ 987-4090 LYON INTERSECTS 1906 Morley Archie J © 982-6643 1907 Silk Patricia Mrs 1913★Visga Sylvester E 985-6544 1916 Szelog John R
VU2-1814 1922*Langford Jerome B 987-3389 1925 Bruen Marta C Mrs O YU2-0281 1927 Fenner Russell E @ YU5-6524 1928 Mc Allister Wm H @ 982-0506 1929 Reed Robt R @ YU2-9089 1932 La Hart Edwin @ 982-5672 SCOTT AV INTERSECTS 2001 French Roy G Associates Inc arch 987-4848 2016 Pop Shop Inc The bottlers 982-3722 2021 Bills Brad R @ 984-1425 2022 Thompson Acoustical & Partition Inc (Whse) 984-1661 2026 Davis Leonard E 985-6872 2027 Sayer Chris @ YU2-8812 2033 Glover Barbara J 982-0270 MANSFIELD INTERSECTS 2103*Smith James 987-3398 2107 O'Farrell John A © 2111 Perez John L 987-3983 2115 Sargent Mary Y Mrs @ 987-4640 2127 Clock Restaurant 982-4007 PINE GROVE AV INTERSECTS HARKER INTERSECTS GTW RR CROSSES WASHINGTON AV INTERSECTS 16

SCHUMAKER INTERSECTS 2832 Lucas Nicholas F © 987-5876 2833 Brown Marjorie L Mrs © YU2-7855

6947026.5 Page: A105

Cross Street

Source Polk's City Directory

11TH AVE 1975

11TH AV-Contd 2836 De Graw Doris E @ YU2-9748 2837 Bennett Goldie J © 984-3679 2840 White Mary J Mrs © 984-2824 2841 Root Wm L @ YU2-0077 2844 Wynne Helen J Mrs © 984-4957 2845 Nabozney Donald J © 982-2092 2848 Smith Hazel A Mrs O YU2-1431 2849 Stokan Elton © YU2-2878 2852 Parent John E @ 985-6377 2853 Cline Wm C @ YU2-6554 **ROBINSON INTERSECTS** 2903 Draveling Eliz M Mrs music tchr © 985-8217 2904 Mc Crory Francis H
VU2-1318 2907 Crampton Cath @ 982-5236 2908 Marone Joseph C
VU5-6659 2913 Neumann Herman O O YU2-5854 2914 Revnew Jean L Mrs © 982-4111 2919 Mc Kay Jo Ann Mrs © 982-0826 2920 Arnold Jesse R Jr © 982-2649 2923 Calabro Virgil L © 982-1963 2926 Carlisle Allen T
VU2-1533 2927 Lawrence Harold S
VU4-4691 2928 Wellman Carleton S © 982-6561 2932 Rossow Aug @ YU2-2866 2933 Stephens Arth A © YU2-7434 PALMER CT INTERSECTS 3008 Ronan Eunice G Mrs © 985-8691 3009 Susalla Elda M © 982-6228 3012 Cluney Wm C @ 982-9684 3013 Mc Kenzie Irene Mrs @ 985-5716 3016 Paulson James R 982-5926 3017 Jameyfield Gladys G © 985-8227 3021 Vories Dorothy R
VU2-5426 3022 Setter Bessie L © 3027 Gavin Danl T © 984-2182 3028 Holstein Winifred C

982-5662 BALLENTINE INTERSECTS

Target Street Cross Street _ ✓

-

<u>Source</u> Polk's City Directory

ELMWOOD ST 1975

ELMWOOD ST-Contd
MAPLE INTERSECTS
909*Freeman Rose M Mrs 982-0380
910 Drouillard Leo F @ 982-7141
912 Ballentine Kath E Mrs @ YU2-2389
913 Rood Audrey G VU2-1679
919 Hayner Glenn © YU24585
WALNUT INTERSECTS 1009 Crampton Joseph E © YU2-5370
1014★Mc Donald David L © 982-1358
1021 Jacobs Ronald C @ 987-3385
1024★La Fave Joseph R ◎
1027*Catanzaro Leo J 987-3466
1031 Cameron Percy D @ YU2-6109
STONE INTERSECTS
1110*La Vere Sharon S 984-4462
1111 Anthony Leo J © 984-4206
1115 Fredendall Donald R VU2-9195
1117 Knowles Party Store 982-5552 1125 Schattler Warren D © 985-6938
1125 Schattler Warren D @ 565-6556 1125½ Keeley Jack M
ELK ENDS
1205*Pionk Lynn M
*Tallmadge Richd D 985-2721
1209 Stevens Robt W @ YU2-6185
1213 Parrish Orville J VU2-2577
1219 Lindberg Clara A Mrs © YU4-4698
1225 Warren Joseph Jr © YU2-6454
POPLAR ENDS
1301 Knisley Nellie M Mrs © YU2-0070
1305 Gross Joseph J @ YU2-7482
1309 Moore Danl E 987-2869
10TH AV INTERSECTS
1410 State Hwy Dept 984-3131 U S Customs (Sub Office) YU5-9541
U S Immigration & Naturalization Serv
YU2-0493
Carr John V & Son Inc custom hse
brokers 987-4444
Myers F W & Co Inc (Br) custom hse
brokers 982-2742
Neal Wm R Inc custom hse brokers
987-2300
Towers C J & Sons Customhouse
Brokers 987-2300
1429 Rolfe Richd L Rev © 982-0360 1433 Gersten Keith E © YU4-1670
1501 Schrikel Wm F © YU4-1070
1507 Wheelihan Cecelia M Mrs YU2-5916
1509 Krampien Lorimer © YU2-2037
PINE GROVE AV INTERSECTS
17
M 146 BYPASS INTERSECTS
1904 Gray Roderick D @ 987-2723
1909 Rowe David H @
1917 Vacant
1920*Clark Thos J @ 987-3587
1921 Pressprich Arno E @ 985-5039
1922*Tomlinson Dave L 987-4451 1924*Smith Donald A 985-5879
1924 Smith Donald A 965-5679
2002 Sharette Mildred J Mrs © 985-9782
2003 Gordon Richd L © 982-4236
2007*Donahey Ron R
2008 Relken Loren J @ 982-9075
2012 Johnston Wm B © 982-3815
2017 Vacant
2018 Ross Philip L @ 985-7795
2021 * Palmer Eddy © 982-0251
2028 Haas Max I @ 984-1640

6947026.5 Page: A107

Cross Street

Source Polk's City Directory

ELMWOOD ST 1975

2031 Rawley Wm P @ 985-9793 **17TH AV INTERSECTS** 2101 Reeves Harold P Jr 985-9806 2102 Smith Linda A @ 987-2680 2103*Krauss Floyd L @ 982-1896 2104 Collingwood David A @ 987-4760 2128 Gallagher Henry O **18TH AV INTERSECTS** 2205 Jerry Thos C @ 985-8296 2213 Goss Clarence D Jr @ 985-6656 2219 White Jeffrey W @ 985-8428 2224 Gordon Lewis E
VU2-3190 2230 Merriman Ruth E Mrs
VU2-9112 **19TH AV BEGINS** 2305 Mechan Fred C bldg contr

984-2103 2306 Tait Marvin E @ YU2-9600 2311 Farley Charles A @ 984-1093 2316 Kittle Wm H O 2317 Russell Gerald L @ 982-6312 2318 Jackson Wm J @ 984-3533 2321 Morrison Sandy Mrs 2322★Tayler Geo J ◎ **20TH AV BEGINS** 2403 Peruski Royce R Mrs @ 982-9472 2406 Guitar Leo J @ 982-5071 2412 Valente Joseph F @ 982-1972 2413 Tapin James © 987-2226 2417 Hale Robt J @ 985-6455 2423 Collier Diane S Mrs **21ST AV BEGINS RIVERSIDE DR ENDS**

Cross Street

<u>Source</u>

Polk's City Directory

HANCOCK ST 1975

HANCOCK ST-Contd 1018 Harvey Edw S O 1019 Vacant 1023 Gutzman Walter C @ 985-5090 STONE INTERSECTS 1102*Vos Nancy J 982-2106 1104 Vacant 1115 Martin Donald S @ 987-4478 1116 Collins Russell C @ 982-7322 11161/2 * Mc Farlane Shawn 982-1043 1119 Vacant 1120 Kelly Wm J 987-4870 ★Whipple Peter F 1123*Tomas Pamala Mrs 11231/2 * Rook Virginia Mrs 1124 Young Margt F Mrs @ 982-7459 1201 Mc Farlane Eug W @ YU5-6462 1202 Bryce N Richd @ 982-9933 1206*Irwin Timothy T @ 985-8694 1207 Gagne John W @ 984-3561 1211 Jackson Leonard E @ 984-4884 1212 Sargent Robert E @ YU2-8743 1215 Apartments 1*Gustin Dennis P 984-3959 2 No Return 3*Walker Charles R 4*Renno Gary L 1216 Mc Leod Neil J @ YU2-7138 1221 Pickard Jean B Mrs 987-3216 12211/2 Mc Leod Donald P 1222 Mc Mahon Ray A @ 982-5273 1301 Tunningly Geo B © 984-4328 1304 Fredendall Lawrence D © YU2-4601 1307 Butzin Harvey J @ YU5-5365 1311 Perry Excavating Co contrs 982-5955 Perry Rex E @ 982-5955 1314*Howard Michl F @ 984-5316 1319 Loxton's Home Improvement Loxton Richd L @ 984-5209 1320 Jones Louis E © 982-8493 10TH AV INTERSECTS 1417 Gross Marvin W @ YU2-4889 1420 Vining Robt E @ 982-6524 1429 Fretenborough Harry © 982-3160 1506 Collins Sidney C © YU4-4680 1508 Thomas John W @ 985-6004 1511 Rathje Steph 1521 Under Constn 1522 Gilmartin Eunice Mrs
VU2-0307 1524 No Return 1525 Smith Arth Funeral Homes-North Chapel 987-2024 1527 Citizens Fed Sav & Loan Assn Of Port Huron (Br) 985-5181 1528 Vacant C&O RY CROSSES 12TH AV INTERSECTS PINE GROVE AV INTERSECTS 1700 Port Huron Towing auto repr 982-9537 1710 Can-Am Export Store 985-6901 1719 Koehn's Ed Texaco 985-9388 1720 Holiday Inn Of Port Huron 984-2661 Port Huron Lanes bowling 984-1335 **14TH AV INTERSECTS** 17 M 146 BYPASS INTERSECTS **15TH AV INTERSECTS**

1905 Hillaker Richd D @ 982-2817

16TH AV INTERSECTS

1919*Spadafore Joseph F @ 982-4030

2007 Rich Leslie K @ 984-1842 2014*Darling G A 2017 Yeates Gwendolyn B Mrs

984-2809 2020 Atkinson Ruth Mrs @ 982-7585 **17TH AV INTERSECTS** 2108 Mitchell Tom A 987-5256 2112 Vacant 2114 Yarger Lynn E @ 982-7848 2115 Thrower Martin E
VU2-8448 **18TH AV INTERSECTS** 2203 Fletcher Martha Mrs © 985-8712 2204 Molstead Margt @ 982-9226 2208*Renshaw David @ 987-3445 2210 See Russell K @ **19TH AV INTERSECTS** 2304 Lorraine's Party Store gro 985-5942 ★Barber Lorraine F Mrs © 985-5942 2305*Hurren Gerald 982-3795 2308 Meddaugh Ruth L Mrs @ 984-3935 2311 Johnson David F @ 987-2092 2314 Robb Herbert T @ 982-7983 20TH AV INTERSECTS 2404 Shereda Francis P @ 987-3433 2405 Lambert Shirley Mrs @ 987-2574 2416 Warren Ronald J @ YU2-0608 2417 Smith Gerald R @ 982-9206 2421 Tucker Frances E Mrs @ 982-4308 2422 King Carl W © 982-9962 21ST AV INTERSECTS 2503 King Ivan I @ 982-2334 2504 Gillette Robt B @ YU2-6811 2508 Bateman Gerald E © 985-8949 2511 Mc Auley Cecil R @ 984-4636 2520 Tenniswood Charles R @ 984-2798 22D AV INTERSECTS 2602 Conquergood Timothy M @ 2614 Sharette Roscoe M © YU2-7681 2615 Crull Howard D School 985-9505 2616 Wilson Debbie Mrs RIVERSIDE DR INTERSECTS 2713 Zgieb Donald J © 2716 Kott Charles R © 985-6322 WOODSTOCK DR INTERSECTS

HARKER ST -FROM 2140 ST CLAIR WEST

ZIP CODE 48060 901*Derrick Judy @ 984-3464 WILLOW INTERSECTS STONE INTERSECTS 1113*Eisenhart Linda J Mrs 987-5269 1114 Bush Alger L @ 984-4035 1114¹/₂ * Boden Anita 1118 Burge James H @ 902-0777 1119 Howard Kenneth © YU2-1570 ELK INTERSECTS 1209*Show Helen 984-3491 1214 Harvill Michl J 987-5281 1219 Harris Jack E 982-0429 POPLAR INTERSECTS 1303 Howard Clifford R @ YU2-0465 1304 Eastman Warren P @ 985-7950 13041/2 Lacey George Jr 987-5448 1308 Horbes Ronald J @ 984-3625 1309 Dingwell Edw © 1311 Wolfe Clarence L @ 1312 Johnson Mary E Mrs @ 984-2336

1316 Dibbell Frank J © YU2-0490

12

PINE GROVE AVE 1975

the second s
PROSPECT PL ENDS
WILLOW INTERSECTS
1414 Schulte Edmund E optom 982-3507 1418*Kehn Harvey T 982-2958
1418 Kenn harvey 1 562-2556 1421 Wittliff Insurance Agency Inc 982-9503
1421½ Wittliff John S III 985-6827
1422★Weston Gary T
1423 Super Submarine Station Inc restr
984-1511
1425 Gestetner Corp ofc machs 982-5041
Zimmer N L Inc bldg contrs 984-3411
1427 Saint Clair Photo coml photog 985-9626 1427 ¹ / ₂ Vacant
1430 Faulkner Music Center music tchrs
YU2-8814
★Faulkner Alex R ◎ YU2-8814
1434★Heym J E 982-4037
Robinson Hazelbelle Mrs 982-2856
1436*Schumann Cheryl
1441 Krenke R H & Son Floor Covering 982-9589
SEDGWICK INTERSECTS
1520 Martin Oil Service Station 985-9155
1524 Ann's Power Hamburger restr 985-9131
1530 Vacant
1535 Palms Krystal Bar & Restaurant tavern
YU5-9838
1535½ Vacant
1537 Vacant C&O RY CROSSES
THOMAS INTERSECTS
STONE INTERSECTS
1605 Sherwin-Williams Co 984-1561
1615 Pine Grove Cleaners YU5-6182
1620 Michigan National Bank (Br) 985-5320
1621 Moe's Tavern
1623 Max's Barber Shop 1623½ ★ Stark Caroll 985-5583
1625 Equitable Life Assurance Society Of The
U S 984-3856
1627 Northland Shoe Center
16271/2 Spadafore Mary A Mrs @ 985-5779
1629 Vacant
1629½ Vacant
1631 J & S Dairy Bar YU5-9183
1631½ Vacant 1635 Vacant
GTW RR CROSSES
diw in onobas
12
WHIPPLE INTERSECTS
ELK BEGINS
1703 Kirby Co Of Port Huron vacuum clns 987-2202
1703½ Vacant
1707 Rowell Theo F chiro 385-9492
1711 Schoor Charles Post No 796 (V F W)
982-0572
1721 Olivera Juan E phys 987-5252
1723 Smith Charles A © 982-9303
1727 Block H & R Inc income tax consultant 982-3011
1737 Thomson Fred © YU4-4023
THE THOMAS THE CASE

-

Cross Street ✓

Source

Polk's City Directory

PINE GROVE AVE 1975

PINE GROVE AV—Contd MC PHERSON INTERSECTS
1806 George's Barber Shop 982-3419
Shevnock Don Auto Sales 987-4149 1806½★Kline Charles E YU4-3990
1808 Rehabilitation Action Program 984-5087
Alcohol Court Referral & Education
Programs 982-9517
1810 Vacant 1814 * Mosure Chester T 984-2197
1819 Collins Engineering Co surveyors
985-8925
Bragg Francis
1824 United Rent-All-Tool Rentals 985-7195 POPLAR INTERSECTS
1825 Ohio Company investments 982-8341
Boucher Barber & Beauty Supply
984-1921
1830 Miller Reid W Real Estate 987-4242 1834 State Farm Insurance Co 984-1537
LYON INTERSECTS
1912 White's Ken Clark Super 100 VII5 0907
1918 Hubbell Ned S & Associates Inc pub
relations 984-5181 1920 Blue Water Catholic Federal Credit
Union 984-2691
1924 State Farm Insurance Co 982-0495
1926 Porrett & Moss accts 982-7400
Herber Bob Band Booking Agency 985-7637
Baird Craig Real Estate 984-3801
1932 Schroeder Rvan L dentist 987-5930
1933 Kinney's Shoes 985-9320
1936 Dairy Inn 984-3802 10TH AV INTERSECTS
SCOTT AV INTERSECTS
2003 Adams Stewart & Son Plumbing &
Heating 982-0706
2014 Drouillard's Harv Shell Service 985-9120 2015 Dorward Anna © 985-5989
2023 Vacant
2032 Klettner Harold L dentist YU2-4474
2036 Easton Fred F
2037 One Hour Martinizing Inc clo clns 984-1090
MANSFIELD INTERSECTS
2107 Guizar Auto Co used cars 985-5121
2108 Doug's Sunoco Service 985-9429
2136 London's Farm Dairy Inc 984-5111 HARKER INTERSECTS
11TH AV INTERSECTS
2201 Mama Mia's Pizzeria 984-1559
2307 Tuff Kote Dinal rust proofing & mufflers 985-6522
2308 Pete's Marathon Service Center
985-8619
2314 Can Am Customs Bonded Warehouse Co
liquors 985-6901 2329 Dino Joe's Rentals trailer renting
982-1161
2340 Blue Water Bridge 984-3131
ELMWOOD INTERSECTS 13
2401 Tulsa Oil Corp gas sta YU5-9101
2402 Nichol's Union Seventy Six Service
YU5-9286
2421 Thompson Dale E 2424 Blue Water Bridge Motel YU5-5253
2432 Nurenberg Auto Co used cars 987-4040

2445 Collins & Catlin Inc genl contrs
984-4125
2447 Collins & Catlin (Stge) CHURCH INTERSECTS
2505 Murray-Zimmer Co sht mtl contr
985-9621
2509 Mc Donald's Hamburgers 987-3374 2516 Cawood Auto Co 987-3030
Cawood Auto Co used cars 987-3030
2539 Koppel's Chuck Standard Service
YU5-9139 12TH AV INTERSECTS
HANCOCK INTERSECTS
2610 Autotronic Systems (Huston Teres)
2621 Total Leonard Inc fuel oil 982-7838
Leonard Service Station (Total Leonard Inc) 985-9209
2626 Burger-Chef YU2-5157
2636 Do Boy Donut Shop 985-6714 RIVERVIEW INTERSECTS
2703 Wilton's TV & Appliances Inc 982-9549
2/10 Super X Drug Stores 984-5056
2720 Kroger Co 984-4806
2731 Chicken Joy restr 987-3888 2741 Walsh's Party Store gro YU2-0014
GARFIELD INTERSECTS 16
2830 Colonial Shopping Center
Vollmer-Watson Pharmacies Inc
984-1533 2834 C I T Financial Services YU5-9576
2836 Marengo Stan Appliances YU2-6651
2838 Nicholas & David beauty shop 982-6662
2842 Colonial Meat Shoppe 985-6582 2844 Anne L's women's clo YU2-7112
2846 Econ-O-Wash Inc YU5-9141
2848 Blue Water Bible & Book Store
985-6817 2850 Ben Franklin Store YU2-9691
2854 Arguette's Paint & Paper 982,0909
2856 Star Shell Serv 985-7700
2858 Allstate Insurance Co 982-9507 2866 Neal's Audioland stereo 987-3887
*Clous Chervl
2908 Howard Johnson's Motor Lodge motel
YU4-1522 2910 Howard Johnson Restaurant YU4-1678
2914 Moak Harry G Real Est 985-9515
2916 Truske J Thos orthodontist 984-1586
2918 Wyckoff Forrest C optom 984-4465 2920 Northwestern Mutual Life Insurance Co
987-3242
Sunderman H Wesley osteo 984-5101
2922 Hanchon John N Jr dentist 982-9801 2924 Bauer Geo A dentist 985-6884
Gillhooley Ralph M dentist 984-4760
2928 Stewart Beauvais & Whipple c p a 984-3829
2930 Booth Thos H optom 985-5600
Sparling-Elliott & Associates 982-0161
2932 Odgers Richd E dentist 982-2000 2934 Blue Water Travel Agcy (Addn Sp)
2936 Blue Water Travel Inc 987-2600
2940 Sax's 25th Salon De Coiffure beauty
shop 984-5400 BRANDYWINE BEGINS
KENNELWORTH ENDS
3019 Graziadei Louis A © YU5-8485
3027 Doelle Phillip @ 985-6290

3033 Storey Gladys H Mrs @ 984-5415

11TH AVE 1970

11TH AV
11TH AV-Contd
1317 Penno Frank © 984-2206
1321 Moss Aug C @ YU5-8865
1324 Krenke June J Mrs © 985-5240
1326 Artman Norman J YU2-6893
1327 Koob Kenneth C 982-7303
WASHINGTON AV INTERSECTS
1411 Allen Eldora J Mrs © YU2-7946
1418 Wardle Edw A @ 987-2684
1420 Johnson Ray L © YU2-5578
GTW RR CROSSES
12
SEDGWICK INTERSECTS
1507 Stapleton Wayne D © YU2-0827
1515 Munroe Alan C 985-6044
1521 Deverell Marguerite F Mrs © YU5-7609
1523 De Witt Dennis 982-5618
1527 Strickland Fred D © 985-6246
1533 Bright Robt L 982-4632
THOMAS INTERSECTS C & O RY CROSSES
1621 Meyers Henry L Moving &
Storage 982-0149 Allied Van Lines 982-0149
Meyers Henry L © 982-0149
1633 Denman Charles L 982-5883
WHIPPLE INTERSECTS
1703 House Kenelm L © YU2-2722
1707 Chambers Geo W © YU4-4971
1713 Nichols Gilbert C 982-5768
1716 Young Edmund J 985-7817
1721 Norman Emma A Mrs © YU2-2234
Gray Robt F
1722 Reed Lynn C © YU5-8708 1733 Zavitz Jay J © 985-8859
MC PHERSON INTERSECTS
1807 Ullrich Earl C @ YU2-0856
1808 Morrison Ted L @ 982-9926
1814 Peterson Warren F © 982-7695
1815 Wood Russell W ◎ YU5-5400
1821 Allison Seth © 984-2850
1822 Lincoln Roberta M Mrs © YU2-8186

1825 Detroit Free Press Agency newspaper agencies 982-6332 Glenn Levi F
VU2-6955 1831 Best David L @ 984-3953 LYON INTERSECTS 1906 Morley Archie J 982-6643 1907 Vacant 1913 Wheelihan James J O 982-2665 1916 Szelog John R © YU2-1814 1922 Hoffman Frank H @ YU4-4095 1925 Bruen Marta C Mrs @ YU2-0281 1927 Fenner Russell E O YU5-6524 1928 Mc Allister Wm H @ 982-0506 1929 Reed Robt R @ YU2-9089 1932 Vacant SCOTT AV INTERSECTS 2016 Kern Bottling Works 982-3722 Pop Shop The bottlers 2021 Hoffman Robt T @ YU2-4492 2022 Thompson Plastering Co (Whse) 984-1661 2026 Davis Leonard E 985-6872 2027 Sayer Chris @ YU2-8812 2033 Wilks Mae R @ YU2-2177 MANSFIELD INTERSECTS 2103 Nuss Walter J @ YU2-8965 2107 Hipple Wm L 982-1458 2111 Perez John L 985-8737 2115 Sargent Mary Y Mrs O YU2-2833 2127 Vacant PINE GROVE AV INTERSECTS HARKER INTERSECTS GTW RR CROSSES WASHINGTON AV INTERSECTS 16 SCHUMAKER INTERSECTS 2832 Nicholas Lucas F O 2833 Brown Marjorie L Mrs O YU2-7855 2836 De Graw Doris E O YU2-9748 2837 Bennett G June © 984-3679 2840 White Mary J Mrs O 984-2824 2841 Root Wm L © YU2-0077 2844 Price Bill @ 982-0590

6947026.5 Page: A112

-

<u>Source</u> Polk's City Directory

11TH AVE 1970

11TH AV-Contd
2848 Smith Cecil @ YU2-1431
2849 Stokan Elton © YU2-2878
2852 Parent John @ 985-6377
2853 Cline Wm C @ YU2-6554
ROBINSON INTERSECTS
2903 Draveling Eliz M Mrs
music tchr © 985-8217
2904 Mc Crory Francis H @
YU2-1318
2907 Crampton Cath @ 982-5236
2908 Marone Joseph C 🔘
YU5-6659
2913 Neumann Herman O ©
YU2-5854
2914 Revnew Jean L Mrs @
982-4111
2919 Mc Kay Jo Ann Mrs © 982-0826
2920 Arnold Jesse R Jr ©
982-2649
2923 Calabro Virgil L O
982-1963
2926 Carlisle Allen T O
YU2-1533
2927 Lawrence Harold S
YU4-4691
2928 Wellman Carleton S
982-6561
2932 Rossow Aug @ YU2-2866
2933 Stephens Arth A @
YU2-7434
PALMER CT INTERSECTS
3008 Ronan Eunice G Mrs 💿
985-8691
3009 Vacant
3012 Cluney Wm C O
3013 Mc Kenzie Irene Mrs 🔘
985-5716
3016 Richards Hazel I Mrs nurse
© 982-2265
3017 Jameyfield Gladys G 🔘
985-8229
3021 Vories Dorothy R 🔘
YU2-5426
3027 Way Richd G @ 985-5581
3028 Holstein Winifred C O
982-5662



Cross Street

ELMWOOD ST 1970

17

ELMWOOD ST-Contd 1225 Warren Joseph Jr O YU2-6454 POPLAR ENDS 1301 Knisley Nellie M Mrs @ YU2-0070 1305 Gross Joseph J @ YU2-7482 1309 Frame Burton L 982-5571 **10TH AV INTERSECTS** 1410 State Hwy Dept 984-3131 U S Customs (Sub Office) YU5-9541 U S Department Agrl Research Serv (Animal Quar Br) YU5-6536 **US Immigration &** Naturalization Serv YU2-0493 Carr John V & Son Inc custom hse brokers 985-9509 Myers F W & Co Inc (Br) custom hse brokers 982-2742 Neal W R Inc custom hse brokers 985-9516 1429 Andrews Marion E Rev 982-0360 1433 Gersten Keith E O YU4-1670 1501 Schrikel Wm F O YU4-1222 1507 Wheelihan Cecilia M Mrs YU2-5916
 1509 Krampien Lorimer © YU2-2037 PINE GROVE AV INTERSECTS M 146 BYPASS INTERSECTS 1909 Rowe David H @ 1917 Lester Wm A @ 984-1321 1921 Pressprich Arno E @ 985-5039 1922 Hodge John G 982-5573

- **16TH AV BEGINS** 2002 Sharette Mildred J Mrs 985-9782 2003 Gordon Richd L 982-4236 2007 No Return 2008 Relken Loren J © 982-9075 2012 Johnston Wm B O 982-3815 2017 Whitelaw Byron E O YU2-6802
- 2018 Ross Philip L @ 985-7795 2021 No Return
- 2028 Haas Max I © 984-1640

2031 Rawley Wm P @ 985-9793 **17TH AV INTERSECTS** 2101 Vacant 2102 Maxwell Richd E @ 2103 Jacobs Donald E @ 2104 Lee Saml C @ 982-2150 2128 Gallaghe: Henry @ **18TH AV INTERSECTS** 2205 Jerry Thos C @ 985-8296 2213 Goss Clare D Jr O 985-6656 2219 White Ray J @ 985-8428 2224 Gordon Lewis E @ YU2-3190 2230 Merriman Ruth E Mrs O YU2-9112 **19TH AV BEGINS** 2305 Mechan Fred C bldg contr 984-2103
 984-2103
 2306 Tait Marvin E
VU2-9600 2311 Lynn Marion Mrs O 984-1093 2316 Kittle Wm H @ 984-2013 2317 Vacant 2318 Lohr Basil 984-3533 2321 Relken Charles P O 982-8177 2322 Mc Cleary Francis J 984-4322 20TH AV BEGINS 2406 Guitar Leo J @ 982-5071 2412 Walker Geo W @ 984-3257 21ST AV BEGINS RIVERSIDE DR ENDS

ERIE ST -FROM 7TH STREET BRIDGE NORTH TO THOMAS, 3 WEST OF HURON AV

ZIP CODE 48060 235 Port Huron Junior College Art Center 985-6960 323 Saint Clair County **Community** College 984-3881 Michigan State University intern program office 984-2882 MC MORRAN BLVD INTERSECTS 403 Mackenzie Clara Library & Science Building ANDREW MURPHY AV INTERSECTS 503 Arnold Donald BARD INTERSECTS 603 Dowd Brothers gas sta 985-8692

HANCOCK ST 1970

HANCOCK ST-Contd 1511 Burgett Orren A Jr 💿 982-5224 1521 Kennedy Bertha P Mrs O YU4-4082 Davison Fred Mrs Hess Earl 1525 Wynkoop Chellas L @ YU4-1643 1602 Gilmartin Eunice Mrs O YU2-0307 1608 Gordon Mary B Mrs © YU5-7641 1619 No Return 1622 Sopha Clara Mrs © YU2-3276 C&O RY CROSSES 12TH AV INTERSECTS PINE GROVE AV INTERSECTS 1700 Port Huron Towing auto repr 982-9537 1719 Koehn's Ed Texaco 985-9388 1720 Holiday Inn Of Port Huron 984-2661 Port Huron Lanes bowling 984-1335 14TH AV INTERSECTS 17 M 146 BYPASS INTERSECTS 15TH AV INTERSECTS 1905 Hillaker Richd D @ 982-2817 1919 Burge Benj F @ YU5-8354 **16TH AV INTERSECTS** 2007 Rich Leslie K @ 984-1842 2014 Schlitts Wm P Rev O 984-2995 2017 Yeates Gwen B Mrs O 2020 Atkinson Ruth Mrs O 982-7585 17TH AV INTERSECTS 2108 Kiteley Phillip T 987-2564 2112 Lavere Simeon J © 982-3870 2114 Yarger Lynn E © 984-4348 2115 Thrower Martin E © YU2-8448 **18TH AV INTERSECTS** 2203 Macklem Russell I O 982-2607 2204 Ogden Clarence G @ 985-8818 2208 Karl James L @ 982-6431 2210 See Russell K @ 19TH AV INTERSECTS 2304 Gorham's Market gro YU5-5942 Gorham Robt L @ 985-5942 2308 Meddaugh Ruth L Mrs @ 984-3935 2311 Johnson David F 987-2092 2314 Robb Herbert T 🔘 982-7983 20TH AV INTERSECTS 2404 Lathrop Benedict F @ 984-5327 2405 Hill James L © 984-1890 2416 Warren Ronald J O YU2-0608 2417 Mit G 2421 Tucker Frank W © 982-4308 2422 King Carl W @ 982-9962 21ST AV INTERSECTS 2503 Hillis Chester I © 984-5416 2504 Gillette Robt B @ YU2-6811 2508 Bateman Gerald E @ YU5-8949 2511 Mc Auley Cecil R @ YU4-4636 2520 Tenniswood Charles R @ 984-2798 22D AV INTERSECTS 2602 Hirsch Ernest Jr O 2614 Sharette Roscoe M @ YU2-7681 2615 Crull Howard D School 985-9505 2616 Andrews Robt M @ 984-3986 RIVERSIDE DR INTERSECTS 2713 Zgieb Donald J © 2716 Aymen A Arth © 982-6420 WOODSTOCK DR INTERSECTS 12 HARKER ST -FROM 2140 ST CLAIR WEST **ZIP CODE 48060** 901 Derrick Franklin 984-3464 904 Murdock Ronald 906 Kilbourne Marie Mrs 982-9198 WILLOW INTERSECTS STONE INTERSECTS 1113 No Return 1114 No Return 1114¹/₂ Bush Donald C 984-3562 1118 Burge James H trucking © 1119 Howard Kenneth © YU2-1570 ELK INTERSECTS 1209 Avotte Garry M O 982-0405 1214 Vacant

-

<u>Source</u> Polk's City Directory

PINE GROVE AVE 1970

1721 Valentine-Thomas &
Associates Inc consulting
eng 984-2659
Valentine Thos R
1723 Smith Charles A @ 982-9303
1727 H & R Block Inc income
tax consultant 982-3011
1737 Thomson Fred © YU4-4023
MC PHERSON INTERSECTS
1806 George & Dave's Barber
Shop 982-3419
Saint Mary's Port Huron
Fed Credit Union 982-7961
1808 Robbins & Marcozzi Inc ins
987-3500
1810 Hall Joy Mrs
1814 Stevens Diana Mrs
1819 Collins Engineering Co
surveyors 985-8925
Bragg Francis 1824 United Rent-All-Tool
Rentals 985-7195
POPLAR INTERSECTS
1825 Smith John L Jr
Rear Edson Mary Jo 982-5007
LYON INTERSECTS
1912 White's Ken Clark Super
100 gas sta YU5-9297
1918 Hubbell Ned S &
Associates Inc pub
relations 984-5181
1920 Vacant
1926 Baird Craig K Real Estate Agency
State Farm Insurance
982-0495
1936 Sargent's Dairy Queen
982-8066
10TH AV INTERSECTS
SCOTT AV INTERSECTS
2003 Adams Stewart Plumbing &
Heating 982-0706
2014 Harn Drouillard Shell
Service 985-9120
2015 Dorward Ray L ⊚ YU2-3223
2023 Skinner Auto Co used cars
2025 Skinner Auto Co used cars 984-2657
2030 Easton Fred F 982-0254
2032 Klettner Harold L dentist
YU2-4474
2036 Przyakoski Julius

-

PINE GROVE AVE 1970

	GROVE AV-Contd	2710	Superx Drug Stores 984-5056
2037	One Hour Martinizing Inc	9790	Kroger Co
344	clo clns 984-1090 NSFIELD INTERSECTS		Boom-Boom Drive-In re
		2/01	982-1123
2107	Guizar Auto Co used cars	9741	Party Store The gro
0100	984-1561	2141	YU2-0014
2108	Doug's Sunoco Service 985-9429		102-0014
2136	London's Farm Dairy Inc		
	984-5111	GA	RFIELD INTERSECTS
HA	RKER INTERSECTS	2830	Colonial Shopping Cen
	TH AV INTERSECTS		Barnet Prescription Dr
	D F E Corp liquors		Stores Inc 984-1533
	984-5059	2834	Universal Cit Credit C
2307	Vacant		YU5-9576
	Russ' Marathon Service	2836	Marengo Stan Applian
	Center 982-6503		YU2-6651
2314	Can Am Customs Bonded	2838	Nicholas & David beau
	Warehouse Co liquors	00.40	shop YU2-6662
	985-6901	2840	French's Pastry Shopp
2327	Vacant	0040	(Br) YU2-9196
2329	Vacant	2842	Colonial Meat Shoppe 985-6582
2340	Blue Water Bridge 984-3131	0044	Anne L's women's clo
		2044	YU2-7112
	13	9846	Econ-O-Wash Inc
	MWOOD INTERSECTS	2040	YU5-9141
2401	Tulsa Oil Corp gas sta	2848	Park Lane Cleaners
	YU5-9101	2010	YU2-5144
2402	Nichol's Union Seventy Six	2850	Ben Franklin Store
	Serv YU5-9286		YU2-9691
2424	Blue Water Bridge Motel	2854	Montgomery Ward &
	YU5-5253 Stoica Florien © YU5-5253		(Catalog Store) 985-71
9499	Nurenberg Auto Co used	2856	Dimon Vic Shell Servi
2402	cars 982-8553		YU5-5991
2445	Collins & Catlin Inc genl	2908	Howard Johnson Moto Lodge YU4-1522
	contrs 984-4125	9010	Howard Johnson
2447	Collins & Catlin (Stge)	2510	Restaurant YU4-1678
CH	IURCH INTERSECTS	2916	Truske J Thos orthode
2505	Murray & Zimmer sht mtl	2010	984-1586
	contr 985-9621	1.000	Moak Harry G real es
	Vacant		985-8300
2516	Cawood Auto Co used cars		Sparling Walter Realt
	YU5-7159		982-0161
2539	Koppel's Chuck Standard	2918	Wyckoff Forrest C opt
10	Service YU5-9139		984-4465
	TH AV INTERSECTS	2920	Hislop David M C phy
	ANCOCK INTERSECTS Falk Andy & Son Inc used		984-5557
2010	cars YU5-6197		Relken Richd C phys 984-5557
2621	Kitchin Oil Co fuel oil	2022	Strode Wm Lee Real
2021	982-7838	2022	984-2638
	Kitchin's Serv Sta 985-9451		Anderson Lyall D Rea
2626	Burger-Chef restr		Estate 982-2431
	YU2-5157		Hanchon John N dent
2636	Do Boy Donut Shop		982-9801
	985-6714	2924	Bauer Geo A dentist
	VERVIEW INTERSECTS		985-6884
2703	Wilton's TV & Appliances		Gillhooley Ralph M de
	982-9540		984-4760

16

estr

nter Drug Co nces auty

- pe Inc

- Co 7135 vice
- tor
- 8
- dontist estate lty
- otom
- hys
- Estate eal ntist
- dentist

-

2836 DE GRAW DORIS E . YU2-9748

Cross Street \checkmark

Source Polk's City Directory

1966

	11TH AVE	a)
11TH A	VCONTD	283
1822 L	INCOLN ROBERTA M	204
	MRS • YU2-8186 LENN LEVI F •	284
	YU2-6955	284
1831 V	ACANT	284
	IN INTERSECTS	284
	982-4583	
1907 V	ACANT	284
1913 F	AMSEY JAMES K JR .	284
1916 5	ZELOG JOHN R .	
	YU 2-1814	285
	OFFMAN FRANK H	285
	BRUEN MARTA C MRS .	
	YU 2-0281	
	ENNER RUSSELL E	290
	YU5-6524	290
	982-0506	-
	REED ROBT R .	290
	YU 2-9089 BRACKENBURY JERRY	290
1952 0	982-3609	
	TT AV INTERSECTS	291
	ERN BOTTLING WORKS	291
	OFFMAN ROBT T	
	YU2-4492	291
	THOMPSON PLASTERING	292
	ACANT	
	SAYER CHRIS .	292
	YU2-8812 VILKS MAE R @	292
2033 1	YU 2-2177	
M AI	SFIELD INTERSECTS	292
2103 1	NUSS WALTER J .	-
2107 1	YU2-8965 HIPPLE WM L 982-1458	
2111 6	PEREZ JOHN L	
2115 9	SARGENT WALTER E	292
2127	YU 2-2833 VACANT	293
	NE GROVE AV	
	INTERSECTS	293
	RKER INTERSECTS	
	SHINGTON AV	300
	INTERSECTS	300
	16	301
	HUMAKER INTERSECTS	
2832 .	JONES CHARLES C .	301
2833	YU 2-0065 BROWN MARJORIE L MRS	301
	• YU2-7855	
2076	DE CEAM DODIE E A	301

-	
2837	HURLEY RONALD G
0488	982-5438 WHITE MARY J MRS •
2040	984-2824
	RODT WM L @ YU2-0077
2844	RYCKMAN NEVA E MRS .
	YJ 2-0590
2845	KILBOURN GARY L . YU 2-3747
2848	SMITH CECIL .
	YU 2-1431
2849	STOKAN ELTON .
2052	YU2-2878 ARNOLD JESSE R JR
2052	982-2649
2853	CLINE WM C .
	YU 2-6554
	OBINSON INTERSECTS
2903	RICHARDS THOS L 982-9303
2904	MC CRORY FRANCIS H .
	YU 2-1318
2907	SMITH ARTH J .
	985-5569 MARONE JOSEPH C •
2900	YU 5-6659
2913	NEUMANN HERMAN O
	YU 2-5854
2914	HANCOCK EDWIN C
2019	YU4-1283 MC KAY JO ANN MRS .
	\$82-0826
2920	DEMERAU CHARLES E
	YU 5-6406
2923	MC LEOD DARWIN D 982-8659
2926	CARLISLE ALLEN T .
	YU 2-1533
2927	LAWRENCE CO THE
	PICTURE FRAMES YU4-4691
	LAWRENCE HAROLD S .
	YJ 4-4691
2928	WELLMAN CARLETON S • 982-6561
29.32	ROSSOW AUG
	YU 2-2866
2933	STEPHENS ARTH A .
	YU 2-7434
	ALMER CT INTERSECTS NOFFS ARLENE MRS
5000	982-5979
	VAC ANT
3012	CLUNEY WM C .
301 3	YU2-0898 MC KENZIE IRENE MRS
3013	• 985-5716
3016	RICHARDS HAZEL I MRS
	• 982-2265
3017	JANEYFIELD GLADYS G • YU5-8227
	• 105-0221

6947026.5 Page: A118



Cross Street

-

Source Polk's City Directory

ON E .

ALL J @

H E MRS

AN R MRS UDWIG .

OYD A .

LLOYD R

STREET THOMAS. AV

GAS STA

NIOR CENTER

ELMWOOD ST 1966

	the second se
ELMWOOD STCONTD	2008 RELKEN LOREN J .
1219 LINDBERG CLARA A MRS	982-9075
e YU4-4698	2012 JOHNSTON WM B @
1225 WARREN JOSEPH JR • YU2-6454	982-3815 2017 WHITELAW BYRON E
	YU2-6802
1301 KNISLY NELLIE M MRS	2018 SMITH DAVID L
• YU2-0070	982-3297
1305 GROSS JOSEPH J .	2021 ELLIOTT JAMES L
YU2-7482	982-1806 2028 HAAS MAX I @
1309 MECHAN FRED C .	2020 HAAS MAX I • 984-1640
984-2103 10TH AV INTERSECTS	2031 RAWLEY WM P .
1410 STATE HWY DEPT	985-9793
984-3131	17TH AV INTERSECTS
U S CUSTOMS (SUB	2101 HUDSON MARSHALL J
OFFICE) YU5-9541	YU2-4007
U S DEPARTMENT AGRL	2102 MAXWELL RICHD E 982-8272
RESEARCH SERV	2103 JACOBS DONALD E
(ANIMAL QUAR BR) YU5-6536	982-7674
U S IMMIGRATION &	2128 GALLAGHER HENRY .
NATURALIZATION SERV	
YU2-0493	2205 JERRY THOS C .
CARR JOHN V & SON	YU5-8296
INC CUSTOM HSE	2213 GOSS CLARE JR • 985-6656
BROKERS YU5-9509	2219 WHITE RAY J .
MYERS F W & CO INC (BR) CUSTOM HSE	985-8428
BROKERS 982-2742	2224 GORDON LEWIS E .
NEAL W R INC CUSTOM	YU2-3190
HSE BROKERS	2230 MERRIMAN RUTH E M
YU5-9516	• YU2-9112
1421 MASON R A REV	19TH AV BEGINS 2306 TAIT MARVIN E •
982-0360	YU2-9600
1425 FREE METHODIST CHURCH	2311 LYNN MARION MRS
1429 MOORE MAUDE MRS	984-9013
YU2-6255	2316 KITTLE WM H .
1433 GERSTEN KEITH E	984-2013
YU4-1670	2317 MONZO SHELLIAN R YU2-9074
1501 SCHRIKEL WM F	2318 CENDROWSKI LUDWIG
YU4-1222 1507 WHEELIHAN CECILIA M	982-7780
MRS @ YU2-5916	2321 STURDEVAN FLOYD A
1509 KRAMPIEN LORIMER .	YU2-3623
YU2-2037	2322 WAHL RUSSELL R
PINE GROVE AV	YU2-8108
INTERSECTS	20TH AV BEGINS 2406 GUITAR GED J @
1605 NO RETURN	982-5071
17	2412 MC ALLISTER LLOYD
	9 84-2429
INTERSECTS	
1909 ROWE DAVID H .	RIVERSIDE DR ENDS
1917 LESTER WM A @	
984-1321	
1921 PRESSPRICH ARNO E • 985-5039	ERIE ST -FROM 7TH STRE
1922 BLANCHARD ROBT H	BRIDGE NORTH TO THOM
YU7-3691	3 WEST OF HURON AV
2002 SHARETTE ELMER D .	ZIP CODE 48060
985-9782	224 VARTY MERLE J GAS YU5-9405
2003 GORDON RICHD L	235 PORT HURON JUNIOR
982-4236 2007 MC CLEARY DONALD J •	COLLEGE ART CENTE
985-6721	985-6960
310000 - 57277-572	the second se

6947026.5 Page: A119

1

-

Source Polk's City Directory

HANCOCK ST 1966

1307 BUTZIN HARVEY J .
YUS-5365 1311 CARPA PATRICIA A MRS
982-5955
1314 SCRIVER RONALD H 985-9093
1319 STONE R GENE
984-2297 1320 JONES LOUIS E •
982-8493
10TH AV INTERSECTS 1417 GROSS MARVIN W •
YU2-4889
1420 SPARR DARLYNN 982-4806
1429 KARL LED C .
YU2-4018 1506 COLLINS SIDNEY C •
YU4-4680 1508 THOMAS JOHN W •
985-6004
1511 SIZEMORE MARGT MRS . YU2-5351
1521 KENNEDY BERTHA P MRS
● YU4-4082 1525 WYNKOOP CHELLAS L ●
YU4-1643
1602 GILMARTIN EUNICE MRS
1608 GORDON MARY B MRS .
YU5-7641 1619 COLLINGE BASIL R •
985-7553
1622 SOPHA CLARA MRS • YU2-3276
1626 SMITH JAMES O
1628 SPARLING REAL ESTATE 982-0161
CEO RY CROSSES
PINE GROVE AV
1700 PORT HURON TOWING
AUTO REPR 982-9537
1720 PORT HURON MOTOR INN
984-2661
17
M 146 BYPASS
INTERSECTS
1905 HILLAKER RICHD D .
982-2817 1919 BURGE BENJ F •
YU5-8354
1922 VACANT 16TH AV INTERSECTS
2007 INGRAM ERVIN O
2014 SCHLITT WM P REV • 984-2995
2017 YEATES GWEN B MRS .
2020 MC LARTY ROBT G . YU5-8414
17TH AV INTERSECTS 2108 MC CALLUM SHIRLEY J
2108 MC CALLUM SHIRLET J MRS
and the second

-

Source Polk's City Directory

HANCOCK ST 1966

HANC	OCK STCONTD
	MC CARTY ROBT & SON
	HSE MOVERS YU2-6465
	MC CARTY G ROBT .
	YU2-6465
2115	THROWER MARTIN E
	YU2-8448
18	TH AV INTERSECTS
	MACKLEM NELSON J .
•	982-2607
2204	CRIEBS JOHN L
	982-6865
2208	MILUTIN DANNY G .
2210	SEE RUSSELL K .
19	TH AV INTERSECTS
2304	MARIE'S MARKET GRO
	YU5-5942
2308	THORNTON CLIFFORD L
	• 982-6713
2311	DE LAND KENNETH R
	YU5-7605
2314	ROBB HERBERT T .
	982-7983
20	TH AV INTERSECTS
	PRIEM BRIGHTON M .
	987-3901
24.05	HILL JAMES L .
2403	984-1890
2416	WARREN RONALD J .
2410	YU2-0608
24.21	NO RETURN
	KING CARL . 982-9962
	ST AV INTERSECTS
	HILLIS CHESTER I .
	GILLETTE ROBT B .
2304	YU2-6811
25.08	BATEMAN GERALD E
2300	YU5-8949
2511	MC AULEY CECIL R .
2311	YU4-4636
2520	TENNISWOOD CHARLES R
2320	• 984-2798
22	D AV INTERSECTS
	HIRSCH ERNEST JR
2002	YU2-0212
2614	SHARETTE ROSCOE M .
2014	YU2-7681
2615	CRULL HOWARD D
2015	SCHOOL 985-9505
2616	ANDREWS ROBT M
2010	
-	YU4-4539
R	IVERSIDE DR
	INTERSECTS
	ZGIEB DONALD J
2716	AYMEN A ARTH .
	YU2-6420
w	DEDSTOCK DR
	INTERSECTS
200 200	

Cross Street ✓

Source Polk's City Directory

PINE GROVE AVE 1966

PINE GROVE AV--COND 1621 GENE'S TAVERN 1623 MAX'S BARBER SHOP 1623% VACANT 1625 RUNK WM R FL COVERING 985-5027 1627 VACANT 1627% SPADAFORE MARY A MRS 0 1629 SPADAFORE PAUL J SHOE REPR 1629% SPADAFORE PAUL J 1631 J & S DAIRY BAR YU5-9183 --- GTW RR CROSSES 1635 TRIANGLE SUPPLY CO PLMB SUPS 982-8575 12 ---ELK INTERSECTS --- WHIPPLE INTERSECTS 1703 FLOOD LORNE APPLIANCE VACUUM YU2-4511 1707 VACANT 1711 MAC DONALD & MARCZAN HDW 982-1565 1713% FORT GRATIOT LODGE NO 374 (FEAM) MYSTIC CHAPTER NO 58 (DES) 1721 VALENTINE THOMAS & ASSOCIATES CONSULTING ENG 984-2659 1723 SMITH CHARLES A YU5-8029 ZIMMER ALICE MRS . YU5-8029 1727 BARRETT CHARLES 1737 THOMSON FRED . YU4-4023 ----MC PHERSON INTERSECTS 1806 BROWN EDISON S REAL ESTATE 984-2011 GEORGE'S BARBER SHOP 982-3419 1808 ROBBINS AGENCY INC INS 985-6168 1810 VACANT 1814 VACANT 1819 COLLINS ENGINEERING CO SURVEYORS 985-8925 BRAGG FRANCIS 1822 VACANT 1822% TURNER BEULAH MRS 1824 ALDERSON WM D 985-7981

1824% BOGAN FREIDA T MRS

YU5-8451

--- POPLAR INTERSECTS 1825 WOLVERINE TRANS AMERICA INS 982-7509 MAXON CLAIR & ASSOCIATES INS 982-3415 1828 WYLLIE CONSTRUCTION CO CONTRACTOR GENL 982-1041 REAR SMITH JOHN F JR --- LYON INTERSECTS 1912 CLARK OIL & REFINING CORP GAS STA YU5-9297 1918 DUFF JOHN S . YU5-7928 1920 GAUTHIER JOSEPH H 982-3077 1926 UNDER CONSTN 1933 ROSKEY CLARENCE F 982-7080 1935 VACANT 1935% VACANT 1936 SARGENT'S DAIRY QUEEN 982-8066 --- 10TH AV INTERSECTS --- SCOTT AV INTERSECTS 2003 ADAMS STEWART PLUMBING & HEATING 982-0706 2014 ARMSTRONG SHELL SERVICE GAS STA YU5-9440 2015 DORWARD RAY L . YU2-3223 2023 EMERICK AUTO CO USED CARS 984-2657 2032 KLETTNER HAROLD L DENTIST YU2-4474 NORRIS CHARLES DENTIST 984-1393 2036 PARACHONIAK JOSEPH J 982-1846 2037 VACANT --- MANSFIELD INTERSECTS 2107 GUIZAR AUTO CO USED CARS YU5-7081 2108 BECKER'S SUNOCO SERVICE GAS STA 985-9301 2136 LONDON'S FARM DAIRY INC 985-9581 --- HARKER INTERSECTS --- 11TH AV INTERSECTS 2201 MOSER & SONS COAL 982-3311 MOSER WILFRID J 2307 BADLEY'S CITGO SERVICE GAS STA YU4-2126

-

Cross Street ✓ Source Polk's City Directory

PINE GROVE AVE 1966

PINE GROVE AVCONTD	2731 BOOM-BOOM DRIVE-IN
2308 CAN-AM SERVICE	RESTR 982-1123
CENTER GAS STA	2741 PARTY STORE THE GRO
981-1925	YU2-0014
2314 CAN AM CUSTOMS	
BONDED WAREHOUSE CO	16
LIQUORS 985-6901	GARFIELD INTERSECTS
2327 BROWN ART MOTOR	2830 COLONIAL SHOPPING
SALES USED CARS	CENTER
982-9527	BARNET'S COLONIAL
2329 TON'S GALLEY RESTR	DRUG STORE 984-1533
YU5-9417	2834 UNIVERSAL CIT CREDIT
2340 BLUE WATER BRIDGE	CORP YU5-9576
	2836 MARENGO STAN
13	APPLIANCES YU2-6651
ELMWOOD INTERSECTS	2838 NICHOLAS & DAVID
2401 TULSA OIL CORP GAS	BEAUTY SHOP
STA YU5-9101	YU2-6662
2402 NICHOL'S PURE	2840 FRENCH'S PASTRY
SERVICE GAS STA	SHOPPE (BR)
YU5-9286	YU2-9196
2424 BLUE WATER BRIDGE	2842 COLONIAL MEAT SHOPPE
COURT MOTEL	985-6582
YU 5-5253	2844 ANNE L'S WOMEN'S CLO
OLAR ANNA MRS .	YU2-7112
2431 CHARLESTON	2846 ECON-D-WASH INC
DISTRIBUTING CO	YU5-9141
BEER YU2-2723	2848 PARK LANE CLEANERS
2432 NURENBERG AUTO CO	YU 2-51 44
USED CARS 982-8553	2850 BEN FRANKLIN STORE YU2-9691
2445 COLLINS & CATLIN INC	2854 MONTGOMERY WARD & CO
GENL CONTRS	(CATALOG STORE)
YU4-4125	985-7135
2447 WEST MICHIGAN NAIL &	2856 DIMON VIC SHELL
WIRE CD 984-2601	SERVICE GAS STA
2505 MURRAY & ZIMMER HTG	YU5-5991
CONTR 985-9621	2858 DO-IT-YOURSELF
2509 SMITTY'S AUTO SALES USED CARS 982-5001	CARWASH
	2908 HOWARD JOHNSON MOTOR
2516 CAWOOD AUTO CO USED CARS YU5-7159	LODGE YU4-1522
2539 KOPPEL'S CHUCK	2910 HOWARD JOHNSON
STANDARD SERVICE	RESTAURANT YU4-1678
GAS STA YU5-9139	2922 ANDERSON & STRODE
HANCOCK INTERSECTS	REAL EST YU4-2638
2610 FALK ANDY & SON INC	2924 BAUER GED A DENTIST
USED CARS YUS-6197	985-6884
2621 KITCHIN DAVE OIL CO	BRANDYWINE BEGINS
FUEL DIL 982-7838	KENNELWORTH ENDS
KITCHIN'S SERVICE	3019 GRAZIADEI LOUIS A .
STATION GAS STA	YU5-8485
985-9451	3027 DOELLE PHILLIP .
2626 BURGER-CHEF RESTR	985-6290
YU2-5157	3033 GOGEL CHARLES A .
2636 DO BOY DONUT SHOP	YU2-5842
	3037 HITCHINGS ERNEST O
985-6714 RIVERVIEW INTERSECTS	YU2-6653
2703 WILTON'S TV &	3109 KLOHN BERNADINE A
APPLIANCES 982-9549	MRS @ YU5-8726
2720 KROGER CO BR GRO	3117 WALTERS ALICE B .
LILU KROSER CO DR ORO	9 85-5649

6947026.5 Page: A123

11TH AVE 1963

1515 Ingerson Henry T () YU2-4129 1521 Deverell Allen B @ YU5-7609 1523 Morley Archie J () 1527 Simpson Jos G @ 982-5751 1533 Evans Earl R @ YU2-4126 Thomas intersects C&ORy crosses 1621 Meyers Henry L Moving & Stge YU5-6049 and 982-0149 Allied Van Lines 982-0149 Meyers Henry L @ YU5-6049 1633 Thomas Loren E @ 982-2661 Whipple intersects 1703 House Kenelm L
 YU2-2722
1707 Chambers Geo W
 YU4-4971 1713 Phillips Emma J Mrs (0) 1716 Vacant 1721 Norman Emma A Mrs () YU2-2234 1722 Reed Lynn C
 YU5-8708 1733 Zavitz Jay J @ 985-8859 **McPherson** intersects 1807 Ullrich Earl C _③ YU2-0856 1808 Davis Robt J YU2-0477 1815 Wood Russell W @ YU5-5400 1821 Allison Seth @ YU2-0363 1822 Lincoln Roberta M Mrs () YU2-8186 1825 Bailey Wallace F @ YU2-1862 1831 Vacant Lyon intersects 1906 Vacant 1907 Stanzel Frank E @ 1913 Ramsey Jas K jr © YU2-3056 1916 Szelog John R © YU2-1814 1922 Hoffman Frank H © YU4-4095 1925 Bruen Geo H © YU2-0281 1927 Fenner Russell E © YU5-6524 1928 McAllister Wm H () 982-0506 1929 Reed Robt R @ YU2-9089 Scott av intersects 2016 Kern Bottling Works 982-3722 2021 Hoffman Robt T @ YU2-4492 2022 Thompson Plastering Co whse YU4-1661 2026 Davis Leonard E 2027 Sayer Chris © YU2-8812 2033 Wilks Mae R © YU2-2177 Mansfield intersects 2103 Nuss Walter J @ YU2-8965 2107 Vacant 2111 Perez John R 2115 Sargent Walter E () YU2-2833 2127 Moser Wm J () YU4-4805 **Pine Grove av intersects** Harker intersects 16 Schumaker intersects 2832 Jones Chas C @ YU2-0065 2833 Brown Marjorie L Mrs () YU2-7855 2836 DeGraw Doris E
 YU2-9748
 2837 Andrews Robt L YU2-8351 2840 Howe M Eliz @ 985-5354 2841 Root Wm L YU2-0077 2844 Ryckman Nelson G () YU2-0590 2845 Kilbourn Gary L @ YU2-3747 2848 Smith Cecil () YU2-1431

11TH AVE 1963

11TH AV-Contd 2849 Stokan Elton () YU2-2878 2852 Arnold Jesse R jr YU2-2649 2853 Cline Wm C @ YU2-6554 **Robinson** intersects 2903 Richert Thos L @ 982-9303 2904 McCrory Francis H @ YU2-1318 2907 Goetze Alex jr YU2-4357 2908 Marone Jos C @ YU5-6659 2913 Neumann Herman O @ YU2-5854 2914 Hancock Edwin C @ YU4-1283 2919 Senyczko John E @ YU4-1302 2920 Demerau Chas E @ YU5-6406 2923 McLeod Darwin D @ 982-8659 2926 Carlisle Allan T @ YU2-1533 2927 Lawrence Co The picture frames YU4-4691 Lawrence Harold S @ YU4-4691 2928 Wellman Carleton S (0) 982-6561 2932 Rossow Aug @ YU2-2866 2933 Stephens Arth A @ YU2-7437 Palmer ct intersects 3008 Noffs Arlene Mrs 982-5979 3009 Brown Fredk L @ YU2-8901 301/2 Cluney Wm C @ YU2-0898 3013 Lock Gordon J @ 982-3664 3016 Richards Hazel I Mrs () YU2-2265 3017 Jameyfield Gladys G () YU5-8227 3021 Vories Dorothy R @ YU2-5426 3022 Setter Bessie L Mrs (0) YU2-1850 3027 Garton Dora S Mrs YU5-6925 3028 Ballard Clementine Mrs (0) YU3-0278 **Ballentine** intersects

Cross Street

Source Polk's City Directory

ELMWOOD ST 1963

1110 Hampton Donald E 1111 Drake Darwin L @ 982-4388 1115 Fredendall Donald R (0) YU2-9195 1117 Vacant 1125 Hurley Henry 1125¹/₂ Jackson Edna P Mrs YU2-8693 Bettridge Betty M Mrs Elk ends 1205 Casado John D YU2-8797 1209 Stevens Robt W @ YU2-6185 1213 Dennison Grace L (0) **YU5-9888** 1219 Lindberg Clara A Mrs (0) **YU4-4698** 1225 Warren Jos jr
⁽⁰⁾ YU2-6454 **Poplar ends** 1301 Knisley Nellie M Mrs () **YU2-0070** 1305 Gross Jos J () YU2-7482 1309 Vacant 10th av intersects 1410 US Customs Sub Ofc YU5-9541 **US Immigration & Natura**lization Serv YU2-0493 US Dept of Agriculture Research Serv (Animal Quarantine Br) YU5-6536 State Bridge Comm of Mich 985-9557 Blue Water Bus Lines Neal W R Inc brokers **YU2-9893** Myers F W & Co Inc brokers **YU2-2742** Carr John V & Son Inc brokers YU5-9509 1421 Fogelsonger R Earl Rev **YU2-0360** 1425 Free Methodist Church 1429 Moore John E @ YU2-6255 1433 Gersten Keith E @ YU4-1670 1501 Schrikel Wm F @ YU4-1222 1507 Wheelihan Cecelia M Mrs (0) YU2-5916 1509 Krampien Lorimer () **YU2-2037 Pine Grove av intersects**

Cross Street

Source Polk's City Directory

ELMWOOD ST 1963

ELMWOOD-Contd 1605 Vacant 1821 Vacant 17 **Bypass** intersects 1922 Forstner Robt () 16th av begins 2002 Sharette Elmer D () 985-9782 2007 Gordon Richd L @ 982-4236 2008 Relken Loren J (0) 982-9075 2012 Johnston Wm B @ 982-3815 2017 Whitelaw Byron E YU2-6802 2018 Amadon Philip D @ YU2-4207 2021 Betts Geo E 984-1892 2028 Haas Max I @ 984-1640 2031 Rawley Wm P @ 985-9793 17th av intersects 2101 Hudson Marshall J () YU2-4007 2102 Little Abbie @ YU7-3251 2103 Jacobs Donald E () 982-7674 2128 Gallagher Henry () 18th av intersects 2205 Jerry Thos C ₍₀₎ YU5-8296 2213 Goss Clare jr (6) 985-6656 2219 Maschke Wm D @ 982-8304 2224 Gordon Lewis E @ YU2-3190 19th av begins 2230 Merriman Ruth E Mrs @ **YU2-9112** 2305 Ceglarek Robt A 💿 YU5-5441 2306 Tait Marvin E @ YU2-9600 3311 No return 2316 Kittle Wm H @ 984-2013 2317 Monzo Rudolph YU2-1591 2318 Cendrowski Ludwig () 982-7780 2321 Sturdevan Floyd A () YU2-3623 2322 Wahl Russell R @ YU2-8108 20th av begins 2406 Alloway Chas E @ YU2-9391 2412 Lund Richd C YU2-5978 21st av begins **Riverside** dr ends 17

HANCOCK ST 1963

1120 Velley KOA I 09-9908 11201/2 No return 1123 Alexander Virginia Mrs 11231/2 Baker Howard 1124 Skinner Clarence E () YU2-7459 1201 McFarlane Eug W _③ YU5-6462 1202 Lane Mattie Mrs @ YU5-5384 1206 Walmsley Phyllis D () **YU2-9378** 1207 McFarlane Wilbur E () YU2-4288 1211 Heintzelman Elmer jr () YU5-5847 1212 Sargent Robt E @ YU2-8743 **1215 Apartments** 1 Dailey Wm A @ YU5-5573 2 James Richd E 3 Moore Richd J 982-3795 4 Gardocki Jucy Mrs Street continued 1216 McLeod Neil J @ YU2-7138 1221 Johnson Peter N @ YU4-1097 Shelden Dorothy Mrs 1222 Thompson Thos A @. YU2-6558 1301 Sperry Eva Mrs 1301½ Vacant 1304 Fredendall Eileen Mrs () YU2-4601 1307 Butzin Harvey J @ YU5-5365 1311 Carpa Patricia A Mrs 982-5955 1314 Vacant 1319 Bascom Clara P Mrs (0) YU2-0291 1320 Jones Louis E 982-8493 **10th av intersects** 1417 Gross Marvin W @ YU2-4889 1420 Sparr David @ 982-4806 1429 Karl Leo C @ YU2-4018 1506 Collins Sidney C ⁽ⁱ⁾ YU4-4680 1508 Thomas John W ⁽ⁱ⁾ YU5-6004 1511 Sizemore Chris C @ YU2-5351 1521 Kennedy Bertha P Mrs (0) **YU4-2000** 1525 Wynkoop Chellas L @ **YU4-1643** 1602 Gilmartin Robt J () YU2-0307 1608 Gordon Geo E @ YU5-7641 1619 Collinge Basil R @ 985-7553 1622 Sopha Frank @ YU2-3276 1626 Smith Glenn O 1628 No return C&O Ry crosses **Pine Grove av intersects**

-

HANCOCK ST 1963

HANCOCK-Contd
1700 Port Huron Towing 982-9537
1703 Hayner Geo
1705 Hayner Geo
1717 State Hwy Dept (field ofc)
982-7951
14th av Intersects
17
Bypass intersects
15th av intersects
1905 Obertein Jas D () 984-2906
1905 Obertein Jas D () 501-2000
1919 Burge Benj F @ YU5-8354
1922 Sharette Poskel
16th av intersects
2007 Ingram Ervin O 🛞
2014 Schlitt Wm P Rev ()
984-2995
2017 Duda Theo T @
2020 McLarty Robt G @ YU5-8414
17th av intersects
2108 Taylor Donald J
2114 McCarty G Robt @ YU2-6465
McCarty Robt & Son house
movers YU2-6465
Movers 102-0400
2115 Thrower Martin E YU2-8448
18th av intersects
2203 Macklem Nelson J @ 982-2607
2204 Kincaid Earl J @ YU2-1876
2208 Milutin Danny G O
2210 See Russell K @
19th av intersects
2304 Marie's Mkt gro YU5-5942
Draveling Marie B 💿
YU5-5942
2305 Vacant
2308 Willis Curtis A
2311 DeLand Kenneth R @
2311 Deland Kennedi It
YU5-7605
2314 Robb Herbert T @ 982-7983
20th av intersects
2405 Tooman Wayne E () YU4-4947 2416 Warren Ronald J () YU2-0608
2416 Warren Ronald J @ YU2-0608
21st av intersects
2503 Vacant
2504 Gillette Robt B @ YU2-6811
2508 Bateman Gerald E @
YU5-8949
2511 McAuley Cecil R @ YU4-4636 2521 Shanks Russell J @ trucking
2521 Shanks Russell J @ trucking
YU2-7087
22d av intersects
2602 Hirsch Ernest jr ⁽⁰⁾ YU2-0212
2602 Hirsch Ernest jr YU2-0212 Pelton Fred R
2614 Sharette Roscoe M @
YU2-7681
102-7001 Delt M O WHA 4500
2616 Andrews Robt M @ YU4-4539
Riverside dr intersects
2713 Zgieb Donald J (0)
2716 Avmen A Arth @ YU2-6420
Woodstock dr intersects
TOURSOUR OF THEOREGOUS

PINE GROVE AVE 1963

YU5-9348 1520 Huron Coal Sls Co 984-4167 Webb Fuel Co YU4-1549 1524 Powers Hamburger System (br) restr YU4-9485 1530 National Food Stores Inc gro YU4-4422 1535 Palms Krystal Bar & Restr **YU5-9838** 1535½ Ellis Marie L Mrs YU2-9263 1535½ Lammy J Earl 1537 Vacant C&ORy crosses **Thomas intersects** Stone intersects 1600 Michigan Natl Bank (br) YU5-5320 1601 Am Hospital Medical Plan ins YU2-3941 1605 Lusko's Furn & Bed Co whse 1607 Reid Brokerage feed YU2-5241 1615 Pine Grove Clns YU5-6182 **1619 StClair County Teachers** Credit Union 982-1416 1621 Gene's Tavern 1623 Max's Barber Shop 16231/2 Ferguson Kerry R 982-6478 1625 Runk Wm fl coverings 985-5027 1627 Holtzheuser Bros Ltd importers 982-1111 1627¹/₂ Spadafore Mary Mrs © 1629 Spadafore Paul J shoe repr 1629½ Vacant 1631 J & S Dairy Bar YU5-9183 **GTWRR** crosses 1635 Triangle Sup Co plmb sups YU2-8575 12 Elk intersects Whipple intersects 1703 Flood Lorne Appliance vacuum clns YU2-4511 1707 Bonin & Bennett TV Aerial Serv 982-5405 1711-13 MacDonald & Marczan hdw YU2-1565 1713¹/₂ Fort Gratiot Lodge No 374 (F&AM) Mystic Chapter No 58 (OES) 1721 Vacant 1723 Smith Chas A YU5-8029 Zimmer Alice Mrs () YU5-8029 1727 McDonald Dale L @ 985-7715 1737 Thomson Fred
⁽⁾ YU4-4023 **McPherson** intersects 1806 Frank's Hairdressers 982-2354 George's Barber Shop 982-3419 1808 Desmarais Leo J @ YU2-5547 1810 No return 1814 No return

Cross Street

<u>Source</u>

Polk's City Directory

PINE GROVE AVE 1963

PINE GROVE AV—Contd 1819 Vacant 1822 Robinette Earl 1822½ Turner Beulah Mrs 1824½ Parkin Arth E YU2-2440 1824½ Bogan Frieda Mrs YU5-8451 Poplar intersects 1825 Robbins-Maxon Agcy ins YU5-6168 Tower Ins Co 982-7509 French Carlton L YU2-3603 1829 Miller Pauline A Mrs YU2-9775 Lyon intersects 1920 Buckoski Howard F 985-5748 1926 Vacant 1930 Sargent's Ins Agcy 982-8066 Johnston Nancy L Mrs 1933 Roskey Clarence F 1935 Vacant 1935½ Vacant 1936 Sargent's Dairy Queen 982-8066 10th av intersects Scott av Intersects 2003 Adams Stewart Plmb & Htg YU2-0706 2014 Armstrong Shell Serv YU5-9440 2015 Dorward Ray L @ YU2-3223 2017 McCombs Thelma D Mrs 2023 Brune Edmund @ 982-2982 2027 Toner Russel A @ YU2-4736 2030 Vacant 2032 Klettner Harold L dentist YU2-4474 2036 Parachoniak Jos J () 982-1846 2037 Gardner's Mel Texaco Serv gas sta YU5-9448 Mansfield intersects 2107 Guizar Auto Co used cars YU5-7081 2118 Sunoco Joe's Serv gas sta 982-1161 2111 Vacant 2111¹/₂ Vacant 2136 London's Farm Dairy Inc 985-9581 Harker intersects 11th av intersects 2201 Moser W J & Sons Coal YU2-3311 2302 Cotton Paul Used Cars 982-5520 2307 Badley's Cities Serv gas sta YU4-2126 2327 Koppel's Chuck Shell Serv YU5-9139 2327½ Vacant 2329 Tom's Galley restr YU5-9417 2340 Blue Water Bridge 13 Elmwood intersects 2401 Tulsa Oil Corp gas sta YU5-9101 2402 Nichol's Pure Serv gas sta YU5-9286 YU5-9286
2424 Blue Water Bridge Court motel YU5-5253
2431 Charleston Distributing Co beer YU2-2723 Port Huron Fruit House Inc YU5-9655
2432 Nurenberg Auto Co used cars 2432 Nurenberg Auto Co used cars 982-8553 2433 Vacant 2445 Collins & Catlin Inc genl contrs YU4-4125

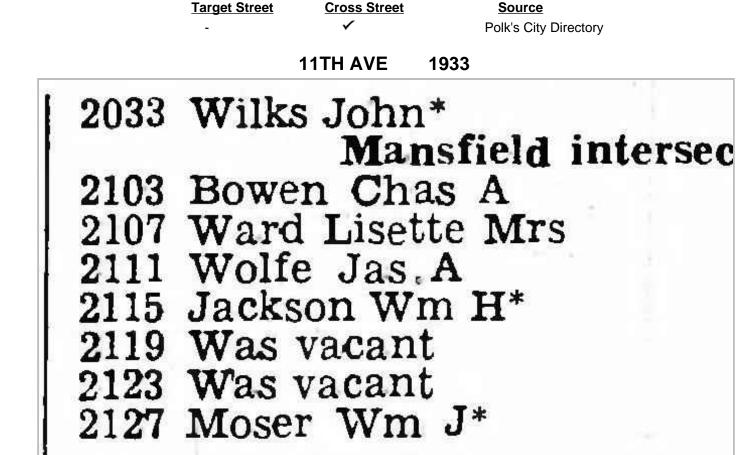
2505 Murray & Zimmer htg contrs YU5-9621 2509 Smitty's Auto Sls used cars YU2-5001 2516 Cawood Auto Co used cars YU5-7159 2533-35 Cawood Auto Co used cars 982-5662 Hancock Intersects 2603 Vacant 2610 Falk Andy & Son Inc used cars YU5-6197 2621 Vacant 2630 Vacant 2626 Burger Chef restr YU2-5157 **Riverview** intersects 2703 Wilton's TV & Appliances 982-9549 2705 Boom-Boom Drive In restr YU2-1123 2720 Kroger Co gro 2739 Beltone Hearing Serv YU2-7391 2741 The Party Store Inc gro YU2-0014 16 **Garfield** intersects 2830-50 Colonial Shopping Center Barnet's Colonial Drug Store 984-1533 2834 Universal CIT Credit Corp YU5-9576 2836 Stan Marengo Appliances YU2-6651 2838 Nicholas & David beauty shop YU2-6662 2840 French's Pastry Shoppe (br) YU2-9196 2842 Colonial Meat Shoppe 985-6582 2844 Anne L's women's clo YU2-7112 2846 Econ-O-Wash Inc YU5-9141 2848 Park Lane Clns YU2-5144 2850 Ben Franklin Store YU2-9691 2856 Dimon Vick Shell Serv gas sta YU5-5991 2908 Howard Johnson Motor Lodge YU4-1522 2910 Howard Johnson Restr YU4-1678 Brandywine begins 3019 Graziadei Louis A © YU5-8485 3027 Resseguie Karl D © YU2-8233 3033 Gogel Chas A © YU2-5842 3037 Hitchings Ernest O () YU2-6653 3109 Klohn Bernadine A Mrs () YU5-8726 3117 Walters Alice B @ 985-5649 3121 TenBusch Lawrence L @ 982-9035 3131 Barnes Viola E Mrs () YU2-2985 Concord pl intersects 3213 Goschnick Henry L jr () YU2-8083 3221 McKenzie Robt E @ YU2-7164 3225 Martinez Theo R @ 982-2395 3231 Snyder Jack R @ YU5-8488 3233 Gardner Leonard G @ 982-4876 3239 Kivel Lee jr () 3243 Hart Norman E 💿 982-9966 3249 Kaufman Damon jr 🔘 YU2-8192 3253 Harvey Robt J YU2-6517 Sanborn intersects 3303 Toles Cecil O @ YU2-4347 3309 Weller Alvin D YU2-7309 3313 Maxwell Margt V L Mrs @ YU5-8464 3321 Stewart David L @

-

Source Polk's City Directory

11TH AVE 1933

ELEVENTH AV—Contd
1121 Rown Minnie Mrs
1125 Mathieson Wm
1129 Was vacant
Kearney intersects
1212 Alloway Thos E*
1215 Maes Leopold
1215 Maes Leopold 1216 Morrison John D
1222 Sumner Hazel
1225 VandeVorde Cyril
1228 Anglebrandt Chas E*
Richardson intersects
1302 Was vacant 1310 Promer Aug
1310 Fromer Aug
1312 Howe Geo
1312 Howe Geo* 1315 Reddick Jas* 1317 Franklin Edw
1317 FTAIKIIII EAW
1321 Jones Wm J 1324 Rambaum Aug S*
1324 Rambaum Aug S
1326 Wilson Chas H 1327 Garner Arth W
1327 Garner Arth W
Washington av intersects
1411 Carlisle Allan T*
1418 Canham Grant G
1420 Seely Frank E
• G T tracks cross
Sedgwick intersects
1501 Baldock Walter C* 1507 Martin John S
1507 Martin John S
1515 Dane Lynne D*
1521 Carlisle Arth E
1523 Sheffield Chas B
1527 Janies Kenneth H
1533 MacTaggart Fred B
Thomas intersects
P M Tracks intersect
1633 Palmer Wm*
Whipple intersects
1703 Robison Wayne W
1707 Chambers Geo W
1713 Phillips Wm
1716 Bartley Robt
1716½ Chittick Hugh W
1721 Norman Wm V*
1722 Reed Herman
1733 Smith Wm F*
McPherson intersects
1807 Cowan Rose M Mrs*
1909 Allowey Georgin Mrs
1808 Alloway Georgia Mrs 1815 Tarzwell Earl V
1991 Was Vecent
1821 Was Vacant 1822 Barnes Orson B
1822 Barnes Orson B 1825 Jones Wm J
1825 Jones Will J
1831 Okawana Camp*
1831 O'Neil Edna, H*
Lyons intersects
1906 Kemp Lawson G 1907 Shreeve Guy
1907 Shreeve Guy
1907 Stanzel Lillian A Mrs
1907 Stanzel Lillian A Mrs 1913 Cornwell Grace S Mrs
1916 Elliott Jos F
1922 Bennett Clarence B*
1925 Marx Clarence J*
1922 Bennett Clarence B* 1925 Marx Clarence J* 1927 Reid Thos H 1928 Rowe Geo L
1928 Rowe Geo L
1929 Ogden Clarence C*
1932 Waun Chas O
Scott av intersects
2021 McAuley Francis W
2027 Palmateer Clifford E*



Target Street Cross Street Source Polk's City Directory ELMWOOD ST 1933 1125 Hess Wm J Elk intersects 1205 Williams Albert E 1209 Pattullo Alex J 1213 Denison Enoch J 1219 Churchill DeForest* 1225 Warren Jos ir **Poplar** intersects 1301 Hawkins John A 1305 Jex Wellington B* 1309 Moss Julia A Mrs Tenth av intersects 1404 Leonard Glenford S* 1414 Was vacant 1420 Schrader Albert W Barnes Herbert Rev 1421 1424 Heidenrich Henry F 1425 Free Methodist Church 1429 Carson Wm H 1429 Kernott Frank G (rear) No intersection 1507 Curnow Gordon E 1509 Wolfe Wm E Pine Grove intersects 1701 Wing Ridge Stables* 1702 Det Edison Sub Station Thirteenth av intersects Fourteenth av intersects Fifteenth av intersects Sixteenth av intersects 2101 Hudson Marshall J 2102 Little Abbie S 2103 Mitchell Wm E

-

<u>Source</u> Polk's City Directory

HANCOCK ST 1933

	and the second se
	HANCOCK
	m Omar st W to River st, 3d
	of Elmwood Lawler John
	Schultheiss Roy E*
611	Hobday Jas Gratiot av intersects
709	Gabert Theo
719	Brown Grace D Mrs Baer Kenneth W*
113	Cherry intersects
813	Fillmore School
005	Maple intersects McLaren Henry A*
915	Was vacant
919	Was vacant Scheffler Minnie Mrs
	Walnut intersects
1012	Mulligan John D
1015	Tissman Etta M Mrs Gaffield Edgar R*
1019	Gaffield Edgar R* Was vacant
1023	Miller Henry J Stone intersects
1103	Atkinson Eliz Mrs*
1115	Bastedo John M* Finch David W Donaghy Russell E
1120	Donaghy Russell E
1123	Dunn Chas C Skinner Clarence E
1124	No intersection
1201	Thompson Jas Lane Jesse *
1202	Lane Jesse * Walmsley Wm L
1207	Wiegand Earl O Loop Elmer J
1211	Loop Elmer J Rilett Henry C
1215	Rilett Henry C Lake Huron Dairy*
1215	¹ / ₂ Ledsworth Alma E [*] Reid F Leslie [*]
1221	Harrington Marilla Mrs
1222	Harrington Clinton S No intersection
1301	Gordon Geo E*
1304	Waterloo Eldon jr Sinclair John V
1307	Kimball Adah E*
1314	Hands Chas Pethke Alvin C*
1319	French Jos E*
	Tenth av intersects
1508	Workman Thos A
1511	Dunn Chas H* Bradley Wm H Kennedy Danl T
1521	
1000	Eleventh av intersects Gilmartin Robt J*
1602	Was vacant
1619	Was vacant Harrington Russell J*
1622	Gilmartin Peter P* Hall Steph J
	Parker Leigh B
	Twelfth av intersects
1707	Fine Grove av intersects Gordon Edwin T
	Black Wm D

Source Polk's City Directory

PINE GROVE AVE 1933

1536 Mortimer Cecil W 1536½ Stewart Jos B* 1537 Lohrstorfer Frank E* 1537½ Was vacant Thomas intersects Stone intersects 1601 First National Trust & Sav Bank* 1605 Kroger Gro & Bkg Co* 1605 Kroger Gro & Bkg Co^{*} 1605 ½ Minnie Mary Mrs 1607 Weeks Edgar R^{*} 1607 ½ Shepperd Wm W 1609 Stevens Wentworth T 1613 Pine Grove Theatre^{*} 1617 Pine Grove Lunch 1617 Fine Grove Bunch 1617 Was vacant 1619 Bernard Isaac 1619½ Boudreau Frank X 1620 Duro Oil Corp 1621 Keeney Frank E 1623 Pfanner Robt 1623¹/₂ Burnham Jos* 1623¹/₂ Burnham Jos^{*} 1625 Ainsworth A Earl^{*} 1627 Was vacant 1627¹/₂ Pace Frank 1629 Yellow Front Restr 1629¹/₂ Schoenfeld Herman 1631 Was vacant 1631¹/₂ Burtis Wm E 1635 Model Mill^{*} Elk intersects Whippic intersects 1703 Teeple Robt A* 1703 Fockler Silas 1703½ Grissinger Roy D 1704 McGill Coal Co^{*} 1707 Taylor Jas A^{*} 1711 MacDonald & Marczan* 1711½ Dodd Wm R **1715 Ream Apartments** 1 Green Lee V 1 Smith Laura E Mrs 2 Hope Clara 3 Carey Lydia R Mrs 4 Burwash Wm H 5 Moss Geo H Street continned 1721 Esau Llewellyn 1723 Amey Jas^{*} 1727 Bois David J 1737 Rupert Carson P* McPherson intersects 1806 Thackeray Geo T 1808 Harvey Burley E* 1810 Was vacant 1814 Leithauser Chris J 1819 Teal Frank W 1819 Engel Wilfred A 1821 Teal Frank W 1822 Thompson David 1824 Kerr Lee Roy* 1824 1/2 Was vacant **Poplar** Intersects

-

PINE GROVE AVE 1933

PINE GROVE AVE 1933
PINE GROVE AV-Contd
1825 Stonehouse Roy C*
Lyons intersects
1910 Mitchell Fred L*
1914 Thomas John W
1918 Plant Edw J*
1920 Buchanan Wm
1926 Bond Walter E
1930 Richards Edw J
1933 Wellman Chas W
1935 Wellman Chas W*
1935 ¹ / ₂ Squires Margt Mrs
Tenth ay intersects
Scott av intersects
2014 Berdan & Son
2017 Dolan Cecil L
2018 Watt Donald R
2036 Papinaw Lewis*
2037 Toner Russell A*
Mansfield intersects
2107 Dale John*
2108 Lester Earl A*
Eleventh av intersects
Harker intersects
2201 Moser Wm J*
2345 Smith Herbert J
2336 Teeple J Alex
2350 Schriker Fred A*
2351 Guyette Louis F*
Elmwood intersects
Church intersects
2512 Gleason Patrick J*
Hancock intersects
2603 Gordon Isabelle Mrs*
2610 Star Oil Co Service Sta*
2615 Mitchell Geo H*
Rivervicw intersects
2741 Bott Harry P
Garfield intersects
3020 King Jos*
3028 Mathews Chas S
3050 Was vacant
3052 Krafft Chas L*

-

11TH AVE 1930

ELEVENTH AV

ELEVENTH AV
From 1000 blk River st, N to
Pine Grove av; take Garfield
or Beaches car, call number,
W (L) 4 blks
1024 Stock G B Xylite G & O
Co
Lincoln av intersects
1101 Brown Harold 1106 Holmes Harold H 1114 Richards Clark D* 1115 Hassey Jos
1106 Holmes Harold H
1114 Richards Clark D*
1115 Hassey Jos
1118 Campbell Eliz A Mrs
1119 Vacant
1119½ Vacant
1121 Drown Minnie Mrs
1125 Mathieson Eva Mrs
1129 Brown Chas E
Kcarny intersects
1212 Lattin Claude A
1215 Moes Leopold 1216 Turck W Jas
1222 Sumner Lottie I Mrs*
1225 VandeVoorde Cyril
1229 Angelbrandt Chas E
Richardson intersects
1302 Murdock Mabel C Mrs
1310 Hutchison Albert T
1312 Howe Geo*
1315 Norris Russell M*
1317 Franklin Edw*
1321 Jones Wm J*
1324 Winger Henry J* 1326 Bonifas Louis N
1326 Bonifas Louis N
1327 Garner Arth W
Washington av intersects
1411 Blackwell Thos G*
Hubley Guy H
1418 Carlisle Allan T N*
1420 Seely Frank E G T Tracks intersects
Sadgwick intersects
Sedgwick intersects 1501 Baldock Walter C*
1507 Martin John S
1515 Dane Lynne D*
1521 Sheffield Chas
1523 Cannon Theo C*
1533 Hoffman J Henry
Thomas intersects
P M Tracks intersect
1633 Palmer Wm*
Whipple intersects
1703 Robison Wayne W
1707 Chambers Geo W
1715 Primps WM
1713 Phillips Wm 1716 Bartley Robt 1721 Norman Wm V*
1722 Reed Herman
1122 Reed Herman

-



	ELEVENTH AV-Contd			
	1733	Smith Wm F*		
	1975	McPherson intersects		
	1807	Bartley Lloyd L*		
	1808	Alloway Georgia Mrs		
	1815	Jones Cernyw F*		
		Ryman Wm J		
		Booth L Ray*		
		Jones Wm J*		
		O'Neil Edna H*		
	1001	Okawana Camp*		
		Lyons intersects		
	1006			
		McWain Wm		
		Stanzel Wm J*		
		Mitchell Jas V*		
		Fox Clara E Mrs*		
		Bennett Clarence B		
		Paige Earl L*		
		Reid Thos H		
		Rowe Geo L		
		Whybrew Frank W		
	1932	Waun Chas O		
		Scott av intersects		
	2021	McAuley Francis W		
	2027	Palmateer Clifford E*		
	Company of the Street States	Wilks John*		
		Mansfield intersects		
	2103	Price Jas T		
	Sector Sector Sector Sector	Ward Merritt E*		
		Wolfe Jas A		
÷		Jackson Wm H*		
21	and the second states	Vacant		
		Beals Richd C*		
		Moser Wm J*		
	4141	MOSCI WILL D.		

-

ELMWOOD ST 1930

ELMWOOD

From StClair River W to Black
River; take Garfield or
Beaches car to Elmwood
709 Lapros Anthony
709½ Vacant
710 U.S. Sav Bank (br)*
712 Smith H A Q Food Store*
712½ Vacant
713 Birdsall Howard W
713 Shannon Ella*
714 Vacant store
714½ Vacant
716 Bovee Marion E Dr*
716½ Vacant
717 Hanson Steph S Dr*
720 McDonald John A*
720 ¹ / ₂ McDonald John A*
Cherry intersects
802 Ford & Morgan* 808 Pierce Edw W 811 Hearn Chas
808 Pierce Edw W
811 Hearn Chas
813 Fenner Geo W
Maple intersects
901 Wisner Bertha Mrs
909 Elmer Jas L
910 Vacant 912 Ballentine Frank 913 Douglas Fred 919 Daly Lowell V*
912 Ballentine Frank
913 Douglas Fred
919 Daly Lowell V*
Walnut intersects
1009 Crampton Jos E
1014 Hill Frank A
1010 Morgon Elig I Mrs
1019 Morgan End A*
1021 Cole Fred A-
1019 Morgan Eliz J Mrs 1021 Cole Fred A* 1024 Pencean Eliz 1027 Lossing Annie Mrs*
1027 Lossing Annie Mrs*
1031 Maxwell Walter H
Stone intersects
1110 Vacant
1115 Walters Murray*
1115 Walters Murray* 1117 Bankson Harry V*
1125 Allen Archie M*
Elk intersects
1205 Vacant
1209 Armstrong Wm S*
1213 Dennison Enoch
1910 Churchill DeFlorest*
1219 Churchill DeForest*
1225 Warren Jos jr
Poplar intersects
1301 Kendrick Arth A*
1305 Jex Wellington B 1309 Moss Otto A
1309 Moss Otto A
Tenth av intersects
1404 Vacant
1414 Buchanan Wm D
1420 Palmateer Chas F
1740 Faimateer Onas F

Target StreetCross Street ✓

-

ELMWOOD ST 1930

1421 McCarty Fred J Rev*
1424 Marshall Esther M Mrs
1425 Free Methodist Church
1429 Babcock Irvin R
1429 Crippin Frank E
No intersection
1507 Balkwill Frank
1509 Bailey John
Pine Grove av intersects
1701 Vacant factory
1702 Detroit Edison Sub Sta
Thirteenth av intersects
Fourteenth av intersects
1912 Miller Frank B
Seventeenth av interseets
2107 Hudson Marshall J
2102 Little Abbie S
2103 Hamilton John W

-

HANCOCK ST 1930

1092 Deland Ella M Mar
1023 DeLand Ella M Mrs
Stone intersects
1103 Atkinson Eliz Mrs
1115 Bastedo John*
1116 Finch David W
1120 Phare Thos H
1123 Vacant
1124 Erwin John W*
No intersection
1201 Thompson Jas*
1202 Lane Jesse*
1206 Walmsley Wm L*
1207 Ledsworth Raymond C
1211 Munroe Geo J*
1212 Rilett Henry C
1215 Lake Huron Dairy*
1215½ Ledsworth Alma E*
1216 Reid F Leslie*
1221 Harrington Marilla Mrs*
1222 Stimson Robt
1301 Brown Clifton P*
1304 Thompson Alvah H*
1307 Durette Jos S*
1311 Kimball Adah E*
1314 Goetz John
1319 Pethke Alvin F*
1320 French Jos E*
Tenth av intersects
1508 Workman Thos A
1511 Dunn Chas H*
1521 Kennedy Danl T
Eleventh av intersects
1602 Gilmartin Robt J*
1608 Vacant
1619 Daunt Wm E
1622 Gilmartin Peter J*
1626 Carrier Philip D*
1628 Parker Leigh B*
Twelfth av intersects
Pine Grove av intersects
1707 Gorden Edwin T
1732 Vacant

-

<u>Source</u> Polk's City Directory

PINE GROVE AVE 1930

1 1221 Wilson J Frank*
1227 Gullickson Blyden I*
1990 Woods Isobollo*
1229 Woods Isabella* 1233 Rubenstein Adolph*
Richardson intersects
StClair intersects
1323 Snover Nellie E Mrs*
1327 Hill Jeannette Mrs*
1327 Hill Jeannette Mrs* 1329 Orr Wm E*
1337 Goulden Beatrice*
A REAL PROPERTY OF A REAL PROPER
Washington av begins
Prospect pl ends
1414 Hubbard Lyman C*
1418 Farr Chas F*
1421 Vacant
1422 Reid Jas*
1422 Reid Jas* 1423 Hume Jas Y*
1423 Holbrook Kathleen
1423 1/2 Holdrook Kathleen
1427 Armstrong Wallace* 1427½ Armstrong Wallace*
1427 ¹ / ₂ Armstrong Wallace*
1429 Streeter Alf F
1430 Schell Frank R*
1433 Vacant store
1433 rear Siple Ella F Mrs
1433½ Rawley Jos T*
1434 Vacant
1434 Vacant 1436 Attridge Jas A*
1437 Vacant store
1437 Vacant Store
1439 Smith Bros No 5*
1439 rear Vacant
Sedgwick intersects
1508 Standard O Filling Sta* 1512 Nienstedt Clayton W* 1518 Faulkner Frank W*
1512 Nienstedt Clayton W*
1518 Faulkner Frank W*
1522 McNicol Eliz B*
1522 McNicol Eliz B* 1530 Smith H A No 12*
1530½ Rogers Ida M Mrs*
1532 Millikin Floyd D*
1524 Dospow Croco E Mast
1534 Basnaw Grace E Mrs* 1534 Hamblin Edwin E
1534 Hampin Edwin E
1535 Teeple Robt A*
1536 Mortimer Cecil W*
1537 Lohrstorfer Frank E
Pharmacy*
1537 Postal Sub-Sta No 3
1537½ Whiting Wm H*
Thomas intersects
Stone intersects
1601 Fed Comm & Sav Bank
(br)*
1605 Kroger Gro & Bkg Co
(The)
1605 ¹ / ₂ Burns Robt J H
1607 Stanzel Wesley A*
1607½ Conner Viola L Mrs
1607½ Conner Viola L Mrs 1609 P M Ry Depot
Stevens Wentworth T
1613 Pine Grove Av Theatre
1617 Carpenter Scott S
1617½ Vacant
1619 Bernard Isaac
1619½ Vacant
1620 Duro Oil Comet
1620 Duro Oil Corp*
1621 Holmes Karl
1623 Pfanner Robt

-

Source Polk's City Directory

PINE GROVE AVE 1930

1623½ Burnham Jos*
1625 Burnham Jos
1627 Keeney Frank E
1627½ Vacant
1629 Vacant store
162014 Wacant
1629½ Vacant
1631 Schoenfeld Max 1631½ Leavitt Orvel W
1631 ½ Leavitt Orvel w
1635 Model Mill*
Elk intersects
Whipple intersects
1703 Teeple Robt A*
1703 Gee Edith Mrs
1704 McGill Coal Co*
1707 Taylor & McIntosh*
1707 Taylor & McIntosh* 1711 MacDonald & Marczan
1711½ Dodd Wm R
1715 Matthews Roy W
17151/ MacGregor Harry T
1715½ MacGregor Harry T 1717 Gully Bertha A Mrs
1717 ¹ / ₂ Smith Kenneth C
1721 Esau Llewellyn 1723 Amey Jas*
1725 Amey Jast
1727 Jones Wm Fred*
1737 Rupert Carson P*
McPherson intersects
1806 Vacant
1808 Harvey Burley E*
1810 Davis Henry A
1814 Rolston Fred 1819 Teal Frank W
1819 Teal Frank W
1821 Teal Frank W*
1822 Thompson David*
1822 Thompson David* 1824 Kerr LeRoy*
1824½ Vacant
1825 Bazley Victor*
Lyons intersects
1910 Moore John S*
1014 Thomas John W
1914 Thomas John W
1918 Williams Wm H* 1920 Ziegler Chas M*
1920 Ziegier Chas M*
1926 Bond Walter E
1930 Richards Edw J
1933 Wellman Chas W
1935 Wellman Chas W*
1935½ Wellman Jeanette Mrs
Tenth av intersects
Scott av intersects
2014 Star Oil F Sta No 6
2017 Huston Ira J*
2017 Huston Ira J* 2018 Brown Leon A 2036 Papinaw Lewis*
2036 Papinaw Lewis*
2037 Toner Russell A*
Mansfield intersects
2107 Dale John*
2108 Lester Earl A*
Eleventh av intersects
Harker intersects
2201 Moser Wm J
2336 Teeple John A
2345 Smith Herbert J 2350 Schrikel Fred A*
2350 Schrikel Fred A*
2351 Abundis Donald*
Elmwood intersects
Chranch intercente
Chnrch intersects

	Target Street Cross Street Source - ✓ Polk's City Directory
	PINE GROVE AVE 1930
2512	Gleason Patk J*
	Hancock intersects
2603	Gordon Isabelle Mrs
2610	Star Oil Co Inc No 26
2613	Mitchell G Herbert
2741	Bott Harry P
	Garfield intersects
3020	King Jos*
	Mathews Chas S*
	Grissinger Roy D

APPENDIX G: PROJECT AREA PHOTOGRAPHS


SITE RECONNAISSANCE PHOTOGRAPHIC LOG

Phase I ESA

Blue Water Bridge Plaza

#31000318.000

Photo No.	Date	
1	May 3, 2022	
View looking no Port Huron Lan the northwester Project Area fro Duty Free Ame	es building on m portion of the om west of the	



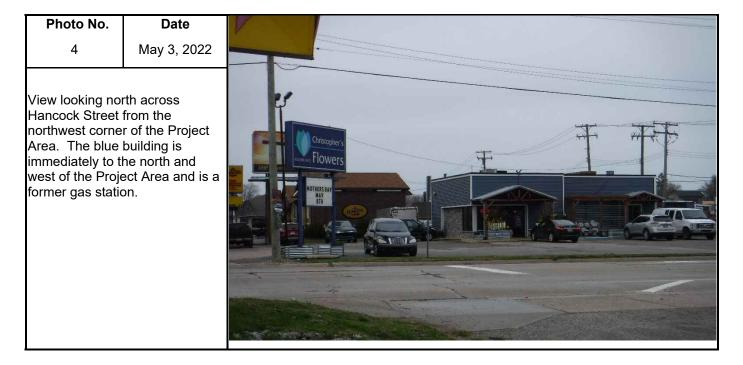
SITE RECONNAISSANCE PHOTOGRAPHIC LOG

Phase I ESA

Blue Water Bridge Plaza

#31000318.000

Photo No.	Date	
3	May 3, 2022	
View looking ea Wendy's Resta excluded areas Hancock Street	ast at the urant on the south of	



Phase I ESA


Blue Water Bridge Plaza

Photo No.	Date	
5	May 3, 2022	
northeast corner alley property. property border concrete barrie former Buff's C	red by the rs was the ar Wash and a he south end of	



Phase I ESA

Blue Water Bridge Plaza





Phase I ESA

Blue Water Bridge Plaza

Photo No.	Date	
9	May 3, 2022	
Avenue and Ha	er of Pine Grove Incock Street). This facility is hree USTs are southeast operty, left of	





Phase I ESA

Blue Water Bridge Plaza



Photo No.	Date	
12	May 3, 2022	
View looking no small shed and compound on t corner of the Q The Duty Free seen in the bac	fenced he northeast uality Inn parcel. facility can be	




Phase I ESA

Blue Water Bridge Plaza

#31000318.000

Photo No.	Date	
13	May 3, 2022	
Looking southw northwest part of Area south of th	vest from the of the Project ne bowling alley.	



Looking southeast from the edge of the Quality Inn property. The buildings in the background are on the elevated bridge plaza. The red structure in the center is a former, unused, booth checkpoint. The concrete structure protruding from the slope to the right of the booth is the methane blower building.




Phase I ESA

Blue Water Bridge Plaza

#31000318.000

Photo No.	Date	
15	May 3, 2022	
of the customs	at the overpass plaza over the ling to the left of being used by	




View looking northeast across Pine Grove Avenue (foreground). The overpass visible in the background is the Blue Water Bridge overpass over 10th Avenue along the east edge of the Project Area. The dwellings visible are off the Project Area.



Phase I ESA

Blue Water Bridge Plaza

Photo No.	Date	
17	May 3, 2022	
View of the buil southwest corn Avenue and (al Mansfield Stree was a former di earlier, a forme	er of Pine Grove bandoned) et. This facility ry cleaner and	



Phase I ESA

Blue Water Bridge Plaza


Photo No.	Date	
19	May 3, 2022	and a street
View of the forr office building of part of the Proju northwest corne Avenue and (al Avenue.	on the southeast ect Area at the er of Scott	

Photo No.	Date	
20	May 3, 2022	
View looking no Avenue across central part of t	orth from Scott the south- he Project Area.	

Phase I ESA

Blue Water Bridge Plaza

Photo No.	Date	
21	May 3, 2022	
View looking no the southwest p Project Area. T ramps to the br exit are in the b	The I-69/I-94 idge and local	



Phase I ESA

Blue Water Bridge Plaza






Phase I ESA

Blue Water Bridge Plaza

Photo No.	Date	
25	May 3, 2022	Þ
abandoned ram the northwest of Project Area. T is the ramp from bridge plaza an	orner of the The road at right n I-94 to the Ind the building r background is	




Phase I ESA

Blue Water Bridge Plaza

#31000318.000

Photo No.	Date	
27	May 3, 2022	
View of the forr blower building transformer visi is no longer use the electrical su visible at the let photograph.	. The ible in the photo ed. The edge of ibstation is	




Another view of the Detroit Edison substation and building immediately north of the bridge plaza.



Phase I ESA

Blue Water Bridge Plaza

Photo No.	Date	
29	May 3, 2022	
Drums and pile situated at the v parking area so bridge plaza. T contain soil cutt during geoteche activities.	west end of the buth of the The drums tings generated	





Phase I ESA

Blue Water Bridge Plaza

Sector State	State the the target

Photo No.	Date	- Andrew
32	May 3, 2022	
Another possib hoist or pit in th area of the forn Dairy Truck Sto	ne former garage ner London	

Phase I ESA

Blue Water Bridge Plaza

Photo No.	Date	
33	May 3, 2022	
View looking w Avenue under f Bridge approac ground entranc Water Plaza.	the Blue Water h and the	



Phase I ESA

Blue Water Bridge Plaza

Photo No.	Date	
35	July 20, 2022	Jul 20, 2022 at 12:18:03 PM 2703 Pine Grove Ave
Looking south a grassy part of the segment of the The Pennzoil fa the background the Project Area	he northern Project Area. acility visible in I is adjacent to	Port Huron MI 4 8060 United States






Phase I ESA

Blue Water Bridge Plaza


Photo No.	Date	
37	July 20, 2022	Jul 20, 2022 at 12:28:48 PM 2703 Pine Grave Ave
	truction storage thern portion of	Port Huron MI 48060 Uhited States



Phase I ESA

Blue Water Bridge Plaza

Photo No.	Date	
39	July 20, 2022	Jul 20, 2022 at 12:27:16 PM 1719 Hancock St
View looking we northern portion Area. The Pen the background west of the Pro	n of the Project nzoil facility in I is immediately	Port Huron MI 48060 United States





Phase I ESA

Blue Water Bridge Plaza

Photo No.	Date	
41	July 20, 2022	Jul 20, 2022 at 12:17:38 PM 2703 Pine Grove Ave
View looking ad	cross Riverview north end of the the adjacent	2703 Pine Grove Ave Port. Huron MI 48060 United States



Phase I ESA

Blue Water Bridge Plaza


Photo No.	Date	
43	August 11, 2022	
portion of the F of 10 th Avenue. dwellings in the	of an auto	Port Huron MI 48060 United States



Phase I ESA

Blue Water Bridge Plaza

Photo No.	Date	
45	August 11, 2022	Too Territ Ave
Area, including (foreground) ar Avenue (farthe station in the ba immediately ad Project Area, a contamination	art of the Project 10 th Avenue nd Pine Grove r back). The gas ackground is ljacent to the nd from this facility end under Pine	Port Huron Mil 48060 Striked States

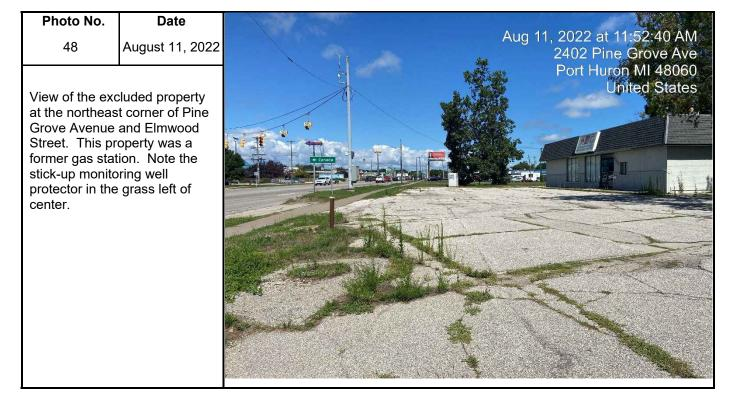




Phase I ESA

Blue Water Bridge Plaza


Photo No.	Date	
47	August 11, 2022	
View looking no Elmwood Stree of the Project A customs plaza.	t at the portion rea north of the	Optimized States



Phase I ESA

Blue Water Bridge Plaza

Photo No.	Date	
49	August 11, 2022	Aug 11, 2022 at 11:56:09 AM 2402 Pine Grove Ave
at the northeas Grove Avenue Street. Anothe station was situ background at corner of Pine and Church Sta the background	cluded property at corner of Pine and Elmwood er former gas uated in the the southeast Grove Avenue reet (visible in d). The Cawood Honda facility in d at right is	Port Huron MI 48060 United States



Phase I ESA

Blue Water Bridge Plaza

Photo No.	Date	
51	August 23, 2022	Aug 23, 2022 at 9:30:46 AM 2001–2199 Riverside Dr
View looking no Riverside Drive at right) on the of the Project A	e (partially visible southwest part	Port Huron MI 48060 United States






Phase I ESA

Blue Water Bridge Plaza

Photo No.	Date	
53	August 23, 2022	Aug 23, 2022 at 9:32:39 AM Riverside Dr
View looking up from Scott Ave bridge over the the southwest p Project Area.	nue near the Black River on	Ort Huron MI 43060 United States



Phase I ESA

Blue Water Bridge Plaza

Photo No.	Date	
55	August 23, 2022	
View looking northwest toward the intersection of Riverside Drive and Scott Avenue on the northwest tip of the southwest part of the Project Area.		Port Huron MI 48060 United States

