

## Michigan State Police Criminal Justice Information Center



## 2021 Crime in Michigan Annual Report



Michigan Department of State Police Criminal Justice Information Center Michigan Incident Crime Reporting Unit

### **Sections**

1 Introduction 2	The Michigan Incident Crime Reporting Program Counting Crime Notes About the Data and Updates Starting 2021 Public Act 319  Agency Participation  Tribal Agencies Participating Agencies Non-Participating Agencies	Page 5 Page 7 Page 8 Page 10 Page 10 Page 10
Agency Information	County and City/Township Crime Counts  Full-Time Law Enforcement Employee Counts	Page 12
Michigan Crime at a Glance	Michigan Index Crimes and Rates Statewide Crimes at a Glance Statewide Crime Clearance Statewide Arrested Persons	Page 16 Page 19
4 Index Crime Breakdown	Reports by Index Crime  Murder/Non-Negligent Manslaughter  Rape  Robbery  Aggravated Assaults  Burglary  Larceny  Motor Vehicle Theft	Page 24 Page 29 Page 34 Page 37 Page 43 Page 44
<b>5</b> Additional Reports	Additional Reports	Page 53 Page 62 Page 66 Page 68
6 Appendix	Offense File Class Hierarchy Mapping Full Year Submissions by County Partial Year Submissions by County Data Element Version Change Log	Page 73 Page 83

#### Section 1:

### The Michigan Incident Crime Reporting Program (MICR)

#### Incident Based Reporting - Collection of Data

In 1989, the Federal Bureau of Investigation (FBI) Uniform Crime Reporting (UCR) implemented the National Incident Based Reporting System (NIBRS). The Michigan Incident Crime Reporting (MICR) program is Michigan's version of NIBRS. The MICR system was established and certified by the FBI in 1994. In 2005, it became the only method of collecting crime data from all of Michigan's law enforcement agencies.

Crime data is collected at the local agency level in the form of police reports. A subset of the data collected at the local level is forwarded to the MICR program, in accordance with MICR system specifications, and is used to produce the annual *Crime in Michigan* report. MICR then forwards a subset of the data it collects from local agencies to the FBI's NIBRS database in accordance with NIBRS system specifications. That subset of data is used to produce national annual reports of crime.



#### Comparing Local, State and Federal Crime Collections and Statistical Reports

As of 2021, the FBI publishes state and national crime datasets to the Crime Data Explorer (CDE) application. The CDE includes a combination of Summary Reporting System (SRS) and NIBRS data views and downloadable tables.

The SRS data is derived from the legacy summary-based UCR collection, which collected complete data from ten offenses (Part 1 Crimes) and only arrest data for an additional 30 offenses. MICR's incident-based data is converted to summary-based data for inclusion in these views on the CDE.

The NIBRS data is derived from the contemporary incident-based UCR collection, which collects complete data on 23 Group A offense categories made up of 52 specific offenses and collects arrest data on seven additional Group B offenses. Group A is considered a more serious crime while Group B is less serious. MICR collects the same data elements on Group A and Group B; NIBRS only collects arrest data for Group B.

MICR collects complete data on 107 offenses: 67 Group A offenses and 40 Group B offenses. When it submits data to the NIBRS program, MICR rolls up these 67 Group A offenses into the corresponding 52 NIBRS Group A offenses and submits only arrest data for Group B offenses.

To satisfy the requests and needs of the state of Michigan as well as local Michigan communities, and to provide a more complete picture of crime in our state, the MICR program collects more offense file classes and crime data elements than the FBI's National Incident Based Reporting System (NIBRS) program. The additional offenses collected by MICR are grouped into broader NIBRS offenses when submitted to the FBI. Because of this, crime counts for Michigan displayed in federal reports may differ from crime counts displayed in our state's *Crime in Michigan* annual report. For example, MICR collects data for Robbery and Carjacking under two distinct offenses; Carjacking is a sub-category of Robbery. NIBRS does not have an offense code dedicated to Carjacking. In instances where both a Robbery and a Carjacking occurred during the same incident, but to separate victims, MICR would collect one offense for Robbery and one offense for Carjacking. When that incident is forwarded to

NIBRS, and because NIBRS does not allow for multiple of the same offense code on the same incident, only the Robbery offense is forwarded. In this instance, MICR would collect and report two offenses while NIBRS would only collect and report one.

As seen on page nine, some Tribal Agencies submit crime data directly to the FBI. While the FBI will include this data in its statewide statistical reports for Michigan, the data is not included in MICR's annual *Crime in Michigan* report.

Technical barriers to submissions, including transition periods for local agencies to move to a new records management system, a failure to update system specifications to meet MICR requirements, and the rejection of incident submissions that did not meet MICR or NIBRS specifications (if not resolved and resubmitted before state or federal data deadlines) are also sources of differences between local, state and federal data publications.

For SRS data views and downloads on the CDE, the FBI uses an estimation process whereby it estimates complete offense counts for agencies it determines did not submit a full year of data. MICR reports only data that was submitted. As of the release of this publication, the FBI does not perform the same estimation for NIBRS data views and downloads on the CDE.

Crime counts may differ between local, state, and federal data collections for a variety of reasons, including technical barriers with data transfer, crime counting methodology, reporting dates, and collected data elements and offenses. The submission deadline for 2021 crime data to be published/included in the annual report was March 1, 2022.

As of 2021, the MICR program is utilizing a new FBI data portal to compare its state collection of crime data to the NIBRS collection to better ensure consistency. This new process will allow the state to better align its database with federal crime collections.

#### FBI's Caution in Ranking

Consumers of this data are discouraged from ranking individual jurisdictions, as doing so may lead to incomplete analysis creating misleading perceptions. For more information on this topic, see the FBI's "Uniform Crime Reporting Statistics: Their Proper Use."

## Section 1: Counting Crime

#### **Count Methodology for this Annual Report**

**Crime counts** are dependent on crime category:

- Crimes Against <u>Persons</u> based on victim counts using a hierarchy; only the most serious crime per victim is counted when victims are connected to multiple offenses
- Crimes Against <u>Property</u> based on offense counts, except:
  - Burglary offenses (22001 and 22002) count the number of premises entered for each burglary offense
  - Motor Vehicle Theft (24001) counts the sum of attempted motor vehicle thefts plus the number of vehicles stolen for each completed motor vehicle theft
- Crimes Against <u>Society</u> based on offense counts
- Crimes Against All Other based on offense counts

**Victim counts** based on victim counts using a hierarchy; only the most serious crime per victim is counted when victims are connected to multiple offenses.

Offense counts reflect the total number of offenses submitted for each offense file class.

**Incident counts** reflect the total number of incidents for each offense file class based on an offense hierarchy; only the most serious offense is counted when the incident has multiple offenses.

#### **Examples of Crime Counts**

Example 1: An individual is raped and then murdered

- Murder is a higher ranked offense then rape
- The rape is NOT included in total rapes
- One murder is counted

Example 2: An individual is raped, robbed, and then murdered

- Murder is a higher ranked offense then rape; rape is not counted
- Robbery (crime against property; hierarchy not used) is counted
- One murder and one robbery are counted

Example 3: One individual is raped, and a second individual is assaulted in one incident

- Rape is counted for individual one
- Aggravated assault is counted for individual two
- One rape and one aggravated assault are counted

Example 4: Two individuals are victims of larceny in one incident

One larceny is counted

### MICR Offense File Classes to SRS Index Crime Map

SRS Index Crime	MICR Offense File Classes					
Violent Crimes						
Murder	09001 - Murder/Nonnegligent Manslaughter (Voluntary)					
Rape	11001 - Sexual Penetration Penis/Vagina CSC 1st					
	11002 - Sexual Penetration Penis/Vagina CSC 3rd					
	11003 - Sexual Penetration Oral/Anal CSC 1st					
	11004 - Sexual Penetration Oral/Anal CSC 3rd					
	11005 - Sexual Penetration Object CSC 1st					
	11006 - Sexual Penetration Object CSC 3rd					
Robbery	12000 - Robbery					
	12001 - Carjacking					
Aggravated Assault	13002 - Aggravated/Felonious Assault					
	13004 - Non-Fatal Shooting					
<b>Property Crimes</b>						
Burglary	22001 - Burglary Forced Entry					
	22002 - Burglary Entry Without Force (Intent)					
Larceny	23001 - Larceny Pocketpicking					
	23002 - Larceny Pursesnatching					
	23003 - Larceny Theft from Building					
	23004 - Larceny Theft from Coin Operated Machine/Device					
	23005 - Larceny Theft from Motor Vehicle					
	23006 - Larceny Theft of Motor Vehicle Parts/Accessories					
	23007 - Larceny Other					
	30002 - Retail Fraud Theft					
	30004 - Retail Fraud Organized Crime					
Motor Vehicle Theft	24001 - Motor Vehicle Theft					

## Section 1: Notes About the Data and Updates Starting 2021

Each year, MICR data is "frozen" on a specific date to create the annual *Crime in Michigan* report. This publication's frozen date was March 1, 2022. Any new or updated crime data submitted to the MICR database after the "frozen" date is not included in the report.

In this report, 2021 and 2020 population estimates listed for individual cities and agencies were provided by the FBI. These estimates are used to determine the crime rates listed in this report. The population counts rely on U.S. Census Bureau data to create approximations of the population served within the "jurisdiction" of the primary law enforcement agency of each city. In some cases, the population used to estimate "jurisdiction" may not align precisely with the population living within that city's geographic boundaries. Because of this, populations and crime rates produced in the Secure Cities Report are meant to provide a general understanding of crime per-capita for each city as well as changes from one year to the next.

Beginning this year, the MICR program is providing updated counts of prior year crimes in tables displaying year comparisons. In previous annual reports, all yearly counts were static snapshots taken directly from prior year annual reports. They did not include updates reflecting new crimes reported, crimes determined to be unfounded or misreported and consequently deleted from the database, crimes with updated offenses, or crimes showing updated arrests since the annual report's frozen date. In this 2021 *Crime in Michigan* annual report, all prior year crime counts are updated through the frozen date of this report, March 1, 2022. This change offers a more accurate picture of crime reported to law enforcement agencies in the state of Michigan.

#### Additional changes to this year's report:

- Offense 22003 was recategorized from "Crimes against All Other" to "Crimes against Property"
- Offenses 38003 and 53002 were recategorized from "Crimes against All Other" to "Crimes against Society"
- Previous labels displaying "Gender" now display "Sex"
- Supplemental reports referring to city/township codes have an additional tab displaying City/Twp
  codes that span county boundaries. (Note: Any use of City/Township in this report or the
  supplemental reports could refer to a City, Township, Village, College Campus, or other
  Unincorporated area)

Agencies unable to submit complete data by March 1, 2022, will show artificially low crime counts in this report. This may be due to agencies experiencing a disruption in their crime submission process or transition to a new records management system. Users are cautioned against performing trend analysis or ranking agencies/cities, especially for those agencies/cities that indicate a significant increase or decrease in yearly crime counts. When analyzing crime changes, one should consider missing data, population density/composition/stability, urbanization, modes of transportation, economic conditions, cultural characteristics, family cohesiveness, climate, strength and policies of the criminal justice system, and crime reporting practices of the citizenry.

When used properly, the data provided in this report can significantly contribute to management and planning activities at local, state, and federal levels, especially by state officials, law enforcement agencies, the legislature, and nonprofit organizations. Questions on the proper use of MICR statistics can be directed to the MICR Unit at <a href="MICRMail@michigan.gov">MICRMail@michigan.gov</a>. More information on the MICR program can be found on the MICR website: <a href="https://www.michigan.gov/crs">https://www.michigan.gov/crs</a>.

## Section 1: Public Act 319 of 1968

#### **UNIFORM CRIME REPORTING SYSTEM, ACT 319 of 1968**

AN ACT to provide a uniform crime reporting system; to provide for the submitting of such report to the department of state police; to require submission of the report by certain police agencies; to require the reporting on wanted persons and stolen vehicles; to require the reporting of information regarding certain persons and unidentified bodies of deceased persons; to prescribe certain powers and duties of law enforcement agencies; and to vest the director of the department of state police with certain authority. **History:** 1968, Act 319, Imd. Eff. July 3, 1968;—Am. 1985, Act 204, Eff. Mar. 1, 1986

#### 28.251 Uniform crime reports; duties of police departments to file, contents.

Sec. 1. The police department of each city or village, any duly constituted police department of a township, and the sheriff's department of each county, once each month upon a date and form prescribed and furnished by the director of the department of state police, shall forward to the department of state police a crime report. Each reporting department shall report only on cases within its jurisdiction and upon which it is making, or has made, the primary police investigation. The report shall be called the uniform crime report and shall cover crimes reported and otherwise processed during the month preceding the month of the report. It shall contain the number and nature of offenses committed, the disposition of such offenses and such other information as the director of state police shall specify relating to the method, frequency, cause and prevention of crime. Under no circumstances shall the name of any person be reported. **History:** 1968, Act 319, Imd. Eff. July 3, 1968.

#### 28.252 Compilation of monthly uniform crime reports; use.

Sec. 2. Upon receipt of the monthly uniform crime reports from the reporting agencies, the department of state police shall prepare a statewide compilation of the statistics contained therein and the resulting statistical compilation shall be available to any governmental law enforcement agency in the state, the judiciary committees of the Michigan state senate and the Michigan state house of representatives, and the federal bureau of investigation, upon request. The statistics made available through the uniform crime report shall be used for the purpose of studying the causes, trends and effects of crime in this state and for intelligence upon which to base a more sound program of crime detection and prevention and the apprehension of criminals. **History:** 1968, Act 319, Imd. Eff. July 3, 1968.

#### 28.253 Voluntary crime reports; inclusion in compilation.

Sec. 3. Any governmental police agency, not falling within the description of those required to submit the monthly uniform crime report set forth in section 1, which desires to submit such a report, shall be furnished with the proper forms by the department of state police. When a report is received by the department of state police from a governmental police agency not required to make such report, the information contained therein shall be included within the monthly compilation provided for in section 2. **History:** 1968, Act 319, Imd. Eff. July 3, 1968.

#### 28.254 Reports of wanted persons and stolen vehicles.

Sec. 4. The chief of police of each city or village and of each township having a police department, and the sheriff of each county within this state, shall report to the department of state police, in a manner prescribed by the department, all persons wanted by, and all vehicles stolen from, their primary police jurisdictions. The report shall be made as soon as is practical after the investigating department either ascertains that a vehicle is stolen or obtains a warrant for an individual's arrest or determines that they have reasonable grounds to believe that the individual committed a crime. In no case shall this time exceed 12 hours after the reporting agency determines that it has grounds to believe that a vehicle was stolen or that the wanted person should be arrested. **History:** 1968, Act 319, Imd. Eff. July 3, 1968.

#### 28.255 Reports of apprehension or recovery.

Sec. 5. When at any time after making a report required by section 4 it is determined by the reporting agency that a person is no longer wanted because of his apprehension, or any other factor, and when a vehicle reported stolen under section 4 is recovered, the chief of police or sheriff of the reporting agency shall immediately notify the department of state police in a manner prescribed by the department. **History:** 1968, Act 319, Imd. Eff. July 3, 1968.

#### 28.256 Inapplicability of act as to traffic misdemeanors.

Sec. 6. The provisions of this act do not apply to misdemeanor traffic cases or to persons wanted for misdemeanor traffic offenses, or for the violation of any city, village or township ordinance. The provisions of this act shall not be construed to in any way affect existing or future laws and procedures governing the reporting of persons wanted for traffic law violations or for the violation of city, village or township ordinances. **History:** 1968, Act 319, Imd. Eff. July 3, 1968.

#### 28.257 Domestic violence incidents; report to state police; contents.

- Sec. 7. The chief of police of each city or village, the chief of police of each township having a police department, and the sheriff of each county within this state shall report to the department of state police, in a manner prescribed by the department, the following information related to domestic violence incidents:
- (a) The number of assaults reported that involve an adult and a minor and the disposition of those offenses.
- (b) The number of assaults reported that involve either 2 male adults or 2 female adults and the disposition of those offenses.
- (c) The number of assaults reported that involve 1 male adult and 1 female adult and the disposition of those offenses.
- (d) The number of crimes reported that involve an individual and his or her spouse, his or her former spouse, an individual with whom he or she has had a child in common, an individual with whom he or she has or has had a dating relationship, or an individual who resides or has resided in the same household; and the disposition of those offenses. As used in this subdivision, "dating relationship" means that term as defined in section 2950 of the revised judicature act of 1961, 1961 PA 236, MCL 600.2950.
- (e) Other statistics the director of the department of state police considers necessary to obtain accurate and reliable data on the incidence of domestic violence in this state. **History:** Add. 1978, Act 319, Imd. Eff. July 10, 1978;—Am. 2001, Act 191, Eff. Oct. 1, 2002.

#### 28.257a Crimes motivated by prejudice or bias; report.

Sec. 7a. The chief of police of each city or village, the chief of police of each township having a police department, and the sheriff of each county within this state shall report to the department of state police, in a manner prescribed by the department, information specified under section 1 related to crimes motivated by prejudice or bias based upon race, ethnic origin, religion, gender, or sexual orientation. **History:** Add. 1991, Act 172, Eff. Mar. 30, 1992

28.258, Sec. 8. DOES NOT APPLY TO UCR.

## Section 2: Agency Participation

In 2021, Michigan had 567 active law enforcement agencies in "MICR reporting" status. Of these 567 agencies, 530 submitted full or partial 2021 crime data to the MICR program before March 1, 2022. The remaining 37 agencies did not submit any 2021 crime data to the MICR program. Agencies that report thru another agency are not included in this section. Railroads that do not participate are not included in the non-participating count or overall state agency count.

#### **Tribal Agencies**

Tribal agencies are not required by law to submit their crime data to the MICR program. The five that contributed data to MICR in 2021 are included in the overall state count and full participation count, noted in the prior paragraph. Data submitted directly to the FBI is not included in this annual report. The five tribal agencies that submitted directly to the FBI, and the two that did not submit to either the FBI or the MICR program, are not included in the non-participating count or overall state agency count.

Did not report 2021 data to MICR or the FBI	
MI4596900	Grand Traverse Tribal
MIDI05200	Sault Ste. Marie Tribal
Submitted 2021 crime data to the MICR program	
MIDI07000	Nottawaseppi Huron Band of Potawatomi
MI5596800	Hannahville Tribal
MIDI05400	Bay Mills Tribal
MIDI06000	Little River Band of Ottawa Indians
MIDI03000	Gun Lake Tribal
Submitted crime data directly to the FBI	
MI2796700	Lac Vieux Desert Tribal
MIDI05000	Keweenaw Bay Tribal
MIDI05300	Saginaw Chippewa Tribal
MIDI00900	Pokagon Tribal
MIDI05500	Little Traverse Bay Bands of Odawa Indians

#### **Participating Agencies**

For a list of the 444 non-tribal agencies that submitted a complete 12 months of data, <u>click here</u>. For a list of the 81 non-tribal agencies that submitted partial year data, <u>click here</u>.

#### **Non-Participating Agencies**

The below table displays the 37 agencies, by county, that were in "MICR reporting" status but did not submit any 2021 data.

Antrim	
MI0524500	Bellaire Police Department
MI0530400	Central Lake Police Department
MI0537500	Elk Rapids Police Department
MI0554800	Mancelona Police Department
Baraga	
MI0723200	Baraga Police Department
MI0751800	L'Anse Police Department
Barry	
MI0841000	Freeport Police Department
MI0883200	Woodland Township Police Department
Bay	
MI0966800	Pinconning Police Department

Berrien	
MI1141800	Galien Police Department
Cass	
MI1420100	Silver Creek Township Police Department
Dickinson	
MI2212200	Dickinson County Sheriff's Office
MI2249200	Iron Mountain Police Department
MI2250700	Kingsford Department of Public Safety
MI2262600	Norway Police Department
Eaton	
MI2324700	Bellevue Police Department
MI2368100	Potterville Police Department
Genesee	
MI2578200	Thetford Township Police Department
Hillsdale	
MI3069200	Reading Police Department
Ionia	
MI3451500	Lake Odessa Police Department
Iron	
MI3613600	Iron County Sheriff's Office
MI3633800	Crystal Falls Police Department
Kalkaska	
MI4089200	Garfield Township Police Department
Lake	
MI4314300	Lake County Sheriff's Office
Menominee	
MI5515500	Menominee County Sheriff's Office
Monroe	
MI5815800	Monroe County Sheriff's Office
MI5828700	Carleton Police Department
MI5835700	Dundee Police Department
MI5838100	Erie Township Police Department
MI5854100	Luna Pier Police Department
MI5859000	Monroe Police Department
MI5875000	South Rockwood Police Department
Montcalm	Harris Taymahin Dalias Danartmant
MI5937100	Home Township Police Department
Osceola	Occasio County Chariffo Office
MI6716700	Osceola County Sheriff's Office
Roscommon	Bassamman County Chariffle Office
MI7217200	Roscommon County Sheriff's Office
Tuscola MIZO41500	Cagatawa Palias Danartment
MI7941500	Gagetown Police Department
Van Buren	Lawrence Police Department
MI8052300	Lawrence Police Department

## Section 2: County and City/Township Crime Counts

#### County

Many agencies have jurisdiction in more than one county. In 2021, the below agencies submitted at least one incident for more than one county. When reviewing the Offenses and Arrests by County/Agency tables found in the supplemental reports and not in this publication, users should consider the same agency's crime data may be displayed across multiple counties depending on the county the crime occurred for the below listed agencies.

Agency Name	Counties with 2021 data
Burton Police Department	Genesee and Oakland
Clare Police Department	Clare and Isabella
Columbia Township Police Department	Jackson and Lenawee
Department of Natural Resources	All but Calhoun, Gratiot, and Keweenaw
East Lansing Police Department	Clinton and Ingham
Grand Valley State University Police Department	Kent and Ottawa
Great Lake Central Railroad Police Department	Clare, Grand Traverse, Gratiot, Isabella,
Grosse Pointe Shores Department of Public Safety	Macomb and Wayne
Hannahville Indian Comm Police	Delta, Genesee, and Menominee
Hesperia Police Department	Newaygo and Oceana
Holland Department of Public Safety	Allegan and Ottawa
Lansing Community College Department of Public Safety	Eaton and Ingham
Lansing Police Department	Clinton, Eaton, and Ingham
Lennon Police Department	Genesee and Shiawassee
Little River Band Ottawa Indians Tribal Police Department	Manistee, Mason, Montmorency, and Muskegon
Mackinaw City Police Department	Cheboygan and Emmet
Michigan State Police	All Counties
Milan Police Department	Monroe and Washtenaw
Northville Police Department	Oakland and Wayne
Traverse City Police Department	Grand Traverse and Leelanau
University of Michigan Police Department – Ann Arbor	Livingston, Oakland, Washtenaw, and Wayne

#### **City/Township**

Several Michigan areas span county boundaries. When appearing in supplemental reports, users must add counts together across each county the area appears to get a complete crime/offense/arrest count. Please note that any use of "City/Township" in this report or the supplemental reports could refer to a City, Township, Village, College Campus, or other Unincorporated area.

City/Township		Cou	ınties	
Clare	Clare	Isabella		
East Lansing	Clinton	Ingham		
GMI Engineering & Management Institute	Genesee	Wayne		
Grand Ledge	Clinton	Eaton		
Holland	Allegan	Ottawa		
Kellogg Community College	Barry	Branch	Calhoun	
Lansing	Clinton	Eaton	Ingham	
Lansing Community College	Clinton	Eaton	Ingham	Livingston
Lennon	Genesee	Shiawassee		
Memphis	Macomb	St Clair		
Niles	Berrien	Cass		
Ovid	Clinton	Shiawassee		
Richmond	Macomb	St Clair		
Saginaw Valley State University	Bay	Midland	Saginaw	
South Haven	Allegan	Van Buren		
Stoney Creek Park	Macomb	Oakland		
Traverse City	Grand	Leelanau		
Union City	Branch	Calhoun		

#### Section 2:

### **Full-Time Law Enforcement Employee Counts**

Every year, our state submits the Full-Time Law Enforcement Employee Counts (FTLEEC) to the FBI's collection. Data represents each agency's employee counts as of October 31, 2021. If agencies do not submit updated FTLEEC data, prior year numbers are utilized.

Note: Agencies do not need to submit crime data to be included in the FTLEEC collection.

Agency Type	Male Officer	Female Officer	Officer Total	Male Civilian	Female Civilian	Civilian Total	Male Total	Female Total	Grand Total
State	1,928	198	2,126	440	662	1,102	2,368	860	3,228
County	4,013	631	4,644	2,009	1,313	3,322	6,022	1,944	7,966
Local	9,458	1,583	11,041	629	1,670	2,299	10,087	3,253	13,340
Tribal	60	3	63	0	9	9	60	12	72
Total:	15,459	2,415	17,874	3,078	3,654	6,732	18,537	6,069	24,606

#### **Yearly Comparison**

Year	Total Participating Agencies	Officers	Civilian	Grand Total
2021	533	17,874	6,732	24,606
2020	532	17,998	6,987	24,985
2019	547	18,068	6,995	25,063

## Section 3: Michigan Index Crimes and Rates

The FBI, as part of its SRS reporting views, tracks Part 1 Index Violent and Property crimes. Violent Index crimes consist of Murder, Rape, Robbery, and Aggravated Assault. Property Index crimes consist of Burglary, Larceny, Motor Vehicle Thefts, and Arson. This annual report uses hierarchical counting rules and groups offense file classes into the corresponding Index Crime categories in order to simulate the Index Crime Reports published by the FBI's SRS *Crime in the United States*.

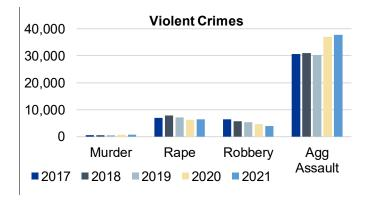
<u>Note</u>: Because the most recent FBI Crime in the United States reports do not include Arson in their calculation of property crime rates, Arson is not included as an index crime in this report.

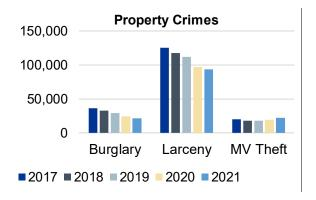
#### 2021 Summary:

- Violent crime increased 0.3% from 2020 and increased 9.2% since 2017
  - Murder decreased from 2020, but was higher than 2017, 2018, and 2019
  - o Robbery decreased steadily over the five-year period
  - o Rape continued to decrease since 2018
  - Aggravated Assault continued to increase since 2019
- Property crime decreased 2.4% from 2020 and decreased 24.3% since 2017
  - o Burglary and Larceny have steadily decreased in the last five-years
  - Motor Vehicle Thefts have been increasing since 2018

#### **Violent and Property Index Crime Counts 2017-2021**

Offense	2017	2018	2019	2020	2021	2 Year Change	5 Year Change
Murder/Non-Negligent Manslaughter	572	559	574	760	746	-14 (-1.8%)	174 (30.4%)
Rape	7,039	7,790	7,067	6,234	6,367	133 (2.1%)	-672 (-9.5%)
Robbery	6,484	5,650	5,335	4,589	4,016	-573 (-12.5%)	-2,468 (-38.1%)
Aggravated Assault	30,583	31,049	30,290	37,031	37,649	618 (1.7%)	7,066 (23.1%)
Total Violent Crimes:	44,678	45,048	43,266	48,614	48,778	164 (0.3%)	4,100 (9.2%)
% Change from Previous Year:	1.0%	0.8%	-4.0%	12.4%	0.3%		
Burglary	36,190	32,457	28,866	24,470	21,466	-3,004 (-12.3%)	-14,724 (-40.7%)
Larceny	125,249	117,582	112,093	96,731	93,733	-2,998 (-3.1%)	-31,516 (-25.2%)
Motor Vehicle Theft	19,683	17,961	18,121	19,293	21,909	2,616 (13.6%)	2,226 (11.3%)
Total Property Crimes:	181,122	168,000	159,080	140,494	137,108	-3,386 (-2.4%)	-44,014 (-24.3%)
% Change from Previous Year:	-4.0%	-7.2%	-5.3%	-11.7%	-2.4%		





Note: The Violent and Property crime graphs above use different scales.

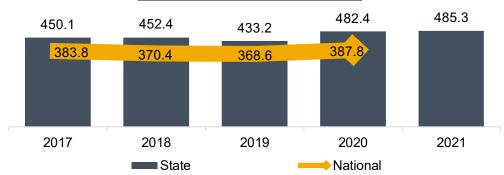
#### **Violent and Property Index Crime Rates 2017-2021**

Offense	2017	2018	2019	2020	2021
Murder/Non-Negligent Manslaughter	5.8	5.6	5.7	7.5	7.4
Rape	70.9	78.2	70.8	61.9	63.3
Robbery	65.3	56.7	53.4	45.5	40.0
Aggravated Assault	308.1	311.8	303.3	367.5	374.6
Total Violent Crime Rate per 100,000:	450.1	452.4	433.2	482.4	485.3
% Change from Previous Year:	0.8%	0.5%	-4.2%	11.4%	0.6%
National Violent Crime Rate per 100,000*:	383.8	370.4	368.6	387.8	
Burglary	364.6	326.0	289.0	242.8	213.6
Larceny	1,261.9	1,180.8	1,122.4	959.9	932.6
Motor Vehicle Theft	198.3	180.4	181.4	191.4	218.0
Total Violent Crime Rate per 100,000:	1,824.8	1,687.2	1,592.9	1,394.2	1,364.1
% Change from Previous Year	-4.1%	-7.5%	-5.6%	-12.5%	-2.2%
National Property Crime Rate per 100,000*:	2,362.9	2,209.8	2,130.6	1,958.2	
Population**:	9,925,568	9,957,488	9,986,857	10,077,331	10,050,811

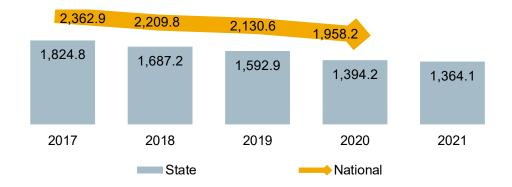
<sup>\*</sup>National rates were taken from the CIUS table one: https://crime-data-explorer.fr.cloud.gov/pages/downloads

<sup>\*\*</sup>Populations were taken from https://www.census.gov/quickfacts/MI





#### Property Crime Rates 2017 - 2021



Crime Rates compare the number of crimes in relation to the population counts provided by the U.S. Census Bureau and are defined as the number of crimes per 100,000 people. MICR counts include all received data while the FBI uses an estimation process on the state level for missing/incomplete summary data. FBI national crime statistics were unavailable for 2021.

## Section 3: Statewide Crimes at a Glance

The following table displays crime counts, victim counts, offense counts, and incident counts for all 107 MICR offense file classes, ordered by crimes against persons, crimes against property, crimes against society, and crimes against all others. (Click here to see changes in crime type categories)

**The "Crime Count"** column displays the official number of crimes by offense file class. The crime count is determined the following ways:

- Crimes Against <u>Persons</u> based on victim counts using a hierarchy; only the most serious crime
  per victim is counted when victims are connected to multiple offenses
- Crimes Against Property based on offense counts, except:
  - Burglary offenses (22001 and 22002) count the number of premises entered for each burglary offense
  - Motor Vehicle Theft (24001) counts the sum of attempted motor vehicle thefts plus the number of vehicles stolen for each completed motor vehicle theft
- Crimes Against <u>Society</u> and Crimes Against <u>All Other</u> based on offense counts

**The "Victims"** column counts are based on victim counts using a hierarchy; only the most serious crime per victim is counted when victims are connected to multiple offenses.

The "Offenses" column counts the total number of offenses submitted for each offense file class.

**The "Incidents"** column counts the total number of incidents for each offense file class based on an offense hierarchy; only the most serious offense is counted when the incident has multiple offenses.

	MICR Offense	Crime	Victims	Offenses	Incidents
	09001 - Murder/Nonnegligent Manslaughter (Voluntary)	746	746	686	686
	09002 - Negligent Homicide/Manslaughter (Involuntary)	86	86	80	80
	10001 - Kidnapping/Abduction	351	351	632	249
	10002 - Parental Kidnapping	192	192	142	130
	11001 - Sexual Penetration Penis/Vagina CSC 1st	3,065	3,065	2,907	2,906
	11002 - Sexual Penetration Penis/Vagina CSC 3rd	1,266	1,266	1,238	1,235
	11003 - Sexual Penetration Oral/Anal CSC 1st	1,050	1,050	954	928
	11004 - Sexual Penetration Oral/Anal CSC 3rd	475	475	462	450
	11005 - Sexual Penetration Object CSC 1st	313	313	298	293
e G	11006 - Sexual Penetration Object CSC 3rd	198	198	193	190
erson	11007 - Sexual Contact Forcible CSC 2nd	2,294	2,294	2,036	2,001
ď	11008 - Sexual Contact Forcible CSC 4th	2,841	2,841	2,615	2,596
	13001 - Non-Aggravated Assault	89,449	89,449	82,582	79,775
	13002 - Aggravated/Felonious Assault	36,229	36,229	29,471	29,296
	13003 - Intimidation/Stalking	18,746	18,746	17,456	17,215
	13004 - Non-Fatal Shooting	1,420	1,420	1,155	977
	36001 - Sexual Penetration Nonforcible Blood/Affinity	16	16	15	15
	36002 - Sexual Penetration Nonforcible Other	55	55	51	51
	64001 - Human Trafficking Commercial Sex Acts	33	33	30	28
	64002 - Human Trafficking Involuntary Servitude	6	6	5	4
	Total Crimes Against Person:	158,831	158,831	143,008	139,105
	12000 - Robbery	3,679	3,946	3,679	3,662
Property	12001 - Carjacking	337	386	337	328
edc	20000 - Arson	1,470	1,181	1,470	1,356
P	21000 - Extortion	601	567	601	535
	22001 - Burglary Forced Entry	17,493	14,526	16,235	15,701

	MICR Offense	<b>Crime Count</b>	Victims	Offenses	Incidents
	22002 - Burglary Entry Without Force (Intent)	3,973	3,846	3,744	3,624
	22003 - Burglary Entry w/out Authorization w/or w/out Force	2,441	1,978	2,441	1,883
	23001 - Larceny Pocketpicking	320	314	320	313
	23002 - Larceny Pursesnatching	335	334	335	330
	23003 - Larceny Theft from Building	10,928	9,497	10,928	10,626
	23004 - Larceny Theft from Coin Operated Machine/Device	133	66	133	131
	23005 - Larceny Theft from Motor Vehicle	18,966	19,787	18,966	18,810
	23006 - Larceny Theft of Motor Vehicle Parts/Accessories	11,004	8,569	11,004	10,809
	23007 - Larceny Other	31,867	27,432	31,867	31,343
	24001 - Motor Vehicle Theft	21,909	18,598	21,262	20,078
	24002 - Motor Vehicle as Stolen Property	3,490	2,916	3,490	3,309
	24003 - Motor Vehicle Fraud	225	116	225	216
	25000 - Forgery/Counterfeiting	2,316	692	2,316	2,191
>	26001 - Fraud False Pretense/Swindle/Confidence Game	15,477	13,340	15,477	15,156
ert	26002 - Fraud Credit Card/ATM	6,381	5,230	6,381	5,394
Property	26003 - Fraud Impersonation	2,406	2,271	2,406	2,352
Ф	26004 - Fraud Welfare	381	352	381	371
	26005 - Fraud Wire	1,388	1,278	1,388	1,358
	26006 - Fraud Bad Checks	1,543	572	1,543	1,374
	26007 - Fraud Identity Theft	6,673	6,753	6,673	6,442
	26008 - Fraud Hacking/Computer Invasion	291	236	291	276
	27000 - Embezzlement	1,606	147	1,606	1,554
	28000 - Recovery of Stolen Property	1,686	1,322	1,686	1,360
	29000 - Damage To Property	47,175	33,218	47,175	38,226
	30001 - Retail Fraud Misrepresentation	738	20	738	719
	30002 - Retail Fraud Theft	20,034	208	20,034	19,883
	30003 - Retail Fraud Refund/Exchange	238	6	238	222
	30004 - Retail Fraud Organized Crime	146	2	146	139
	51000 - Bribery	17	12	17	8
	Total Crimes Against Property:		179,718	235,533	220,079
	35001 - Violation of Controlled Substance	22,308	0	22,308	19,193
	35002 - Narcotic Equipment Violations	4,639	0	4,639	1,272
	36003 - Peeping Tom	132	129	132	121
	37000 - Obscenity	1,089	0	1,089	976
	38001 - Family Abuse/Neglect Nonviolent	5,216	6,435	5,216	4,789
	38002 - Family Nonsupport	318	116	318	311
	38003 - Family Other	1,761	1,733	1,761	1,595
	39001 - Gambling Betting/Wagering	28	0	28	27
	39002 - Gambling Operating/Promoting/Assisting	8	0	8	7
ety	39003 - Gambling Equipment Violations	1	0	1	1
Society	39004 - Gambling Sports Tampering	0	0	0	0
Š	39005 - Gambling, Other	0	0	0	0
	40001 - Commercialized Sex Prostitution	591	0	591	580
	40002 - Commercialized Sex Assisting/Promoting Prostitution	95	0	95	71
	40003 - Purchasing Prostitution	27	0	27	21
	41001 - Liquor License Establishment	88	0	88	85
	41002 - Liquor Violations Other	4,283	0	4,283	2,442
	42000 - Drunkenness	668	0	668	639
	52001 - Weapons Offense Concealed	11,788	0	11,788	10,347
	52002 - Weapons Offense Explosives	148	0	148	133
	52003 - Weapons Offense Other	6,167	0	6,167	4,975

	MICR Offense	<b>Crime Count</b>	Victims	Offenses	Incidents
	53001 - Disorderly Conduct	11,318	1,264	11,318	10,203
	53002 - Public Peace Other	8,078	3,780	8,078	7,792
≥	54002 - OUIL or OUID	27,273	808	27,273	24,710
Society	57001 - Trespass	9,753	3,856	9,753	8,183
ď.	63000 - Vagrancy	297	3	297	256
	72000 - Animal Cruelty	663	0	663	607
	Total Crimes Against Society:	116,737	18,124	116,737	99,336
	01000 - Sovereignty	2	1	2	2
	02000 - Military	2	2	2	2
	03000 - Immigration	127	91	127	91
	09003 - Negligent Homicide Vehicle/Boat	55	59	55	48
	09004 - Justifiable Homicide	36	36	36	36
	09005 - Officer Involved Shooting	20	19	20	19
	09006 - In-Custody Death	5	5	5	5
	14000 - Abortion	0	0	0	0
	22004 - Possession of Burglary Tools	127	18	127	18
	36004 - Sex Offense Other	2,567	1,904	2,567	2,336
	48000 - Obstructing Police	16,239	1,362	16,239	9,066
	49000 - Escape/Flight	1,395	4	1,395	1,089
	50000 - Obstructing Justice	42,829	3,038	42,829	35,778
Other	54001 - Hit And Run Motor Vehicle Accident	6,539	6,554	6,539	5,917
Ö	55000 - Health And Safety	11,828	5,420	11,828	11,233
	56000 - Civil Rights	36	38	36	34
	57002 - Invasion of Privacy Other	263	232	263	203
	58000 - Smuggling	296	0	296	159
	59000 - Election Laws	21	1	21	18
	60000 - Antitrust	0	0	0	0
	61000 - Tax/Revenue	120	2	120	113
	62000 - Conservation	2,336	201	2,336	2,198
	70000 - Juvenile Runaway	5,745	2,602	5,745	5,552
	73000 - Miscellaneous Criminal Offense	5,360	875	5,360	4,759
	75000 - Solicitation (All Crimes Except Prostitution)	112	63	112	112
	77000 - Conspiracy (All Crimes)	28	25	28	28
	Total Crimes Against Other:	96,088	22,552	96,088	78,816
	Total all Crimes:	609,323	379,225	591,366	537,336

## Section 3: Statewide Crime Clearance

The following table displays incident counts, incidents cleared, and clearance rate for all 107 MICR offense file classes, ordered by crimes against persons, crimes against property, crimes against society, and crimes against all others. (<u>Click here</u> to see changes in crime type categories)

**The "Incident Count"** column counts the total number of incidents for each offense file class based on an offense hierarchy; only the most serious offense is counted when the incident has multiple offenses.

**The "Incidents Cleared"** column counts the total number of incidents displayed in the Incident Count column that were cleared by arrest or exceptional clearance.

	MICR Offense	Incident Count	Incidents Cleared	Clearance Rate
	09001 - Murder/Nonnegligent Manslaughter (Voluntary)	686	288	42.0%
	09002 - Negligent Homicide/Manslaughter (Involuntary)	80	45	56.3%
	10001 - Kidnapping/Abduction	249	68	27.3%
	10002 - Parental Kidnapping	130	28	21.5%
	11001 - Sexual Penetration Penis/Vagina CSC 1st	2,906	671	23.1%
	11002 - Sexual Penetration Penis/Vagina CSC 3rd	1,235	316	25.6%
	11003 - Sexual Penetration Oral/Anal CSC 1st	928	201	21.7%
	11004 - Sexual Penetration Oral/Anal CSC 3rd	450	97	21.6%
	11005 - Sexual Penetration Object CSC 1st	293	64	21.8%
G	11006 - Sexual Penetration Object CSC 3rd	190	36	18.9%
Person	11007 - Sexual Contact Forcible CSC 2nd	2,001	425	21.2%
ď	11008 - Sexual Contact Forcible CSC 4th	2,596	618	23.8%
	13001 – Non-Aggravated Assault	79,775	38,001	47.6%
	13002 - Aggravated/Felonious Assault	29,296	13,072	44.6%
	13003 - Intimidation/Stalking	17,215	2,329	13.5%
	13004 - Non-Fatal Shooting	977	280	28.7%
	36001 - Sexual Penetration Nonforcible Blood/Affinity	15	1	6.7%
	36002 - Sexual Penetration Nonforcible Other	51	12	23.5%
	64001 - Human Trafficking Commercial Sex Acts	28	15	53.6%
	64002 - Human Trafficking Involuntary Servitude	4	0	0.0%
	Total Crimes Against Person:	139,105	56,567	40.7%
	12000 - Robbery	3,662	749	20.5%
	12001 - Carjacking	328	107	32.6%
	20000 - Arson	1,356	227	16.7%
	21000 - Extortion	535	19	3.6%
	22001 - Burglary Forced Entry	15,701	2,304	14.7%
	22002 - Burglary Entry Without Force (Intent)	3,624	535	14.8%
	22003 - Burglary Entry w/out Authorization w/or w/out Force	1,883	429	22.8%
Property	23001 - Larceny Pocketpicking	313	14	4.5%
dc	23002 - Larceny Pursesnatching	330	35	10.6%
P	23003 - Larceny Theft from Building	10,626	1,133	10.7%
	23004 - Larceny Theft from Coin Operated Machine/Device	131	19	14.5%
	23005 - Larceny Theft from Motor Vehicle	18,810	671	3.6%
	23006 - Larceny Theft of Motor Vehicle Parts/Accessories	10,809	206	1.9%
	23007 - Larceny Other	31,343	2,082	6.6%
	24001 - Motor Vehicle Theft	20,078	1,897	9.4%
	24002 - Motor Vehicle as Stolen Property	3,309	999	30.2%
	24003 - Motor Vehicle Fraud	216	35	16.2%

	MICR Offense	Incident Count	Incidents Cleared	Clearance Rate
	25000 - Forgery/Counterfeiting	2,191	334	15.2%
	26001 - Fraud False Pretense/Swindle/Confidence Game	15,156	620	4.1%
	26002 - Fraud Credit Card/ATM	5,394	385	7.1%
	26003 - Fraud Impersonation	2,352	54	2.3%
	26004 - Fraud Welfare	371	11	3.0%
	26005 - Fraud Wire	1,358	35	2.6%
	26006 - Fraud Bad Checks	1,374	203	14.8%
≥	26007 - Fraud Identity Theft	6,442	135	2.1%
Property	26008 - Fraud Hacking/Computer Invasion	276	11	4.0%
ğ	27000 - Embezzlement	1,554	505	32.5%
Ф	28000 - Recovery of Stolen Property	1,360	711	52.3%
	29000 - Damage To Property	38,226	3,759	9.8%
	30001 - Retail Fraud Misrepresentation	719	268	37.3%
	30002 - Retail Fraud Theft	19,883	6,837	34.4%
	30003 - Retail Fraud Refund/Exchange	222	71	32.0%
	30004 - Retail Fraud Organized Crime	139	83	59.7%
	51000 - Bribery	8	2	25.0%
	Total Crimes Against Property:	220,079	25,485	11.6%
	35001 - Violation of Controlled Substance	19,193	11,032	57.5%
	35002 - Narcotic Equipment Violations	1,272	880	69.2%
	36003 - Peeping Tom	121	20	16.5%
	37000 - Obscenity	976	196	20.1%
	38001 - Family Abuse/Neglect Nonviolent	4,789	883	18.4%
	38002 - Family Nonsupport	311	207	66.6%
	38003 - Family Other	1,595	136	8.5%
	39001 - Gambling Betting/Wagering	27	15	55.6%
	39002 - Gambling Operating/Promoting/Assisting	7	3	42.9%
	39003 - Gambling Equipment Violations	1	0	0.0%
	39004 - Gambling Sports Tampering	0	0	0.0%
	39005 - Gambling, Other	0	0	0.0%
>	40001 - Commercialized Sex Prostitution	580	63	10.9%
sietv	40002 - Commercialized Sex Assisting/Promoting Prostitution	71	34	47.9%
Soc		21	5	23.8%
0)	41001 - Liquor License Establishment	85	2	2.4%
	41002 - Liquor Violations Other	2,442	1,649	67.5%
	42000 - Drunkenness	639	200	31.3%
	52001 - Weapons Offense Concealed	10,347	8,706	84.1%
	52002 - Weapons Offense Explosives	133	26	19.5%
	52003 - Weapons Offense Other	4,975	1,409	28.3%
	53001 - Disorderly Conduct	10,203	3,426	33.6%
	53002 - Public Peace Other	7,792	708	9.1%
	54002 - OUIL or OUID	24,710	21,990	89.0%
	57001 - Trespass	8,183	1,856	22.7%
	63000 - Vagrancy	256	107	41.8%
	72000 - Animal Cruelty	607	128	21.1%
	Total Crimes Against Society:	99,336	53,681	54.0%
	01000 - Sovereignty	2	0	0.0%
Other	02000 - Military	2	0	0.0%
Ot	03000 - Immigration	91	26	28.6%
	09003 - Negligent Homicide Vehicle/Boat	48	24	50.0%

	MICR Offense	Incident Count	Incidents Cleared	Clearance Rate
	09004 - Justifiable Homicide	36	0	0.0%
	09005 - Officer Involved Shooting	19	0	0.0%
	09006 - In-Custody Death	5	0	0.0%
	14000 - Abortion	0	0	0.0%
	22004 - Possession of Burglary Tools	18	8	44.4%
	36004 - Sex Offense Other	2,336	479	20.5%
	48000 - Obstructing Police	9,066	4,101	45.2%
	49000 - Escape/Flight	1,089	810	74.4%
Other	50000 - Obstructing Justice	35,778	25,192	70.4%
ŧ	54001 - Hit And Run Motor Vehicle Accident	5,917	805	13.6%
	55000 - Health And Safety	11,233	1,291	11.5%
	56000 - Civil Rights	34	0	0.0%
	57002 - Invasion of Privacy Other	203	30	14.8%
	58000 - Smuggling	159	38	23.9%
	59000 - Election Laws	18	2	11.1%
	60000 - Antitrust	0	0	0.0%
	61000 - Tax/Revenue	113	18	15.9%
	62000 - Conservation	2,198	494	22.5%
	70000 - Juvenile Runaway	5,552	1,340	24.1%
	73000 - Miscellaneous Criminal Offense	4,759	1,313	27.6%
	75000 - Solicitation (All Crimes Except Prostitution)	112	17	15.2%
	77000 - Conspiracy (All Crimes)	28	7	25.0%
	Total Crimes Against Other:	78,816	35,995	45.7%
	Total all Crimes:	537,336	171,728	32.0%



#### 2021- Statewide Arrested Persons

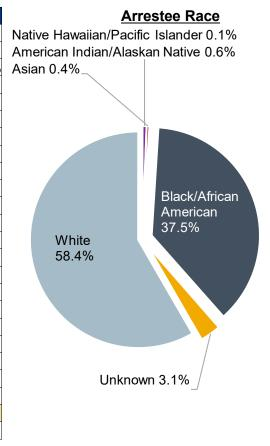


**Definition:** Arrested person counts are based on arrest data with an arrest date between January 1, 2021, to December 31, 2021.

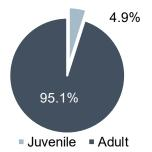
#### 2021 Summary:

- 155,312 individual arrests reported
- 17.1% were in the age group 25-29
- 58.4% of arrestees were White
- 73.5% of arrestees were Male

Arrestee Age	Female	Male	Total	Percent
<11	19	82	101	0.1%
11-12	188	392	580	0.4%
13-14	692	1,138	1,830	1.2%
15	417	947	1,364	0.9%
16	410	1,107	1,517	1.0%
17	535	1,637	2,172	1.4%
18	744	2,224	2,968	1.9%
19	926	2,543	3,469	2.2%
20	1,100	2,847	3,947	2.5%
21	1,268	3,385	4,653	3.0%
22	1,274	3,328	4,602	3.0%
23	1,292	3,446	4,738	3.1%
24	1,280	3,396	4,676	3.0%
25-29	7,144	19,400	26,544	17.1%
30-34	7,019	18,556	25,575	16.5%
35-39	5,737	14,529	20,266	13.0%
40-44	4,001	10,839	14,840	9.6%
45-49	2,602	7,455	10,057	6.5%
50-54	1,954	6,346	8,300	5.3%
55-59	1,346	5,117	6,463	4.2%
60-64	779	3,149	3,928	2.5%
>64	492	2,230	2,722	1.8%
Total:	41,219	114,093	155,312	100%
% Sex:	26.5%	73.5%	100%	



#### **Arrestee Age**



#### **Arrestee Race and Sex**

Arrestee Race	Female	Male	Total	Percent
White	25,937	64,721	90,658	58.4%
Black/African American	13,497	44,723	58,220	37.5%
Unknown	1,278	3,462	4,740	3.1%
American Indian/Alaskan Native	315	654	969	0.6%
Asian	156	476	632	0.4%
Native Hawaiian/Pacific Islander	36	57	93	0.1%
Total:	41,219	114,093	155,312	100%
% Sex:	26.5%	73.5%	100%	

## Section 4: Reports by Index Crime

#### Murder/Non-Negligent Manslaughter

- Definition and Summary
- Victim Age, Race, and Sex
- Location and Victim Circumstance
- Victim to Offender Relationship and Weapon Used
- Arrestee Age, Race, and Sex

#### Rape

- Definition and Summary
- Victim Age, Race, and Sex
- Location and Victim Injury
- Victim to Offender Relationship and Weapon Used
- Arrestee Age, Race, and Sex

#### **Robberv**

- Definition and Summary
- Location and Weapon Used
- Arrestee Age, Race, and Sex

#### **Aggravated Assaults**

- Definition and Summary
- Victim Age, Race, and Sex
- Victim Injury and Victim Circumstance
- Location
- Victim to Offender Relationship and Weapon Used
- Arrestee Age, Race, and Sex

#### Burglary

- Definition and Summary
- Location
- Arrestee Age, Race, and Sex

#### Larceny

- Definition and Summary
- Location
- Arrestee Age, Race, and Sex

#### **Motor Vehicle Theft**

- Definition and Summary
- Location
- Arrestee Age, Race, and Sex

#### **Data Element Notes:**

- Location of an incident reflects the most specific use of the location/building (example: if a larceny occurred in daycare located within a hospital, the location is daycare)
- Michigan's juvenile age was changed from "16 and under" to "17 and under" in 2021
- ✓ Tables for Location, Weapon, Victim Injury/Circumstance, and Victim to Offender Relationships will only display data elements with counts greater than zero
- ✓ Due to rounding, percent totals may not equal 100
- ✓ The arrest of one individual can clear multiple incidents
- ✓ For a full description of Data Elements please reference the MICR Manual



### 2021 - Murder/Non-Negligent Manslaughter



**Definition:** The FBI's UCR program has defined Murder as the willful killing of one human being by another. The classification of this offense is based solely on police investigation as opposed to the determination of a court, medical examiner, coroner, jury, or other judicial body. Deaths caused by negligence, suicide, accident, or justifiable homicide are not included in this offense category. This crime includes MICR offense file class 09001.

#### 2021 Summary:

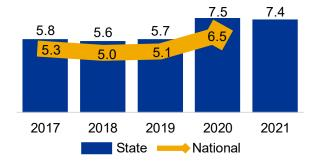
- 746 reported crimes, a 1.8% decrease from 2020
- · April and July had the highest counts; March had the lowest
- Sunday had the highest counts; Thursday had the lowest
- Crime rate was 7.4 for every 100,000 persons
- 42.0% clearance rate
  - 686 incidents reported
  - o 288 cleared by an arrest or exceptional clearance

#### **Crime Counts**

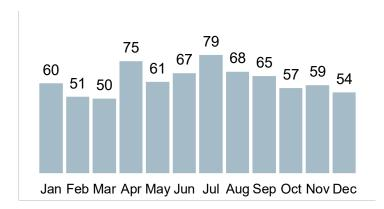
Year	Michigan Total	Percent Change	Michigan Rate	National Rate*
2017	572	1.1%	5.8	5.3
2018	559	-2.3%	5.6	5.0
2019	574	2.7%	5.7	5.1
2020	760	32.4%	7.5	6.5
2021	746	-1.8%	7.4	

<sup>\*</sup>FBI national crime statistics were unavailable for 2021

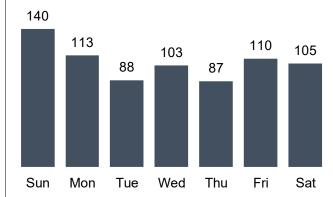
#### **Crime Rates**



#### **Crimes by Month**



#### **Crimes by Day**





### 2021 - Murder/Non-Negligent Manslaughter Victim Age, Race, and Sex



#### 2021 Summary:

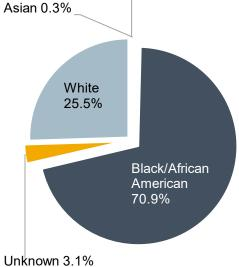
- 18.0% were between the ages 25 and 29
- 70.9% were Black/African American
- 77.2% were Male

#### **Victim Age and Sex**

Victim Age	Female	Male	Unknown	Total	Percent
Under 10	8	13	0	21	2.8%
10-14	5	1	0	6	0.8%
15-19	21	47	0	68	9.1%
20-24	16	94	0	110	14.7%
25-29	31	103	0	134	18.0%
30-34	23	87	0	110	14.7%
35-39	12	59	0	71	9.5%
40-44	8	49	0	57	7.6%
45-49	6	23	0	29	3.9%
50-54	11	25	0	36	4.8%
55-59	7	20	0	27	3.6%
60-64	7	20	0	27	3.6%
65-69	4	13	0	17	2.3%
70 & Over	7	19	0	26	3.5%
Unknown	1	3	3	7	0.9%
Total:	167	576	3	746	100%
% Sex:	22.4%	77.2%	0.4%	100%	

#### **Victim Race**

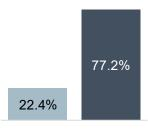
Native Hawaiian/Pacific Islander 0.1% American Indian/Alaskan Native 0.1%



#### **Victim Race and Sex**

Victim Race	Female	Male	Unknown	Total	Percent
Black/African American	88	441	0	529	70.9%
White	72	118	0	190	25.5%
Unknown	6	14	3	23	3.1%
Asian	1	1	0	2	0.3%
American Indian/Alaskan Native	0	1	0	1	0.1%
Native Hawaiian/Pacific Islander	0	1	0	1	0.1%
Total:	167	576	3	746	100%
% Sex:	22.4%	77.2%	0.4%	100%	

**Victim Sex** 



Female Male



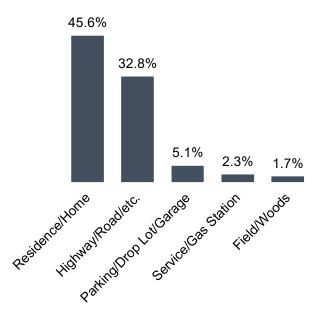
### 2021 – Murder/Non-Negligent Manslaughter Location and Victim Circumstance



#### 2021 Summary:

- 45.6% reported location Residence/Home
- 64.3% reported victim circumstance as Unknown Circumstances

#### **Top 5 Known Locations of Crime**



Victim Circumstance	Count	Percent
Unknown Circumstances	480	64.3%
Argument	121	16.2%
Other Circumstances	95	12.7%
Domestic Violence	21	2.8%
Gangland - Organized Crime	12	1.6%
Drug Dealing	9	1.2%
Other Felony Involved	6	0.8%
Assault on Law Enforcement	1	0.1%
Mercy Killing	1	0.1%
Total:	746	100%

Location of Crime	Count	Percent
Residence/Home	340	45.6%
Highway/Road/Alley/Street/Sidewalk	245	32.8%
Parking/Drop Lot/Garage	38	5.1%
Service/Gas Station	17	2.3%
Field/Woods	13	1.7%
Other	13	1.7%
Hotel/Motel/etc.	13	1.7%
Bar/Nightclub	10	1.3%
Park/Playground	8	1.1%
Convenience Store	7	0.9%
Restaurant	6	0.8%
Jail/Prison/Penitentiary/Corrections Facility	5	0.7%
Lake/Waterway/Beach	5	0.7%
School - Elementary/Secondary	4	0.5%
Liquor Store	4	0.5%
Unknown	3	0.4%
Gambling Facility/Casino/Race Track	2	0.3%
Rest Area	2	0.3%
Department/Discount Store	2	0.3%
Construction Site	1	0.1%
Camp/Campground	1	0.1%
Specialty Store	1	0.1%
Drug Store/Doctors Office/Hospital	1	0.1%
Air/Bus/Train Terminal	1	0.1%
Commercial/Office Buildings	1	0.1%
Rental Storage Facility	1	0.1%
Abandoned/Condemned Structures	1	0.1%
Industrial Site	1	0.1%
Total:	746	100%



## 2021 – Murder/Non-Negligent Manslaughter Victim to Offender Relationship and Weapon Used



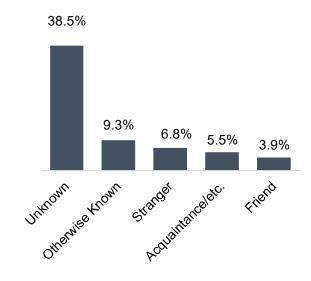
#### 2021 Summary:

- 38.5% of victim to offender relationships were Unknown
- Of known relationships, the most common was Otherwise Known at 9.3%
- 42.0% reported the offender used Firearm (type unknown)

## Note: Because there may be more than one victim to offender relationship (VOR) per victim, the VOR count may not match the crime count.

Victim to Offender Relationship	Count	Percent
Unknown	361	38.5%
(blank – not reported)	186	19.9%
Otherwise Known	87	9.3%
Stranger	64	6.8%
Acquaintance/Former Roommate	52	5.5%
Friend	37	3.9%
Dating (boy/girlfriend)	33	3.5%
Parent	21	2.2%
Child	16	1.7%
Other Family Member	16	1.7%
Spouse	15	1.6%
Sibling (brother or sister)	10	1.1%
Former Dating	7	0.7%
Child in Common	6	0.6%
Neighbor	5	0.5%
Step-Parent	5	0.5%
Ex-Spouse	3	0.3%
Grandparent	3	0.3%
Resident (boy/girlfriend)	3	0.3%
Child of Boy/Girlfriend	2	0.2%
Offender	2	0.2%
In-Law	1	0.1%
Step-Child	1	0.1%
Step-Sibling	1	0.1%
Total:	937	100%

#### **Top 5 Relationships**



Weapon Used	Count	Percent
Firearm (type unknown)	313	42.0%
Handgun	230	30.8%
Unknown	49	6.6%
Knife/Cutting Instrument	44	5.9%
Rifle	29	3.9%
Personal Weapons	22	2.9%
Automatic Handgun	10	1.3%
Automatic Firearm	8	1.1%
Motor Vehicle	8	1.1%
Shotgun	7	0.9%
Fire/Incendiary Devices	7	0.9%
Blunt Object	7	0.9%
Other	4	0.5%
Automatic Rifle	3	0.4%
Other Firearm	3	0.4%
Asphyxiation	1	0.1%
Drugs/Narcotics/Sleeping	1	0.1%
Total:	746	100%



## 2021 - Murder/Non-Negligent Manslaughter Arrestee Age, Race, and Sex

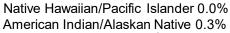


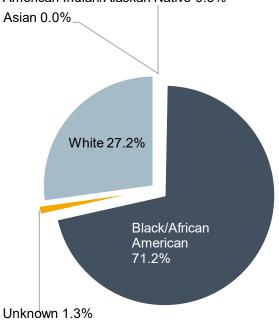
#### 2021 Summary:

- 378 individual arrests reported
- 19.6% were in age group 25-29
- 71.2% were Black/African American
- 84.7% were Male

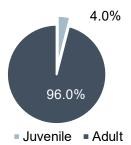
Arrestee Age and Sex						
Arrestee Age	Female	Male	Total	Percent		
Under 11	0	0	0	0.0%		
11-12	0	0	0	0.0%		
13-14	1	1	2	0.5%		
15	1	1	2	0.5%		
16	1	3	4	1.1%		
17	0	7	7	1.9%		
18	4	12	16	4.2%		
19	3	16	19	5.0%		
20	3	10	13	3.4%		
21	0	25	25	6.6%		
22	4	12	16	4.2%		
23	2	12	14	3.7%		
24	2	12	14	3.7%		
25-29	9	65	74	19.6%		
30-34	4	44	48	12.7%		
35-39	7	37	44	11.6%		
40-44	3	22	25	6.6%		
45-49	6	11	17	4.5%		
50-54	5	9	14	3.7%		
55-59	2	6	8	2.1%		
60-64	1	8	9	2.4%		
Over 64	0	7	7	1.9%		
Total:	58	320	378	100%		
% Sex:	15.3%	84.7%	100%			

#### **Arrestee Race**





#### **Arrestee Age**



#### **Arrestee Race and Sex**

Arrestee Race	Female	Male	Total	Percent
Black/African American	37	232	269	71.2%
White	21	82	103	27.2%
Unknown	0	5	5	1.3%
American Indian/Alaskan Native	0	1	1	0.3%
Asian	0	0	0	0.0%
Native Hawaiian/Pacific Islander	0	0	0	0.0%
Total:	58	320	378	100%
% Sex:	15.3%	84.7%	100%	



### 2021 - Rape (Sexual Penetration)



**Definition:** The MICR Program collects Criminal Sexual Conduct (CSC) for various degrees based on MCLs 750.520b and 750.520d. They are defined as the sexual penetration of a person, forcibly and/or against that person's will or not forcibly or against the person's will, where the victim is incapable of giving consent because of his/her temporary or permanent mental or physical incapacity. This crime includes MICR offense file classes 11001 - 11006.

MICR Offense	2017	2018	2019	2020	2021
11001 - Sexual Penetration Penis/Vagina 1st Degree	3,387	3,740	3,217	2,900	3,065
11002 - Sexual Penetration Penis/Vagina 3rd Degree	1,297	1,425	1,392	1,221	1,266
11003 - Sexual Penetration Oral/Anal 1st Degree	1,264	1,371	1,301	1,119	1,050
11004 - Sexual Penetration Oral/Anal 3rd Degree	473	571	518	454	475
11005 - Sexual Penetration Object 1st Degree	419	462	407	347	313
11006 - Sexual Penetration Object 3rd Degree	199	221	232	193	198
Total Crime Counts:	7,039	7,790	7,067	6,234	6,367

Note: CSC 1st and 3rd Degree are differentiated by the weapon involved and the degree of injury

#### 2021 Summary:

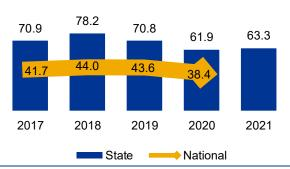
- 6,367 reported crimes, a 2.1% increase from 2020
- March was the highest counts; December was the lowest
- Friday had the highest counts; Sunday had the lowest
- Crime rate was 63.3 for every 100,000 persons
- 23.1% clearance rate
  - o 6,002 incidents reported
  - o 1,385 cleared by arrest or exceptional clearance

#### **Crime Counts**

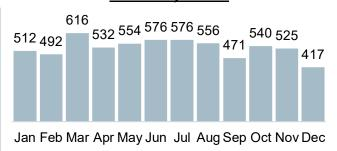
Year	Michigan Total	Percent Change	Michigan Rate	National Rate*
2017	7,039	6.1%	70.9	41.7
2018	7,790	10.7%	78.2	44.0
2019	7,067	-9.3%	70.8	43.6
2020	6,234	-11.8%	61.9	38.4
2021	6,367	2.1%	63.3	

<sup>\*</sup>FBI national crime statistics were unavailable for 2021

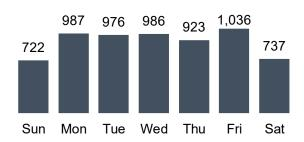
#### **Crime Rates**







#### Crimes by Day





## 2021 - Rape (Sexual Penetration) Victim Age, Race, and Sex



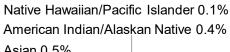
#### 2021 Summary:

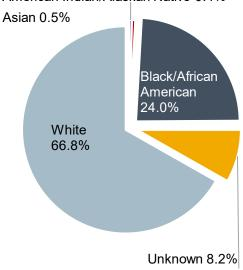
- 24.1% were between the ages 15 and 19
- 66.8% were White
- 86.7% were Female

#### **Victim Age and Sex**

Victim Age	Female	Male	Unknown	Total	Percent
	remale	IVIAIE	Ulikilowii	I Otal	
Under 10	720	323	2	1,045	16.4%
10-14	1,243	164	1	1,408	22.1%
15-19	1,388	146	3	1,537	24.1%
20-24	623	42	1	666	10.5%
25-29	398	47	0	445	7.0%
30-34	352	35	0	387	6.1%
35-39	228	27	0	255	4.0%
40-44	185	13	0	198	3.1%
45-49	113	17	0	130	2.0%
50-54	100	6	0	106	1.7%
55-59	60	5	0	65	1.0%
60-64	40	5	0	45	0.7%
65-69	15	2	0	17	0.3%
70 & Over	35	4	0	39	0.6%
Unknown	19	4	1	24	0.4%
Total:	5,519	840	8	6,367	100%
% Sex:	86.7%	13.2%	0.1%	100%	

#### **Victim Race**

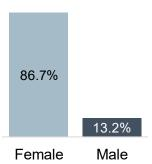




#### **Victim Race and Sex**

Victim Race	Female	Male	Unknow	Total	Percent
White	3,724	530	1	4,255	66.8%
Black/African American	1,303	221	1	1,525	24.0%
Unknown	439	80	6	525	8.2%
Asian	27	3	0	30	0.5%
American Indian/Alaskan Native	23	5	0	28	0.4%
Native Hawaiian/Pacific Islander	3	1	0	4	0.1%
Total:	5,519	840	8	6,367	100%
% Sex:	86.7%	13.2%	0.1%	100%	

#### **Victim Sex**





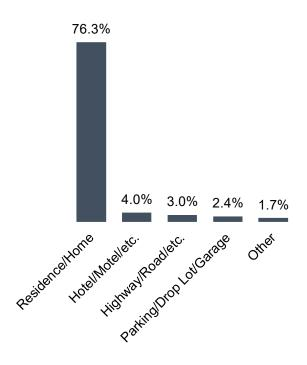
## 2021 – Rape (Sexual Penetration) Location and Victim Injury



#### 2021 Summary:

- 82.5% reported victim injury None
- 76.3% occurred at a Residence/Home

#### **Top 5 Known Locations of Crime**



Victim Injury	Count	Percent
None	5,250	82.5%
Apparent Minor Injury	649	10.2%
Possible Internal Injury	376	5.9%
Other Major Injury	59	0.9%
Unconsciousness	23	0.4%
Severe Laceration	4	0.1%
Loss of Teeth	3	0.0%
Apparent Broken Bones	3	0.0%
Total:	6,367	100%

Location of Crime	Count	Percent
Residence/Home	4,858	76.3%
Hotel/Motel/etc.	255	4.0%
Highway/Road/Alley/Street/Sidewalk	191	3.0%
Unknown	163	2.6%
Parking/Drop Lot/Garage	154	2.4%
Other	109	1.7%
School - Elementary/Secondary	97	1.5%
Jail/Prison/Penitentiary/Corrections Facility	86	1.4%
Park/Playground	83	1.3%
Field/Woods	79	1.2%
Drug Store/Doctor`s Office/Hospital	57	0.9%
School-College/University	34	0.5%
Camp/Campground	25	0.4%
Church/Synagogue/Temple/Mosque	19	0.3%
Bar/Nightclub	18	0.3%
Commercial/Office Buildings	18	0.3%
Government/Public Building	17	0.3%
Restaurant	14	0.2%
Daycare Facility	11	0.2%
Service/Gas Station	9	0.1%
Rest Area	8	0.1%
Lake/Waterway/Beach	7	0.1%
Convenience Store	7	0.1%
Abandoned/Condemned Structures	6	0.1%
Shopping Mall	6	0.1%
Shelter-Mission/Homeless	5	0.1%
Rental Storage Facility	5	0.1%
Department/Discount Store	5	0.1%
Air/Bus/Train Terminal	4	0.1%
Specialty Store	4	0.1%
Military Installation	3	0.0%
Arena/Stadium/Fairgrounds/Coliseum	2	0.0%
Grocery/Supermarket	2	0.0%
Bank/Savings and Loan	2	0.0%
Amusement Park	1	0.0%
Gambling Facility/Casino/Race Track	1	0.0%
Community Center	1	0.0%
Liquor Store	1	0.0%
Total:	6,367	100%



# 2021 – Rape (Sexual Penetration) Victim to Offender Relationship and Weapon Used



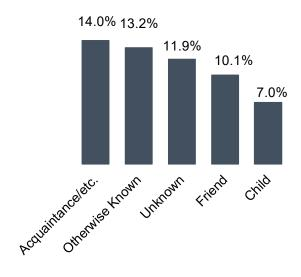
#### 2021 Summary:

- 14.0% of victim to offender relationships were Acquaintance/Former Roommate
- 63.8% reported the offender used No weapon
- 26.5% reported the offender used Personal Weapons

<u>Note</u>: Because there may be more than one victim to offender relationship per victim, the victim to offender count may not match the crime count.

Victim to Offender Relationship	Count	Percent
Acquaintance/Former Roommate	969	14.0%
Otherwise Known	912	13.2%
Unknown	823	11.9%
Friend	698	10.1%
Child	486	7.0%
Other Family Member	484	7.0%
Dating (boy/girlfriend)	465	6.7%
Stranger	341	4.9%
Former Dating	327	4.7%
Sibling (brother or sister)	318	4.6%
(blank – not reported)	184	2.7%
Step-Child	130	1.9%
Grandchild	113	1.6%
Step-Sibling	108	1.6%
Spouse	106	1.5%
Child of Boy/Girlfriend	77	1.1%
Step-Parent	75	1.1%
Neighbor	67	1.0%
Child in Common	55	0.8%
Offender	40	0.6%
Resident (boy/girlfriend)	37	0.5%
Ex-Spouse	28	0.4%
Babysittee (the baby)	22	0.3%
Employee	21	0.3%
Former Resident	17	0.2%
In-Law	17	0.2%
Common-Law Spouse	6	0.1%
Parent	3	0.0%
Employer	2	0.0%
Grandparent	1	0.0%
Total:	6,932	100%

#### **Top 5 Relationships**



Weapon Used	Count	Percent
None	4,063	63.8%
Personal Weapons	1,687	26.5%
Unknown	368	5.8%
Other	62	1.0%
Knife/Cutting Instrument	58	0.9%
Handgun	55	0.9%
Blunt Object	25	0.4%
Firearm (type unknown)	19	0.3%
Drugs/Narcotics/Sleeping Pills	10	0.2%
Asphyxiation	8	0.1%
Automatic Handgun	5	0.1%
Automatic Firearm	3	0.0%
Rifle	2	0.0%
Other Firearm	2	0.0%
Total:	6,367	100%



### 2021 – Rape (Sexual Penetration) Arrestee Age, Race, and Sex



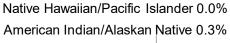
#### 2021 Summary:

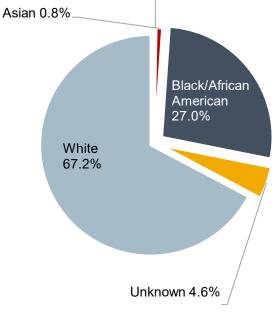
- 863 individual arrests reported
- 12.1% were in age group 30-34
- 67.2% were White
- 97.9% were Male

#### **Arrestee Age and Sex**

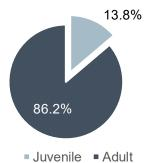
Arrestee Age	Female	Male	Total	Percent
Under 11	0	2	2	0.2%
11-12	1	13	14	1.6%
13-14	2	24	26	3.0%
15	0	13	13	1.5%
16	1	23	24	2.8%
17	1	39	40	4.6%
18	1	50	51	5.9%
19	0	34	34	3.9%
20	1	39	40	4.6%
21	0	26	26	3.0%
22	2	31	33	3.8%
23	0	21	21	2.4%
24	0	16	16	1.9%
25-29	3	89	92	10.7%
30-34	1	103	104	12.1%
35-39	1	98	99	11.5%
40-44	2	68	70	8.1%
45-49	0	46	46	5.3%
50-54	2	31	33	3.8%
55-59	0	30	30	3.5%
60-64	0	20	20	2.3%
Over 64	0	29	29	3.4%
Total:	18	845	863	100%
% Sex:	2.1%	97.9%	100%	

#### **Arrestee Race**





#### **Arrestee Age**



#### **Arrestee Race and Sex**

Arrestee Race	Female	Male	Total	Percent
White	13	567	580	67.2%
Black/African American	4	229	233	27.0%
Unknown	1	39	40	4.6%
Asian	0	7	7	0.8%
American Indian/Alaskan Native	0	3	3	0.3%
Native Hawaiian/Pacific Islander	0	0	0	0.0%
Total:	18	845	863	100%
% Sex:	2.1%	97.9%	100%	



### **2021 - Robbery**



**Definition:** Robbery is the taking, or attempting to take, anything of value under confrontational circumstances from the care, custody, or control of a person or persons by force, threat of force, or violence and/or by putting the victim in fear of immediate harm. Robbery is a type of aggravated theft; the victim is directly confronted and threatened with force or is put in fear that force will be used. Because force may be involved, it is included within the violent crime calculations. This crime includes MICR offense files classes 12000 and 12001.

MICR Offense	2017	2018	2019	2020	2021
12000 – Robbery	6,481	5,637	5,296	4,518	3,679
12001 – Carjacking*	3	13	39	71	337
Total Crime Counts:	6,484	5,650	5,335	4,589	4,016

<sup>\*</sup>MICR started collecting 12001 in 2019

#### 2021 Summary:

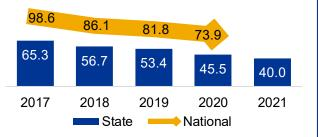
- 4,016 reported crimes, a 12.5% decrease from 2020
- September had the highest counts; February had the lowest
- Saturday had the highest counts; Thursday had the lowest
- Crime rate was 40.0 for every 100,000 persons
- 21.5% clearance rate
  - o 3,990 incidents reported
  - o 856 incidents cleared by arrest or exceptional clearance

#### **Crime Counts**

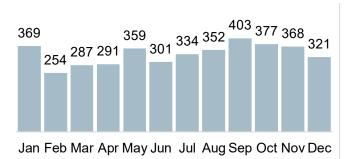
Year	Michigan Total	Percent Change	Michigan Rate	National Rate*
2017	6,484	-8.8%	65.3	98.6
2018	5,650	-12.9%	56.7	86.1
2019	5,335	-5.6%	53.4	81.8
2020	4,589	-14.0%	45.5	73.9
2021	4,016	-12.5%	40.0	

<sup>\*</sup>FBI national crime statistics were unavailable for 2021

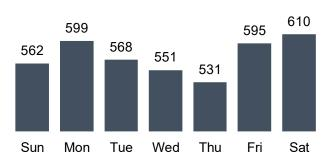
## Crime Rates



#### **Crimes by Month**



#### Crimes by Day





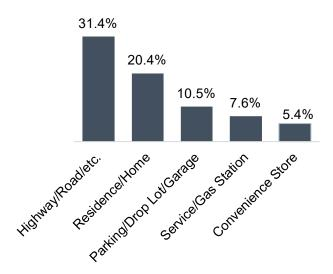
### 2021 – Robbery Location and Weapon Used



#### 2021 Summary:

- 31.4% occurred at a Highway/Road/Alley/Street/Sidewalk
- 29.6% reported the offender used a Handgun

#### **Top 5 Known Locations**



Weapon Used	Count	Percent
Handgun	1,190	29.6%
Personal Weapons	1,087	27.1%
None	527	13.1%
Firearm (type unknown)	433	10.8%
Knife/Cutting Instrument	266	6.6%
Unknown	149	3.7%
Blunt Object	94	2.3%
Other	73	1.8%
Automatic Handgun	58	1.4%
Rifle	56	1.4%
Motor Vehicle/Vessel	20	0.5%
Shotgun	19	0.5%
Automatic Firearm	19	0.5%
Other Firearm	15	0.4%
Asphyxiation	3	0.1%
Explosives	2	0.0%
Automatic Other Firearm	1	0.0%
Drugs/Narcotics/Sleeping Pills	1	0.0%
Poison	1	0.0%
Fire/Incendiary Devices	1	0.0%
Automatic Shotgun	1	0.0%
Total:	4,016	100%

Location	Count	Percent
Highway/Road/Alley/Street/Sidewalk	1,263	31.4%
Residence/Home	818	20.4%
Parking/Drop Lot/Garage	423	10.5%
Service/Gas Station	305	7.6%
Convenience Store	217	5.4%
Department/Discount Store	179	4.5%
Hotel/Motel/etc.	116	2.9%
Specialty Store	104	2.6%
Other	70	1.7%
Grocery/Supermarket	61	1.5%
Bank/Savings and Loan	58	1.4%
Liquor Store	53	1.3%
Park/Playground	48	1.2%
Drug Store/Doctor`s Office/Hospital	41	1.0%
Restaurant	39	1.0%
Commercial/Office Buildings	36	0.9%
School - Elementary/Secondary	32	0.8%
Rest Area	28	0.7%
Bar/Nightclub	22	0.5%
Field/Woods	18	0.4%
Air/Bus/Train Terminal	17	0.4%
Shopping Mall	15	0.4%
Gambling Facility/Casino/Race Track	10	0.2%
Unknown	10	0.2%
ATM Separate From Bank	7	0.2%
Government/Public Building	7	0.2%
Shelter-Mission/Homeless	6	0.1%
Church/Synagogue/Temple/Mosque	5	0.1%
School-College/University	3	0.1%
Construction Site	2	0.0%
Amusement Park	1	0.0%
Auto Dealership New/Used	1	0.0%
Lake/Waterway/Beach	1	0.0%
Total:	4,016	100%



## 2021 – Robbery Arrestee Age, Race, and Sex



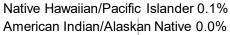
#### 2021 Summary:

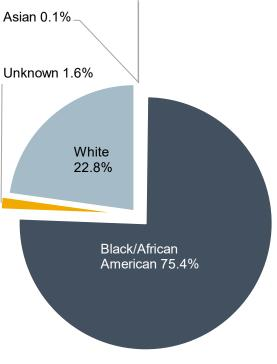
- 895 individual arrests reported
- 16.8% were in age group 25-29
- 75.4% were Black/African American
- 86.5% were Male

#### **Arrestee Age and Sex**

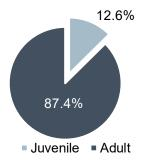
Auro etc e Auro	Famala	Mala	Total	Damant
Arrestee Age	Female	Male	Total	Percent
Under 11	0	1	1	0.1%
11-12	0	2	2	0.2%
13-14	1	19	20	2.2%
15	1	14	15	1.7%
16	1	21	22	2.5%
17	6	47	53	5.9%
18	12	58	70	7.8%
19	5	58	63	7.0%
20	7	26	33	3.7%
21	6	34	40	4.5%
22	2	21	23	2.6%
23	1	26	27	3.0%
24	2	19	21	2.3%
25-29	16	134	150	16.8%
30-34	18	103	121	13.5%
35-39	18	59	77	8.6%
40-44	12	39	51	5.7%
45-49	8	32	40	4.5%
50-54	1	27	28	3.1%
55-59	2	24	26	2.9%
60-64	1	5	6	0.7%
Over 64	1	5	6	0.7%
Total:	121	774	895	100%
% Sex:	13.5%	86.5%	100%	

#### **Arrestee Race**





#### **Arrestee Age**



#### **Arrestee Race and Age**

Arrestee Race	Female	Male	Total	Percent
Black/African American	83	592	675	75.4%
White	34	170	204	22.8%
Unknown	3	11	14	1.6%
Asian	0	1	1	0.1%
Native Hawaiian/Pacific Islander	1	0	1	0.1%
American Indian/Alaskan Native	0	0	0	0.0%
Total:	121	774	895	100%
% Sex:	13.5%	86.5%	100%	



### 2021 - Aggravated Assaults



**Definition:** Aggravated/Felonious Assault is an unlawful attack by one person upon another, wherein the offender uses a weapon or displays it in a threatening manner, or the victim suffers obvious severe or aggravated bodily injury involving apparent broken bones, loss of teeth, possible internal injury, severe laceration, or loss of consciousness. The use or attempted use of a dangerous weapon in an assault or the serious injury inflicted upon the victim is what separates this offense from Simple Assaults. This crime includes MICR offense file classes 13002 and 13004.

MICR Offense	2017	2018	2019	2020	2021
13002 - Aggravated/Felonious Assault	30,581	31,049	30,285	36,778	36,229
13004 - Non-Fatal Shooting*	2	0	5	253	1,420
Total Crime Counts:	30,583	31,049	30,290	37,031	37,649

<sup>\*</sup>MICR started collecting 13004 in 2019

### 2021 Summary:

- 37,649 reported crimes, a 1.7% increase from 2020
- July had the highest counts; February had the lowest
- · Sunday had the highest counts; Thursday had the lowest
- Crime rate was 374.6 for every 100,000 persons
- 44.1% clearance rate
  - o 30,273 incidents reported
  - o 13,352 cleared by arrest or exceptional clearance

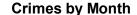
### **Crime Counts**

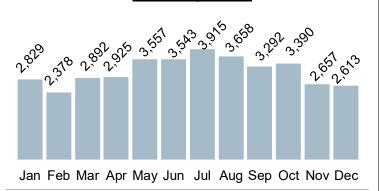
Year	Michigan Total	Percent Change	Michigan Rate	National Rate*
2017	30,583	2.2%	308.1	249.2
2018	31,049	1.5%	311.8	248.2
2019	30,290	-2.4%	303.3	250.4
2020	37,031	22.3%	367.5	279.7
2021	37,649	1.7%	374.6	·

<sup>\*</sup>FBI national crime statistics were unavailable for 2021

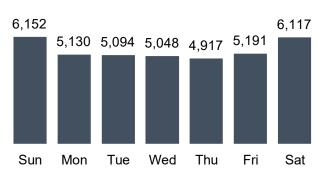
### **Crime Rates**







#### Crimes by Day





## 2021 - Aggravated Assaults Victim Age, Race, and Sex



### 2021 Summary:

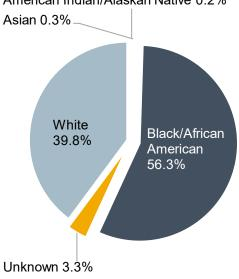
- 15.5% were between the ages of 25 and 29
- 56.3% were Black/African American
- 50.4% were Male

### **Victim Age and Sex**

Victim Age and Gex								
Victim Age	Female	Male	Unknown	Total	Percent			
Under 10	530	610	5	1,145	3.0%			
10-14	538	692	5	1,235	3.3%			
15-19	1,631	1,765	8	3,404	9.0%			
20-24	2,991	2,401	4	5,396	14.3%			
25-29	3,169	2,645	7	5,821	15.5%			
30-34	2,829	2,503	8	5,340	14.2%			
35-39	1,989	1,902	1	3,892	10.3%			
40-44	1,534	1,579	5	3,118	8.3%			
45-49	1,101	1,258	0	2,359	6.3%			
50-54	856	1,246	3	2,105	5.6%			
55-59	586	1,009	0	1,595	4.2%			
60-64	368	677	0	1,045	2.8%			
65-69	200	337	0	537	1.4%			
70 & Over	217	239	1	457	1.2%			
Unknown	45	115	40	200	0.5%			
Total:	18,584	18,978	87	37,649	100%			
% Sex:	49.4%	50.4%	0.2%	100%				

### **Victim Race**

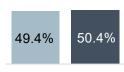
Native Hawaiian/Pacific Islander 0.0% American Indian/Alaskan Native 0.2%



### **Victim Race and Sex**

Victim Race	Female	Male	Unknow	Total	Percent
Black/African American	10,878	10,307	4	21,189	56.3%
White	7,096	7,894	6	14,996	39.8%
Unknown	523	650	75	1,248	3.3%
Asian	44	80	2	126	0.3%
American Indian/Alaskan Native	38	42	0	80	0.2%
Native Hawaiian/ Pacific Islander	5	5	0	10	0.0%
Total:	18,584	18,978	87	37,649	100%
% Sex:	49.4%	50.4%	0.2%	100%	

### **Victim Sex**



Female Male



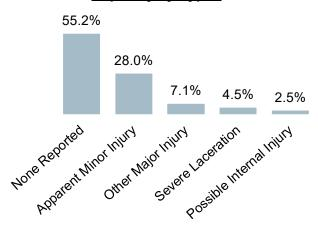
## 2021 - Aggravated Assaults Victim Injury and Victim Circumstance



### 2021 Summary:

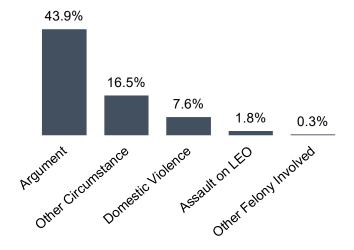
- 55.2% reported victim injury None
- 28.0% reported victim injury of Apparent Minor Injury
- 43.9% reported victim circumstance Argument

### **Top 5 Injury Types**



Victim Injury	Count	Percent
None	20,780	55.2%
Apparent Minor Injury	10,528	28.0%
Other Major Injury	2,678	7.1%
Severe Laceration	1,684	4.5%
Possible Internal Injury	957	2.5%
Unconsciousness	482	1.3%
Apparent Broken Bones	444	1.2%
Loss of Teeth	96	0.3%
Total:	37,649	100%

### **Top 5 Known Circumstances**



Victim Circumstance	Count	Percent
Argument	16,524	43.9%
Unknown Circumstance	11,056	29.4%
Other Circumstance	6,207	16.5%
Domestic Violence	2,859	7.6%
Assault on LEO	686	1.8%
Other Felony Involved	131	0.3%
Drug Dealing	84	0.2%
Gangland	59	0.2%
Juvenile Gang	43	0.1%
Total:	37,649	100%



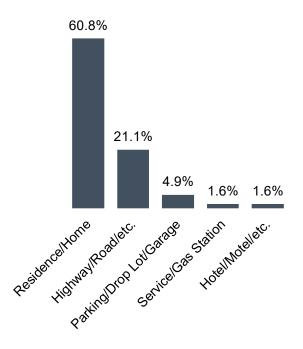
## 2021 - Aggravated Assaults Location



### 2021 Summary:

- 60.8% occurred at a Residence/Home
- 21.1% occurred at a Highway/Road/Alley/Street/Sidewalk

### **Top 5 Known Locations**



Location	Count	Percent
Residence/Home	22,898	60.8%
Highway/Road/Alley/Street/Sidewalk	7,942	21.1%
Parking/Drop Lot/Garage	1,858	4.9%
Service/Gas Station	615	1.6%
Hotel/Motel/etc.	599	1.6%
Bar/Nightclub	357	0.9%
Restaurant	343	0.9%
Other	340	0.9%
Park/Playground	306	0.8%
Jail/Prison/Penitentiary/Corrections Facility	280	0.7%
Convenience Store	278	0.7%
School - Elementary/Secondary	258	0.7%
Drug Store/Doctor`s Office/Hospital	235	0.6%
Liquor Store	182	0.5%
Unknown	133	0.4%
Commercial/Office Buildings	130	0.3%
Field/Woods	128	0.3%
Department/Discount Store	113	0.3%
Grocery/Supermarket	87	0.2%
Government/Public Building	77	0.2%
Specialty Store	72	0.2%
Rest Area	60	0.2%
Air/Bus/Train Terminal	52	0.1%
Shelter-Mission/Homeless	50	0.1%
Rental Storage Facility	36	0.1%
Camp/Campground	34	0.1%
Industrial Site	29	0.1%
Church/Synagogue/Temple/Mosque	26	0.1%
Gambling Facility/Casino/Race Track	20	0.1%
Arena/Stadium/Fairgrounds/Coliseum	20	0.1%
Lake/Waterway/Beach	17	0.0%
Shopping Mall	16	0.0%
School-College/University	14	0.0%
Auto Dealership New/Used	9	0.0%
Construction Site	8	0.0%
Bank/Savings and Loan	7	0.0%
Abandoned/Condemned Structures	6	0.0%
Dock/Wharf/Freight/Modal Terminal	5	0.0%
Community Center	3	0.0%
ATM Separate From Bank	2	0.0%
Amusement Park	2	0.0%
Farm Facility	1	0.0%
Daycare Facility	1	0.0%
Total:	37,649	100%



# 2021- Aggravated Assaults Victim to Offender Relationship and Weapon Used



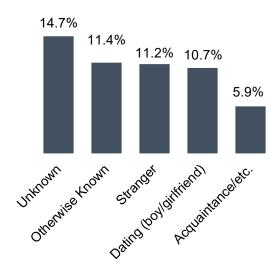
### 2021 Summary:

- 14.7% had victim to offender relationship Unknown
- 20.0% reported the offender used a Handgun

Note: Because there may be more than one victim to offender relationship per victim, the VOR count may not match the crime count.

Victim to Offender Relationship	Count	Percent
Unknown	6,086	14.7%
(blank – not reported)	5,726	13.8%
Otherwise Known	4,718	11.4%
Stranger	4,650	11.2%
Dating (boy/girlfriend)	4,431	10.7%
Acquaintance/Former Roommate	2,436	5.9%
Former Dating	1,738	4.2%
Child in Common	1,663	4.0%
Spouse	1,442	3.5%
Neighbor	1,106	2.7%
Sibling (brother or sister)	1,087	2.6%
Resident (boy/girlfriend)	1,079	2.6%
Parent	1,056	2.5%
Friend	1,040	2.5%
Child	942	2.3%
Other Family Member	887	2.1%
Offender	339	0.8%
Former Resident (boy/girlfriend)	212	0.5%
In-Law	136	0.3%
Ex-Spouse	130	0.3%
Step-Parent	126	0.3%
Step-Child	120	0.3%
Child of Boy/Girlfriend	90	0.2%
Grandparent	76	0.2%
Common-Law Spouse	69	0.2%
Employee	61	0.1%
Grandchild	30	0.1%
Employer	28	0.1%
Step-Sibling	18	0.0%
Babysittee (the baby)	4	0.0%
Total:	41,526	100%

### **Top 5 Relationships**



Weapon Used	Count	Percent
Handgun	7,542	20.0%
Personal Weapons	6,460	17.2%
Knife/Cutting Instrument	5,822	15.5%
Firearm (type unknown)	5,763	15.3%
Blunt Object	4,048	10.8%
Motor Vehicle	2,749	7.3%
Other	2,389	6.3%
Unknown	704	1.9%
Rifle	618	1.6%
Asphyxiation	426	1.1%
Shotgun	333	0.9%
Automatic Handgun	285	0.8%
Other Firearm	228	0.6%
Automatic Firearm	103	0.3%
Fire/Incendiary Devices	78	0.2%
Poison	37	0.1%
Automatic Rifle	29	0.1%
Explosives	11	0.0%
Drugs/Narcotics/Sleeping Pills	11	0.0%
Automatic Other Firearm	9	0.0%
Automatic Shotgun	4	0.0%
Total:	37,649	100%



## 2021 - Aggravated Assaults Arrestee Age, Race, and Sex



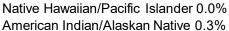
### 2021 Summary:

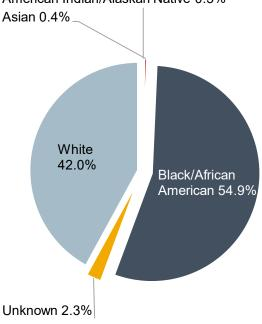
- 10,662 individual arrests reported
- 17.8% were in age group 25-29
- 54.9% were Black/African American
- 73.0% were Male

### **Arrestee Age and Sex**

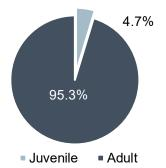
Arrestee Age	Female	Male	Total	Percent
Under 11	6	9	15	0.1%
11-12	17	21	38	0.4%
13-14	43	70	113	1.1%
15	24	46	70	0.7%
16	24	78	102	1.0%
17	51	109	160	1.5%
18	48	151	199	1.9%
19	76	173	249	2.3%
20	97	190	287	2.7%
21	87	255	342	3.2%
22	91	232	323	3.0%
23	96	244	340	3.2%
24	104	250	354	3.3%
25-29	524	1,370	1,894	17.8%
30-34	468	1,278	1,746	16.4%
35-39	347	926	1,273	12.0%
40-44	253	717	970	9.1%
45-49	174	479	653	6.1%
50-54	141	406	547	5.1%
55-59	105	335	440	4.1%
60-64	66	230	296	2.8%
Over 64	28	183	211	2.0%
Total:	2,870	7,752	10,622	100%
% Sex:	27.0%	73.0%	100%	

### **Arrestee Race**





### **Arrestee Age**



### **Arrestee Race and Sex**

Arrestee Race	Female	Male	Total	Percent
Black/African American	1,828	4,006	5,834	54.9%
White	970	3,490	4,460	42.0%
Unknown	62	184	246	2.3%
Asian	8	37	45	0.4%
American Indian/Alaskan Native	2	30	32	0.3%
Native Hawaiian/Pacific Islander	0	5	5	0.0%
Total:	2,870	7,752	10,622	100%
% Sex:	27.0%	73.0%	100%	



### 2021 - Burglary



**Definition:** This report combines Burglary-Forced Entry (the unlawful forcible entry of a building or other structure, with the intent to commit a theft or felony) and Burglary-Entry Without Force (the unlawful entry, without force, with the intent to commit a theft or felony). Neither apply to motor vehicles or coin boxes. Burglary counts are determined by premises entered per offense. This crime includes MICR offense file classes 22001 and 22002.

MICR Offense	2017	2018	2019	2020	2021
22001 - Burglary Forced Entry	29,785	26,645	23,785	20,250	17,493
22002 - Burglary Entry Without Force	6,405	5,812	5,081	4,220	3,973
Total Crime Counts:	36,190	32,457	28,866	24,470	21,466

### 2021 Summary:

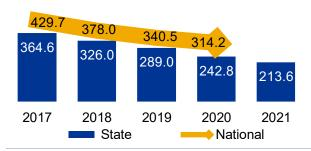
- 21,466 reported crimes, a 12.3% decrease from 2020
- August had the highest counts; February had the lowest
- · Monday had the highest counts; Thursday had the lowest
- Crime rate was 213.6 for every 100,000 persons
- 14.7% clearance rate
  - o 19,325 incidents reported
  - o 2,839 incidents cleared by arrest or exceptional clearance

### **Crime Counts**

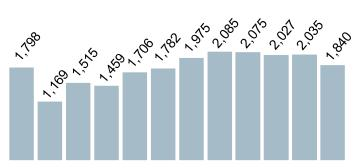
Year	Michigan Total	Percent Change	Michigan Rate	National Rate*
2017	36,190	-7.8%	364.6	429.7
2018	32,457	-10.3%	326.0	378.0
2019	28,866	-11.1%	289.0	340.5
2020	24,470	-15.2%	242.8	314.2
2021	21,466	-12.3%	213.6	

<sup>\*</sup>FBI national crime statistics were unavailable for 2021

### **Crime Rates**

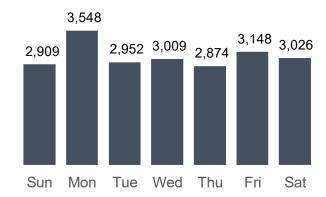


#### **Crimes by Month**



Jan Feb Mar Apr May Jun Jul Aug Sep Oct Nov Dec

### Crimes by Day





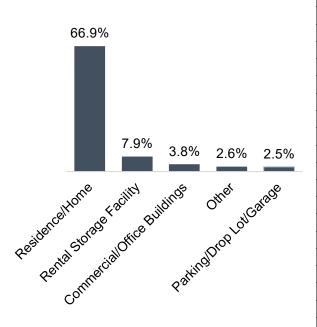
## 2021 – Burglary Location



### 2021 Summary:

- 66.9% occurred at a Residence/Home
- 7.9% occurred at a Rental Storage Facility

### **Top 5 Known Locations**



Location	Count	Percent
Residence/Home	14,367	66.9%
Rental Storage Facility	1,697	7.9%
Commercial/Office Buildings	806	3.8%
Other	553	2.6%
Parking/Drop Lot/Garage	535	2.5%
Hotel/Motel/etc.	497	2.3%
Specialty Store	448	2.1%
Restaurant	370	1.7%
Service/Gas Station	263	1.2%
Convenience Store	208	1.0%
Department/Discount Store	198	0.9%
Church/Synagogue/Temple/Mosque	168	0.8%
School - Elementary/Secondary	162	0.8%
Auto Dealership New/Used	146	0.7%
Drug Store/Doctors Office/Hospital	128	0.6%
Construction Site	126	0.6%
Highway/Road/Alley/Street/Sidewalk	120	0.6%
Liquor Store	95	0.4%
Industrial Site	74	0.3%
Grocery/Supermarket	66	0.3%
Government/Public Building	65	0.3%
Farm Facility	55	0.3%
Bar/Nightclub	49	0.2%
Camp/Campground	39	0.2%
School - College/University	36	0.2%
Field/Woods	32	0.1%
Abandoned/Condemned Structures	30	0.1%
Park/Playground	27	0.1%
Unknown	20	0.1%
Bank/Savings and Loan	17	0.1%
Shopping Mall	12	0.1%
Lake/Waterway/Beach	9	0.0%
Air/Bus/Train Terminal	8	0.0%
ATM Separate From Bank	6	0.0%
Community Center	6	0.0%
Daycare Facility	6	0.0%
Rest Area	6	0.0%
Arena/Stadium/Fairgrounds/Coliseum	5	0.0%
Amusement Park	3	0.0%
Dock/Wharf/Freight/Modal Terminal	3	0.0%
Jail/Prison/Penitentiary/Corrections Facility	2	0.0%
Shelter-Mission/Homeless	2	0.0%
Military Installation	1	0.0%
Total:	21,466	100%



### 2021 – Burglary Arrestee Age, Race, and Sex



### 2021 Summary:

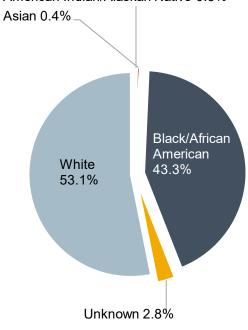
- 2,113 individual arrests reported
- 17.6% were in age group 30-34
- 53.1% were White
- 83.1% were Male

### Arrestee Age and Sex

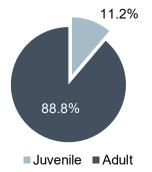
Arrestee Age	Female	Male	Total	Percent
Under 11	0	1	1	0.0%
11-12	0	18	18	0.9%
13-14	14	66	80	3.8%
15	3	42	45	2.1%
16	2	34	36	1.7%
17	4	52	56	2.7%
18	8	34	42	2.0%
19	11	39	50	2.4%
20	14	52	66	3.1%
21	10	34	44	2.1%
22	11	38	49	2.3%
23	9	63	72	3.4%
24	12	52	64	3.0%
25-29	87	279	366	17.3%
30-34	64	307	371	17.6%
35-39	50	209	259	12.3%
40-44	25	155	180	8.5%
45-49	19	86	105	5.0%
50-54	8	81	89	4.2%
55-59	3	62	65	3.1%
60-64	3	36	39	1.8%
Over 64	0	16	16	0.8%
Total:	357	1,756	2,113	100%
% Sex:	16.9%	83.1%	100%	

### **Arrestee Race**

Native Hawaiian/Pacific Islander 0.0% American Indian/Alaskan Native 0.3%



### **Arrestee Age**



### **Arrestee Race and Sex**

Avventos Boss	Famala	Mole	Total	Davaget
Arrestee Race	Female	Male	Total	Percent
White	206	917	1,123	53.1%
Black/African American	133	782	915	43.3%
Unknown	17	42	59	2.8%
Asian	0	8	8	0.4%
American Indian/Alaskan Native	1	6	7	0.3%
Native Hawaiian/Pacific Islander	0	1	1	0.0%
Total:	357	1,756	2,113	100%
% Sex:	16.9%	83.1%	100%	



### **2021 - Larceny**



**Definition:** Larceny is the unlawful taking, carrying, leading, or riding away of property from the possession or constructive possession of another person. This crime includes MICR offense file classes 23001 – 23007, 30002, and 30004.

MICR Offense	2017	2018	2019	2020	2021
23001 - Larceny Pocketpicking	661	506	442	275	320
23002 - Larceny Pursesnatching	551	511	420	344	335
23003 - Larceny Theft from Building	19,399	18,011	16,951	11,707	10,928
23004 - Larceny Theft from Coin Operated Machine/Device	187	143	113	101	133
23005 - Larceny Theft from Motor Vehicle	26,127	24,402	23,169	20,350	18,966
23006 - Larceny Theft of Motor Vehicle Parts/Accessories	7,179	6,546	6,244	6,317	11,004
23007 - Larceny Other	42,792	39,066	36,333	34,310	31,867
30002 - Retail Fraud Theft	28,110	28,105	28,181	23,155	20,034
30004 - Retail Fraud Organized Crime	243	292	240	172	146
Total Crime Counts:	125,249	117,582	112,093	96,731	93,733

#### 2021 Summary:

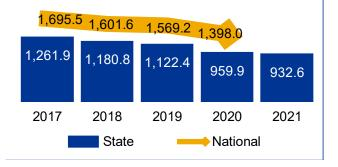
- 93,733 reported crimes, a 3.1% decrease from 2020
- August had the highest counts; February had the lowest
- · Monday had the highest counts; Sunday had the lowest
- Crime rate was 932.6 for every 100,000 persons
- 12.0% clearance rate
  - o 92,384 incidents reported
  - o 11,080 were cleared by arrest or exceptional clearance

### **Crime Counts**

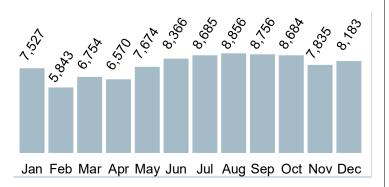
Year	Michigan Total	Percent Change	Michigan Rate	National*
2017	125,249	-2.8%	1,261.9	1,695.5
2018	117,582	-6.1%	1,180.8	1,601.6
2019	112,093	-4.7%	1,122.4	1,569.2
2020	96,731	-13.7%	959.9	1,398.0
2021	93,733	-3.1%	932.6	

<sup>\*</sup>FBI national crime statistics from the FBI were unavailable for 2021

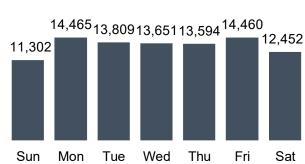
### **Crime Rates**



### **Crimes by Month**



#### **Crimes by Day**





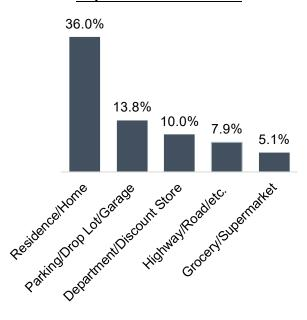
## 2021 – Larceny Location



### 2021 Summary:

- 36.0% occurred at a Residence/Home
- 13.8% occurred at a Parking/Drop Lot/Garage

### **Top 5 Known Locations**



Residence/Home         33,706         36.0%           Parking/Drop Lot/Garage         12,944         13.8%           Department/Discount Store         9,411         10.0%           Highway/Road/Alley/Street/Sidewalk         7,365         7.9%           Grocery/Supermarket         4,814         5.1%           Service/Gas Station         3,741         4.0%           Convenience Store         3,576         3.8%           Specialty Store         2,744         2.9%           Other         2,458         2.6%           Commercial/Office Buildings         2,118         2.3%           Hotel/Motel/etc.         1,276         1.4%           Drug Store/Doctor's Office/Hospital         964         1.0%           Restaurant         881         0.9%           Rental Storage Facility         669         0.7%           School - Elementary/Secondary         612         0.7%           School-College/University         583         0.6%           Shopping Mall         580         0.6%           Field/Woods         524         0.6%           Construction Site         478         0.5%           Unknown         478         0.5%           Auto Dealers			<b>D</b> (
Parking/Drop Lot/Garage         12,944         13.8%           Department/Discount Store         9,411         10.0%           Highway/Road/Alley/Street/Sidewalk         7,365         7.9%           Grocery/Supermarket         4,814         5.1%           Service/Gas Station         3,741         4.0%           Convenience Store         3,576         3.8%           Specialty Store         2,744         2.9%           Other         2,458         2.6%           Commercial/Office Buildings         2,118         2.3%           Hotel/Motel/letc.         1,276         1.4%           Drug Store/Doctor's Office/Hospital         964         1.0%           Restaurant         881         0.9%           Rental Storage Facility         669         0.7%           School - Elementary/Secondary         612         0.7%           School-College/University         583         0.6%           Field/Woods         524         0.6%           Construction Site         478         0.5%           Unknown         478         0.5%           Auto Dealership New/Used         397         0.4%           Bar/Nightclub         396         0.4%           Park/	Location	Count	Percent
Department/Discount Store         9,411         10.0%           Highway/Road/Alley/Street/Sidewalk         7,365         7.9%           Grocery/Supermarket         4,814         5.1%           Service/Gas Station         3,741         4.0%           Convenience Store         3,576         3.8%           Specialty Store         2,744         2.9%           Other         2,458         2.6%           Commercial/Office Buildings         2,118         2.3%           Hotel/Motel/etc.         1,276         1.4%           Drug Store/Doctor's Office/Hospital         964         1.0%           Restaurant         881         0.9%           Restaurant         881         0.9%           Rental Storage Facility         669         0.7%           School - Elementary/Secondary         612         0.7%           School-College/University         583         0.6%           Shopping Mall         580         0.6%           Field/Woods         524         0.6%           Construction Site         478         0.5%           Unknown         478         0.5%           Auto Dealership New/Used         397         0.4%           Bar/Nightclub			
Highway/Road/Alley/Street/Sidewalk         7,365         7.9%           Grocery/Supermarket         4,814         5.1%           Service/Gas Station         3,741         4.0%           Convenience Store         3,576         3.8%           Specialty Store         2,744         2.9%           Other         2,458         2.6%           Commercial/Office Buildings         2,118         2.3%           Hotel/Motel/etc.         1,276         1.4%           Drug Store/Doctor's Office/Hospital         964         1.0%           Restaurant         881         0.9%           Rental Storage Facility         669         0.7%           School - Elementary/Secondary         612         0.7%           School - College/University         583         0.6%           Shopping Mall         580         0.6%           Field/Woods         524         0.6%           Construction Site         478         0.5%           Unknown         478         0.5%           Auto Dealership New/Used         397         0.4%           Bar/kightclub         396         0.4%           Park/Playground         360         0.4%           Government/Public Building			
Grocery/Supermarket         4,814         5.1%           Service/Gas Station         3,741         4.0%           Convenience Store         3,576         3.8%           Specialty Store         2,744         2.9%           Other         2,458         2.6%           Commercial/Office Buildings         2,118         2.3%           Hotel/Motel/etc.         1,276         1.4%           Drug Store/Doctor's Office/Hospital         964         1.0%           Restaurant         881         0.9%           Rental Storage Facility         669         0.7%           School - Elementary/Secondary         612         0.7%           School-College/University         583         0.6%           Shopping Mall         580         0.6%           Field/Woods         524         0.6%           Construction Site         478         0.5%           Unknown         478         0.5%           Auto Dealership New/Used         397         0.4%           Bar/Nightclub         396         0.4%           Park/Playground         360         0.4%           Government/Public Building         336         0.4%           Government/Public Building <td< td=""><td>•</td><td></td><td></td></td<>	•		
Service/Gas Station         3,741         4.0%           Convenience Store         3,576         3.8%           Specialty Store         2,744         2.9%           Other         2,458         2.6%           Commercial/Office Buildings         2,118         2.3%           Motel/Motel/etc.         1,276         1.4%           Drug Store/Doctor's Office/Hospital         964         1.0%           Restaurant         881         0.9%           Rental Storage Facility         669         0.7%           School - Elementary/Secondary         612         0.7%           School-College/University         583         0.6%           Shopping Mall         580         0.6%           Field/Woods         524         0.6%           Construction Site         478         0.5%           Unknown         478         0.5%           Auto Dealership New/Used         397         0.4%           Bar/Nightclub         396         0.4%           Park/Playground         360         0.4%           Government/Public Building         336         0.4%           Liquor Store         308         0.3%           Church/Synagogue/Temple/Mosque         302<	• , ,		
Convenience Store         3,576         3.8%           Specialty Store         2,744         2.9%           Other         2,458         2.6%           Commercial/Office Buildings         2,118         2.3%           Hotel/Motel/etc.         1,276         1.4%           Drug Store/Doctor's Office/Hospital         964         1.0%           Restaurant         881         0.9%           Rental Storage Facility         669         0.7%           School - Elementary/Secondary         612         0.7%           School-College/University         583         0.6%           Schopping Mall         580         0.6%           Field/Woods         524         0.6%           Construction Site         478         0.5%           Construction Site         478         0.5%           Unknown         478         0.5%           Auto Dealership New/Used         397         0.4%           Bar/Nightclub         396         0.4%           Bar/Nightclub         396         0.4%           Bar/Nightclub         396         0.4%           Bar/Nightclub         396         0.4%           Government/Public Building         336         0.4%			
Specialty Store         2,744         2.9%           Other         2,458         2.6%           Commercial/Office Buildings         2,118         2.3%           Hotel/Motel/etc.         1,276         1.4%           Drug Store/Doctor's Office/Hospital         964         1.0%           Restaurant         881         0.9%           Rental Storage Facility         669         0.7%           School - Elementary/Secondary         612         0.7%           School-College/University         583         0.6%           Shopping Mall         580         0.6%           Field/Woods         524         0.6%           Construction Site         478         0.5%           Unknown         478         0.5%           Auto Dealership New/Used         397         0.4%           Bar/Nightclub         396         0.4%           Bar/Nightclub         396         0.4%           Bar/Nightclub         396         0.4%           Government/Public Building         336         0.4%           Government/Public Building         336         0.4%           Liquor Store         308         0.3%           Church/Synagogue/Temple/Mosque         302 <td>Service/Gas Station</td> <td>3,741</td> <td>4.0%</td>	Service/Gas Station	3,741	4.0%
Other         2,458         2.6%           Commercial/Office Buildings         2,118         2.3%           Hotel/Motel/etc.         1,276         1.4%           Drug Store/Doctor's Office/Hospital         964         1.0%           Restaurant         881         0.9%           Rental Storage Facility         669         0.7%           School - Elementary/Secondary         612         0.7%           School-College/University         583         0.6%           School-College/University         583         0.6%           Shopping Mall         580         0.6%           School-College/University         583         0.6%           Shopping Mall         580         0.6%           Construction Site         478         0.5%           Construction Site         478         0.5%           Unknown         478         0.5%           Auto Dealership New/Used         397         0.4%           Bar/Nightclub         396         0.4%           Park/Playground         360         0.4%           Gavernment/Public Building         336         0.4%           Liquor Store         308         0.3%           Church/Synagogue/Temple/Mosque			
Commercial/Office Buildings         2,118         2.3%           Hotel/Motel/etc.         1,276         1.4%           Drug Store/Doctor's Office/Hospital         964         1.0%           Restaurant         881         0.9%           Rental Storage Facility         669         0.7%           School - Elementary/Secondary         612         0.7%           School-College/University         583         0.6%           Schoping Mall         580         0.6%           Field/Woods         524         0.6%           Construction Site         478         0.5%           Unknown         478         0.5%           Auto Dealership New/Used         397         0.4%           Bar/Nightclub         396         0.4%           Park/Playground         360         0.4%           Government/Public Building         336         0.4%           Liquor Store         308         0.3%           Church/Synagogue/Temple/Mosque         302         0.3%           Industrial Site         263         0.3%           Gambling Facility/Casino/Race Track         231         0.2%           Air/Bus/Train Teminal         179         0.2%           Rest Area	Specialty Store		2.9%
Hotel/Motel/etc.		2,458	2.6%
Drug Store/Doctor`s Office/Hospital         964         1.0%           Restaurant         881         0.9%           Rental Storage Facility         669         0.7%           School - Elementary/Secondary         612         0.7%           School-College/University         583         0.6%           Schopping Mall         580         0.6%           Field/Woods         524         0.6%           Construction Site         478         0.5%           Unknown         478         0.5%           Auto Dealership New/Used         397         0.4%           Bar/Nightclub         396         0.4%           Park/Playground         360         0.4%           Government/Public Building         336         0.4%           Liquor Store         308         0.3%           Church/Synagogue/Temple/Mosque         302         0.3%           Industrial Site         263         0.3%           Gambling Facility/Casino/Race Track         231         0.2%           Air/Bus/Train Terminal         179         0.2%           Rest Area         140         0.1%           Tribal Lands         131         0.1%           Bank/Savings and Loan	· ·	2,118	2.3%
Restaurant         881         0.9%           Rental Storage Facility         669         0.7%           School - Elementary/Secondary         612         0.7%           School-College/University         583         0.6%           Shopping Mall         580         0.6%           Field/Woods         524         0.6%           Construction Site         478         0.5%           Unknown         478         0.5%           Auto Dealership New/Used         397         0.4%           Bar/Nightclub         396         0.4%           Park/Playground         360         0.4%           Government/Public Building         336         0.4%           Liquor Store         308         0.3%           Church/Synagogue/Temple/Mosque         302         0.3%           Industrial Site         263         0.3%           Gambling Facility/Casino/Race Track         231         0.2%           Air/Bus/Train Terminal         179         0.2%           Air/Bus/Train Terminal         179         0.2%           Rest Area         140         0.1%           Tribal Lands         131         0.1%           Bank/Savings and Loan         124	Hotel/Motel/etc.	1,276	1.4%
Rental Storage Facility         669         0.7%           School - Elementary/Secondary         612         0.7%           School-College/University         583         0.6%           Shopping Mall         580         0.6%           Field/Woods         524         0.6%           Construction Site         478         0.5%           Unknown         478         0.5%           Auto Dealership New/Used         397         0.4%           Bar/Nightclub         396         0.4%           Bar/Nightclub         396         0.4%           Park/Playground         360         0.4%           Government/Public Building         336         0.4%           Liquor Store         308         0.3%           Church/Synagogue/Temple/Mosque         302         0.3%           Industrial Site         263         0.3%           Gambling Facility/Casino/Race Track         231         0.2%           Air/Bus/Train Terminal         179         0.2%           Air/Bus/Train Terminal         179         0.2%           Rest Area         140         0.1%           Tribal Lands         131         0.1%           Bank/Savings and Loan         124	Drug Store/Doctor`s Office/Hospital	964	1.0%
School - Elementary/Secondary         612         0.7%           School-College/University         583         0.6%           Shopping Mall         580         0.6%           Field/Woods         524         0.6%           Construction Site         478         0.5%           Unknown         478         0.5%           Auto Dealership New/Used         397         0.4%           Bar/Nightclub         396         0.4%           Park/Playground         360         0.4%           Government/Public Building         336         0.4%           Government/Public Building         336         0.4%           Government/Public Building         308         0.3%           Church/Synagogue/Temple/Mosque         302         0.3%           Church/Synagogue/Temple/Mosque         302         0.3%           Church/Synagogue/Temple/Mosque         302         0.3%           Gambling Facility/Casino/Race Track         231         0.2%           Gambling Facility/Casino/Race Track         231         0.2%           Air/Bus/Train Terminal         179         0.2%           Rest Area         140         0.1%           Tribal Lands         131         0.1%	Restaurant	881	0.9%
School-College/University         583         0.6%           Shopping Mall         580         0.6%           Field/Woods         524         0.6%           Construction Site         478         0.5%           Unknown         478         0.5%           Auto Dealership New/Used         397         0.4%           Bar/Nightclub         396         0.4%           Park/Playground         360         0.4%           Government/Public Building         336         0.4%           Government/Public Building         336         0.4%           Liquor Store         308         0.3%           Church/Synagogue/Temple/Mosque         302         0.3%           Industrial Site         263         0.3%           Gambling Facility/Casino/Race Track         231         0.2%           Air/Bus/Train Terminal         179         0.2%           Rest Area         140         0.1%           Tribal Lands         131         0.1%           Bank/Savings and Loan         124         0.1%           Camp/Campground         120         0.1%           Lake/Waterway/Beach         109         0.1%           Farm Facility         10         0.1%<	Rental Storage Facility	669	0.7%
Shopping Mall         580         0.6%           Field/Woods         524         0.6%           Construction Site         478         0.5%           Unknown         478         0.5%           Auto Dealership New/Used         397         0.4%           Bar/Nightclub         396         0.4%           Park/Playground         360         0.4%           Government/Public Building         336         0.4%           Liquor Store         308         0.3%           Church/Synagogue/Temple/Mosque         302         0.3%           Industrial Site         263         0.3%           Gambling Facility/Casino/Race Track         231         0.2%           Air/Bus/Train Terminal         179         0.2%           Air/Bus/Train Terminal         179         0.2%           Rest Area         140         0.1%           Tribal Lands         131         0.1%           Bank/Savings and Loan         124         0.1%           Camp/Campground         120         0.1%           Lake/Waterway/Beach         109         0.1%           Farm Facility         104         0.1%           Shelter-Mission/Homeless         79         0.1%	School - Elementary/Secondary	612	0.7%
Field/Woods         524         0.6%           Construction Site         478         0.5%           Unknown         478         0.5%           Auto Dealership New/Used         397         0.4%           Bar/Nightclub         396         0.4%           Park/Playground         360         0.4%           Government/Public Building         336         0.4%           Liquor Store         308         0.3%           Church/Synagogue/Temple/Mosque         302         0.3%           Industrial Site         263         0.3%           Gambling Facility/Casino/Race Track         231         0.2%           Gambling Facility/Casino/Race Track         231         0.2%           Air/Bus/Train Terminal         179         0.2%           Rest Area         140         0.1%           Tribal Lands         131         0.1%           Bank/Savings and Loan         124         0.1%           Camp/Campground         120         0.1%           Lake/Waterway/Beach         109         0.1%           Farm Facility         104         0.1%           Shelter-Mission/Homeless         79         0.1%           Arena/Stadium/Fairgrounds/Coliseum         <	School-College/University	583	0.6%
Construction Site         478         0.5%           Unknown         478         0.5%           Auto Dealership New/Used         397         0.4%           Bar/Nightclub         396         0.4%           Park/Playground         360         0.4%           Government/Public Building         336         0.4%           Liquor Store         308         0.3%           Church/Synagogue/Temple/Mosque         302         0.3%           Industrial Site         263         0.3%           Gambling Facility/Casino/Race Track         231         0.2%           Air/Bus/Train Terminal         179         0.2%           Rest Area         140         0.1%           Tribal Lands         131         0.1%           Bank/Savings and Loan         124         0.1%           Camp/Campground         120         0.1%           Lake/Waterway/Beach         109         0.1%           Farm Facility         104         0.1%           Shelter-Mission/Homeless         79         0.1%           Arena/Stadium/Fairgrounds/Coliseum         49         0.1%           Community Center         43         0.0%           Dock/Wharf/Freight/Modal Terminal	Shopping Mall	580	0.6%
Unknown         478         0.5%           Auto Dealership New/Used         397         0.4%           Bar/Nightclub         396         0.4%           Park/Playground         360         0.4%           Government/Public Building         336         0.4%           Liquor Store         308         0.3%           Church/Synagogue/Temple/Mosque         302         0.3%           Industrial Site         263         0.3%           Gambling Facility/Casino/Race Track         231         0.2%           Air/Bus/Train Terminal         179         0.2%           Rest Area         140         0.1%           Tribal Lands         131         0.1%           Bank/Savings and Loan         124         0.1%           Camp/Campground         120         0.1%           Lake/Waterway/Beach         109         0.1%           Farm Facility         104         0.1%           Shelter-Mission/Homeless         79         0.1%           Arena/Stadium/Fairgrounds/Coliseum         49         0.1%           Community Center         43         0.0%           Dock/Wharf/Freight/Modal Terminal         38         0.0%           Abandoned/Condemned Structures </td <td>Field/Woods</td> <td>524</td> <td>0.6%</td>	Field/Woods	524	0.6%
Auto Dealership New/Used         397         0.4%           Bar/Nightclub         396         0.4%           Park/Playground         360         0.4%           Government/Public Building         336         0.4%           Liquor Store         308         0.3%           Church/Synagogue/Temple/Mosque         302         0.3%           Industrial Site         263         0.3%           Gambling Facility/Casino/Race Track         231         0.2%           Air/Bus/Train Terminal         179         0.2%           Rest Area         140         0.1%           Rest Area         140         0.1%           Tribal Lands         131         0.1%           Bank/Savings and Loan         124         0.1%           Camp/Campground         120         0.1%           Lake/Waterway/Beach         109         0.1%           Farm Facility         104         0.1%           Shelter-Mission/Homeless         79         0.1%           Arena/Stadium/Fairgrounds/Coliseum         49         0.1%           Community Center         43         0.0%           Dock/Wharf/Freight/Modal Terminal         38         0.0%           Abandoned/Condemned Structures	Construction Site	478	0.5%
Bar/Nightclub         396         0.4%           Park/Playground         360         0.4%           Government/Public Building         336         0.4%           Liquor Store         308         0.3%           Church/Synagogue/Temple/Mosque         302         0.3%           Industrial Site         263         0.3%           Gambling Facility/Casino/Race Track         231         0.2%           Air/Bus/Train Terminal         179         0.2%           Rest Area         140         0.1%           Tribal Lands         131         0.1%           Bank/Savings and Loan         124         0.1%           Camp/Campground         120         0.1%           Lake/Waterway/Beach         109         0.1%           Farm Facility         104         0.1%           Shelter-Mission/Homeless         79         0.1%           Arena/Stadium/Fairgrounds/Coliseum         49         0.1%           Community Center         43         0.0%           Dock/Wharf/Freight/Modal Terminal         38         0.0%           Abandoned/Condemned Structures         25         0.0%           Jail/Prison/Penitentiary/Corrections Facility         25         0.0%	Unknown	478	0.5%
Park/Playground         360         0.4%           Government/Public Building         336         0.4%           Liquor Store         308         0.3%           Church/Synagogue/Temple/Mosque         302         0.3%           Industrial Site         263         0.3%           Gambling Facility/Casino/Race Track         231         0.2%           Air/Bus/Train Terminal         179         0.2%           Air/Bus/Train Terminal         179         0.2%           Rest Area         140         0.1%           Tribal Lands         131         0.1%           Bank/Savings and Loan         124         0.1%           Camp/Campground         120         0.1%           Lake/Waterway/Beach         109         0.1%           Farm Facility         104         0.1%           Shelter-Mission/Homeless         79         0.1%           Arena/Stadium/Fairgrounds/Coliseum         49         0.1%           Community Center         43         0.0%           Dock/Wharf/Freight/Modal Terminal         38         0.0%           Abandoned/Condemned Structures         25         0.0%           Jail/Prison/Penitentiary/Corrections Facility         25         0.0%	Auto Dealership New/Used	397	0.4%
Government/Public Building         336         0.4%           Liquor Store         308         0.3%           Church/Synagogue/Temple/Mosque         302         0.3%           Industrial Site         263         0.3%           Gambling Facility/Casino/Race Track         231         0.2%           Air/Bus/Train Terminal         179         0.2%           Rest Area         140         0.1%           Tribal Lands         131         0.1%           Bank/Savings and Loan         124         0.1%           Camp/Campground         120         0.1%           Lake/Waterway/Beach         109         0.1%           Farm Facility         104         0.1%           Shelter-Mission/Homeless         79         0.1%           Arena/Stadium/Fairgrounds/Coliseum         49         0.1%           Community Center         43         0.0%           Dock/Wharf/Freight/Modal Terminal         38         0.0%           Abandoned/Condemned Structures         25         0.0%           Jail/Prison/Penitentiary/Corrections Facility         25         0.0%           Arm Separate From Bank         16         0.0%           Daycare Facility         14         0.0%	Bar/Nightclub	396	0.4%
Government/Public Building         336         0.4%           Liquor Store         308         0.3%           Church/Synagogue/Temple/Mosque         302         0.3%           Industrial Site         263         0.3%           Gambling Facility/Casino/Race Track         231         0.2%           Air/Bus/Train Terminal         179         0.2%           Rest Area         140         0.1%           Tribal Lands         131         0.1%           Bank/Savings and Loan         124         0.1%           Camp/Campground         120         0.1%           Lake/Waterway/Beach         109         0.1%           Farm Facility         104         0.1%           Shelter-Mission/Homeless         79         0.1%           Arena/Stadium/Fairgrounds/Coliseum         49         0.1%           Community Center         43         0.0%           Dock/Wharf/Freight/Modal Terminal         38         0.0%           Abandoned/Condemned Structures         25         0.0%           Jail/Prison/Penitentiary/Corrections Facility         25         0.0%           Arm Separate From Bank         16         0.0%           Daycare Facility         14         0.0%	Park/Playground	360	0.4%
Liquor Store         308         0.3%           Church/Synagogue/Temple/Mosque         302         0.3%           Industrial Site         263         0.3%           Gambling Facility/Casino/Race Track         231         0.2%           Air/Bus/Train Terminal         179         0.2%           Rest Area         140         0.1%           Tribal Lands         131         0.1%           Bank/Savings and Loan         124         0.1%           Camp/Campground         120         0.1%           Lake/Waterway/Beach         109         0.1%           Farm Facility         104         0.1%           Shelter-Mission/Homeless         79         0.1%           Arena/Stadium/Fairgrounds/Coliseum         49         0.1%           Community Center         43         0.0%           Dock/Wharf/Freight/Modal Terminal         38         0.0%           Abandoned/Condemned Structures         25         0.0%           Jail/Prison/Penitentiary/Corrections Facility         25         0.0%           Armusement Park         17         0.0%           ATM Separate From Bank         16         0.0%           Daycare Facility         14         0.0%		336	0.4%
Church/Synagogue/Temple/Mosque         302         0.3%           Industrial Site         263         0.3%           Gambling Facility/Casino/Race Track         231         0.2%           Air/Bus/Train Terminal         179         0.2%           Rest Area         140         0.1%           Tribal Lands         131         0.1%           Bank/Savings and Loan         124         0.1%           Camp/Campground         120         0.1%           Lake/Waterway/Beach         109         0.1%           Farm Facility         104         0.1%           Shelter-Mission/Homeless         79         0.1%           Arena/Stadium/Fairgrounds/Coliseum         49         0.1%           Community Center         43         0.0%           Dock/Wharf/Freight/Modal Terminal         38         0.0%           Abandoned/Condemned Structures         25         0.0%           Jail/Prison/Penitentiary/Corrections Facility         25         0.0%           Armusement Park         17         0.0%           ATM Separate From Bank         16         0.0%           Daycare Facility         14         0.0%           Scale Site         4         0.0%	•	308	0.3%
Industrial Site         263         0.3%           Gambling Facility/Casino/Race Track         231         0.2%           Air/Bus/Train Terminal         179         0.2%           Rest Area         140         0.1%           Tribal Lands         131         0.1%           Bank/Savings and Loan         124         0.1%           Camp/Campground         120         0.1%           Lake/Waterway/Beach         109         0.1%           Farm Facility         104         0.1%           Shelter-Mission/Homeless         79         0.1%           Arena/Stadium/Fairgrounds/Coliseum         49         0.1%           Community Center         43         0.0%           Dock/Wharf/Freight/Modal Terminal         38         0.0%           Abandoned/Condemned Structures         25         0.0%           Jail/Prison/Penitentiary/Corrections Facility         25         0.0%           ATM Separate From Bank         16         0.0%           Daycare Facility         14         0.0%           Scale Site         4         0.0%		302	0.3%
Air/Bus/Train Terminal       179       0.2%         Rest Area       140       0.1%         Tribal Lands       131       0.1%         Bank/Savings and Loan       124       0.1%         Camp/Campground       120       0.1%         Lake/Waterway/Beach       109       0.1%         Farm Facility       104       0.1%         Shelter-Mission/Homeless       79       0.1%         Arena/Stadium/Fairgrounds/Coliseum       49       0.1%         Community Center       43       0.0%         Dock/Wharf/Freight/Modal Terminal       38       0.0%         Abandoned/Condemned Structures       25       0.0%         Jail/Prison/Penitentiary/Corrections Facility       25       0.0%         ATM Separate From Bank       16       0.0%         Daycare Facility       14       0.0%         Scale Site       4       0.0%		263	0.3%
Air/Bus/Train Terminal       179       0.2%         Rest Area       140       0.1%         Tribal Lands       131       0.1%         Bank/Savings and Loan       124       0.1%         Camp/Campground       120       0.1%         Lake/Waterway/Beach       109       0.1%         Farm Facility       104       0.1%         Shelter-Mission/Homeless       79       0.1%         Arena/Stadium/Fairgrounds/Coliseum       49       0.1%         Community Center       43       0.0%         Dock/Wharf/Freight/Modal Terminal       38       0.0%         Abandoned/Condemned Structures       25       0.0%         Jail/Prison/Penitentiary/Corrections Facility       25       0.0%         ATM Separate From Bank       16       0.0%         Daycare Facility       14       0.0%         Scale Site       4       0.0%	Gambling Facility/Casino/Race Track	231	0.2%
Tribal Lands         131         0.1%           Bank/Savings and Loan         124         0.1%           Camp/Campground         120         0.1%           Lake/Waterway/Beach         109         0.1%           Farm Facility         104         0.1%           Shelter-Mission/Homeless         79         0.1%           Arena/Stadium/Fairgrounds/Coliseum         49         0.1%           Community Center         43         0.0%           Dock/Wharf/Freight/Modal Terminal         38         0.0%           Abandoned/Condemned Structures         25         0.0%           Jail/Prison/Penitentiary/Corrections Facility         25         0.0%           Amusement Park         17         0.0%           ATM Separate From Bank         16         0.0%           Daycare Facility         14         0.0%           Scale Site         4         0.0%		179	0.2%
Bank/Savings and Loan         124         0.1%           Camp/Campground         120         0.1%           Lake/Waterway/Beach         109         0.1%           Farm Facility         104         0.1%           Shelter-Mission/Homeless         79         0.1%           Arena/Stadium/Fairgrounds/Coliseum         49         0.1%           Community Center         43         0.0%           Dock/Wharf/Freight/Modal Terminal         38         0.0%           Abandoned/Condemned Structures         25         0.0%           Jail/Prison/Penitentiary/Corrections Facility         25         0.0%           Amusement Park         17         0.0%           ATM Separate From Bank         16         0.0%           Daycare Facility         14         0.0%           Scale Site         4         0.0%	Rest Area	140	0.1%
Camp/Campground         120         0.1%           Lake/Waterway/Beach         109         0.1%           Farm Facility         104         0.1%           Shelter-Mission/Homeless         79         0.1%           Arena/Stadium/Fairgrounds/Coliseum         49         0.1%           Community Center         43         0.0%           Dock/Wharf/Freight/Modal Terminal         38         0.0%           Abandoned/Condemned Structures         25         0.0%           Jail/Prison/Penitentiary/Corrections Facility         25         0.0%           Amusement Park         17         0.0%           ATM Separate From Bank         16         0.0%           Daycare Facility         14         0.0%           Scale Site         4         0.0%	Tribal Lands	131	0.1%
Camp/Campground         120         0.1%           Lake/Waterway/Beach         109         0.1%           Farm Facility         104         0.1%           Shelter-Mission/Homeless         79         0.1%           Arena/Stadium/Fairgrounds/Coliseum         49         0.1%           Community Center         43         0.0%           Dock/Wharf/Freight/Modal Terminal         38         0.0%           Abandoned/Condemned Structures         25         0.0%           Jail/Prison/Penitentiary/Corrections Facility         25         0.0%           Amusement Park         17         0.0%           ATM Separate From Bank         16         0.0%           Daycare Facility         14         0.0%           Scale Site         4         0.0%	Bank/Savings and Loan	124	0.1%
Lake/Waterway/Beach       109       0.1%         Farm Facility       104       0.1%         Shelter-Mission/Homeless       79       0.1%         Arena/Stadium/Fairgrounds/Coliseum       49       0.1%         Community Center       43       0.0%         Dock/Wharf/Freight/Modal Terminal       38       0.0%         Abandoned/Condemned Structures       25       0.0%         Jail/Prison/Penitentiary/Corrections Facility       25       0.0%         Amusement Park       17       0.0%         ATM Separate From Bank       16       0.0%         Daycare Facility       14       0.0%         Scale Site       4       0.0%		120	0.1%
Farm Facility         104         0.1%           Shelter-Mission/Homeless         79         0.1%           Arena/Stadium/Fairgrounds/Coliseum         49         0.1%           Community Center         43         0.0%           Dock/Wharf/Freight/Modal Terminal         38         0.0%           Abandoned/Condemned Structures         25         0.0%           Jail/Prison/Penitentiary/Corrections Facility         25         0.0%           Amusement Park         17         0.0%           ATM Separate From Bank         16         0.0%           Daycare Facility         14         0.0%           Scale Site         4         0.0%		109	0.1%
Shelter-Mission/Homeless         79         0.1%           Arena/Stadium/Fairgrounds/Coliseum         49         0.1%           Community Center         43         0.0%           Dock/Wharf/Freight/Modal Terminal         38         0.0%           Abandoned/Condemned Structures         25         0.0%           Jail/Prison/Penitentiary/Corrections Facility         25         0.0%           Amusement Park         17         0.0%           ATM Separate From Bank         16         0.0%           Daycare Facility         14         0.0%           Scale Site         4         0.0%	•		
Arena/Stadium/Fairgrounds/Coliseum         49         0.1%           Community Center         43         0.0%           Dock/Wharf/Freight/Modal Terminal         38         0.0%           Abandoned/Condemned Structures         25         0.0%           Jail/Prison/Penitentiary/Corrections Facility         25         0.0%           Amusement Park         17         0.0%           ATM Separate From Bank         16         0.0%           Daycare Facility         14         0.0%           Scale Site         4         0.0%			
Community Center         43         0.0%           Dock/Wharf/Freight/Modal Terminal         38         0.0%           Abandoned/Condemned Structures         25         0.0%           Jail/Prison/Penitentiary/Corrections Facility         25         0.0%           Amusement Park         17         0.0%           ATM Separate From Bank         16         0.0%           Daycare Facility         14         0.0%           Scale Site         4         0.0%			
Dock/Wharf/Freight/Modal Terminal         38         0.0%           Abandoned/Condemned Structures         25         0.0%           Jail/Prison/Penitentiary/Corrections Facility         25         0.0%           Amusement Park         17         0.0%           ATM Separate From Bank         16         0.0%           Daycare Facility         14         0.0%           Scale Site         4         0.0%			
Abandoned/Condemned Structures       25       0.0%         Jail/Prison/Penitentiary/Corrections Facility       25       0.0%         Amusement Park       17       0.0%         ATM Separate From Bank       16       0.0%         Daycare Facility       14       0.0%         Scale Site       4       0.0%		38	
Jail/Prison/Penitentiary/Corrections Facility         25         0.0%           Amusement Park         17         0.0%           ATM Separate From Bank         16         0.0%           Daycare Facility         14         0.0%           Scale Site         4         0.0%			
Amusement Park       17       0.0%         ATM Separate From Bank       16       0.0%         Daycare Facility       14       0.0%         Scale Site       4       0.0%			
ATM Separate From Bank         16         0.0%           Daycare Facility         14         0.0%           Scale Site         4         0.0%	-		
Daycare Facility         14         0.0%           Scale Site         4         0.0%			
Scale Site 4 0.0%			
	Military Installation	1	0.0%
	-	•	100%



### 2021 – Larceny Arrestee Age, Race, and Sex



### 2021 Summary:

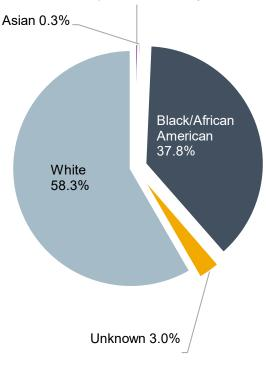
- 9,801 individual arrests reported
- 15.2% were in age group 25-29 and 30-34; group 30-34 had a higher count
- 58.3% were White
- 59.4% were Male

### **Arrestee Age and Sex**

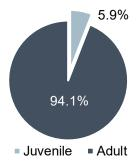
Arrestee Age	Female	Male	Total	Percent
Under 11	1	4	5	0.1%
11-12	8	21	29	0.3%
13-14	39	89	128	1.3%
15	28	74	102	1.0%
16	45	86	131	1.3%
17	67	114	181	1.8%
18	104	131	235	2.4%
19	111	109	220	2.2%
20	129	131	260	2.7%
21	109	135	244	2.5%
22	116	118	234	2.4%
23	120	114	234	2.4%
24	102	117	219	2.2%
25-29	629	859	1,488	15.2%
30-34	641	852	1,493	15.2%
35-39	469	772	1,241	12.7%
40-44	397	563	960	9.8%
45-49	281	431	712	7.3%
50-54	248	440	688	7.0%
55-59	172	352	524	5.3%
60-64	102	181	283	2.9%
Over 64	66	124	190	1.9%
Total:	3,984	5,817	9,801	100%
% Sex:	40.6%	59.4%	100%	

### **Arrestee Race**

Native Hawaiian/Pacific Islander 0.1% American Indian/Alaskan Native 0.4%



### **Arrestee Age**



### **Arrestee Race and Sex**

Arrestee Race	Female	Male	Total	Percent
White	2,403	3,314	5,717	58.3%
Black/African American	1,412	2,294	3,706	37.8%
Unknown	129	166	295	3.0%
American Indian/Alaskan Native	17	26	43	0.4%
Asian	18	14	32	0.3%
Native Hawaiian/Pacific Islander	5	3	8	0.1%
Total:	3,984	5,817	9,801	100%
% Sex:	40.6%	59.4%	100%	



### 2021 - Motor Vehicle Theft



**Definition:** Motor Vehicle Theft is the theft or attempted theft of a self-propelled vehicle that runs on land and not on rails. Joy Riding is included in this classification; Carjacking is not included. Examples of motor vehicles include sport utility vehicles, automobiles, trucks, buses, motorcycles, motor scooters, all-terrain vehicles, and snowmobiles. This includes MICR offense file class 24001.

### 2021 Summary:

- 21,909 reported crimes, a 13.6% increase from 2020
- 21,279 vehicles stolen; 630 attempted
- July had the highest counts; February had the lowest
- Monday had the highest counts; Saturday had the lowest
- 9.4% clearance rate
- 20,078 incidents were reported
- 1,897 incidents were cleared by arrest or exceptional clearance

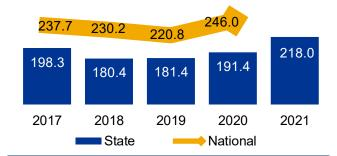
Motor Vehicle Type	Stolen	Recovered	Recovery Rate
Automobiles	19,050	8,823	46.3%
Other	1,617	661	40.9%
Trucks	325	144	44.3%
Recreational	268	73	27.2%
Buses	19	13	68.4%
Total:	21,279	9,714	45.7%

### **Crime Counts**

Year	Michigan Total	Percent Change	Michigan Rate	National Rate*
2017	19,683	-3.9%	198.3	237.7
2018	17,961	-8.7%	180.4	230.2
2019	18,121	0.9%	181.4	220.8
2020	19,293	6.5%	191.4	246.0
2021	21,909	13.6%	218.0	

<sup>\*</sup>FBI national crime statistics from the FBI were unavailable for 2021

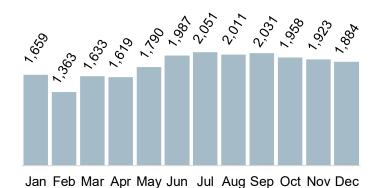
### **Crime Rates**



Crimes by Day

3,356

### **Crimes by Month**



2,920
2,905
Sun Mon Tue Wed Thu Fri Sat



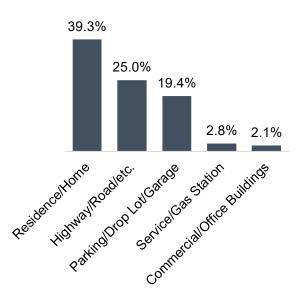
## 2021 - Motor Vehicle Theft Location



### 2021 Summary:

- 39.3% occurred at location Residence/Home
- 25.0% occurred at location Highway/Road/Alley/Street/Sidewalk

### **Top 5 Known Locations**



Location of Crime	Count	Percent
Residence/Home	8,600	39.3%
Highway/Road/Alley/Street/Sidewalk	5,486	25.0%
Parking/Drop Lot/Garage	4,255	19.4%
Service/Gas Station	614	2.8%
Commercial/Office Buildings	454	2.1%
Auto Dealership New/Used	443	2.0%
Other	341	1.6%
Hotel/Motel/etc.	323	1.5%
Specialty Store	161	0.7%
Convenience Store	151	0.7%
Rental Storage Facility	135	0.6%
Restaurant	88	0.4%
Air/Bus/Train Terminal	78	0.4%
Department/Discount Store	76	0.3%
Field/Woods	71	0.3%
Grocery/Supermarket	61	0.3%
Bar/Nightclub	56	0.3%
Unknown	52	0.2%
Liquor Store	49	0.2%
Drug Store/Doctor`s Office/Hospital	48	0.2%
Construction Site	38	0.2%
School-College/University	38	0.2%
Church/Synagogue/Temple/Mosque	37	0.2%
Industrial Site	34	0.2%
School - Elementary/Secondary	29	0.1%
Government/Public Building	28	0.1%
Park/Playground	25	0.1%
Camp/Campground	24	0.1%
Gambling Facility/Casino/Race Track	22	0.1%
Shopping Mall	20	0.1%
Farm Facility	17	0.1%
Rest Area	13	0.1%
Abandoned/Condemned Structures	10	0.0%
Bank/Savings and Loan	6	0.0%
Lake/Waterway/Beach	6	0.0%
Arena/Stadium/Fairgrounds/Coliseum	5	0.0%
Amusement Park	3	0.0%
Dock/Wharf/Freight/Modal Terminal	3	0.0%
Jail/Prison/Penitentiary/Corrections Facility	2	0.0%
Shelter-Mission/Homeless	2	0.0%
ATM Separate From Bank	1	0.0%
Community Center	1	0.0%
Daycare Facility	1	0.0%
Scale Site	1	0.0%
Tribal Lands	1	0.0%
Total:	21,909	100%



## 2021 - Motor Vehicle Theft Arrestee Age, Race, and Sex



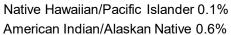
### 2021 Summary:

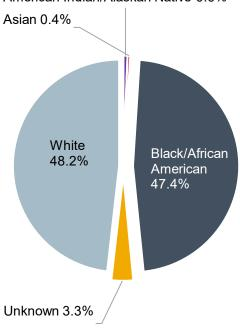
- 1,263 individual arrests reported
- 15.2% were in age group 25-29
- 48.2% were White
- 79.8% were Male

### **Arrestee Age and Sex**

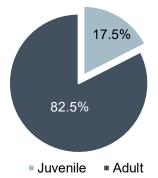
Arrestee Age	Female	Male	Total	Percent
Under 11	0	0	0	0.0%
11-12	0	13	13	1.0%
13-14	8	40	48	3.8%
15	10	53	63	5.0%
16	8	46	54	4.3%
17	7	36	43	3.4%
18	9	47	56	4.4%
19	8	28	36	2.9%
20	8	34	42	3.3%
21	9	34	43	3.4%
22	6	36	42	3.3%
23	9	24	33	2.6%
24	5	16	21	1.7%
25-29	48	144	192	15.2%
30-34	53	135	188	14.9%
35-39	27	107	134	10.6%
40-44	20	70	90	7.1%
45-49	9	53	62	4.9%
50-54	7	46	53	4.2%
55-59	3	36	39	3.1%
60-64	1	7	8	0.6%
Over 64	0	3	3	0.2%
Total:	255	1,008	1,263	100%
% Sex:	20.2%	79.8%	100%	

### **Arrestee Race**





### **Arrestee Age**



### **Arrestee Race and Sex**

Arrestee Race	Female	Male	Total	Percent
White	146	463	609	48.2%
Black/African American	98	501	599	47.4%
Unknown	6	36	42	3.3%
American Indian/Alaskan Native	2	5	7	0.6%
Asian	3	2	5	0.4%
Native Hawaiian/Pacific Islander	0	1	1	0.1%
Total:	255	1,008	1,263	100%
% Sex:	20.2%	79.8%	100%	

## Section 5: Additional Reports

- Hate/Bias Crime
- Domestic Violence
- Law Enforcement Officers Killed or Assaulted
- Secure Cities
- Most in Population Agencies

### **Counting Logic notes:**

- ✓ The Domestic Violence Report uses Victim Counts logic, as described on page 4
- ✓ The Hate Bias Report and the Law Enforcement Officers Killed or Assaulted reports count all victims; no hierarchy is used

Back to table of contents



### **2021 – Hate Bias**



**Definition**: A Hate Crime is a criminal offense committed against a person or property, which is motivated in whole or in part, by the offender's bias against a race, ethnic/national origin, religion, sexual orientation, or mental/physical disability group.

### 2021 Summary:

- 610 incidents
- 769 victims; 564 were people
- Race was the highest bias category at 57.1%;
   Anti-Black/African American had the most counts
- Anti-Law Enforcement was the second largest category at 19.2%

<u>Note</u>: Due to the high level of "Other" entries found to have no true bias, only Anti-Law Enforcement is listed in this category due to the creation of its own bias option utilized solely after April 2021.

An incident is one or more offenses (crimes) committed by a person or group of persons acting together, at the same time and place. A victim of multiple hate crime offenses is counted for each offense. Therefore, the number of offenders can be lower than the number of victims.

	2020	2021	% Change
Incidents	568	610	7.4%
Victims	690	769	11.4%
Offenders	663	710	7.1%
Offenses	605	669	10.6%

Victim Type	Total	Percent
Individual	521	67.8%
Society/Public	160	20.8%
Police Officer	43	5.6%
Business	20	2.6%
Government	9	1.2%
Unknown	6	0.8%
Religious Organization	5	0.7%
Other	5	0.7%
Total:	769	100%

Bias Motivation	Total
Race	439 (57.1%)
Anti-Black/African American	269
Anti-White	75
Anti-American Indian/Alaskan Native	18
Anti-Arab	18
Anti-Multi-Racial Group	17
Anti-Asian	15
Anti-Other Race/Ethnicity/Ancestry	14
Anti-Hispanic or Latino	10
Anti-Native Hawaiian/Pacific Islander	3
Other	148 (19.2%)
Anti-Law Enforcement	148
Sexual Orientation	76 (9.9%)
Anti-Gay	51
Anti-Lesbian	17
Anti-Bisexual	6
Anti-Heterosexual	2
Religion	69 (9.0%)
Anti-Jewish	23
Anti-Islamic	17
Anti-Catholic	8
Anti-Other Religion	6
Anti-Sikh	6
Anti-Atheism/Agnostic	2
Anti-Mormon	2
Anti-Other Christian	2 2 2
Anti-Protestant	2
Anti-Eastern Orthodox	1
Gender	30 (3.9%)
Anti-Transgender	12
Anti-Female	10
Anti-Gender Non-Conforming	7
Anti-Male	1
Disability	7 (0.9%)
Anti-Physical Disability	4
Anti-Mental Disability	3
Total:	769



## 2021 – Hate Bias Victim Age Groups



Victim Age Group 00-09	
Anti-Black or African American	7
Anti-Law Enforcement	1
Anti-White	1
Total:	9

Victim Age Group 10-19	
Anti-Black or African American	44
Anti-Gay	12
Anti-Law Enforcement	6
Anti-Bisexual	4
Anti-Hispanic or Latino	4
Anti-Lesbian	3
Anti-White	3 3 2 2 2 2
Anti-Asian	2
Anti-Gender Non-Conforming	2
Anti-Islamic (Muslim)	2
Anti-Jewish	2
Anti-Transgender	2
Anti-Arab	1
Anti-Female	1
Anti-Heterosexual	1
Anti-Male	1
Anti-Other Race/Ethnicity/Ancestry	1
Total:	91

Victim Age Group 20-29	
Anti-Black or African American	45
Anti-Law Enforcement	17
Anti-Gay	12
Anti-White	10
Anti-Lesbian	6
Anti-Asian	4
Anti-American Indian or Alaska Native	3
Anti-Hispanic or Latino	3
Anti-Islamic (Muslim)	3
Anti-Jewish	
Anti-Arab	2
Anti-Mental Disability	2
Anti-Atheism/Agnostic	1
Anti-Bisexual	1
Anti-Female	1
Anti-Multiple Races, Group	1
Anti-Other Race/Ethnicity/Ancestry	1
Anti-Other Religion	1
Anti-Sikh	1
Anti-Transgender	1
Total:	118

Victim Age Group 30-39		
Anti-Black or African American	37	
Anti-White	21	
Anti-Law Enforcement	18	
Anti-Gay	10	
Anti-Arab	5	
Anti-Lesbian	4	
Anti-Multiple Races, Group	3	
Anti-Other Religion	3	
Anti-American Indian or Alaska Native	2	
Anti-Asian	2	
Anti-Female	2	
Anti-Islamic (Muslim)	2	
Anti-Jewish	2	
Anti-Atheism/Agnostic	1	
Anti-Bisexual	1	
Anti-Catholic	1	
Anti-Eastern Orthodox (Greek, Russian, etc.)	1	
Anti-Heterosexual	1	
Anti-Hispanic or Latino	1	
Anti-Other Race/Ethnicity/Ancestry	1	
Anti-Sikh	1	
Anti-Transgender	1	
Total:	120	

Victim Age Group 40-49	
Anti-Black or African American	35
Anti-White	8
Anti-Law Enforcement	6
Anti-Gay	5
Anti-Arab	4
Anti-Asian	3
Anti-Female	3
Anti-Islamic (Muslim)	3
Anti-Multiple Races, Group	3
Anti-Physical Disability	2
Anti-Sikh	2
Anti-Transgender	2
Anti-American Indian or Alaska Native	1
Anti-Catholic	1
Anti-Jewish	1
Anti-Lesbian	1
Total:	80



## 2021 – Hate Bias Victim Age Groups (cont.)



Victim Age Group 50-59	
Anti-Black or African American	29
Anti-Law Enforcement	10
Anti-White	10
Anti-Gay	6
Anti-Jewish	6
Anti-Arab	3
Anti-Transgender	3
Anti-American Indian or Alaska Native	2
Anti-Other Race/Ethnicity/Ancestry	2
Anti-Asian	1
Anti-Female	1
Anti-Hispanic or Latino	1
Anti-Islamic (Muslim)	1
Anti-Lesbian	1
Anti-Mental Disability	1
Anti-Multiple Races, Group	1
Total:	78

Victim Age Group 60-69	
Anti-Black or African American	11
Anti-Law Enforcement	5
Anti-Other Race/Ethnicity/Ancestry	5
Anti-White	5
Anti-American Indian or Alaska Native	2
Anti-Arab	2
Anti-Asian	2
Anti-Islamic (Muslim)	2
Anti-Gay	1
Anti-Mormon	
Anti-Other Christian	
Anti-Transgender	1
Total:	38

Victim Age Group 70-79	
Anti-Black or African American	3
Anti-Law Enforcement	1
Anti-Physical Disability	1
Total:	5

Victim Age Group > 79		
Anti-Law Enforcement	2	
Anti-Black or African American	1	
Anti-Catholic	1	
Total:	4	

Unknown Age	
Anti-Black or African American	7
Anti-Law Enforcement	5
Anti-Multiple Races, Group	3
Anti-White	2
Anti-Gay	1
Anti-Islamic (Muslim)	1
Anti-Jewish	1
Anti-Lesbian	1
Total:	21

Non-Person Victim	
Anti-Law Enforcement	77
Anti-Black or African American	50
Anti-White	15
Anti-American Indian or Alaska Native	8
Anti-Jewish	8
Anti-Multiple Races, Group	6
Anti-Catholic	5
Anti-Gender Non-Conforming	5
Anti-Gay	4
Anti-Other Race/Ethnicity/Ancestry	4
Anti-Islamic (Muslim)	3
Anti-Native Hawaiian or Other Pacific Islander	3
Anti-Female	2
Anti-Other Religion	2
Anti-Protestant	2
Anti-Sikh	2
Anti-Transgender	2
Anti-Arab	1
Anti-Asian	1
Anti-Hispanic or Latino	1
Anti-Lesbian	1
Anti-Mormon	1
Anti-Other Christian	1
Anti-Physical Disability	1
Total:	205



### 2021 – Hate Bias Weapon Used, Offender Race, and Location



### 2021 Summary:

- 69.2% reported the offender used an Unknown weapon
- 34.5%, occurred at location Residence/Home
- 53.2% of Offenders were White

Weapon Used	Totals	Percent
Unknown	532	69.2%
Personal Weapons	109	14.2%
Knife/Cutting Instrument	29	3.8%
None	27	3.5%
Handgun	26	3.4%
Other	15	2.0%
Motor Vehicle	10	1.3%
Blunt Object	9	1.2%
Firearm (unknown type)	4	0.5%
Explosives	2	0.3%
Rifle	2	0.3%
Shotgun	2	0.3%
Asphyxiation	1	0.1%
Automatic Rifle	1	0.1%
Total:	769	100%

Offender Race	Total	Percent
White	378	53.2%
Unknown	164	23.1%
Black/African American	155	21.8%
American Indian/Alaskan Native	8	1.1%
Asian	4	0.6%
Native Hawaiian/Pacific Islander	1	0.1%
Total:	710	100%

Location	Total	Percent
Residence/Home	265	34.5%
Highway/Road/Alley/Street/Sidewalk	170	22.1%
Parking/Drop Lot/Garage	45	5.9%
School - Elementary/Secondary	43	5.6%
Government/Public Building	30	3.9%
Jail/Prison/Penitentiary/Corrections Facility	24	3.1%
Other	19	2.5%
School - College/University	18	2.3%
Commercial/Office Buildings	15	2.0%
Service/Gas Station	14	1.8%
Hotel/Motel/etc.	13	1.7%
Restaurant	10	1.3%
Church/Synagogue/Temple/Mosque	9	1.2%
Drug Store/Doctors Office/Hospital	9	1.2%
Grocery/Supermarket	9	1.2%
Unknown	7	0.9%
Bar/Nightclub	7	0.9%
Cyberspace	7	0.9%
Department/Discount Store	6	0.8%
Field/Woods	6	0.8%
Convenience Store	5	0.7%
Liquor Store	5	0.7%
Specialty Store	5	0.7%
Bank/Savings and Loan	5	0.7%
Air/Bus/Train Terminal	3	0.4%
Park/Playground	3	0.4%
Community Center	3	0.4%
Gambling Facility/Casino/Race Track	2	0.3%
Lake/Waterway/Beach	2	0.3%
Rental Storage Facility	2	0.3%
Tribal Lands	2	0.3%
Arena/Stadium/Fairgrounds/Coliseum	2	0.3%
Rest Area	1	0.1%
Construction Site	1	0.1%
Shelter-Mission/Homeless	1	0.1%
Shopping Mall	1	0.1%
Total:	769	100%



## 2021 – Hate Bias Total Victims of Bias by Offense



Number of Victims Reported for Each MICR Offense	
13003-Intimidation/Stalking	196
13001-Nonaggravated Assault	126
29000-Damage To Property	87
13002-Aggravated/Felonious Assault	80
53002-Public Peace Other	45
53001-Disorderly Conduct	32
48000-Obstructing Police	30
50000-Obstructing Justice	25
54002-OUIL or OUID	19
35001-Violation of Controlled Substance	14
52001-Weapons Offense Concealed	11
22001-Burglary Forced Entry	9
23007-Larceny Other	8
57001-Trespass	8
24001-Motor Vehicle Theft	7
52003-Weapons Offense Other	7
23005-Larceny Theft from Motor Vehicle	6
11001-Sexual Penetration Penis/Vagina CSC 1st	5
35002-Narcotic Equipment Violations	5
23003-Larceny Theft from Building	4
13004-Non-Fatal Shooting	3
26001-Fraud False Pretense/Swindle/Confidence Game	3
26008-Fraud Hacking/Computer Invasion	
73000-Miscellaneous Criminal Offense	<u> </u>
12000-Robbery	3 3 2
24002-Motor Vehicle as Stolen Property	2
	2
26003-Fraud Impersonation 26006-Fraud Bad Checks	
	2
37000-Obscenity	2
38001-Family Abuse/Neglect Nonviolent	
75000-Solicitation (All Crimes Except Prostitution)	2
09001-Murder/Nonnegligent Manslaughter (Voluntary)	
10001-Kidnapping/Abduction	1
11003-Sexual Penetration Oral/Anal CSC 1st	1
11007-Sexual Contact Forcible CSC 2nd	1
11008-Sexual Contact Forcible CSC 4th	1
20000-Arson	1
22002-Burglary Entry Without Force (Intent)	1
25000-Forgery/Counterfeiting	1
26002-Fraud Credit Card/ATM	1
26007-Fraud Identity Theft	1
27000-Embezzlement	1
30002-Retail Fraud Theft	1
36004-Sex Offense Other	1
38003-Family Other	1
41002-Liquor Violations Other	1
52002-Weapons Offense Explosives	1
56000-Civil Rights	1
70000-Juvenile Runaway	1
Total:	769



## 2021 – Hate Bias Victims of Race Bias by Offense



Race: 439	victims
Anti-Black or African American	269
13003 - Intimidation/Stalking	91
29000 - Damage To Property	45
13001 - Non-Aggravated Assault	42
13002 - Aggravated/Felonious Assault	22
53002 - Public Peace Other	21
53001 - Disorderly Conduct	20
22001 - Burglary Forced Entry	5
48000 - Obstructing Police	4
26008 - Fraud Hacking/Computer Invasion	3
57001 - Trespass	3 3 3 3
52001 - Weapons Offense Concealed	3
52003 - Weapons Offense Other	3
23005 - Larceny Theft from Motor Vehicle	2
56000 - Civil Rights	1
26003 - Fraud Impersonation	1
73000 - Miscellaneous Criminal Offense	1
50000 - Wiscellaneous Chiminal Oriense	1
12000 - Robbery	1
Anti-White	75
13001 - Non-Aggravated Assault	24
13003 - Intimidation/Stalking	14
13002 - Aggravated/Felonious Assault	12
48000 - Obstructing Police	
29000 - Damage To Property	5 3 2 2 2 2 2
53001 - Disorderly Conduct	3
23005 - Larceny Theft from Motor Vehicle	2
50000 - Obstructing Justice	2
54002 - OUIL or OUID	2
25000 - Forgery/Counterfeiting	1
	1
70000 - Juvenile Runaway	
35002 - Narcotic Equipment Violations 53002 - Public Peace Other	1
	-
30002 - Retail Fraud Theft	1
12000 - Robbery 11007 - Sexual Contact Forcible CSC 2nd	1
	1
57001 - Trespass	1
35001 - Violation of Controlled Substance	1
Anti-American Indian or Alaska Native	18
13001 - Non-Aggravated Assault	4
54002 - OUIL or OUID	4
13002 - Aggravated/Felonious Assault	2
52001 - Weapons Offense Concealed	
29000 - Damage To Property	1
23003 - Larceny Theft from Building	1
23005 - Larceny Theft from Motor Vehicle	1
24001 - Motor Vehicle Theft	1
37000 - Obscenity	1
35001 - Violation of Controlled Substance	1

Anti-Arab	
7 11111 7 11 0115	18
13003 - Intimidation/Stalking	11
13001 - Non-Aggravated Assault	2
13002 - Aggravated/Felonious Assault	1
22002 - Burglary Entry Without Force	1
29000 - Damage To Property	1
23007 - Larceny Other	1
54002 - OUIL or OUID	1
Anti-Multiple Races, Group	17
13003 - Intimidation/Stalking	5
13002 - Aggravated/Felonious Assault	3
53002 - Public Peace Other	2 1
29000 - Damage To Property	1
53001 - Disorderly Conduct	1
23007 - Larceny Other	1
37000 - Obscenity	1
50000 - Obstructing Justice	1
48000 - Obstructing Police	1
35001 - Violation of Controlled Substance	1
Anti-Asian	15
13003 - Intimidation/Stalking	5
13001 - Non-Aggravated Assault	4
13002 - Aggravated/Felonious Assault	2
29000 - Damage To Property	
22001 - Burglary Forced Entry	1
48000 - Obstructing Police	1
Anti-Other Race/Ethnicity/Ancestry	14
13003 - Intimidation/Stalking	4
53002 - Public Peace Other	4
13002 - Aggravated/Felonious Assault	3
13001 - Non-Aggravated Assault	1
48000 - Obstructing Police	1
54002 - OUIL or OUID	1
Anti-Hispanic or Latino	10
13003 - Intimidation/Stalking	3
13002 - Aggravated/Felonious Assault	2
13001 - Non-Aggravated Assault	2
29000 - Damage To Property	1
53002 - Public Peace Other	1
35001 - Violation of Controlled Substance	1
	3
Anti-Native Hawaiian or Other Pacific Islander	
Anti-Native Hawaiian or Other Pacific Islander 50000 - Obstructing Justice	1
Anti-Native Hawaiian or Other Pacific Islander	1 1



## 2021 – Hate Bias Victims of Religion and Disability Bias by Offense



Religior	n: 69 victims;
Anti-Jewish	23
13003 - Intimidation/Stalking	9
29000 - Damage To Property	6
23003 - Larceny Theft from Building	2
13001 - Non-Aggravated Assault	2
13002 - Aggravated/Felonious Assault	1
53001 - Disorderly Conduct	1
38003 - Family Other	1
53002 - Public Peace Other	1
Anti-Islamic (Muslim)	17
13003 - Intimidation/Stalking	5
13002 - Aggravated/Felonious Assault	4
29000 - Damage To Property	2
13001 - Non-Aggravated Assault	2
20000 - Arson	1
53001 - Disorderly Conduct	1
10001 - Kidnapping/Abduction	1
36004 - Sex Offense Other	1
Anti-Catholic	8
53001 - Disorderly Conduct	1
26003 - Fraud Impersonation	1
13003 - Intimidation/Stalking	1
13001 - Non-Aggravated Assault	1
50000 - Obstructing Justice	1
54002 - OUIL or OUID	1
35001 - Violation of Controlled Substance	1
52003 - Weapons Offense Other	1
Anti-Other Religion	6
29000 - Damage To Property	2
13003 - Intimidation/Stalking	2
57001 - Trespass	2
Anti-Sikh	6
13002 - Aggravated/Felonious Assault	1
26001 - Fraud False Pretense/Swindle/etc.	
13003 - Intimidation/Stalking	1
13001 - Non-Aggravated Assault	1
50000 - Obstructing Justice	1
48000 - Obstructing Police	1
Anti-Atheism/Agnostic	2
26006 - Fraud Bad Checks	1
23007 - Larceny Other	1
Anti-Mormon	2
26006 - Fraud Bad Checks	1
26007 - Fraud Identity Theft	1

9.0% of all bias crimes	
Anti-Other Christian	2
13002 - Aggravated/Felonious Assault	1
52002 - Weapons Offense Explosives	1
Anti-Protestant	2
50000 - Obstructing Justice	1
54002 - OUIL or OUID	1
Anti-Eastern Orthodox	1
13003 - Intimidation/Stalking	1

Disability: 7 victims; 0.9% of all bias of	rimes
Anti-Physical Disability	4
29000 - Damage To Property	1
13003 - Intimidation/Stalking	1
23007 - Larceny Other	1
48000 - Obstructing Police	1
Anti-Mental Disability	3
53002 - Public Peace Other	2
26002 - Fraud Credit Card/ATM	1



## 2021 – Hate Bias Victims of Sexual Orientation and Gender Bias by Offense



Sexual Orientation: 76 counts, 9.9% of all bi			
Anti-Gay	51		
13003 - Intimidation/Stalking	16		
13002 - Aggravated/Felonious Assault	12		
13001 - Non-Aggravated Assault	10		
29000 - Damage To Property	7		
53002 - Public Peace Other	2		
24001 - Motor Vehicle Theft	1		
48000 - Obstructing Police	1		
11003 - Sexual Penetration Oral/Anal CSC 1st	1		
57001 - Trespass	1		
Anti-Lesbian	17		
13001 - Non-Aggravated Assault	6		
53002 - Public Peace Other	5		
13003 - Intimidation/Stalking	4		
13002 - Aggravated/Felonious Assault	1		
50000 - Obstructing Justice	1		
Anti-Bisexual	6		
13001 - Non-Aggravated Assault	3		
13003 - Intimidation/Stalking	2		
13002 - Aggravated/Felonious Assault	1		
Anti-Heterosexual	2		
13003 - Intimidation/Stalking	1		
13001 - Non-Aggravated Assault	1		

Gender: 30 counts, 3.9% of all bias	
Anti-Transgender	12
13003 - Intimidation/Stalking	3
13002 - Aggravated/Felonious Assault	2
53002 - Public Peace Other	2
29000 - Damage To Property	1
41002 - Liquor Violations Other	1
13001 - Non-Aggravated Assault	1
11008 - Sexual Contact Forcible CSC 4th	1
57001 - Trespass	1
Anti-Female	10
53001 - Disorderly Conduct	4
13003 - Intimidation/Stalking	4
53002 - Public Peace Other	1
11001 - Sexual Penetration Penis/Vagina CSC 1st	1
Anti-Gender Non-Conforming	7
50000 - Obstructing Justice	2
23003 - Larceny Theft from Building	1
35002 - Narcotic Equipment Violations	1
13001 - Non-Aggravated Assault	1
53002 - Public Peace Other	1
11001 - Sexual Penetration Penis/Vagina CSC 1st	1
Anti-Male	1
13001 - Non-Aggravated Assault	1



## 2021 – Hate Bias Victims of Law Enforcement and Other Bias by Offense



Other Bias: 148 counts, 19.2% of all bias	
Anti-Law Enforcement	148
13001 - Non-Aggravated Assault	18
48000 - Obstructing Police	15
29000 - Damage To Property	14
50000 - Obstructing Justice	14
13003 - Intimidation/Stalking	13
13002 - Aggravated/Felonious Assault	10
35001 - Violation of Controlled Substance	9
54002 - OUIL or OUID	8
52001 - Weapons Offense Concealed	6
24001 - Motor Vehicle Theft	5
23007 - Larceny Other	4
22001 - Burglary Forced Entry	3
35002 - Narcotic Equipment Violations	3
13004 - Non-Fatal Shooting	3
11001 - Sexual Penetration Penis/Vagina CSC 1st	3
53001 - Disorderly Conduct	2
38001 - Family Abuse/Neglect Nonviolent	2
26001 - Fraud False Pretense/Swindle/Confidence Game	2
73000 - Miscellaneous Criminal Offense	2
24002 - Motor Vehicle as Stolen Property	2
09001 - Murder/Nonnegligent Manslaughter	2
53002 - Public Peace Other	2
75000 - Solicitation (All Crimes Except Prostitution)	2
52003 - Weapons Offense Other	2
27000 - Embezzlement	1
23005 - Larceny Theft from Motor Vehicle	1



### 2021 - Domestic Violence



**Definition**: Domestic Violence is the occurrence of any of the following acts, by a person, that is not an act of self-defense: causing or attempting to cause physical or mental harm to a family or household member, placing a family or household member in fear of physical or mental harm, causing or attempting to cause a family or household member to engage in involuntary sexual activity by force, threat of force, or duress, and/or engaging in activity toward a family or household member that would cause a reasonable person to feel terrorized, frightened, intimidated, harassed, or molested. This report uses hierarchy for victims of multiple offenses.

### 2021 Summary:

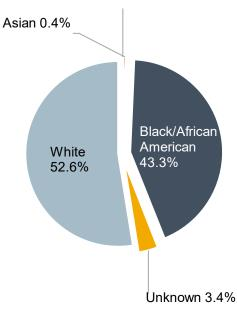
- 16.1% were between the ages 25 and 29
- 52.6% were White
- 71.7% were Female

### Victim Age and Sex

		_			
Victim Age	Female	Male	Unknown	Total	Percent
Under 10	1,124	1,272	16	2,412	3.4%
10-14	1,366	991	2	2,359	3.3%
15-19	3,515	1,443	5	4,963	7.0%
20-24	7,638	1,947	2	9,587	13.6%
25-29	8,843	2,482	2	11,327	16.1%
30-34	8,437	2,533	4	10,974	15.6%
35-39	6,063	2,096	1	8,160	11.6%
40-44	4,420	1,887	2	6,309	8.9%
45-49	2,985	1,405	0	4,390	6.2%
50-54	2,318	1,233	2	3,553	5.0%
55-59	1,545	1,010	0	2,555	3.6%
60-64	992	793	1	1,786	2.5%
65-69	590	418	0	1,008	1.4%
70-74	330	218	0	548	0.8%
75-79	186	113	0	299	0.4%
80-84	90	60	0	150	0.2%
85-89	39	24	0	63	0.1%
90-94	20	8	0	28	0.0%
95-98	6	0	0	6	0.0%
99 or older	2	0	0	2	0.0%
Unknown	52	26	7	85	0.1%
Total:	50,561	19,959	44	70,564	100%
% Sex:	71.7%	28.3%	0.1%	100%	

### **Victim Race**

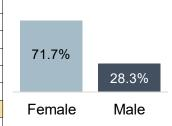
Native Hawaiian/Pacific Islander 0.1% American Indian/Alaskan Native 0.3%



#### Victim Race and Sex

Violini Rudo and Ook						
Victim Race	Female	Male	Unknown	Total	Percent	
White	25,876	11,202	16	37,094	52.6%	
Black/African American	22,695	7,857	5	30,557	43.3%	
Unknown	1,607	747	21	2,375	3.4%	
Asian	211	77	2	290	0.4%	
American Indian/Alaskan Native	139	68	0	207	0.3%	
Native Hawaiian/Pacific Islander	33	8	0	41	0.1%	
Total:	50,561	19,959	44	70,564	100%	
% Sex:	71.7%	28.3%	0.1%	100%		

### Victim Sex





### 2021 – Domestic Violence Victim Injury, Weapon Used, and Victim to Offender Relationship



<u>Note</u>: In 2013, the MICR Unit implemented the Domestic Violence (DV) indicator field. The below counts are incidents where the DV indicator is equal to Yes and the victim to offender relationship was one listed in the "Victim to Offender Relationship" chart. Relationship totals will not match the victim totals; some incidents had multiple offenders but only one victim or vice-versa. Weapon is connected to victim, not offense.

Weapon Used	
Personal Weapons	40,872
No Weapon Type Reported	9,731
None	8,749
Other	2,643
Knife/Cutting Instrument	2,526
Blunt Object	1,713
Handgun	1,587
Motor Vehicle	892
Unknown	630
Firearm (type unknown)	568
Asphyxiation	301
Rifle	93
Shotgun	83
Automatic Handgun	60
Other Firearm	40
Fire/Incendiary Devices	36
Poison	19
Automatic Firearm	14
Automatic Other Firearm	2
Automatic Rifle	2 2 2
Drugs/Narcotics/Sleeping Pills	2
Explosives	1
Total:	70,564

Injury to Victim	
None	31,784
Apparent Minor Injury	28,402
(blank – not reported)	8,464
Severe Laceration	528
Other Major Injury	421
Possible Internal Injury	401
Unconsciousness	271
Apparent Broken Bones	167
Fatal	88
Loss of Teeth	38
Total:	70,564

Victim to Offender Relation	ship
Dating (boy/girlfriend)	19,359
Former Dating (boy/girlfriend)	8,527
Spouse	8,294
Child in Common	7,287
Parent	6,400
Child	5,938
Resident (boy/girlfriend)	4,786
Sibling (brother or sister)	4,463
Other Family Member	2,220
Ex-Spouse	916
Former Resident	771
Step-Child	705
Step-Parent	619
Grandparent	487
Child of Boy/Girlfriend	457
In-Law	362
Common-Law Spouse	359
Grandchild	296
Step-Sibling	139
Total:	72,385



## 2021 – Domestic Violence Offender Information



### 2021 Summary:

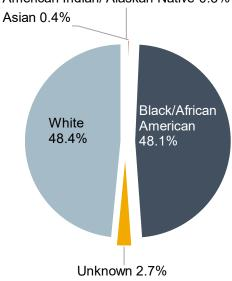
- 18.0% were between the ages 25 and 29
- 48.4% were White
- 72.0% were Male

### Offender Age and Sex

	Ollelluel Age allu Sex						
Offender Age	Female	Male	Unknown	Total	Percent		
Under 10	27	101	0	128	0.2%		
10-14	725	1,027	2	1,754	2.6%		
15-19	1,711	2,921	2	4,634	6.8%		
20-24	2,790	6,182	2	8,974	13.1%		
25-29	3,334	8,936	2	12,272	18.0%		
30-34	3,201	8,922	1	12,124	17.8%		
35-39	2,425	6,557	3	8,985	13.2%		
40-44	1,661	4,961	0	6,622	9.7%		
45-49	1,160	3,253	0	4,413	6.5%		
50-54	913	2,525	1	3,439	5.0%		
55-59	527	1,804	0	2,331	3.4%		
60-64	319	1,023	0	1,342	2.0%		
65-69	169	447	0	616	0.9%		
70-74	72	183	0	255	0.4%		
75-79	38	93	0	131	0.2%		
80-84	21	44	0	65	0.1%		
85-89	4	24	0	28	0.0%		
90-94	4	7	0	11	0.0%		
95-98	0	1	0	1	0.0%		
99 or older	1	6	0	7	0.0%		
Unknown	29	91	0	120	0.2%		
Total:	19,131	49,108	13	68,252	100%		
% Sex:	28.0%	72.0%	0.0%	100%			

### **Offender Race**

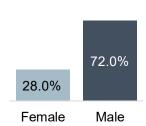
Native Hawaiian/Pacific Islander 0.0% American Indian/ Alaskan Native 0.3%



#### Offender Race and Sex

Chonder rado and cox						
Offender Race	Female	Male	Unknown	Total	Percent	
White	10,238	22,786	6	33,030	48.4%	
Black/African American	8,154	24,690	2	32,846	48.1%	
Unknown	577	1,257	5	1,839	2.7%	
Asian	77	209	0	286	0.4%	
American Indian/Alaskan Native	75	148	0	223	0.3%	
Native Hawaiian/Pacific Islander	10	18	0	28	0.0%	
Total:	19,131	49,108	13	68,252	100%	
% Sex:	28.0%	72.0%	0.0%	100%		

### Offender Sex





## **2021 – Domestic Violence Total Victims by Offense**



Number of Victims Reported for Each MICR Offense					
13001 - Non-Aggravated Assault	46,691	26007 - Fraud Identity Theft	34		
13002 - Aggravated/Felonious Assault	12,277	70000 - Juvenile Runaway	34		
29000 - Damage To Property	1,754	10002 - Parental Kidnapping	30		
13003 - Intimidation/Stalking	1,625	23006 - Larceny Theft of Motor Vehicle			
38001 - Family Abuse/Neglect Nonviolent	1,527	Parts/Accessories	30		
22001 - Burglary Forced Entry	1,075	11006 - Sexual Penetration Object CSC 3rd	24		
23007 - Larceny Other	800	53001 - Disorderly Conduct	22		
50000 - Obstructing Justice	579	73000 - Miscellaneous Criminal Offense	18		
11001 - Sexual Penetration Penis/Vagina CSC 1st	449	55000 - Health And Safety	15		
38003 - Family Other	410	12001 - Carjacking	13		
23003 - Larceny Theft from Building	339	23002 - Larceny Pursesnatching	13		
24001 - Motor Vehicle Theft	334	48000 - Obstructing Police	12		
11007 - Sexual Contact Forcible CSC 2nd	331	26005 - Fraud Wire	11		
22002 - Burglary Entry Without Force (Intent)	214	24002 - Motor Vehicle as Stolen Property	9		
12000 - Robbery	211	25000 - Forgery/Counterfeiting	8		
11008 - Sexual Contact Forcible CSC 4th	196	36002 - Sexual Penetration Nonforcible Other	8		
53002 - Public Peace Other	166	26004 - Fraud Welfare	7		
11003 - Sexual Penetration Oral/Anal CSC 1st	160	21000 - Extortion	6		
11002 - Sexual Penetration Penis/Vagina CSC 3rd	150	26008 - Fraud Hacking/Computer Invasion	6		
26001 - Fraud False Pretense/Swindle/		57002 - Invasion of Privacy Other	6		
Confidence Game	109	23001 - Larceny Pocketpicking	5		
36004 - Sex Offense Other	92	28000 - Recovery of Stolen Property	5		
26002 - Fraud Credit Card/ATM	85	38002 - Family Nonsupport	5		
09001 – Murder/Nonnegligent Manslaughter	83	27000 - Embezzlement	4		
23005 - Larceny Theft from Motor Vehicle	80	54001 - Hit And Run Motor Vehicle Accident	4		
22003 - Burglary Entry w/out Authorization		03000 - Immigration	3		
w/or w/out Force	77	09004 - Justifiable Homicide	3		
20000 - Arson	70	36003 - Peeping Tom	3		
11004 - Sexual Penetration Oral/Anal CSC 3rd	61	09002 - Negligent Homicide/Manslaughter	2		
54002 - OUIL or OUID	54	36001 - Sexual Penetration Nonforcible			
10001 - Kidnapping/Abduction	52	Blood/Affinity	2		
13004 - Non-Fatal Shooting	52	64001 - Human Trafficking Commercial			
11005 - Sexual Penetration Object CSC 1st	40	Sex Acts	2		
26003 - Fraud Impersonation	40	24003 - Motor Vehicle Fraud	1		
57001 - Trespass	35	77000 - Conspiracy (All Crimes)	1		
		Total:	70,564		



### 2021 – Law Enforcement Officers Killed or Assaulted



The Law Enforcement Officers Killed or Assaulted (LEOKA) collection is separate from MICR's crime data collection. Though officer assault and death information are collected thru MICR data, officer deaths are followed up through the FBI's field office for additional information not captured in MICR submissions. For inclusion in this collection, the following criteria must be met:

- Wear/carry a badge and firearm
- Duly sworn with full arrest powers
- Was acting in an official capacity (on or off duty) at the time of assault or death. If killed, the death was directly related to the injuries received during the incident

#### 2021 Summary:

- No change is officer deaths from 2018 to 2021
- Officer assaults have steadily increased since 2015

#### Officers Killed - MICR Offense 09001

Investigative Agency Type	2014	2015	2016	2017	2018	2019	2020	2021
Local Police Departments*	0	0	1	2	1	1	1	0
Michigan State Police	0	0	0	0	0	0	0	1
Sheriff Departments	0	0	2	1	0	0	0	0
Total:	0	0	3	3	1	1	1	1

<sup>\*</sup>Kalamazoo County Sheriff's Office – Sergeant Ryan Proxmire, a nine-year veteran of the Kalamazoo County Sheriff's Office, succumbed to a gunshot wound on August 15<sup>th</sup>, 2021, that he sustained the night before while involved in a vehicle pursuit.

#### Officers Assaulted - MICR Offenses 13001-13004

Investigative Agency Type	2014	2015	2016	2017	2018	2019	2020	2021
Local Police Departments	706	624	732	727	719	714	814	972
Michigan State Police	82	71	60	99	107	93	100	148
Sheriff Departments	258	231	241	241	256	286	343	308
Other State Departments	0	0	0	0	0	0	2	1
Tribal Agencies	0	3	0	0	1	0	5	10
Total:	1,046	929	1,033	1,067	1,083	1,093	1,264	1,439

#### Total LEOKA (both killed and assaulted) by Time of Day and Year

Year	12:01- 2AM	2:01- 4AM	4:01- 6AM	6:01- 8AM	8:01- 10AM	10:01- Noon	12:01- 2PM	2:01- 4PM	4:01- 6PM	6:01- 8PM	8:01- 10PM	10:01- Midnight
2021	189	97	53	32	74	95	108	119	145	162	177	189
2020	167	90	47	40	50	96	94	92	160	119	138	172



### 2021 – Law Enforcement Officers Killed or Assaulted Weapon, Activity, and Assignment



Officers Killed/Assaulted by those with and without Injury and Weapon Used by Offender

	Firearm	Knife	Other Dangerous	Personal Weapon	None	Unknown	Total
Officers with Injury	10	1	72	278	22	3	386
Officers without Injury	133	38	208	544	85	46	1,054
Total:	143	39	280	822	107	49	1,440

### Officers Killed/Assaulted by Type of Activity and Weapon Type

Type of Activity	Total	Firearm	Knife/Other Cutting Instruments	Other	Personal Weapons	None	Unknown
Responding to Disturbance Calls	404	42	15	55	262	29	1
Attempting Other Arrests	265	35	3	55	149	18	5
All Other	206	24	6	39	96	17	24
Handling, Transporting, Custody of Prisoners	179	0	0	17	144	16	2
Traffic Pursuits and Stops	141	12	2	74	42	7	4
Investigating Suspicious Persons or Circumstances	97	9	6	18	53	5	6
Handling Person with Mental Illnesses	82	7	7	7	47	9	5
Civil Disorder (riot, mass disobedience)	20	0	0	4	13	1	2
Burglaries in Progress/Pursuing Burglary Suspects	14	1	0	5	8	0	0
Unknown Activity (blank)	13	0	0	3	6	4	0
Ambush, No Warning	12	7	0	2	2	1	0
Robberies in Progress/Pursuing Robbery Suspects	7	6	0	1	0	0	0
Total:	1,440	143	39	280	822	107	49

### Officers Killed/Assaulted by Type of Activity and Assignment Type

Type of Activity	Total	Two- Officer		Officer chicle	Spe	ective/ ecial jnment	0	ther	None
		Vehicle	Alone	Assisted	Alone	Assisted	Alone	Assisted	
Responding to Disturbance Calls	404	114	85	152	1	1	5	46	0
Attempting Other Arrests	265	54	60	93	7	20	2	29	0
All Other	206	35	52	35	8	7	32	37	0
Handling, Transporting, Custody of Prisoners	179	30	22	31	2	0	24	70	0
Traffic Pursuits and Stops	141	45	56	34	2	1	1	2	0
Investigating Suspicious Persons or Circumstances	97	15	28	30	1	3	2	18	0
Handling Person with Mental Illness	82	16	19	38	1	0	1	7	0
Civil Disorder (riot, mass disobedience)	20	4	4	6	1	2	1	2	0
Burglaries in Progress/Pursuing Burglary Suspects	14	6	3	5	0	0	0	0	0
Unknown Activity (blank)	13	0	0	0	0	0	0	0	13
Ambush, No Warning	12	0	4	1	2	0	2	3	0
Robberies in Progress/Pursuing Robbery Suspects	7	3	1	0	0	2	0	1	0
Total:	1,440	322	334	425	25	36	70	215	13



### 2021 - Secure Cities



The Michigan State Police began a Secure City initiative in 2012. Michigan's 2021 Secure Cities include: Benton Harbor, Detroit, Flint, Hamtramck, Harper Woods, Highland Park, Inkster, Lansing, Muskegon Heights, Pontiac, and Saginaw. Crime counts include incidents from all law enforcement agencies reporting crimes for that city.

#### **Violent Crime compared to last year:**

- Increased for all Secure Cities except for Flint, Harper Woods, Muskegon Heights, and Pontiac
- Robbery decreased for all Secure Cities except Burglary decreased for all Secure Cities for Benton Harbor, Harper Woods, and Inkster

### **Property Crime compared to last year:**

- Decreased for all Secure Cities except for Detroit, Hamtramck, Harper Woods, and Highland Park
- except for Hamtramck and Highland Park



## 2021 - Secure Cities (cont.)



						Total	Rate			Motor	Total	Rate
City and	Year	Murder	Rape	Robbery	Agg.	Violent		Burglary	Larceny			Per
Population			Торо	,	Assault	Crime				Theft	Crime	100,000
<b>Benton Harb</b>	or: Incre	ease in V	iolent C	rime and	Decrease	in Pro	perty Cri	me				·
Pop: 9,710	2020	2	14	13	217	246	2,533.5	68	216	35	319	3,285.3
Pop: 9,660	2021	7	11	16	213	247		41	128	51	220	2,277.4
		250.0%			-1.8%	0.4%		-39.7%			-31.0%	-30.7%
<b>Detroit: Incr</b>												
Pop: 659,616			698	1,841	11,841	14,704		4,585	,	5,709	22,049	-
Pop: 673,708		310	828	1,526				4,415		6,887	23,409	
	Change:				2.7%	0.9%	-1.3%	-3.7%	3.0%	20.6%	6.2%	3.9%
Flint: Decrea						4 405	1 101 1	450	4 4 4 0	0.47	1.010	4 0 4 0 4
Pop: 94,842	2020		116		1,122	1,405		450	,		1,846	
Pop: 94,290	2021	57	78	50	932	1,117		170		166	994	,
	Change:		-32.8%	-55.4%			-20.0%	-62.2%	-42.7%	-32.8%	-46.2%	-45.8%
Hamtramck:							055.0	0.4	400	70	200	4 545 0
Pop: 21,514	2020	1	10	35	138	184	855.3	61	193		326	,
Pop: 21,346	2021	300.0%	20.09/	25		213 15.8%	997.8	78	212	60 -16.7%	350	
Harper Wood	Change:				27.5%		16.7%	27.9%	9.6%	-10.7%	7.4%	8.2%
Pop: 13,679	2020				131	150		11 <b>e</b> 67	248	109	424	3,099.6
Pop: 13,582	2020	3	6 7	10 16	113	136	,	44		97	509	,
Γυρ. 13,302		-100.0%						-34.3%		-11.0%	20.0%	20.9%
Highland Par							-0.7 /6	-34.3/0	40.4 /6	-11.0/6	20.076	20.970
Pop: 10,680	2020	6	13	27	164	210	1,966.3	51	185	62	298	2,790.3
Pop: 10,620	2021	9	13	14	188	224		55		88	366	-
1 op. 10,020	Change:	50.0%	0.0%		14.6%	6.7%					22.8%	23.5%
Inkster: Incr								7.070	20.070	71.570	22.070	20.070
Pop: 24,173	2020		35	25	259	329		156	308	101	565	2,337.3
Pop: 23,999	2021	9	28		300	366		90		105	442	1,841.7
. 56. 25,000	Change:						,	-42.3%		4.0%	-21.8%	,
Lansing: Inc							1	1=1070				
Pop: 118,651	2020		134	196	1,390			1,041	2,055	617	3,713	3,129.3
Pop: 117,865		25	146		1,440	1,785		747	1,752	534		2,573.3
,	Change:	56.3%	9.0%		3.6%	2.8%		-28.2%	-14.7%	-13.5%	-18.3%	-17.8%
Muskegon H		Decrease			nd Prope	erty Crir	ne					
Pop: 10,724	2020	5	13	15	173	206	1,920.9	89	293	56	438	4,084.3
Pop: 10,673	2021	3	17	15	136	171	1,602.2	65	287	40	392	3,672.8
	Change:	-40.0%	30.8%	0.0%	-21.4%	-17.0%	-16.6%	-27.0%	-2.0%	-28.6%	-10.5%	-10.1%
Pontiac: Dec	crease in	both Vic	olent an	d Property	y Crime							
Pop: 59,411	2020		58		690	851	1,432.4	260	768	120	1,148	1,932.3
Pop: 58,834	2021	15	47		609	728	1,237.4	251	675	125	1,051	1,786.4
	Change:		-19.0%			-14.5%					-8.4%	-7.6%
Saginaw: In	crease in	Violent	Crime a	nd Decrea	ase in Pr	operty (	Crime (Pr	operty rate	increase	d due to	lower Pop	ulation)
Pop: 47,767	2020		74	63	928		2,290.3		431	122	804	
Pop: 47,480	2021		61	55			2,420.0			124	802	
	Change:	-51.7%	-17.6%	-12.7%	9.8%	5.0%	5.7%	-6.8%	3.0%	1.6%	-0.2%	0.4%

| Change: | -51.7% | -17.6% | -12.7% | 9.8% | 5.0% | 5.7% | Note: Populations are FBI estimates. Click here for full population caveat.



### 2021 - Most in Population Agencies



The agencies in the state of Michigan that are highest in population are referred to as MIP agencies by the FBI. Michigan's 2021 MIP agencies include: Ann Arbor, Clinton Township, Detroit, Grand Rapids, Lansing, Sterling Heights, and Warren. The below data represents incidents reported only by the primary city agency listed in this report. Their population total is 1,477,421 per the FBI.

### **Violent Crime compared to last year:**

- Increased for all MIP agencies except for Clinton Township and Grand Rapids
- Aggravated Assault increased for all MIP agencies except for Clinton Township
- Robbery decreased for all MIP agencies, except for Warren

### **Property Crime compared to last year:**

- Decreased for all MIP agencies except for Ann Arbor, Detroit, and Warren
- Motor Vehicle theft increased for all MIP agencies except for Lansing
- Burglary decreased for MIP agencies except for Ann Arbor and Warren

	ency and pulation	Year	Murder	Rape	Robbery	Agg. Assault	Total Violent Crime	Rate Per 100,000		Larceny	Motor Vehicle Theft	Total Property Crime	Rate Per 100,000
Ann A	Arbor Pol	ice Depa	rtment:	Increa	se in both	<b>Violent</b>	and Prop	erty Crir	ne				
Pop:	120,647	2020	1	54	38	208	301	249.5	163	1,397	81	1,641	1,360.2
Pop:	119,805	2021	2	59	31	252	344	287.1	198	1,461	92	1,751	1,461.5
		Change:	100.0%	9.3%	-18.4%	21.2%	14.3%	15.1%	21.5%	4.6%	13.6%	6.7%	7.5%
Clinton Township Police Department: Decrease in both Violent and Property Crime													
Pop:	100,884	2020	2	43	30	317	392	388.6	151	924	180	1,255	1,244.0
Pop:	100,094	2021	7	47	27	271	352	351.7	111	916	218	1,245	1,243.8
		Change:	250.0%	9.3%	-10.0%	-14.5%	-10.2%	-9.5%	-26.5%	-0.9%	21.1%	-0.8%	0.0%
Detro	Detroit Police Department: Increase in both Violent and Property Crime												
Pop:	659,616	2020	321	692	1,838	11,751	14,602	2,213.7	4,583	11,705	5,688	21,976	3,331.6
Pop:	673,708	2021	303	818	1,523	12,027	14,671	2,177.6	4,415	12,018	6,838	23,271	3,454.2
		Change:	-5.6%	18.2%	-17.1%	2.3%	0.5%	-1.6%	-3.7%	2.7%	20.2%	5.9%	3.7%
Gran	d Rapids	Police D	epartme	ent: De	crease in	both Vio	ent and	Property	Crime				
Pop:	202,513	2020		151	326	1,433	1,942	959.0	825	4,222	894	5,941	2,933.6
Pop:	201,280	2021	17	150		1,467	1,929	958.4	578	3,577	941	5,096	2,531.8
		Change:	-46.9%	-0.7%	-9.5%	2.4%	-0.7%	-0.1%	-29.9%	-15.3%	5.3%	-14.2%	-13.7%
Lans	ing Police	e Departi	ment: Ir	ncrease	in Violent	Crime a	nd Decre	ease in P	roperty C	rime			
Pop:	118,651	2020		129		1,379	1,720	1,449.6	1,030	2,038	611	3,679	3,100.7
Pop:	117,865	2021	25	142	172	1,430	1,769	1,500.9	745	1,723	533	3,001	2,546.1
		Change:	56.3%	10.1%	-12.2%	3.7%	2.8%	3.5%	-27.7%	-15.5%	-12.8%	-18.4%	-17.9%
Sterli	ing Heigh	ts Police	Depart	ment: I	ncrease in	n Violent	Crime a	nd Decre	ease in Pr	operty C	rime		
Pop:	132,745	2020	2	33	22	179	236	177.8	98	950	154	1,202	905.5
Pop:	131,911	2021	2	35	21	182	240	181.9	89	914	194	1,197	907.4
		Change:	0.0%	6.1%	-4.5%	1.7%	1.7%	2.3%	-9.2%	-3.8%	26.0%	-0.4%	0.2%
Warr	en Police	Departn	nent: In	crease i	in both Vi	olent and	l Propert	y Crime					
Pop:	133,928	2020		108		480	693	517.4	372	1,214	432	2,018	1,506.8
Pop:	132,758	2021	5	110		510	720	542.3	391	1,405	449	2,245	1,691.0
<u> </u>	<u> </u>	Change:		1.9%	2.2%	6.3%	3.9%		5.1%	15.7%	3.9%	11.2%	12.2%

Note: Populations are FBI estimates. Click here for full population caveat.

## Section 6: Offense File Class Hierarchy Mapping

Offense         Hierarchy         Sovereignty           01000         27         Sovereignty           02000         27         Military           03000         27         Immigration           09001         1         Murder/Non-Negligent Manslaughter           09002         1         Negligent Homicide Wehicle/Boat/Snowmobile/Off Road Vehicle           09003         27         Negligent Homicide           09004         27         Justiflable Homicide           09005         99         Death Involving Use of Force by LE           09006         99         In-Custody Death           10001         12         Kidnapping/Abduction           10002         12         Parental Kidnapping           11001         2         Sexual Penetration Penis/Vagina CSC 3rd           11002         2         Sexual Penetration Oral/Anal CSC 1st           11003         2         Sexual Penetration Oral/Anal CSC 3rd           11004         2         Sexual Penetration Object CSC 1st           11005         2         Sexual Penetration Object CSC 3rd           11006         2         Sexual Penetration Object CSC 3rd           11007         4         Sexual Contact Forcible CSC 2rd           11
02000
03000
09001         1         Murder/Non-Negligent Manslaughter           09002         1         Negligent Homicide/Manslaughter           09003         27         Negligent Homicide Vehicle/Boat/Snowmobile/Off Road Vehicle           09004         27         Justifiable Homicide           09005         99         Death Involving Use of Force by LE           09006         99         In-Custody Death           10001         12         Kidnapping/Abduction           10002         12         Parental Kidnapping           11001         2         Sexual Penetration Penis/Vagina CSC 3rd           11002         2         Sexual Penetration Oral/Anal CSC 1st           11003         2         Sexual Penetration Oral/Anal CSC 1st           11004         2         Sexual Penetration Object CSC 3rd           11005         2         Sexual Penetration Object CSC 3rd           11006         2         Sexual Penetration Object CSC 3rd           11007         4         Sexual Contact Forcible CSC 2rd           12000         3         Robbery           12001         3         Carjacking           13001         11         Non-Aggravated Assault           13003         11         Intimidation/Stalking
09002         1         Negligent Homicide/Manslaughter           09003         27         Negligent Homicide Vehicle/Boat/Snowmobile/Off Road Vehicle           09004         27         Justifiable Homicide           09005         99         Death Involving Use of Force by LE           09006         99         In-Custody Death           10001         12         Kidnapping/Abduction           10002         12         Parental Kidnapping           11001         2         Sexual Penetration Penis/Vagina CSC 3rd           11002         2         Sexual Penetration Oral/Anal CSC 1st           11004         2         Sexual Penetration Oral/Anal CSC 3rd           11005         2         Sexual Penetration Object CSC 3rd           11006         2         Sexual Penetration Object CSC 3rd           11007         4         Sexual Penetration Object CSC 3rd           11008         4         Sexual Contact Forcible CSC 2rd           12000         3         Robbery           12001         3         Carjacking           13001         11         Non-Aggravated Assault           13002         4         Aggravated Assault           13003         11         Intimidation/Stalking
09003         27         Negligent Homicide Vehicle/Boat/Snowmobile/Off Road Vehicle           09004         27         Justifiable Homicide           09005         99         Death Involving Use of Force by LE           09006         99         In-Custody Death           10001         12         Kidnapping/Abduction           10002         12         Parental Kidnapping           11001         2         Sexual Penetration Penis/Vagina CSC 3rd           11002         2         Sexual Penetration Oral/Anal CSC 1st           11003         2         Sexual Penetration Oral/Anal CSC 3rd           11004         2         Sexual Penetration Object CSC 3rd           11005         2         Sexual Penetration Object CSC 3rd           11006         2         Sexual Penetration Object CSC 3rd           11007         4         Sexual Contact Forcible CSC 2rd           12000         3         Robbery           12001         3         Carjacking           13001         11         Non-Aggravated Assault           13002         4         Aggravated Assault           13003         11         Intimidation/Stalking           13004         4         Non-Fatal Shooting           14000
09004         27         Justifiable Homicide           09005         99         Death Involving Use of Force by LE           09006         99         In-Custody Death           10001         12         Kidnapping/Abduction           10002         12         Parental Kidnapping           11001         2         Sexual Penetration Penis/Vagina CSC 3rd           11003         2         Sexual Penetration Oral/Anal CSC 3rd           11004         2         Sexual Penetration Object CSC 3rd           11005         2         Sexual Penetration Object CSC 3rd           11006         2         Sexual Penetration Object CSC 3rd           11007         4         Sexual Contact Forcible CSC 2rd           11008         4         Sexual Contact Forcible CSC 4rh           12000         3         Robbery           12001         3         Carjacking           13001         11         Non-Aggravated Assault           13002         4         Aggravated Assault           13003         11         Intimidation/Stalking           13004         4         Non-Fatal Shooting           14000         27         Abortion           20000         8         Arson
09005         99         Death Involving Use of Force by LE           09006         99         In-Custody Death           10001         12         Kidnapping/Abduction           10002         12         Parental Kidnapping           11001         2         Sexual Penetration Penis/Vagina CSC 3rd           11002         2         Sexual Penetration Oral/Anal CSC 3rd           11003         2         Sexual Penetration Oral/Anal CSC 3rd           11004         2         Sexual Penetration Object CSC 3rd           11005         2         Sexual Penetration Object CSC 3rd           11006         2         Sexual Penetration Object CSC 3rd           11007         4         Sexual Contact Forcible CSC 2rd           11008         4         Sexual Contact Forcible CSC 4rd           12000         3         Robbery           12001         3         Carjacking           13001         11         Non-Aggravated Assault           13002         4         Aggravated Assault           13003         11         Intimidation/Stalking           13004         4         Non-Fatal Shooting           14000         27         Abortion           20001         5         Burglary
10001   12
10001   12
10002
11001   2   Sexual Penetration Penis/Vagina CSC 1st     11002   2   Sexual Penetration Penis/Vagina CSC 3rd     11003   2   Sexual Penetration Oral/Anal CSC 1st     11004   2   Sexual Penetration Oral/Anal CSC 3rd     11005   2   Sexual Penetration Object CSC 3rd     11006   2   Sexual Penetration Object CSC 3rd     11007   4   Sexual Contact Forcible CSC 2rd     11008   4   Sexual Contact Forcible CSC 2rd     11000   3   Robbery     12001   3   Carjacking     13001   11   Non-Aggravated Assault     13002   4   Aggravated Assault     13003   11   Intimidation/Stalking     13004   4   Non-Fatal Shooting     14000   27   Abortion     20000   8   Arson     21000   27   Extortion     22001   5   Burglary, Forced Entry     22002   5   Burglary, Entry Without Force (Intent)     22003   27   Burglary, Unlawful Entry (No Intent)     22004   27   Possession of Burglary Tools     23002   6   Larceny, Pocketpicking     23003   6   Larceny, Theft from Building     23004   6   Larceny, Theft from Building     23005   6   Larceny, Theft from Motor Vehicle Parts/ Accessories     23007   6   Larceny, Theft from Motor Vehicle Parts/ Accessories     24001   7   Motor Vehicle Theft     24002   15   Motor Vehicle Fraud     25000   12   Forgery/Counterfeiting
11002
11003
11004
11005         2         Sexual Penetration Object CSC 3 <sup>rd</sup> 11006         2         Sexual Penetration Object CSC 3 <sup>rd</sup> 11007         4         Sexual Contact Forcible CSC 2 <sup>nd</sup> 11008         4         Sexual Contact Forcible CSC 4 <sup>th</sup> 12000         3         Robbery           12001         3         Carjacking           13001         11         Non-Aggravated Assault           13002         4         Aggravated Assault           13003         11         Intimidation/Stalking           13004         4         Non-Fatal Shooting           14000         27         Abortion           20000         8         Arson           21000         27         Extortion           22001         5         Burglary, Forced Entry           22002         5         Burglary, Entry Without Force (Intent)           22003         27         Burglary, Unlawful Entry (No Intent)           22004         27         Possession of Burglary Tools           23001         6         Larceny, Pocketpicking           23002         6         Larceny, Theft from Building           23003         6         Larceny, Theft from Building
11006         2         Sexual Penetration Object CSC 3 <sup>rd</sup> 11007         4         Sexual Contact Forcible CSC 2 <sup>nd</sup> 11008         4         Sexual Contact Forcible CSC 4 <sup>th</sup> 12000         3         Robbery           12001         3         Carjacking           13001         11         Non-Aggravated Assault           13002         4         Aggravated Assault           13003         11         Intimidation/Stalking           13004         4         Non-Fatal Shooting           14000         27         Abortion           20000         8         Arson           21000         27         Extortion           22001         5         Burglary, Forced Entry           22002         5         Burglary, Entry Without Force (Intent)           22003         27         Burglary, Unlawful Entry (No Intent)           22004         27         Possession of Burglary Tools           23001         6         Larceny, Pocketpicking           23002         6         Larceny, Theft from Building           23003         6         Larceny, Theft from Coin Operated Machine/Device           23005         6         Larceny, Theft from Motor Vehicle
11007         4         Sexual Contact Forcible CSC 2 <sup>nd</sup> 11008         4         Sexual Contact Forcible CSC 4 <sup>th</sup> 12000         3         Robbery           12001         3         Carjacking           13001         11         Non-Aggravated Assault           13002         4         Aggravated Assault           13003         11         Intimidation/Stalking           13004         4         Non-Fatal Shooting           14000         27         Abortion           20000         8         Arson           21000         27         Extortion           22001         5         Burglary, Forced Entry           22002         5         Burglary, Entry Without Force (Intent)           22003         27         Burglary, Entry Without Force (Intent)           22004         27         Possession of Burglary Tools           23001         6         Larceny, Pocketpicking           23001         6         Larceny, Purse Snatching           23002         6         Larceny, Theft from Building           23004         6         Larceny, Theft from Coin Operated Machine/Device           23005         6         Larceny, Theft of Motor Vehicle Parts/ Acc
11008         4         Sexual Contact Forcible CSC 4 <sup>th</sup> 12000         3         Robbery           12001         3         Carjacking           13001         11         Non-Aggravated Assault           13002         4         Aggravated Assault           13003         11         Intimidation/Stalking           13004         4         Non-Fatal Shooting           14000         27         Abortion           20000         8         Arson           21000         27         Extortion           22001         5         Burglary, Forced Entry           22002         5         Burglary, Entry Without Force (Intent)           22003         27         Burglary, Unlawful Entry (No Intent)           22004         27         Possession of Burglary Tools           23001         6         Larceny, Pocketpicking           23002         6         Larceny, Purse Snatching           23003         6         Larceny, Theft from Building           23004         6         Larceny, Theft from Motor Vehicle           23005         6         Larceny, Theft of Motor Vehicle Parts/ Accessories           23007         6         Larceny, Other
12000         3         Robbery           12001         3         Carjacking           13001         11         Non-Aggravated Assault           13002         4         Aggravated Assault           13003         11         Intimidation/Stalking           13004         4         Non-Fatal Shooting           14000         27         Abortion           20000         8         Arson           21000         27         Extortion           22001         5         Burglary, Forced Entry           22002         5         Burglary, Entry Without Force (Intent)           22003         27         Burglary, Unlawful Entry (No Intent)           22004         27         Possession of Burglary Tools           23001         6         Larceny, Pocketpicking           23002         6         Larceny, Purse Snatching           23003         6         Larceny, Theft from Building           23004         6         Larceny, Theft from Coin Operated Machine/Device           23005         6         Larceny, Theft from Motor Vehicle           23007         6         Larceny, Theft of Motor Vehicle Parts/ Accessories           23007         6         Larceny, Theft of Motor Veh
12001         3         Carjacking           13001         11         Non-Aggravated Assault           13002         4         Aggravated Assault           13003         11         Intimidation/Stalking           13004         4         Non-Fatal Shooting           14000         27         Abortion           20000         8         Arson           21000         27         Extortion           22001         5         Burglary, Forced Entry           22002         5         Burglary, Entry Without Force (Intent)           22003         27         Burglary, Unlawful Entry (No Intent)           22004         27         Possession of Burglary Tools           23001         6         Larceny, Pocketpicking           23002         6         Larceny, Purse Snatching           23003         6         Larceny, Theft from Building           23004         6         Larceny, Theft from Coin Operated Machine/Device           23005         6         Larceny, Theft from Motor Vehicle           23006         6         Larceny, Theft of Motor Vehicle Parts/ Accessories           23007         6         Larceny, Other           24001         7         Motor Vehicle Theft<
13001         11         Non-Aggravated Assault           13002         4         Aggravated Assault           13003         11         Intimidation/Stalking           13004         4         Non-Fatal Shooting           14000         27         Abortion           20000         8         Arson           21000         27         Extortion           22001         5         Burglary, Forced Entry           22002         5         Burglary, Entry Without Force (Intent)           22003         27         Burglary, Unlawful Entry (No Intent)           22004         27         Possession of Burglary Tools           23001         6         Larceny, Pocketpicking           23002         6         Larceny, Purse Snatching           23003         6         Larceny, Theft from Building           23004         6         Larceny, Theft from Coin Operated Machine/Device           23005         6         Larceny, Theft from Motor Vehicle           23006         6         Larceny, Theft of Motor Vehicle Parts/ Accessories           23007         6         Larceny, Other           24001         7         Motor Vehicle Theft           24002         15         Motor Vehi
13002         4         Aggravated Assault           13003         11         Intimidation/Stalking           13004         4         Non-Fatal Shooting           14000         27         Abortion           20000         8         Arson           21000         27         Extortion           22001         5         Burglary, Forced Entry           22002         5         Burglary, Entry Without Force (Intent)           22003         27         Burglary, Unlawful Entry (No Intent)           22004         27         Possession of Burglary Tools           23001         6         Larceny, Pocketpicking           23002         6         Larceny, Purse Snatching           23003         6         Larceny, Theft from Building           23004         6         Larceny, Theft from Coin Operated Machine/Device           23005         6         Larceny, Theft from Motor Vehicle           23006         6         Larceny, Theft of Motor Vehicle Parts/ Accessories           23007         6         Larceny, Other           24001         7         Motor Vehicle Theft           24002         15         Motor Vehicle Fraud           25000         12         Forgery/Count
13003         11         Intimidation/Stalking           13004         4         Non-Fatal Shooting           14000         27         Abortion           20000         8         Arson           21000         27         Extortion           22001         5         Burglary, Forced Entry           22002         5         Burglary, Entry Without Force (Intent)           22003         27         Burglary, Unlawful Entry (No Intent)           22004         27         Possession of Burglary Tools           23001         6         Larceny, Pocketpicking           23002         6         Larceny, Purse Snatching           23003         6         Larceny, Theft from Building           23004         6         Larceny, Theft from Coin Operated Machine/Device           23005         6         Larceny, Theft from Motor Vehicle           23006         6         Larceny, Theft of Motor Vehicle Parts/ Accessories           23007         6         Larceny, Other           24001         7         Motor Vehicle Theft           24002         15         Motor Vehicle Fraud           25000         12         Forgery/Counterfeiting
13004         4         Non-Fatal Shooting           14000         27         Abortion           20000         8         Arson           21000         27         Extortion           22001         5         Burglary, Forced Entry           22002         5         Burglary, Entry Without Force (Intent)           22003         27         Burglary, Unlawful Entry (No Intent)           22004         27         Possession of Burglary Tools           23001         6         Larceny, Pocketpicking           23002         6         Larceny, Purse Snatching           23003         6         Larceny, Theft from Building           23004         6         Larceny, Theft from Coin Operated Machine/Device           23005         6         Larceny, Theft from Motor Vehicle           23006         6         Larceny, Theft of Motor Vehicle Parts/ Accessories           23007         6         Larceny, Other           24001         7         Motor Vehicle Theft           24002         15         Motor Vehicle Fraud           25000         12         Forgery/Counterfeiting
14000         27         Abortion           20000         8         Arson           21000         27         Extortion           22001         5         Burglary, Forced Entry           22002         5         Burglary, Entry Without Force (Intent)           22003         27         Burglary, Unlawful Entry (No Intent)           22004         27         Possession of Burglary Tools           23001         6         Larceny, Pocketpicking           23002         6         Larceny, Purse Snatching           23003         6         Larceny, Theft from Building           23004         6         Larceny, Theft from Coin Operated Machine/Device           23005         6         Larceny, Theft from Motor Vehicle           23006         6         Larceny, Theft of Motor Vehicle Parts/ Accessories           23007         6         Larceny, Other           24001         7         Motor Vehicle Theft           24002         15         Motor Vehicle Fraud           25000         12         Forgery/Counterfeiting
20000         8         Arson           21000         27         Extortion           22001         5         Burglary, Forced Entry           22002         5         Burglary, Entry Without Force (Intent)           22003         27         Burglary, Unlawful Entry (No Intent)           22004         27         Possession of Burglary Tools           23001         6         Larceny, Pocketpicking           23002         6         Larceny, Purse Snatching           23003         6         Larceny, Theft from Building           23004         6         Larceny, Theft from Coin Operated Machine/Device           23005         6         Larceny, Theft from Motor Vehicle           23006         6         Larceny, Theft of Motor Vehicle Parts/ Accessories           23007         6         Larceny, Other           24001         7         Motor Vehicle Theft           24002         15         Motor Vehicle as Stolen Property           24003         13         Motor Vehicle Fraud           25000         12         Forgery/Counterfeiting
2100027Extortion220015Burglary, Forced Entry220025Burglary, Entry Without Force (Intent)2200327Burglary, Unlawful Entry (No Intent)2200427Possession of Burglary Tools230016Larceny, Pocketpicking230026Larceny, Purse Snatching230036Larceny, Theft from Building230046Larceny, Theft from Coin Operated Machine/Device230056Larceny, Theft from Motor Vehicle230066Larceny, Theft of Motor Vehicle Parts/ Accessories230076Larceny, Other240017Motor Vehicle Theft2400215Motor Vehicle as Stolen Property2400313Motor Vehicle Fraud2500012Forgery/Counterfeiting
22001 5 Burglary, Forced Entry 22002 5 Burglary, Entry Without Force (Intent) 22003 27 Burglary, Unlawful Entry (No Intent) 22004 27 Possession of Burglary Tools 23001 6 Larceny, Pocketpicking 23002 6 Larceny, Purse Snatching 23003 6 Larceny, Theft from Building 23004 6 Larceny, Theft from Coin Operated Machine/Device 23005 6 Larceny, Theft from Motor Vehicle 23006 6 Larceny, Theft of Motor Vehicle Parts/ Accessories 23007 6 Larceny, Other 24001 7 Motor Vehicle Theft 24002 15 Motor Vehicle Fraud 25000 12 Forgery/Counterfeiting
220025Burglary, Entry Without Force (Intent)2200327Burglary, Unlawful Entry (No Intent)2200427Possession of Burglary Tools230016Larceny, Pocketpicking230026Larceny, Purse Snatching230036Larceny, Theft from Building230046Larceny, Theft from Coin Operated Machine/Device230056Larceny, Theft from Motor Vehicle230066Larceny, Theft of Motor Vehicle Parts/ Accessories230076Larceny, Other240017Motor Vehicle Theft2400215Motor Vehicle as Stolen Property2400313Motor Vehicle Fraud2500012Forgery/Counterfeiting
22003 27 Burglary, Unlawful Entry (No Intent) 22004 27 Possession of Burglary Tools 23001 6 Larceny, Pocketpicking 23002 6 Larceny, Purse Snatching 23003 6 Larceny, Theft from Building 23004 6 Larceny, Theft from Coin Operated Machine/Device 23005 6 Larceny, Theft from Motor Vehicle 23006 6 Larceny, Theft of Motor Vehicle Parts/ Accessories 23007 6 Larceny, Other 24001 7 Motor Vehicle Theft 24002 15 Motor Vehicle Fraud 25000 12 Forgery/Counterfeiting
2200427Possession of Burglary Tools230016Larceny, Pocketpicking230026Larceny, Purse Snatching230036Larceny, Theft from Building230046Larceny, Theft from Coin Operated Machine/Device230056Larceny, Theft from Motor Vehicle230066Larceny, Theft of Motor Vehicle Parts/ Accessories230076Larceny, Other240017Motor Vehicle Theft2400215Motor Vehicle as Stolen Property2400313Motor Vehicle Fraud2500012Forgery/Counterfeiting
23001 6 Larceny, Pocketpicking 23002 6 Larceny, Purse Snatching 23003 6 Larceny, Theft from Building 23004 6 Larceny, Theft from Coin Operated Machine/Device 23005 6 Larceny, Theft from Motor Vehicle 23006 6 Larceny, Theft of Motor Vehicle Parts/ Accessories 23007 6 Larceny, Other 24001 7 Motor Vehicle Theft 24002 15 Motor Vehicle as Stolen Property 24003 13 Motor Vehicle Fraud 25000 12 Forgery/Counterfeiting
23002 6 Larceny, Purse Snatching 23003 6 Larceny, Theft from Building 23004 6 Larceny, Theft from Coin Operated Machine/Device 23005 6 Larceny, Theft from Motor Vehicle 23006 6 Larceny, Theft of Motor Vehicle Parts/ Accessories 23007 6 Larceny, Other 24001 7 Motor Vehicle Theft 24002 15 Motor Vehicle as Stolen Property 24003 13 Motor Vehicle Fraud 25000 12 Forgery/Counterfeiting
23003 6 Larceny, Theft from Building 23004 6 Larceny, Theft from Coin Operated Machine/Device 23005 6 Larceny, Theft from Motor Vehicle 23006 6 Larceny, Theft of Motor Vehicle Parts/ Accessories 23007 6 Larceny, Other 24001 7 Motor Vehicle Theft 24002 15 Motor Vehicle as Stolen Property 24003 13 Motor Vehicle Fraud 25000 12 Forgery/Counterfeiting
23004 6 Larceny, Theft from Coin Operated Machine/Device 23005 6 Larceny, Theft from Motor Vehicle 23006 6 Larceny, Theft of Motor Vehicle Parts/ Accessories 23007 6 Larceny, Other 24001 7 Motor Vehicle Theft 24002 15 Motor Vehicle as Stolen Property 24003 13 Motor Vehicle Fraud 25000 12 Forgery/Counterfeiting
23005 6 Larceny, Theft from Motor Vehicle 23006 6 Larceny, Theft of Motor Vehicle Parts/ Accessories 23007 6 Larceny, Other 24001 7 Motor Vehicle Theft 24002 15 Motor Vehicle as Stolen Property 24003 13 Motor Vehicle Fraud 25000 12 Forgery/Counterfeiting
23006 6 Larceny, Theft of Motor Vehicle Parts/ Accessories 23007 6 Larceny, Other 24001 7 Motor Vehicle Theft 24002 15 Motor Vehicle as Stolen Property 24003 13 Motor Vehicle Fraud 25000 12 Forgery/Counterfeiting
23007 6 Larceny, Other 24001 7 Motor Vehicle Theft 24002 15 Motor Vehicle as Stolen Property 24003 13 Motor Vehicle Fraud 25000 12 Forgery/Counterfeiting
240017Motor Vehicle Theft2400215Motor Vehicle as Stolen Property2400313Motor Vehicle Fraud2500012Forgery/Counterfeiting
2400215Motor Vehicle as Stolen Property2400313Motor Vehicle Fraud2500012Forgery/Counterfeiting
24003 13 Motor Vehicle Fraud 25000 12 Forgery/Counterfeiting
25000 12 Forgery/Counterfeiting
26001 13 Fraud, False Pretense/Swindle/Confidence Game
26002 13 Fraud, Credit Card/ATM
26003 13 Fraud, Impersonation
26004 13 Fraud, Welfare
26005 13 Fraud, Wire
26006 27 Fraud, Bad Checks
LOUGO LI II IAAA, DAA OHOONG
· · · · · · · · · · · · · · · · · · ·
· · · · · · · · · · · · · · · · · · ·

Offense	Hierarchy	Offense Description
28000	15	Recovery of Stolen Property
29000	16	Damage to Property
30001	13	Retail Fraud, Misrepresentation
30002	6	Retail Fraud, Theft
30003	13	Retail Fraud, Refund/Exchange
30004	6	Organized Retail Fraud
35001	19	Violation of Controlled Substance Act
35002	19	Narcotic Equipment Violations
36001	11	Sexual Penetration, Non-Forcible, Blood/Affinity
36002	11	Sexual Penetration, Non-Forcible, Other
36003	27	Peeping Tom
36004	27	Sex Offense, Other
37000	25	Obscenity
38001	21	Family, Abuse/Neglect Non-Violent
38002	21	Family, Non-Support
38003	27	Family, Other
39001	20	Gambling, Betting/Wagering
39002	20	Gambling, Operating/Promoting/Assisting
39003	20	Gambling, Equipment Violations
39004	20	Gambling, Sports Tampering
40001	18	Commercialized Sex, Prostitution
40002	18	Commercialized Sex, Assisting/Promoting Prostitution
40003	18	Purchasing Prostitution
41001	23	Liquor License, Establishment
41002	23	Liquor Violations, Other
42000	24	Drunkenness
48000	27	Obstructing Police
49000	27	Escape/Flight
50000	27	Obstructing Justice
51000	27	Bribery
52001	17	Weapons Offense, Concealed
52002	17	Weapons Offense, Explosives
52003	17	Weapons Offense, Other
53001	25	Disorderly Conduct
53002	27	Public Peace, Other
54001	27	Hit and Run Motor Vehicle Accident
54002	22	OUIL or OUID
55000	27	Health and Safety
56000	27	Civil Rights
57001	27	Trespass
57002	27	Invasion of Privacy, Other
58000	27	Smuggling
59000	27	Election Laws
60000	27	Antitrust
61000	27	Tax/Revenue
62000	27	Conservation
63000	26	Vagrancy
64001	9	Human Trafficking, Commercial Sex Acts
64002	10	Human Trafficking, Involuntary Servitude
70000	28	Juvenile Runaway
72000	18	Animal Cruelty
73000	27	Miscellaneous Criminal Offense
75000	27	Solicitation (all crimes except prostitution)
77000	27	Conspiracy (all crimes)
11000	<u> </u>	Conspiracy (all Gillies)

Back to table of contents

## Section 6: Full Year Submissions by County

Statewide Jurisd	iction
MI3300100	Michigan State Police
MI3399800	Department of Natural Resources
Alcona	
MI0110100	Alcona County Sheriff's Office
Alger	
MI0210200	Alger County Sheriff's Office
MI0260200	Munising Police Department
Allegan	
MI0310300	Allegan County Sheriff's Office
MI0321000	Allegan Police Department
MI0335300	Douglas Police Department
MI0364100	Otsego Police Department
MI0367000	Plainwell Department of Public Safety
MI0381100	Wayland Police Department
Alpena	
MI0410400	Alpena County Sheriff's Office
MI0421500	Alpena Police Department
Antrim	
MI0510500	Antrim County Sheriff's Office
Arenac	
MI0610600	Arenac County Sheriff's Office
Baraga - None	
Barry	
MI0810800	Barry County Sheriff's Office
MI0823400	Barry Township Police Department
MI0846400	Hastings Police Department
MI0860700	Nashville Police Department
Bay	
MI0910900	Bay County Sheriff's Office
MI0923900	Bay City Department of Public Safety
MI0938300	Essexville Police Department
MI0991500	Hampton Township Police Department
Benzie	
MI1011000	Benzie County Sheriff's Office
Berrien	
MI1111100	Berrien County Sheriff's Office
MI1123300	Baroda-Lake Township Police Department
MI1124800	Benton Harbor Department of Public Safety
MI1124900	Benton Township Police Department
MI1125200	Berrien Springs-Oronoko Township
MI1126800	Bridgman Police Department
MI1127600	Buchanan Police Department
MI1136800	Eau Claire Police Department
MI1161100	New Buffalo Police Department
MI1161900	Niles Police Department
MI1172600	Saint Joseph Department of Public Safety
MI1176600	Lincoln Township Police Department
MI1177900	Three Oaks Police Department
MI1181000	Watervliet Police Department

144405000	
MI1185300	Coloma Township Police Department
MI1187100	Chikaming Township Police Department
MI1187700	Saint Joseph Township Police Department
Branch	
MI1227200	Bronson Police Department
MI1232200	Coldwater Police Department
MI1268800	Quincy Police Department
MI1279000	Union City Police Department
Calhoun	
MI1311300	Calhoun County Sheriff's Office
MI1320700	Albion Department of Public Safety
MI1323700	Battle Creek Police Department
MI1337900	Emmett Township Department of Public Safety
MI1356000	Marshall Police Department
Cass	
MI1429700	Cassopolis Police Department
MI1435400	Dowagiac Police Department
MI1437200	Ontwa Township - Edwardsburg Police Department
Charlevoix	
MI1511500	Charlevoix County Sheriff's Office
MI1526400	Boyne City Police Department
MI1530600	Charlevoix Police Department
MI1536200	East Jordan Police Department
Cheboygan	
MI1611600	Cheboygan County Sheriff's Office
MI1630900	Cheboygan Department of Public Safety
MI1654600	Mackinaw City Police Department
MI1684700	Tuscarora Township Police Department
Chippewa	
MI1711700	Chippewa County Sheriff's Office
MI1750800	Kinross Township Police Department
MI1773400	Sault Sainte Marie Police Department
Clare	
MI1811800	Clare County Sheriff's Office
MI1831300	Clare Police Department
Clinton	
MI1911900	Clinton County Sheriff's Office
MI1923600	Bath Township Police Department
MI1935000	Dewitt Police Department
MI1937800	Elsie Police Department
MI1964300	Ovid Police Department
MI1972500	Saint Johns Police Department
MI1985700	Dewitt Township Police Department
Crawford	
MI2012000	Crawford County Sheriff's Office
MI2044000	Grayling Department of Public Safety
Delta	
MI2112100	Delta County Sheriff's Office
MI2138200	Escanaba Department of Public Safety
MI2142400	Gladstone Department of Public Safety
<b>Dickinson - None</b>	
Eaton	
MI2330700	Charlotte Police Department
MI2336700	Eaton Rapids Police Department

MI2343500	Grand Ledge Police Department
Emmet	
MI2412400	Emmet County Sheriff's Office
MI2466200	Petoskey Department of Public Safety
Genesee	
MI2512500	Genesee County Sheriff's Office
MI2521900	Argentine Township Police Department
MI2531400	Clayton Township Police Department
MI2532100	Clio Police Department
MI2534200	Davison Police Department
MI2539300	Fenton Police Department
MI2539800	Flint Police Department
MI2539900	Flint Township Police Department
MI2540000	Flushing Police Department
MI2540100	Flushing Township Police Department
MI2542200	Genesee Township Police Department
MI2543100	Grand Blanc Police Department
MI2553500	Linden Police Department
MI2559800	Mount Morris Police Department
MI2565000	Metro Police Authority of Genesee County
MI2583900	Burton Police Department
MI2584500	Mount Morris Township Police Department
MI2585200	Grand Blanc Township Police Department
MI2586000	Davison Township Police Department
MI2586900	Richfield Township Police Department
MI2589700	Genesee County Parks Police Department
MI2589900	Montrose Township Police Department
MI2590400	University of Michigan Police Department - Flint
Gladwin	oniversity of Midnigari Folice Department - Filmt
MI2612600	Gladwin County Sheriff's Office
MI2624200	Beaverton Police Department
MI2642500	Gladwin Police Department
Gogebic	Ciddwii i Giloo Boparanone
MI2712700	Gogebic County Sheriff's Office
MI2749400	Ironwood Department of Public Safety
Grand Traverse	Tronwood Beparations of Fabric Saloty
MI2812800	Grand Traverse County Sheriff's Office
MI2878100	Traverse City Police Department
Gratiot	Traited dity i didd Doparation
MI2912900	Gratiot County Sheriff's Office
MI2921300	Alma Police Department
MI2926600	Breckenridge Police Department
MI2972700	Saint Louis Police Department
Hillsdale	Cante Edulo 1 Ondo Doparationit
MI3013000	Hillsdale County Sheriff's Office
MI3047300	Hillsdale Police Department
MI3074500	Somerset Township Police Department
Houghton	Comoract Township Tolloo Bopartmont
MI3113100	Houghton County Sheriff's Office
MI3145400	Hancock Police Department
MI3148000	Houghton Police Department
MI3152200	Laurium Police Department
MI3188500	Michigan Technological University Department of Public Safety
14110 100000	iviloringan Toolinological Onliversity Department of Fubile Salety

Huron	
MI3213200	Huron County Sheriff's Office
MI3222800	Bad Axe Police Department
MI3229300	Caseville Police Department
MI3237600	Elkton Police Department
MI3245600	Harbor Beach Police Department
MI3264400	Owendale Police Department
MI3267400	Port Austin Police Department
MI3273800	Sebewaing Police Department
Ingham	Cobewaing Folice Department
MI3313300	Ingham County Sheriff's Office
MI3336400	East Lansing Police Department
MI3351900	Lansing Police Department
MI3352800	Leslie Police Department
MI3356300	Mason Police Department
MI3358100	Michigan State University Police Department
MI3382600	Williamston Police Department
MI3384300	Lansing Township Police Department
MI3388600	Lansing Community College Department of Public Safety
MI3392600	Meridian Township Police Department
Ionia	Worldian Township Tollice Department
MI3424400	Belding Police Department
MI3449100	Ionia Department of Public Safety
MI3467900	Portland Police Department
losco	1 Ordana i Giloo Boparanona
MI3563900	Oscoda Township Police Department
MI3577400	Tawas City Police Department
Iron	Tawas only I once population
MI3649300	Iron River Police Department
Isabella	
MI3713700	Isabella County Sheriff's Office
MI3759900	Mount Pleasant Department of Public Safety
MI3774100	Shepherd Police Department
MI3787000	Central Michigan University Department of Public Safety
Jackson	
MI3813800	Jackson County Sheriff's Office
MI3832600	Columbia Township Police Department
MI3849700	Jackson Police Department
MI3860600	Napoleon Township Police Department
MI3875500	Spring Arbor Township Police Department
MI3875800	Springport Township Police Department
MI3889000	Blackman/Leoni Township Police Department
Kalamazoo	
MI3922600	Augusta Police Department
MI3949900	Kalamazoo Department of Public Safety
MI3950000	Kalamazoo Township Police Department
MI3967800	Portage Department of Public Safety
MI3969800	Richland Police Department
MI3973600	Schoolcraft Police Department
MI3979900	Vicksburg Police Department
MI3988100	Western Michigan University Police Department
Kalkaska	<u></u>
MI4014000	Kalkaska County Sheriff's Office
MI4050200	Kalkaska Police Department
10114030200	

Kent	
MI4114100	Kent County Sheriff's Office
MI4136100	East Grand Rapids Department of Public Safety
MI4142900	Grand Rapids Community College Police Department
MI4143600	Grand Rapids Police Department
MI4143700	Grandville Police Department
MI4153900	Lowell Police Department
MI4170400	Rockford Department of Public Safety
MI4175400	Sparta Police Department
MI4180200	Walker Police Department
MI4183400	Wyoming Police Department
MI4185000	Kentwood Police Department
Keweenaw	
MI4214200	Keweenaw County Sheriff's Office
Lake - None	
Lapeer	
MI4414400	Lapeer County Sheriff's Office
MI4421400	Almont Police Department
MI4435600	Dryden Township Police Department
MI4448800	Imlay City Police Department
MI4452000	Lapeer Police Department
MI4457800	Metamora Township Police Department
Leelanau	
MI4514500	Leelanau County Sheriff's Office
Lenawee	
MI4614600	Lenawee County Sheriff's Office
MI4620200	Adrian Police Department
MI4620300	Adrian Township Police Department
MI4626000	Blissfield Police Department
MI4632000	Clinton Police Department
MI4648500	Hudson Police Department
MI4659400	Morenci Police Department
MI4668900	Raisin Township Police Department
MI4677600	Tecumseh Police Department
MI4693100	Cambridge Township Police Department
MI4693500	Madison Township Police Department
Livingston	
MI4714700	Livingston County Sheriff's Office
MI4726900	Brighton Police Department
MI4740500	Fowlerville Police Department
MI4745100	Hamburg Township Police Department
MI4748200	Howell Police Department
MI4766700	Pinckney Police Department
MI4786500	Green Oak Township Police Department
MI4794100	Unadilla Township Police Department
Luce	
MI4814800	Luce County Sheriff's Office
Mackinac	Marking a County Chariffle Office
MI4914900	Mackinac County Sheriff's Office
MI4954500	Mackinac Island Police Department
MI4972400	Saint Ignace Police Department
Macomb	Manager County Chariffe Office
MI5015000	Macomb County Sheriff's Office
MI5022000	Armada Police Department

141500000	
MI5030300	Center Line Department of Public Safety
MI5036000	Eastpointe Police Department
MI5040900	Fraser Department of Public Safety
MI5061000	New Baltimore Police Department
MI5069900	Richmond Police Department
MI5070800	Romeo Police Department
MI5071300	Roseville Police Department
MI5072200	Saint Clair Shores Police Department
MI5074000	Shelby Township Police Department
MI5076500	Sterling Heights Police Department
MI5079200	Utica Police Department
MI5080600	Warren Police Department
MI5084900	Clinton Township Police Department
MI5090200	Chesterfield Township Police Department
Manistee	
MI5115100	Manistee County Sheriff's Office
MI5155000	Manistee Police Department
Marquette	
MI5215200	Marquette County Sheriff's Office
MI5231200	Chocolay Township Police Department
MI5249500	Ishpeming Police Department
MI5255900	Marquette Police Department
MI5260900	Negaunee Police Department
MI5262300	Northern Michigan University Police Department
MI5284100	Forsyth Township Police Department
MI5290500	Ishpeming Township Police Department
Mason	Isriperning Township Folice Department
MI5315300	Mason County Sheriff's Office
MI5373700	Scottville Police Department
Mecosta - None	Continue i once Department
Menominee	
MI5557500	Menominee Police Department
Midland	Menorminee i olice Department
MI5615600	Midland County Sheriff's Office
MI5632300	Coleman Police Department
MI5658300	
	Midland Police Department
Missaukee	
	Missaukoa County Shoriffa Office
MI5715700	Missaukee County Sheriff's Office
MI5715700 Monroe - None	Missaukee County Sheriff's Office
MI5715700 Monroe - None Montcalm	
MI5715700 Monroe - None Montcalm MI5915900	Montcalm County Sheriff's Office
MI5715700 Monroe - None Montcalm MI5915900 MI5944200	Montcalm County Sheriff's Office Greenville Department of Public Safety
MI5715700 Monroe - None Montcalm MI5915900 MI5944200 MI5951700	Montcalm County Sheriff's Office
MI5715700 Monroe - None Montcalm MI5915900 MI5944200 MI5951700 Montmorency	Montcalm County Sheriff's Office Greenville Department of Public Safety Lakeview Police Department
MI5715700  Monroe - None  Montcalm  MI5915900  MI5944200  MI5951700  Montmorency  MI6016000	Montcalm County Sheriff's Office Greenville Department of Public Safety
MI5715700 Monroe - None Montcalm MI5915900 MI5944200 MI5951700 Montmorency MI6016000 Muskegon	Montcalm County Sheriff's Office Greenville Department of Public Safety Lakeview Police Department  Montmorency County Sheriff's Office
MI5715700 Monroe - None Montcalm MI5915900 MI5944200 MI5951700 Montmorency MI6016000 Muskegon MI6141200	Montcalm County Sheriff's Office Greenville Department of Public Safety Lakeview Police Department  Montmorency County Sheriff's Office  Fruitport Township Police Department
MI5715700 Monroe - None Montcalm MI5915900 MI5944200 MI5951700 Montmorency MI6016000 Muskegon MI6141200 MI6159100	Montcalm County Sheriff's Office Greenville Department of Public Safety Lakeview Police Department  Montmorency County Sheriff's Office  Fruitport Township Police Department Montague Police Department
MI5715700 Monroe - None Montcalm MI5915900 MI5944200 MI5951700 Montmorency MI6016000 Muskegon MI6141200 MI6159100 MI6160300	Montcalm County Sheriff's Office Greenville Department of Public Safety Lakeview Police Department  Montmorency County Sheriff's Office  Fruitport Township Police Department Montague Police Department Muskegon Police Department
MI5715700 Monroe - None Montcalm MI5915900 MI5944200 MI5951700 Montmorency MI6016000 Muskegon MI6141200 MI6159100 MI6160300 MI6160400	Montcalm County Sheriff's Office Greenville Department of Public Safety Lakeview Police Department  Montmorency County Sheriff's Office  Fruitport Township Police Department Montague Police Department Muskegon Police Department Muskegon Heights Police Department
MI5715700 Monroe - None Montcalm MI5915900 MI5944200 MI5951700 Montmorency MI6016000 Muskegon MI6141200 MI6159100 MI6160300 MI6160400 MI6160500	Montcalm County Sheriff's Office Greenville Department of Public Safety Lakeview Police Department  Montmorency County Sheriff's Office  Fruitport Township Police Department Montague Police Department Muskegon Police Department Muskegon Heights Police Department Muskegon Township Police Department Muskegon Township Police Department
MI5715700 Monroe - None Montcalm MI5915900 MI5944200 MI5951700 Montmorency MI6016000 Muskegon MI6141200 MI6159100 MI6160300 MI6160400 MI6160500 MI6162200	Montcalm County Sheriff's Office Greenville Department of Public Safety Lakeview Police Department  Montmorency County Sheriff's Office  Fruitport Township Police Department Montague Police Department Muskegon Police Department Muskegon Heights Police Department Muskegon Township Police Department North Muskegon Police Department North Muskegon Police Department
MI5715700 Monroe - None Montcalm MI5915900 MI5944200 MI5951700 Montmorency MI6016000 Muskegon MI6141200 MI6159100 MI6160300 MI6160400 MI6160500	Montcalm County Sheriff's Office Greenville Department of Public Safety Lakeview Police Department  Montmorency County Sheriff's Office  Fruitport Township Police Department Montague Police Department Muskegon Police Department Muskegon Heights Police Department Muskegon Township Police Department Muskegon Township Police Department
MI5715700 Monroe - None Montcalm MI5915900 MI5944200 MI5951700 Montmorency MI6016000 Muskegon MI6141200 MI6159100 MI6160300 MI6160400 MI6160500 MI61602200	Montcalm County Sheriff's Office Greenville Department of Public Safety Lakeview Police Department  Montmorency County Sheriff's Office  Fruitport Township Police Department Montague Police Department Muskegon Police Department Muskegon Heights Police Department Muskegon Township Police Department North Muskegon Police Department North Muskegon Police Department

MI6182400	Whitehall Police Department
Newaygo	
MI6261600	Newaygo Police Department
Oakland	Trowaygo i onoo Boparanone
MI6316300	Oakland County Sheriff's Office
MI631800X	Oakland County Sheriff's Office - Addison Township
MI631810X	Oakland County Sheriff's Office - Brandon Township
MI631830X	Oakland County Sheriff's Office - Commerce Township
MI631840X	Oakland County Sheriff's Office - Highland Township
MI631850X	Oakland County Sheriff's Office - Independence Township
MI631860X	Oakland County Sheriff's Office - Lyon Township
MI631870X	Oakland County Sheriff's Office - Oakland Township
MI631880X	Oakland County Sheriff's Office - Orion Township
MI631890X	Oakland County Sheriff's Office - Oxford Township
MI631900X	Oakland County Sheriff's Office - Pontiac
MI631910X	Oakland County Sheriff's Office - Rochester Hills
MI631920X	Oakland County Sheriff's Office - Springfield Township
MI6325100	Berkley Department of Public Safety
MI6325500	Beverly Hills Department of Public Safety
MI6325900	Birmingham Police Department
MI6326100	Bloomfield Hills Police Department
MI6326200	Bloomfield Township Police Department
MI6331600	Clawson Police Department
MI6338800	Farmington Department of Public Safety
MI6338900	Farmington Hills Police Department
MI6339400	Ferndale Police Department
MI6340800	Franklin Police Department
MI6346500	Hazel Park Police Department
MI6347500	Holly Police Department
MI6348700	Huntington Woods Police Department
MI6350300	Keego Harbor Police Department
MI6351600	Lake Orion Police Department
MI6352100	Lathrup Village Police Department
MI6354700	Madison Heights Police Department
MI6358500	Milford Police Department
MI6362700	Novi Police Department
MI6362800	Oak Park Department of Public Safety
MI6363600	Orchard Lake Police Department
MI6364600	Oxford Police Department
MI6367100	Pleasant Ridge Police Department
MI6370200	Rochester Police Department
MI6371400	Royal Oak Police Department
MI6374800	South Lyon Police Department
MI6375100	Southfield Police Department
MI6377300	Sylvan Lake Police Department
MI6378400	Troy Police Department
MI6380400	Walled Lake Police Department
MI6380800	Waterford Township Police Department
MI6381500	West Bloomfield Township Police Department
MI6382100	White Lake Township Police Department
MI6382700	Wixom Police Department
MI6382900	Wolverine Lake Police Department
MI6385100	Auburn Hills Police Department

Oceana         Oceana         County Sheriff's Office           MI6446200         Hart Police Department           MI6465600         Pentwater Police Department           MI6489600         Shelby Police Department           MI658600         Rothbury Police Department           MI6581600         West Branch Police Department           MI6581600         West Branch Police Department           MI661660         Ontonagon County Sheriff's Office           Oscoola         Evart Police Department           MI6769400         Reed City Police Department           MI6816800         Oscoda County Sheriff's Office           Oscoda         Oscoda County Sheriff's Office           MI6916900         Otsego County Sheriff's Office           MI6916900         Otsego County Sheriff's Office           MI7017000         Ottawa County Sheriff's Office           MI7043200         Gaylord Police Department           MI7043200         Celand Police Department of Public Safety           MI7083700         Zeeland Police Department           MI708300         Grand Haiven Department of Public Safety           MI717100         Presque Isle County Sheriff's Office           MI7171700         Presque Isle County Sheriff's Office           MI7171700         Presque Isle County Sher	0	
MI6446200 Hart Police Department MI6465600 Pentwater Police Department MI6473900 Shelby Police Department MI6489600 Rothbury Police Department MI6489600 Rothbury Police Department MI6516500 Ogemaw MI6516500 Ogemaw County Sheriff's Office MI6581600 West Branch Police Department Ontonagon MI6616600 Ontonagon County Sheriff's Office Osceola MI678800 Evart Police Department MI6789400 Reed City Police Department Oscoda MI6816800 Oscoda County Sheriff's Office Osceola MI6916900 Oscoda County Sheriff's Office Osceola MI6916900 Otsego County Sheriff's Office MI6942100 Ogavioral Police Department Ostawa MI7017000 Ottawa County Sheriff's Office MI7043200 Grand Haven Department of Public Safety MI7083700 Zeeland Police Department MI708800 Presque Isle MI7117100 Presque Isle County Sheriff's Office MI7171700 Presque Isle County Sheriff's Office MI7171700 Presque Isle County Sheriff's Office MI717300 Saginaw MI7317300 Saginaw MI7317300 Saginaw County Sheriff's Office MI7328800 Carrollton Township Police Department MI738800 Prinken Township Police Department MI73800 Richland Township Police Department MI731800 Saginaw Police Department MI737700 Saginaw Police Department MI737800 Tittabawassee Township Police Department MI737800 Tittabawassee Township Police Department MI737800 Saginaw Township Police Department MI737800 Tittabawassee Township Police Department MI7378800 Tittabawassee Township Police Department MI7378800 Birch Run Police Department MI7378800 Tittabawassee Township Police Department MI7378800 Bird Charles Police Department MI738800 Bird Police Department MI738800 Bird Police Department MI738800 Bird Police Department MI738800 Bird Police Department		Occasion Country Chariffly Office
MI6465600 Pentwater Police Department MI6473900 Shelby Police Department MI6489600 Rothbury Police Department MI65816500 Ogemaw MI6581600 West Branch Police Department MI6581600 West Branch Police Department Ontonagon MI6616600 Ontonagon County Sheriff's Office Osceola MI6738500 Evart Police Department MI6769400 Reed City Police Department MI6769400 Oscoda County Sheriff's Office Oscoda MI6816800 Oscoda County Sheriff's Office Oscoda MI6816800 Oscoda County Sheriff's Office Oscoda MI6916900 Ostego County Sheriff's Office Oscoda MI6916900 Ostego County Sheriff's Office MI6942100 Gaylord Police Department Ottawa MI7017000 Ottawa County Sheriff's Office MI7047400 Holland Department of Public Safety MI7047400 Holland Department of Public Safety MI708300 Grand Valley State University Police Department MI7088300 Grand Valley State University Police Department Presque Isle MI7117100 Presque Isle County Sheriff's Office MI725500 Kiritland Community College Department Roscommon MI7235500 Benton Township Police Department MI7317300 Saginaw County Sheriff's Office MI7325800 Birch Run Police Department MI7325800 Birch Run Police Department MI733600 Frankenmuth Police Department MI731700 Saginaw County Sheriff's Office MI731700 Saginaw Police Department MI731700 Saginaw Township Police Department MI731700 Saginaw Township Police Department MI731700 Saginaw Township Police Department MI731700 Saginaw Township Police Department MI731700 Tittabawasses Township Police Department MI731700 Tittabawasses Township Police Department MI733800 Titmawasses Township Police Department MI7338		
MI6473900 Shelby Police Department MI6489600 Rothbury Police Department Ogemaw MI6516500 Ogemaw County Sheriff's Office MI6581600 West Branch Police Department Ontonagon MI6616600 Ontonagon County Sheriff's Office MI6789400 Reed City Police Department MI6789400 Reed City Police Department Oscoda MI6816800 Oscoda County Sheriff's Office Oscego MI6916900 Otsego County Sheriff's Office MI6942100 Gaylord Police Department Ottawa MI7017000 Ottawa County Sheriff's Office MI7043200 Grand Haven Department of Public Safety MI7043200 Grand Haven Department of Public Safety MI7083700 Zeeland Police Department MI7088300 Grand Valley State University Police Department Presque Isle MI71170600 Rogers City Police Department MI7235500 Denton Township Police Department MI7235500 Saginaw County Sheriff's Office MI7331100 Chesaning Police Department MI7328800 Gerrish Township Police Department MI7328800 Frankenmuth Police Department MI7331100 Chesaning Police Department MI7331100 Chesaning Police Department MI7331100 Saginaw Township Police Department MI7331800 Saginaw Folice Department MI7371800 Saginaw Township Police Department MI7371800 Saginaw Folice Department MI7371800 Saginaw Township Police Department MI7378800 Birds Run Police Department MI7378800 Saginaw Township Police Department MI7371800 Saginaw Folice Department MI7371800 Saginaw Township Police Department MI7378800 Saginaw Township Police Department MI7378800 Birds Police Department MI7378800 Birds Police Department MI7378800 Saginaw Township Police Department MI7378800 Birds Township Police Department MI7378800 Birds Township Police Department MI7338800 Birds Township Police Department MI738800 Birds Township Police Department MI7		
MIS489600 Rothbury Police Department Ogermaw MI6516500 Ogermaw County Sheriff's Office MI6581600 West Branch Police Department Ontonagon MI6616600 Ontonagon County Sheriff's Office Osceola MI6738500 Evart Police Department MI6769400 Reed City Police Department Oscoda MI6816800 Oscoda County Sheriff's Office Otsego MI6916900 Otsego County Sheriff's Office Otsego MI6916900 Otsego County Sheriff's Office MI7017000 Ottawa County Sheriff's Office MI7017000 Ottawa County Sheriff's Office MI7043200 Grand Haven Department of Public Safety MI7047400 Holland Department of Public Safety MI7083700 Zeeland Police Department MI7088300 Grand Valley State University Police Department Presque Isle MI7117100 Presque Isle County Sheriff's Office MI71770600 Rogers City Police Department MI7235500 Denton Township Police Department MI7235500 Sirit And Community College Department MI7317300 Saginaw County Sheriff's Office MI7317300 Saginaw County Sheriff's Office MI73328800 Gerrish Township Police Department MI7338800 Grand Valley State University Police Department MI7346600 Frankenmuth Police Department MI7346600 Frankenmuth Police Department MI7374000 Saginaw Township Police Department MI7374000 Frankenmuth Police Department MI7374000 Saginaw Township Police Department MI7346600 Frankenmuth Police Department MI737400 Saginaw Township Police Department MI7377800 Tittabawassee Township Police Department MI737800 Birds Harbawassee Township Police Department MI738800 Birds Township Police Depar		
Ogemaw   MI6516500   Ogemaw County Sheriff's Office   MI6581600   West Branch Police Department   Ontonagon   MI6616600   Ontonagon County Sheriff's Office   Osceola   MI6738500   Evart Police Department   MI6769400   Reed City Police Department   MI6816800   Oscoda   Os		•
MI6516500 Ogemaw County Sheriff's Office MI6581600 West Branch Police Department Ontonagon MI6616600 Ontonagon County Sheriff's Office Oscola MI6738500 Evart Police Department MI6769400 Reed City Police Department Oscoda MI6816800 Oscoda County Sheriff's Office Otsego MI6916900 Otsego County Sheriff's Office MI6942100 Gaylord Police Department Ottawa MI7701700 Ottawa County Sheriff's Office MI7043200 Grand Haven Department of Public Safety MI7047400 Holland Department of Public Safety MI7083700 Zeeland Police Department MI7083800 Grand Valley State University Police Department Presque Isle MI7117100 Rogers City Police Department Roscommon MI7235500 Denton Township Police Department MI7295000 Kirtland Community College Department MI7325800 Birch Run Police Department MI7328800 Carrollton Township Police Department MI7328800 Carrollton Township Police Department MI731100 Chesaning Police Department MI7346600 Frankenmuth Police Department MI7346600 Richland Township Police Department MI7371700 Saginaw Police Department MI7371700 Saginaw Police Department MI7371800 Saginaw Township Police Department MI7371800 Saginaw Township Police Department MI7373800 Salina Township Police Department MI7373800 Birdh Charles Police Department MI7373800 Salina Township Police Department MI7373800 Birdh Charles Police Department MI7373800 Salina Township Police Department MI7373800 Birdh Charles Police Department MI7373800 Salina Township Police Department MI7383800 Birdh Charles Police Department MI738400 Department MI738400 Birdh Charles Police Department MI738400 Thomas Township Police Department		Rothbury Police Department
MI6581600 Ontonagon MI6616600 Osceola MI6738500 Evart Police Department MI66769400 Reed City Police Department MI6816800 Oscoda MI6816800 Oscoda MI6816800 Oscoda MI6816800 Oscoda MI6816900 Otsego MI691900 Otsego MI6942100 Gaylord Police Department Ottawa MI7017000 Ottawa County Sheriff's Office MI7043200 Grand Haven Department of Public Safety MI7047400 Holland Department of Public Safety MI7083700 Zeeland Police Department Grand Valley State University Police Department Presque Isle MI7117100 Presque Isle County Sheriff's Office MI7717060 Rogers City Police Department MI7235500 Denton Township Police Department of Public Safety MI7294600 Gerrish Township Police Department MI7235800 Birch Run Police Department MI7328800 Carrollton Township Police Department MI7317300 Saginaw County Sheriff's Office MI7317100 Saginaw County Sheriff's Office MI7317300 Saginaw County Sheriff's Office MI7317300 Saginaw County Sheriff's Office MI731700 Saginaw Police Department MI7340600 Richland Township Police Department MI7340600 Richland Township Police Department MI7371700 Saginaw Police Department MI7371700 Saginaw Police Department MI7371700 Saginaw Township Police Department MI7371700 Signaw Police Department MI7371700 Signaw Township Police Department MI7371700 Signaw Township Police Department MI7371700 Signaw Township Police Department MI7371700 Signaw Police Department MI7383800 Zilwaukee Police Department MI7383800 Birch Run Police Department MI		
Ontonagon         Ontonagon County Sheriff's Office           Osceola         MI6738500         Evart Police Department           MI6769400         Reed City Police Department           MI6818800         Oscoda           MI6916900         Otsego County Sheriff's Office           MI6942100         Gaylord Police Department           Ottawa         Outsego County Sheriff's Office           MI7017000         Otsego County Sheriff's Office           MI7017000         Ottawa County Sheriff's Office           MI7043200         Grand Haven Department of Public Safety           MI7047400         Holland Department of Public Safety           MI7083300         Zeeland Police Department           MI7088300         Grand Valley State University Police Department           MI7117100         Presque Isle County Sheriff's Office           MI7117100         Rogers City Police Department           ROScommon         MI7235500           MI7235500         Denton Township Police Department           MI7317300         Saginaw County Sheriff's Office           MI7317300         Saginaw County Sheriff's Office           MI733800         Birch Run Police Department           MI7340600         Frankenmuth Police Department           MI7371700         Saginaw Police Department		
MI6616600 Ontonagon County Sheriff's Office  Oscola  MI6736500 Evart Police Department  MI6769400 Reed City Police Department  Oscoda  MI6816800 Oscoda County Sheriff's Office  Osego  MI6916900 Otsego County Sheriff's Office  MI6942100 Gaylord Police Department  Ottawa  MI7017000 Ottawa County Sheriff's Office  MI7043200 Grand Haven Department of Public Safety  MI7047400 Holland Department of Public Safety  MI7083700 Zeeland Police Department  MI7088300 Grand Valley State University Police Department  Presque Isle  MI7117100 Presque Isle County Sheriff's Office  MI7176600 Rogers City Police Department  Roscommon  MI7235500 Denton Township Police Department  MI7294600 Gerrish Township Police Department  Saginaw  MI7317300 Saginaw County Sheriff's Office  MI7328800 Birch Run Police Department  MI7328800 Carrollton Township Police Department  MI7340600 Frankenmuth Police Department  MI7340600 Frankenmuth Police Department  MI7371700 Saginaw Police Department  MI7371700 Saginaw Police Department  MI7371700 Saginaw Township Police Department  MI7371700 Saginaw Police Department  MI7371700 Saginaw Police Department  MI7371700 Saginaw Township Police Department  MI7371800 Tittabawassee Township Police Department  MI7383800 Birdsport Township Police Department  MI7383800 Birdsport Township Police Department  MI7388400 Thomas Township Police Department		West Branch Police Department
Descenda   MI6738500   Evart Police Department   MI6769400   Reed City Police Department   MI6769400   Reed City Police Department   MI6816800   Oscoda County Sheriff's Office   MI6916900   Otsego County Sheriff's Office   MI6942100   Gaylord Police Department   MI7017000   Ottawa   MI7017000   Ottawa County Sheriff's Office   MI7043200   Grand Haven Department of Public Safety   MI7047400   Holland Department of Public Safety   MI7083700   Zeeland Police Department   MI7088300   Grand Valley State University Police Department   MI7088300   Grand Valley State University Police Department   MI7117100   Presque Isle County Sheriff's Office   MI71170600   Rogers City Police Department   MI7235500   Denton Township Police Department   MI7235500   Gerrish Township Police Department   MI7317300   Saginaw County Sheriff's Office   MI7325800   Birch Run Police Department   MI7325800   Birch Run Police Department   MI7325800   Carrollton Township Police Department   MI731100   Chesaning Police Department   MI7340600   Frankenmuth Police Department   MI7340600   Richland Township Police Department   MI73471700   Saginaw Police Department   MI73471700   Saginaw Police Department   MI7371800   Saginaw Township Police Department   MI7371800   Saginaw Township Police Department   MI7377800   Tittabawassee Township Police Department   MI7377800   Tittabawassee Township Police Department   MI738800   Birdaport Township Police Department		
MI6738500 Evart Police Department MI6769400 Reed City Police Department Oscoda MI6816800 Oscoda County Sheriff's Office Otsego MI6916900 Otsego County Sheriff's Office MI6942100 Gaylord Police Department Ottawa MI7017000 Ottawa County Sheriff's Office MI7043200 Grand Haven Department of Public Safety MI7047400 Holland Department of Public Safety MI7083700 Zeeland Police Department MI708300 Grand Valley State University Police Department Presque Isle MI7117100 Presque Isle County Sheriff's Office MI7170600 Rogers City Police Department MI7235500 Denton Township Police Department MI7235500 Gerrish Township Police Department MI7294600 Gerrish Township Police Department MI7317300 Saginaw County Sheriff's Office MI7317300 Saginaw County Sheriff's Office MI7325800 Birch Run Police Department MI7328800 Carrollton Township Police Department MI7346600 Frankenmuth Police Department MI7346600 Richland Township Police Department MI7346600 Richland Township Police Department MI734700 Saginaw Police Department MI734700 Saginaw Police Department MI7371800 Saginaw Police Department MI7371800 Saginaw Township Police Department MI7371800 Saginaw Township Police Department MI7377800 Tittabawassee Township Police Department MI7377800 Tittabawassee Township Police Department MI737800 Bird Charles Police Department MI738800 Bird Charles Police Department		Ontonagon County Sheriff's Office
MI6769400 Reed City Police Department  Oscoda  MI6816800 Oscoda County Sheriff's Office  MI6916900 Otsego County Sheriff's Office  MI6942100 Gaylord Police Department  Ottawa  MI7017000 Ottawa County Sheriff's Office  MI7043200 Grand Haven Department of Public Safety  MI7047400 Holland Department of Public Safety  MI7083700 Zeeland Police Department  Presque Isle  MI7117100 Presque Isle County Sheriff's Office  MI7117100 Presque Isle County Sheriff's Office  MI71170600 Rogers City Police Department  MI7235500 Denton Township Police Department of Public Safety  MI7294600 Gerrish Township Police Department  Saginaw  MI7317300 Saginaw County Sheriff's Office  MI7328800 Birch Run Police Department  MI7328800 Carrollton Township Police Department  MI7346600 Frankenmuth Police Department  MI7346600 Richland Township Police Department  MI7371700 Saginaw Police Department  MI7371700 Saginaw Police Department  MI7371700 Saginaw Police Department  MI7371700 Saginaw Police Department  MI7371800 Saginaw Township Police Department  MI7371800 Saginaw Township Police Department  MI7377800 Tittabawassee Township Police Department  MI737800 Tittabawassee Township Police Department  MI737800 Birdgeport Township Police Department  MI738800 Birdgeport Township Police Department		
Oscoda         Oscoda County Sheriff's Office           Otsego         Mi6916900         Otsego County Sheriff's Office           MI6942100         Gaylord Police Department           Ottawa         MI7017000         Ottawa County Sheriff's Office           MI7043200         Grand Haven Department of Public Safety           MI7043700         Holland Department of Public Safety           MI7083700         Zeeland Police Department           MI7088300         Grand Valley State University Police Department           Presque Isle         MI7117100           MI7117100         Presque Isle County Sheriff's Office           MI71717000         Rogers City Police Department           Roscommon         MI7235500         Denton Township Police Department           MI7294600         Gerrish Township Police Department           MI7317300         Saginaw County Sheriff's Office           MI7317300         Birch Run Police Department           MI7328800         Carrollton Township Police Department           MI7346600         Frankenmuth Police Department           MI7371700         Saginaw Police Department           MI7371800         Saint Charles Police Department           MI7377800         Tittabawassee Township Police Department           MI7385600         Buena Vista Townsh		
MI6816800 Oscoda County Sheriff's Office  Otsego MI6916900 Otsego County Sheriff's Office MI6942100 Gaylord Police Department  Ottawa MI7017000 Ottawa County Sheriff's Office MI7043200 Grand Haven Department of Public Safety MI7047400 Holland Department of Public Safety MI7083700 Zeeland Police Department MI70838300 Grand Valley State University Police Department  Presque Isle MI7117100 Presque Isle County Sheriff's Office MI71170600 Rogers City Police Department MI7235500 Denton Township Police Department of Public Safety MI7294600 Gerrish Township Police Department Saginaw MI7317300 Saginaw County Sheriff's Office MI7325800 Birch Run Police Department MI7328800 Carrollton Township Police Department MI7340600 Frankenmuth Police Department MI7340600 Frankenmuth Police Department MI7340600 Richland Township Police Department MI7371700 Saginaw Police Department MI7371800 Saginaw Township Police Department MI7377800 Saint Charles Police Department MI7377800 Tittabawassee Township Police Department MI737800 Birch Saginaw Township Police Department MI737800 Tittabawassee Township Police Department MI7385600 Buena Vista Township Police Department MI738600 Birdgeport Township Police Department		Reed City Police Department
Otsego         Otsego County Sheriff's Office           MI6916900         Gaylord Police Department           Ottawa         MI7017000           MI7017000         Ottawa County Sheriff's Office           MI7043200         Grand Haven Department of Public Safety           MI7047400         Holland Department of Public Safety           MI7083700         Zeeland Police Department           MI7088300         Grand Valley State University Police Department           Presque Isle         MI7117100           MI7117000         Presque Isle County Sheriff's Office           MI7235500         Rogers City Police Department           MI7235500         Denton Township Police Department           MI7294600         Gerrish Township Police Department           Saginaw         Saginaw County Sheriff's Office           MI7317300         Saginaw County Sheriff's Office           MI7325800         Birch Run Police Department           MI7331100         Chesaning Police Department           MI7340600         Frankenmuth Police Department           MI7371700         Saginaw Township Police Department           MI7371800         Saginaw Township Police Department           MI7377800         Tittabawassee Township Police Department           MI738500         Buena Vista Township Pol		
MI6916900 Otsego County Sheriff's Office MI6942100 Gaylord Police Department Ottawa MI7017000 Ottawa County Sheriff's Office MI7043200 Grand Haven Department of Public Safety MI7047400 Holland Department of Public Safety MI7083700 Zeeland Police Department MI7088300 Grand Valley State University Police Department Presque Isle MI7117100 Presque Isle County Sheriff's Office MI7170600 Rogers City Police Department Roscommon MI7235500 Denton Township Police Department of Public Safety MI7294600 Gerrish Township Police Department Saginaw MI7317300 Saginaw County Sheriff's Office MI7328800 Birch Run Police Department MI7328800 Carrollton Township Police Department MI7340600 Frankenmuth Police Department MI7340600 Richland Township Police Department MI7340600 Richland Township Police Department MI7371700 Saginaw Police Department MI7371800 Saginaw Township Police Department MI7371800 Saginaw Township Police Department MI7377800 Tittabawassee Township Police Department MI737800 Tittabawassee Township Police Department MI737800 Buena Vista Township Police Department MI738800 Birdgeport Township Police Department MI738600 Birdgeport Township Police Department MI7389400 Thomas Township Police Department		Oscoda County Sheriff's Office
MI6942100 Gaylord Police Department  Ottawa MI7017000 Ottawa County Sheriff's Office MI7043200 Grand Haven Department of Public Safety MI7047400 Holland Department of Public Safety MI7083700 Zeeland Police Department MI7088300 Grand Valley State University Police Department MI7088300 Grand Valley State University Police Department  Presque Isle MI7117100 Presque Isle County Sheriff's Office MI7170600 Rogers City Police Department  MI7235500 Denton Township Police Department of Public Safety MI7294600 Gerrish Township Police Department  Saginaw MI7317300 Saginaw County Sheriff's Office MI7325800 Birch Run Police Department MI7328800 Carrollton Township Police Department MI7331100 Chesaning Police Department MI7340600 Frankenmuth Police Department MI7340600 Richland Township Police Department MI7371700 Saginaw Police Department MI7371800 Saginaw Township Police Department MI7377800 Tittabawassee Township Police Department MI7377800 Tittabawassee Township Police Department MI738800 Zilwaukee Police Department MI7385600 Buena Vista Township Police Department MI7385600 Buena Vista Township Police Department MI738600 Bridgeport Township Police Department MI7389400 Thomas Township Police Department		
Ottawa         MI7017000       Ottawa County Sheriff's Office         MI7043200       Grand Haven Department of Public Safety         MI7047400       Holland Department of Public Safety         MI7083700       Zeeland Police Department         MI7083700       Grand Valley State University Police Department         MI7088300       Grand Valley State University Police Department         Presque Isle         MI7117100       Presque Isle County Sheriff's Office         MI7170600       Rogers City Police Department         Roscommon         MI7235500       Denton Township Police Department of Public Safety         MI7294600       Gerrish Township Police Department         Saginaw         MI7317300       Saginaw County Sheriff's Office         MI7317300       Birch Run Police Department         MI73228800       Birch Run Police Department         MI7331100       Chesaning Police Department         MI7340600       Frankenmuth Police Department         MI7371700       Saginaw Police Department         MI7371800       Saginaw Township Police Department         MI7377800       Tittabawassee Township Police Department         MI7378800       Buena Vista Township Police Department         MI		
MI7017000 Ottawa County Sheriff's Office MI7043200 Grand Haven Department of Public Safety MI7047400 Holland Department of Public Safety MI7083700 Zeeland Police Department MI7088300 Grand Valley State University Police Department MI70800 Presque Isle MI7117100 Presque Isle County Sheriff's Office MI7117000 Rogers City Police Department  Roscommon MI7235500 Denton Township Police Department of Public Safety MI7294600 Gerrish Township Police Department  Saginaw MI7317300 Saginaw County Sheriff's Office MI7325800 Birch Run Police Department MI7328800 Carrollton Township Police Department MI7331100 Chesaning Police Department MI7340600 Frankenmuth Police Department MI7340600 Richland Township Police Department MI7371700 Saginaw Police Department MI7371800 Saginaw Township Police Department MI7371800 Saginaw Township Police Department MI7371800 Salina Township Police Department MI7377800 Tittabawassee Township Police Department MI73783800 Zilwaukee Police Department MI7383800 Department MI738600 Buena Vista Township Police Department MI7386300 Bridgeport Township Police Department MI7386300 Bridgeport Township Police Department MI7389400 Thomas Township Police Department		Gaylord Police Department
MI7043200 Grand Haven Department of Public Safety MI7047400 Holland Department of Public Safety MI7083700 Zeeland Police Department MI7088300 Grand Valley State University Police Department  Presque Isle MI7117100 Presque Isle County Sheriff's Office MI7170600 Rogers City Police Department  Roscommon MI7235500 Denton Township Police Department of Public Safety MI7294600 Gerrish Township Police Department  Saginaw MI7317300 Saginaw County Sheriff's Office MI7325800 Birch Run Police Department MI7328800 Carrollton Township Police Department MI7340600 Frankenmuth Police Department MI7340600 Frankenmuth Police Department MI7340600 Richland Township Police Department MI7371700 Saginaw Police Department MI7371700 Saginaw Township Police Department MI7371800 Saginaw Township Police Department MI7371800 Saginaw Township Police Department MI7377800 Tittabawassee Township Police Department MI73783800 Zilwaukee Police Department MI7386300 Bridgeport Township Police Department		
MI7047400 Holland Department of Public Safety MI7083700 Zeeland Police Department MI7088300 Grand Valley State University Police Department  Presque Isle MI7117100 Presque Isle County Sheriff's Office MI7170600 Rogers City Police Department  Roscommon MI7235500 Denton Township Police Department of Public Safety MI7294600 Gerrish Township Police Department  Saginaw MI7317300 Saginaw County Sheriff's Office MI7325800 Birch Run Police Department MI7328800 Carrollton Township Police Department MI7331100 Chesaning Police Department MI7340600 Frankenmuth Police Department MI7340600 Richland Township Police Department MI7371700 Saginaw Police Department MI7371700 Saginaw Township Police Department MI7371800 Saginaw Township Police Department MI7371800 Saginaw Township Police Department MI7372000 Saint Charles Police Department MI737383800 Zilwaukee Police Department MI7383800 Birday Township Police Department MI7385600 Buena Vista Township Police Department MI738600 Bridgeport Township Police Department MI73889400 Thomas Township Police Department		
MI7083700 Zeeland Police Department MI7088300 Grand Valley State University Police Department  Presque Isle MI7117100 Presque Isle County Sheriff's Office MI71170600 Rogers City Police Department  Roscommon MI7235500 Denton Township Police Department of Public Safety MI7294600 Gerrish Township Police Department  Saginaw MI7317300 Saginaw County Sheriff's Office MI7325800 Birch Run Police Department MI7328800 Carrollton Township Police Department MI7331100 Chesaning Police Department MI7340600 Frankenmuth Police Department MI7340600 Richland Township Police Department MI7371700 Saginaw Police Department MI7371700 Saginaw Township Police Department MI7371800 Saginaw Township Police Department MI7371800 Saginaw Township Police Department MI7372000 Saint Charles Police Department MI737383800 Zilwaukee Police Department MI7383800 Zilwaukee Police Department MI7385600 Buena Vista Township Police Department MI7386300 Bridgeport Township Police Department MI73889400 Thomas Township Police Department		
MI7088300 Grand Valley State University Police Department  Presque Isle  MI7117100 Presque Isle County Sheriff's Office  MI7170600 Rogers City Police Department  Roscommon  MI7235500 Denton Township Police Department of Public Safety  MI7294600 Gerrish Township Police Department  Saginaw  MI7317300 Saginaw County Sheriff's Office  MI7325800 Birch Run Police Department  MI7328800 Carrollton Township Police Department  MI7331100 Chesaning Police Department  MI7340600 Frankenmuth Police Department  MI7346600 Richland Township Police Department  MI7371700 Saginaw Police Department  MI7371800 Saginaw Township Police Department  MI7372000 Saint Charles Police Department  MI7377800 Tittabawassee Township Police Department  MI738800 Birdgeport Township Police Department  MI738800 Bridgeport Township Police Department		
Presque Isle MI7117100 Presque Isle County Sheriff's Office MI7170600 Rogers City Police Department  Roscommon MI7235500 Denton Township Police Department of Public Safety MI7294600 Gerrish Township Police Department  Saginaw MI7317300 Saginaw County Sheriff's Office MI7325800 Birch Run Police Department MI7328800 Carrollton Township Police Department MI7331100 Chesaning Police Department MI7340600 Frankenmuth Police Department MI7346600 Richland Township Police Department MI7371700 Saginaw Police Department MI7371800 Saginaw Township Police Department MI7371800 Saginaw Folice Department MI7372000 Saint Charles Police Department MI737800 Tittabawassee Township Police Department MI737800 Buena Vista Township Police Department MI738600 Buena Vista Township Police Department MI738600 Bridgeport Township Police Department		
MI7117100 Presque Isle County Sheriff's Office MI7170600 Rogers City Police Department  Roscommon  MI7235500 Denton Township Police Department of Public Safety MI7294600 Gerrish Township Police Department  MI7317300 Saginaw County Sheriff's Office MI7325800 Birch Run Police Department  MI7328800 Carrollton Township Police Department  MI7331100 Chesaning Police Department  MI7340600 Frankenmuth Police Department  MI7371700 Saginaw Police Department  MI7371700 Saginaw Police Department  MI7371800 Saginaw Township Police Department  MI7371800 Saginaw Township Police Department  MI7372000 Saint Charles Police Department  MI7377800 Tittabawassee Township Police Department  MI7383800 Zilwaukee Police Department  MI7385600 Buena Vista Township Police Department  MI7386300 Bridgeport Township Police Department  MI7389400 Thomas Township Police Department		Grand Valley State University Police Department
MI7170600 Rogers City Police Department  Roscommon  MI7235500 Denton Township Police Department of Public Safety  MI7294600 Gerrish Township Police Department  MI7317300 Saginaw  MI7317300 Saginaw County Sheriff's Office  MI7325800 Birch Run Police Department  MI7328800 Carrollton Township Police Department  MI7331100 Chesaning Police Department  MI7340600 Frankenmuth Police Department  MI7340600 Richland Township Police Department  MI7371700 Saginaw Police Department  MI7371800 Saginaw Township Police Department  MI7372000 Saint Charles Police Department  MI7377800 Tittabawassee Township Police Department  MI738800 Zilwaukee Police Department  MI738800 Buena Vista Township Police Department  MI738600 Bridgeport Township Police Department  MI738600 Bridgeport Township Police Department  MI7388400 Thomas Township Police Department	Presque Isle	
Roscommon  MI7235500 Denton Township Police Department  MI7250500 Kirtland Community College Department of Public Safety  MI7294600 Gerrish Township Police Department  Saginaw  MI7317300 Saginaw County Sheriff's Office  MI7325800 Birch Run Police Department  MI7328800 Carrollton Township Police Department  MI7331100 Chesaning Police Department  MI7340600 Frankenmuth Police Department  MI7346600 Richland Township Police Department  MI7371700 Saginaw Police Department  MI7371800 Saginaw Township Police Department  MI7372000 Saint Charles Police Department  MI7377800 Tittabawassee Township Police Department  MI7383800 Zilwaukee Police Department  MI7385600 Buena Vista Township Police Department  MI7386300 Bridgeport Township Police Department  MI7389400 Thomas Township Police Department		
MI7235500 Denton Township Police Department MI7250500 Kirtland Community College Department of Public Safety MI7294600 Gerrish Township Police Department  Saginaw MI7317300 Saginaw County Sheriff's Office MI7325800 Birch Run Police Department MI7328800 Carrollton Township Police Department MI7331100 Chesaning Police Department MI7340600 Frankenmuth Police Department MI7340600 Richland Township Police Department MI7371700 Saginaw Police Department MI7371800 Saginaw Township Police Department MI7372000 Saint Charles Police Department MI7377800 Tittabawassee Township Police Department MI7383800 Zilwaukee Police Department MI7385600 Buena Vista Township Police Department MI7386300 Bridgeport Township Police Department MI7389400 Thomas Township Police Department	MI7170600	Rogers City Police Department
MI7294600 Gerrish Township Police Department of Public Safety  MI7294600 Gerrish Township Police Department  Saginaw  MI7317300 Saginaw County Sheriff's Office  MI7325800 Birch Run Police Department  MI7328800 Carrollton Township Police Department  MI7331100 Chesaning Police Department  MI7340600 Frankenmuth Police Department  MI7346600 Richland Township Police Department  MI7371700 Saginaw Police Department  MI7371800 Saginaw Township Police Department  MI7372000 Saint Charles Police Department  MI7377800 Tittabawassee Township Police Department  MI7383800 Zilwaukee Police Department  MI7385600 Buena Vista Township Police Department  MI7386300 Bridgeport Township Police Department  MI7389400 Thomas Township Police Department	Roscommon	
MI7294600 Gerrish Township Police Department  Saginaw  MI7317300 Saginaw County Sheriff's Office  MI7325800 Birch Run Police Department  MI7328800 Carrollton Township Police Department  MI7331100 Chesaning Police Department  MI7340600 Frankenmuth Police Department  MI7346600 Richland Township Police Department  MI7371700 Saginaw Police Department  MI7371800 Saginaw Township Police Department  MI7372000 Saint Charles Police Department  MI7377800 Tittabawassee Township Police Department  MI7383800 Zilwaukee Police Department  MI7385600 Buena Vista Township Police Department  MI7386300 Bridgeport Township Police Department  MI7389400 Thomas Township Police Department		
MI7317300 Saginaw County Sheriff's Office MI7325800 Birch Run Police Department MI7328800 Carrollton Township Police Department MI7331100 Chesaning Police Department MI7340600 Frankenmuth Police Department MI7346600 Richland Township Police Department MI7371700 Saginaw Police Department MI7371800 Saginaw Township Police Department MI7372000 Saint Charles Police Department MI7377800 Tittabawassee Township Police Department MI7383800 Zilwaukee Police Department MI7385600 Buena Vista Township Police Department MI7386300 Bridgeport Township Police Department MI7389400 Thomas Township Police Department	MI7250500	
MI7317300 Saginaw County Sheriff's Office  MI7325800 Birch Run Police Department  MI7328800 Carrollton Township Police Department  MI7331100 Chesaning Police Department  MI7340600 Frankenmuth Police Department  MI7346600 Richland Township Police Department  MI7371700 Saginaw Police Department  MI7371800 Saginaw Township Police Department  MI7372000 Saint Charles Police Department  MI7377800 Tittabawassee Township Police Department  MI7383800 Zilwaukee Police Department  MI7385600 Buena Vista Township Police Department  MI7386300 Bridgeport Township Police Department  MI7389400 Thomas Township Police Department	MI7294600	Gerrish Township Police Department
MI7325800 Birch Run Police Department MI7328800 Carrollton Township Police Department MI7331100 Chesaning Police Department MI7340600 Frankenmuth Police Department MI7346600 Richland Township Police Department MI7371700 Saginaw Police Department MI7371800 Saginaw Township Police Department MI7372000 Saint Charles Police Department MI7377800 Tittabawassee Township Police Department MI7383800 Zilwaukee Police Department MI7385600 Buena Vista Township Police Department MI7386300 Bridgeport Township Police Department MI7389400 Thomas Township Police Department	Saginaw	
MI7328800 Carrollton Township Police Department MI7331100 Chesaning Police Department MI7340600 Frankenmuth Police Department MI7346600 Richland Township Police Department MI7371700 Saginaw Police Department MI7371800 Saginaw Township Police Department MI7372000 Saint Charles Police Department MI7377800 Tittabawassee Township Police Department MI7383800 Zilwaukee Police Department MI7385600 Buena Vista Township Police Department MI7386300 Bridgeport Township Police Department MI7389400 Thomas Township Police Department	MI7317300	
MI7331100 Chesaning Police Department MI7340600 Frankenmuth Police Department MI7346600 Richland Township Police Department MI7371700 Saginaw Police Department MI7371800 Saginaw Township Police Department MI7372000 Saint Charles Police Department MI7377800 Tittabawassee Township Police Department MI7383800 Zilwaukee Police Department MI7385600 Buena Vista Township Police Department MI7386300 Bridgeport Township Police Department MI7389400 Thomas Township Police Department		•
MI7340600 Frankenmuth Police Department MI7346600 Richland Township Police Department MI7371700 Saginaw Police Department MI7371800 Saginaw Township Police Department MI7372000 Saint Charles Police Department MI7377800 Tittabawassee Township Police Department MI7383800 Zilwaukee Police Department MI7385600 Buena Vista Township Police Department MI7386300 Bridgeport Township Police Department MI7389400 Thomas Township Police Department	MI7328800	Carrollton Township Police Department
MI7346600 Richland Township Police Department MI7371700 Saginaw Police Department MI7371800 Saginaw Township Police Department MI7372000 Saint Charles Police Department MI7377800 Tittabawassee Township Police Department MI7383800 Zilwaukee Police Department MI7385600 Buena Vista Township Police Department MI7386300 Bridgeport Township Police Department MI7389400 Thomas Township Police Department	MI7331100	·
MI7371700 Saginaw Police Department  MI7371800 Saginaw Township Police Department  MI7372000 Saint Charles Police Department  MI7377800 Tittabawassee Township Police Department  MI7383800 Zilwaukee Police Department  MI7385600 Buena Vista Township Police Department  MI7386300 Bridgeport Township Police Department  MI7389400 Thomas Township Police Department	MI7340600	Frankenmuth Police Department
MI7371800 Saginaw Township Police Department MI7372000 Saint Charles Police Department MI7377800 Tittabawassee Township Police Department MI7383800 Zilwaukee Police Department MI7385600 Buena Vista Township Police Department MI7386300 Bridgeport Township Police Department MI7389400 Thomas Township Police Department		·
MI7372000 Saint Charles Police Department MI7377800 Tittabawassee Township Police Department MI7383800 Zilwaukee Police Department MI7385600 Buena Vista Township Police Department MI7386300 Bridgeport Township Police Department MI7389400 Thomas Township Police Department		
MI7377800 Tittabawassee Township Police Department MI7383800 Zilwaukee Police Department MI7385600 Buena Vista Township Police Department MI7386300 Bridgeport Township Police Department MI7389400 Thomas Township Police Department	MI7371800	
MI7383800 Zilwaukee Police Department  MI7385600 Buena Vista Township Police Department  MI7386300 Bridgeport Township Police Department  MI7389400 Thomas Township Police Department	MI7372000	
MI7385600 Buena Vista Township Police Department MI7386300 Bridgeport Township Police Department MI7389400 Thomas Township Police Department	MI7377800	Tittabawassee Township Police Department
MI7386300 Bridgeport Township Police Department MI7389400 Thomas Township Police Department	MI7383800	
MI7389400 Thomas Township Police Department	MI7385600	
	MI7386300	Bridgeport Township Police Department
		Thomas Township Police Department
St. Clair	St. Clair	
MI7417400 Saint Clair County Sheriff's Office	MI7417400	Saint Clair County Sheriff's Office
MI7428600 Capac Police Department	MI7428600	Capac Police Department
MI7455600 Marine City Police Department	MI7455600	Marine City Police Department
MI7456200 Marysville Police Department	MI7456200	
MI7467600 Port Huron Police Department	MI7467600	Port Huron Police Department
MI7472100 Saint Clair Police Department	MI7472100	Saint Clair Police Department

MI7483500	Yale Police Department
MI7486700	·
St. Joseph	Clay Township Police Department
MI7517500	Saint Joseph County Sheriff's Office
MI7532500	Colon Police Department
	•
MI7532900	Constantine Police Department
MI7576800	Sturgis Police Department
MI7578000	Three Rivers Police Department
MI7582200	White Pigeon Police Department
Sanilac MI7617600	Capilae County Chariff's Office
	Sanilac County Sheriff's Office
MI7627400 MI7633600	Brown City Police Department Croswell Police Department
MI7655800	Marlette Police Department
MI7673000	Sandusky Police Department
Schoolcraft MI7755100	Manistique Department of Dublic Cofety
Shiawassee	Manistique Department of Public Safety
MI7817800	Shipwagaaa County Shariffa Office
	Shiawassee County Sheriff's Office Corunna Police Department
MI7833500 MI7835800	
	Durand Police Department
MI7851000 MI7859600	Laingsburg Police Department  Morrice Police Department
MI7864500	
	Owosso Police Department
MI7866000 MI7879700	Perry Police Department
	Vernon Police Department
Tuscola	Tura de la Carretta Chariffia Offica
MI7917900	Tuscola County Sheriff's Office
MI7929000	Caro Police Department
MI7929600	Cass City Police Department
MI7950900	Kingston Police Department
MI7956600	Mayville Police Department
MI7958700	Millington Police Department
MI7969500	Reese Police Department
MI7979500	Vassar Police Department
Van Buren	Van Buran Causty Chariffle Office
MI8018000	Van Buren County Sheriff's Office
MI8034500	Decatur Police Department
MI8046300	Hartford Police Department
MI8052400	Lawton Police Department
MI8056400	Mattawan Police Department
MI8065100	Paw Paw Police Department
MI8074700	South Haven Police Department
MI8087300	Covert Township Police Department
Washtenaw	Washtanaw Causty Chariffa Office
MI8118100	Washtenaw County Sheriff's Office
MI8121800	Ann Arbor Police Department
MI8131000	Chelsea Police Department
MI8136600	Eastern Michigan University Police Department
MI8158400	Milan Police Department
MI8172800	Saline Police Department
MI8183600	Ypsilanti Police Department
MI8190300	University of Michigan Police Department - Ann Arbor
MI8190600	Pittsfield Township Police Department

MI8196400	Northfield Township Police Department
Wayne	
MI8218200	Wayne County Sheriff's Office
MI8221200	Allen Park Police Department
MI8224600	Belleville Police Department
MI8234300	Dearborn Police Department
MI8234400	Dearborn Heights Police Department
MI8234900	Detroit Police Department
MI8237000	Ecorse Police Department
MI8239700	Flat Rock Police Department
MI8242000	Garden City Police Department
MI8242300	Gibraltar Police Department
MI8244500	Grosse Ile Township Police Department
MI8244600	Grosse Pointe Department of Public Safety
MI8244700	Grosse Pointe Farms Police Department
MI8244800	Grosse Pointe Park Police Department
MI8244900	Grosse Pointe Shores Department of Public Safety
MI8245000	Grosse Pointe Woods Department of Public Safety
MI8245300	Hamtramck Police Department
MI8245800	Harper Woods Department of Public Safety
MI8247100	Highland Park Police Department
MI8249000	Inkster Police Department
MI8253400	Lincoln Park Police Department
MI8253800	Livonia Police Department
MI8257200	Melvindale Police Department
MI8262400	Northville Police Department
MI8267200	Plymouth Police Department
MI8269300	Redford Township Police Department
MI8270100	Riverview Police Department
MI8270500	Rockwood Police Department
MI8270900	Romulus Police Department
MI8275200	Southgate Police Department
MI8277000	Sumpter Township Police Department
MI8277500	Taylor Police Department
MI8278300	Trenton Police Department
MI8279300	Van Buren Township Police Department
MI8281200	Wayne Police Department
MI8281700	Westland Police Department
MI8283100	Woodhaven Police Department
MI8283300	Wyandotte Police Department
MI8286200	Huron Township Police Department
MI8286800	Northville Township Department of Public Safety
MI8290800	Canton Township Police Department
MI8293900	Wayne County Airport Authority Police Department
MI8294700	Brownstown Township Department of Public Safety
MI8296500	Plymouth Township Police Department
Wexford	
MI8328100	Cadillac Police Department

# Section 6: Partial Year Submissions by County

Statewide Juris	diction
MI780219E	Great Lake Central Railroad Police Department
Allegan	Great Lake Gertial Mailload Folice Department
MI0339200	Fennville Police Department
Arenac	
MI0622500	Au Gres Police Department
Baraga	Ad Gres Folice Department
MI0710700	Baraga County Sheriff's Office
Barry	Baraga County Sherin's Office
MI0868500	Prairieville Township Police Department
Bay	Frameville Township Folice Department
MI0988200	Dolta College Department Of Public Safety
Benzie	Delta College Department Of Public Safety
MI1040700	Frankfort City Police Department
Berrien	Frankfort City Police Department
	Crand Basek/Michigas Delice Department
MI1160100	Grand Beach/Michiana Police Department
Branch	December Objectific Office
MI1211200	Branch County Sheriff's Office
Calhoun	
MI1380100	Kellogg Community College Department of Public Safety
Cass	
MI1411400	Cass County Sheriff's Office
Clinton	
MI1989100	Capitol Region Airport Authority
Eaton	
MI2312300	Eaton County Sheriff's Office
MI2363000	Olivet Police Department
Emmet	
MI2445700	Harbor Springs Police Department
Genesee	
MI2525700	Bishop International Airport Department of Public Safety
MI2542600	Gaines Township Police Department
MI2564000	Otisville Police Department
MI2595000	Mott Community College Department of Public Safety
Gogebic	
MI2755500	Marenisco Township Police Department
MI2780900	Watersmeet Township Police Department
Hillsdale	
MI3049800	Jonesville Police Department
MI3053600	Litchfield Police Department
Houghton	
MI3151400	Lake Linden Police Department
Huron	
MI3238700	Fair Haven Township Police Department
MI3250600	Kinde Police Department
MI3266600	Pigeon Police Department
MI3278900	Ubly Police Department
Ingham	
MI3376700	Stockbridge Police Department
	· · · · · · · · · · · · · · · · · · ·

Ionia	
MI3413400	Ionia County Sheriff's Department
losco	
MI3513500	Iosco County Sheriff's Office
MI3536400	East Tawas Police Department
MI3536500	Tawas Police Authority
Iron	Tawas Folios / taulonky
MI3629500	Caspian Police Department
Kalamazoo	Caspian Folio Beparanent
MI3913900	Kalamazoo County Sheriff's Office
MI3952500	Kalamazoo Valley Community College Department of Public Safety
Kent	Raidinazoo valley confindinty college bepartment or rubile calety
MI4144100	Gerald R Ford International Airport
Lapeer	Gerald IX Ford International Aliport
MI4487600	Lancar Taumahin Palica Danartmant
	Lapeer Township Police Department
Macomb MI5091200	Macomb Community College Department of Bublic Sofety
MI5091200 MI5091800	Macomb Community College Department of Public Safety Huron-Clinton Authority-Stoney Creek Metro Park
Mason	Transfer Authority-Stoney Creek Metro Park
MI5354000	Ludinatan Palica Danartment
	Ludington Police Department
Mecosta	Manager County Objectific Office
MI5415400	Mecosta County Sheriff's Office
MI5423800	Barryton Police Department
MI5425600	Big Rapids Department Public Safety
MI5486400	Ferris State University Campus Police Department
Montcalm	
MI5929100	Carson City Police Department
MI5976100	Stanton Police Department
Muskegon	
MI6116100	Muskegon County Sheriff's Office
Newaygo	
MI6216200	Newaygo County Sheriff's Office
MI6243800	Grant Police Department
MI6282000	White Cloud Police Department
MI6284200	Fremont Police Department
Oakland	
MI631820X	Oakland County Sheriff's Office - Clarkston Village
MI6350400	Huron-Clinton Authority-Kensington Metro Park
MI6351100	Lake Angelus Police Department
MI6388800	Oakland University Police Department
MI6392700	Oakland Community College Department of Public Safety
Oceana	
MI6446900	Hesperia Police Department
MI6461200	New Era Police Department
Ogemaw	
MI6571200	Rose City Police Department
Roscommon	
MI7290100	Richfield Township Department of Public Safety
Saginaw	
MI7362900	Oakley Police Department
MI7371900	Saginaw Valley State University Police Department
St. Clair	
	Memphis Police Department

St. Joseph	
MI7591900	Mendon Police Department
Sanilac	
MI7653000	Lexington Police Department
MI7665300	Peck Police Department
Schoolcraft	
MI7717700	Schoolcraft County Sheriff's Office
Shiawassee	
MI7823000	Bancroft Police Department
MI7852600	Lennon Police Department
MI7861400	New Lothrop Police Department
Tuscola	
MI7920400	Akron Police Department
Van Buren	
MI8023100	Bangor Police Department
Washtenaw	
MI8180500	Washtenaw Community College Department of Public Safety
MI8186600	Huron-Clinton Authority-Hudson Mills Metro Park
Wayne	
MI8270000	River Rouge Police Department
MI8284400	Huron-Clinton Authority-Lower Huron Metro Park
MI8290700	University of Michigan Police Department - Dearborn
MI8297400	Schoolcraft College Police Department
Wexford	
MI8318300	Wexford County Sheriff's Office
MI8356900	Manton Police Department

## **Section 6:**

## **Data Element Version Change Log**

MICR implemented versioning to the schematron in April of 2019. The first version (Base) was followed by new versions, approximately every six months. Though MICR is currently only accepting the two most recent versions, during 2020, MICR was accepting all versions to allow vendor updates. The below version notes highlight important data element additions and removals with effective dates; implementation of these elements may have a direct effect on the statistics produced in this report.

#### 4/17/2019, Version 1.0.0

- Bias: removed "Anti-Homosexual" (users asked to use Anti-Lesbian or Anti-Gay) and added "Anti-Transgender" and "Anti-Gender Non-Conforming"
- Race: updated "Asian/Pacific Islander" to "Asian" and added "Native Hawaiian or Other Pacific Islander"
- Victim to Offender Relationship: removed Homosexual

### 10/16/2019, Version 1.3.0

• Offense: added 12001 - Car Jacking and 13004 - Non-Fatal Shooting

### 9/2/2020, Version 1.4.0

- Bias: added "Anti-Law Enforcement" (This option may have been submitted under "Other" until the deactivation of Version 1.3.0. in April of 2021.)
- Victim Circumstance: added "Cyberbullying Resulting in Death"

Back to table of contents