

www.michigan.gov/propertytax

How To Fill Out Form 614 / L-4029 Tax Rate Request

Reset Form

Michigan Department of Treasury 614 (Rev. 03-15)

2015 Tax Rate Request (This form must be completed and submitted on or before September 30, 2015)
MILLAGE REQUEST REPORT TO COUNTY BOARD OF COMMISSIONERS

This form is issued under authority of MCL Sections 211.24e, 211.34 and 211.34d. Filing is mandatory; Penalty applies

COPYTO: Equalization Department(s) COPYTO: Each township or city clerk

ORIGINAL TO: County Clerk(s)

L-4029

Carefully read the instructions on page 2.

The form b baded dider addroing of Moc Decisions 211.2-re, 211.0-r and 211.0-rd. I ming b mand	awiy, i chany applies.
County(ies) Where the Local Government Unit Levies Taxes	2015 Taxable Value of ALL Properties in the Unit as of 5-26-15
	For LOCAL School Districts: 2015 Taxable Value excluding Principal Residence, Qualified Agricuttural, Qualified Forest, Industrial Personal and Commercial Personal Properties.

Form 614 Tax Rate Request, commonly known as the L-4029, is issued under authority of MCL Sections 211.24e, 211.34 and 211.34d.

Filing is mandatory

Instructions for completing form 614/L-4029 can be found on the back of the form (page 2 of the form).

This presentation contains documents from the 2015 tax year, however instructions given are applicable for any tax year.

This form must be completed by <u>each</u> local unit of government for which a property tax is levied.

Local units of government are county, township, city, village, local school district, intermediate school district, community college and any other authority (ie: district library, transit auth., fire auth., DDA, etc.) for which a millage is levied.

Note: A Downtown Development Authority would only need to complete the L-4029 if they were requesting their own millage to be levied under authority of PA 197 of 1975.

How to obtain a copy of form 614 / L-4029

The L-4029 is updated annually and is available on the State of Michigan website at:

www.michigan.gov/propertytax

Once there, click on the Forms & Instructions link Then click on the Millage & Millage Rollbacks link Save a copy of the form to your computer

Note: Some counties assist the taxing units in their county with preparation of the L-4029. Contact your county equalization dept if you are unsure whether they provide this service.

How to fill out form 614 / L-4029

In the box titled County(ies) Where the Local Government Unit Levies Taxes, enter the name of the county or counties where the millage is to be levied.

																	_
																Reset Fo	m
	Hittiger Department of the IRA. 61-154		enue	set au	_ •				n orbefore Bept		70.4 (2)		RIGNAL FO. GPY FO.Equ GPY FO.Equ	aluation De	امسطيس		02
	MILLAGERE	OUEST REP	οκτπ	COUNT	TY BO ARD OF	commiss	IO N ERS	}		emuerau,	AU 16)		Carefully	read the	In danat	lon son pa	
	Courseled Whe				idea, de lide apar. Notas	211.J=4.FB-4 1	_		les. Le ci GLL Paperles I	e ibelieb ja	of 5-26-15						_
	KÉNT																
_	Localiticatory	i bel Rassasti	Halle	Lang			Fo Pa	r LOCEL Seba Marsi spa Cor	olibilandare 2615 Tusu Herordul Pomorul Pro	bleksken. perio a.	deaby Prod	ipulR#4	learce, Challie	derkedeal,	O 1 M A4	Formal, IPaka	111
	This will need for																
	J ¹) Souts	(Z) Pupos of Miloga	jg Dali Elec	2	HILLAGE REQ	Rate Re	OTTA (COUNTYB	m muictbe dom O ARD OF CO IIII 2012- 1942 (1.1.44)	IBSIONE	RS.			ep tember	80, 20 1í	-	GF GF
					KONIA, KEN						3615 Tasab	de kub.	e of SLL Peopen	ies bubeliel	14 075-31	i-15	
				4	ocal@cverreneri						For LOCAL Page of all at	School a Core	Distribute 2615 ' Herdul Pemces	Taxable Value I Properties	+eodsabg	PriedpulRee	4
					d seun in er ein d 15 beznadt:				mnerk for which	e property	ters in level	ed. Per	wity for non-	ning were	aded un	der MCL Se	ie :
					J¹) Souce	(2) Purpose of Milage	(9) Caladon Cladion	(4) Organi Milaga Autho und t Cladion Challe, ali	211.94d	ay 2015 Yes Masge	8) Coneni Headine Paducion adon	Rate I Redu	(f) 15 Milege Permanently and by MCL 11 SA'd Textine	(8) Sec. 211 S in Assess Eguster Militage Pa Franch	it fulh ang ca abon albook	(S) Masumum Alla walali Militaga Law	
										_							_
	Prepares by		Щ	-								_					_
	,			L													
	CERTIFICAT			-						_		_					_
	200.121 1[2]).	amply with MCL	. Secto	-								_					_
	□□■k	- -		L	\rightarrow							_					_
	Seculary			L													
	Chapea	maile yi z n		L													
	Dader (odition			P	repares by			Ta	leçi de la reter				Т Ме об Ртерите	,			=
	rate allowed in a but not larger in			_	ERTIFICATI	ON: Aartea ii		ivania hai	acei povenment ur	el room ed al	bove, we o	■lévih	سرها هدها اد	and lac. by	y ialaah:	an been	П
	* IMPORT	A NT : See	instru		duced, if rescood	aiyla cam al y	with the	iala comitu	on (Allete 9, Sect 94 and, Io LOCA)	on 91), and	lhaliha ra	, main	lievy raise to	va alao ba s	n in duce	d, f	
				Г] a ∎k	Shrane				Pán lume					D1#		1
				Ē	Secretary												ľ
				Γ	Chapean	Signature				Pán lume					D1#		1
					7	1				1				- 1		- 1	Н

Under (with a favolion, ACC Section 277.24s, the governing body may decide to larger rate which will not exceed the maximum authorized

In the box titled **Local Government Unit Requesting Millage Levy**, enter the name of your governmental unit.

For example, if Lakeview SD is completing their L-4029 they would enter:

Lakeview Community Schools

T	MILLAGE RE This form is issue	d under authority of	MCL Section	s 2	OF COMMISSION	DNIEDO	before September 30, :					
0	County(ies)When KENT	re the Local Governi	ment Unit Le		chigan Department of T 4 (Rev. 03-15)	reasury						
1	Local Governmen	nt Unit it guesting M UNTY	tillage Levy				s form must be comple	ted and	submitted	d on or befo	re Sept	tem ber 30.
Ţ	his form mus	t be completed for	or each un tax roll.	it d M	ILLAGE REQUES	ST REPORT TO COUNT	Y BOARD OF COMMIS 24e, 211.34 and 211.34d. Filin	SIONER:	3			
Ī				Co	ountvies)\#/hara the Lo	ocal Government Unit Levies To				Value of ALL P	roperties	in the Unit as c
		(2)	(3) Au	M /	KENT cal Government Unit R	equestin Millage Levy		F	or LOCAL Si	chool Districts: 2 Commercial Pe	2015 Taxa	able Value excl
	(1) Source	Purpose of	Date of	EI .	ADA TOWNSHI		government for which a p					
ľ								[^	(7)		(8)
	Michie	gan Department of Ti (ev. 03-15)	reasurv							2015 Millage	e Se	эс. 211.34 Tr
		lev.03-15) 15 Tax Ra	_	ILIEST (This	form mus							
	MILL	LAGE REQUES	T REPOR	T TO COUNT	Y BOARD	Michigan Department of Tre 614 (Rev. 03-15)	asury					
		orm is issued under a ty(ies) Where the Lo					e Request (This i	om mu	st be com	pleted and	submit	ted on or b
		Overnment Unit R				MILLAGE REQUEST	REPORT TO COUNTY hthority of MCL Sections 211 24	BOARD	OF COMI	VISSIONER	S	
	CI'	TY OF ROCK	FORD - D	DDA		County(ies) Where the Loc	al Government Unit Levies Tax		ila 211.54a.			able Value of Al
	This t	form must be co vized for levy on	mpleted fo the 2015.1	r each wat of g law roll.	jovemment	KENT Local Government Unit Rec	questing Millage Lew			F	orLOCA	L School Distri
				(4) Origi	nal 20	INTERURBAN TE	RANSIT PARTNERS					and Commercia
				M ills		rais torm must be con	ppleted for each unit of go	T. Then	tior which	а ргорену к	ax is ievi	ea. Penaity
	2015 T MILLAGE		eques	COUNTY BO	ARD OF COMMIS		or before September 30	by Rec	e Permaner luced by M 211.34d 'Headlee"	ntly 2015 C CL Year "H Millage R Frac	eadlee" eduction	Rate Perr Reduced 211. "Head
	KENT, cocal Govern LAKEV	Where the Local Gov MECOSTA, iv ment Unit Requestin IEW COMMUI	IONTCAL ng Millage Le NITY SCI	HOOLS		Michigan Department of Trea 614 (Rev. 03-15) 2015 Tax Rate	sury e Request (This fo	om mus	t be comi	pleted and s	submitt	ed on or b
	inis form n authorized	nust be complete for low on the 2	ed for each 015 tay reli	unit of govern	ment for w		REPORT TO COUNTY I					
								211 31 an		ilina je mandata	ww Denett	y annline
				(4) Original	(5) 1 2014 M	This form is issued under auti	Government Unit Levies Taxes	\$		20		ty applies. ble Value of ALI
		(2)	(3)	Original Millage Authorized by	2014 M Rate Perm Reduced I	County(ies) Where the Local	Government Unit Levies Taxes	\$		N 20	015 Taxab	ole Value of ALI School District
	(1) Source	(2) Purpose of Millage	(3) Date of Election	Original Millage Authorized by Election	2014 M Rate Pern	County(ies)Where the Local ALLEGAN, BARR Local Government Unit Requ ALLEGAN AREA	Government Unit Levies Taxes Y KALAMAZOO KE uesting Millage Levy EDUCATIONAL SER	NT, VA	N BUREI	N Pe	015 Taxab orLOCAL ersonal an	ole Value of AL School District ad Commercial
	(1) Source	Purpose of	Date of	Original Millage Authorized by Election	2014 M Rate Perm Reduced I 211.3	County(ies)Where the Local ALLEGAN, BARR Local Government Unit Requ ALLEGAN AREA	Government Unit Levies Taxes Y KALAMAZOO KE uesting Millage Levy EDUCATIONAL SER bleted for each unit of gov	NT, VA	N BURE GENCY for which	N Pe	015 Taxab orLOCAL ersonal an	ole Value of AL School District od Commercial ed. Penalty f
	(1) Source	Purpose of Millage	Date of Election	Original Millage Authorized by Election Charter, etc.	2014 M Rate Perm Reduced I 211.3	County(es)/Where the Local ALLEGAN, BARR Local Government Unit Requ ALLEGAN AREA	Government Unit Levies Taxes Y KALAMAZOO KE uesting Millage Levy EDUCATIONAL SER bleted for each unit of gov	NT, VA	N BUREI	N For Per 1 (6) ly 2015 Cu	or LOCAL ersonal an x is levie urrent adlee"	ole Value of ALI School District ad Commercial
	(1) Source	Purpose of Millage Michigan Depar 614 (Rev. 03-15	Date of Election	Original Millage Authorized by Election Charter, etc.	2014 M Rate Perm Reduced I 211.3 "Head	County(ies)Where the Local ALLEGAN, BARR LOCAL EGAN, BARR ALLEGAN AREA bits form must be compartitions of the local and the local egy on the local egy of the l	Government Unit Levies Taxe: Y KALAMAZOO KE Jesting Millage Levy EDUCA TIONAL SER Jested for each unit of gov 12 2015 tax roll. (A)	VICE A	GENCY for which	N For Per Variable (6) (9) 2015 Cu Year "He Millage Re	or LOCAL ersonal an x is levie urrent adlee"	School District d Commercia ed. Penalty 1 (7) 2015 Mil Rate Perms Reduced br 211.34
	Source	Michigan Depar 614 (Rev. 03-15 2015 Ta MILLAGE R This form is issu	Date of Election timent of Trea X Rate EQUEST ied under auf	Original Millage Authorized by Election Charter, etc.	2014 M Rate Perm Reduced I 211.3 "Head "Head COUNTY BOARC	County(ies)Where the Local ALLEGAN, BARR LOCAL EGAN, AREA ALLEGAN AREA Clistorm must be compautitioned for leavy on the compautition of th	Government Unit Levies Taxes Y KALAMAZOO KE PULCA TIONAL SER Beleted for each unit of gove e 2015 tax roll. (A) United on or before ry, P enelty applies.	NT. VA	GENCY for which	N For Per Variable (6) (9) 2015 Cu Year "He Millage Re	or LOCAL ersonal an x is levie urrent adlee"	School District d Commercial ed. Penalty f (7) 2015 Mill Rate Perma Reduced by 211,34
	(1) Source	Michigan Depar 614 (Rev. 03-15 2015 Ta MILLAGE R This form is iss. County(es)WF	Date of Election timent of Trea ax Rate EEQUEST led under authore the Loca	Original Millage Authorized by Election Charter, etc.	2014 M Rate Perm Reduced I 211.3 "Head "Head COUNTY BOARC	County(lee) Where the Local ALLEGAN, BARR LOCAL STATE AND A COUNTY OF THE COUNTY OF TH	Government Unit Levies Taxes Y KAI AMAZOO KE Useting Milage Levy EDUCATIONAL SER leted for each unit of gove te 2015 tax roll. (A)	NT. VA	GENCY for which	N For Per Variable (6) (9) 2015 Cu Year "He Millage Re	or LOCAL ersonal an x is levie urrent adlee"	School District d Commercia ed. Penalty 1 (7) 2015 Mil Rate Perms Reduced br 211.34
	(1) Source	Michigan Depare 614 (Rev. 03-15 Ta MILLAGE R This form is iss. County(es) WH ALL EGA	tment of Treation X Rate EEQUEST Led under auliere the Loca N BARE ent Unit Req	Original Millage Authorized by Election Charter, etc. REPORT TO thority of MCL Sec I Government University House, Market Millage Le	2014 M Rate Perm Reduced I 211.3 "Head "He	County(les)Where the Local ALLEGAN, BARR LLEGAN REA ALLEGAN AREA Alls form must be compautifibrated for lewy on the compa	Government Unit Levies Taxes Y KALAMAZOO KE PULCA TIONAL SER Beleted for each unit of gove e 2015 tax roll. (A) United on or before ry, P enelty applies.	NT, VA	SENCY for which of the second	N For Per Variable (6) (9) 2015 Cu Year "He Millage Re	or LOCAL ersonal an x is levie urrent adlee"	School District d Commercia ed. Penalty 1 (7) 2015 Mil Rate Perms Reduced br 211.34
	Source	Michigan Depar 514 (Rev. 03-15 2015 Ta MILLAGE R This form is iss County(es)WT ALL EGA Cast Governm GRANDI	tment of Tree ax Rate EQUEST led under aul lere the Loca N PARE ent Unit Req RAPIDS	Original Millage Authorized by Election Charter, etc. PREQUEST TO thorsty of MCL Sec II Government Unit VI HALL MILL Sec II Government Unit Growth MUNIT Lesting Millage Le COMMUNIT Detect of or each	2014 M Rate Perm Reduced I 211.3 "Head "Head "Head COUNTY BOARE tions 211 24e, 211.34 !Let/es Toxes ENT NEWAYG!	County(les)Where the Local ALLEGAN, BARR LLEGAN AREA ALLEGAN AREA Alls form must be compautifibrated for leave on the second autifibrated for leave of the second autifibrated for leave on the seco	Government Unit Levies Taxe: Y KALAMAZOO KE Jesting Millage Levy EDUCA TIONAL SER Jested for each unit of gove ee 2015 tax roll. A Jesting Millage Levy Le	Septem better in the	N BUREI GENCY for which (5) ** gent M C	N For Per Variable (6) (9) 2015 Cu Year "He Millage Re	or LOCAL ersonal an x is levie urrent adlee"	School District d Commercial ed. Penalty f (7) 2015 Mill Rate Perma Reduced by 211,34
	(1) Source	Michigan Depar 514 (Rev. 03-15 2015 Ta MILLAGE R This form is iss County(es)WT ALL EGA Cast Governm GRANDI	tment of Tree ax Rate EQUEST led under aul lere the Loca N PARE ent Unit Req RAPIDS	Original Millage Authorized by Election Charter, etc. Begin assury Be Reques REPORT TO It of the Comment Unit YOUR AUTHORISM REPORT TO R	2014 M Rate Perm Reduced I 211.3 "Head "He	County(lee) Where the Local ALLEGAN, BARR LOCAL EGAN, BARR ALLEGAN AREA To storm must be compared to the read to the	Government Unit Levies Taxes Y KALAMAZOO KE VEALAMAZOO KE	September of the state of the s	OS TO SECOND SEC	N For Per Variable (6) (9) 2015 Cu Year "He Millage Re	or LOCAL ersonal an x is levie urrent adlee"	School District d Commercial ed. Penalty f (7) 2015 Mill Rate Perma Reduced by 211,34
	Prepa	Michigan Depar 514 (Rev. 03-15 2015 Ta MILLAGE R This form is iss County(es)WT ALL EGA Cast Governm GRANDI	tment of Tree ax Rate EQUEST ed under sub- BARE ent Unit Req RAPIDS ist be com- ist bey on ti-	Original Millage Authorized by Election Charter, etc. Begin assury Be Reques REPORT TO TO Thomstony of MCL Sec If Government Unit YONIA, KI COMMUNIT Pleted for each the 2015 tax roll	2014 M Rate Perm Reduced I 211.3 "Head "Head "Head "Head "Head "Head "Head "Head "Y COLLEGE unit of government"	county(lee) Where the Local ALLEGAN, BARR ALLEGAN, BARR ALLEGAN AREA To be form must be compared to the read authorized for leave on the complete and set of COMMISSIONERS and 211.34d. Filing is mandato to OF CO	Government Unit Levies Taxes Y KALAMAZOO KE LEVEL LEVEL LEVEL LEVEL LEVEL EDUCATIONAL SER Jeted for each unit of gove 12 2015 tax roll. A) Lubmitted on or before Inc., Penalty applies. 15 Taxable Value of ALL Prope T.LOCAL School Districts: 2015	Septem I: Taxable Vall Properties Taxable Vall Properties Filing is Sec. 2° In Ass	Deer 30, Unit as calue excessing (8) 11.34 T essing	N For Per Variable (6) (9) 2015 Cu Year "He Millage Re	or LOCAL ersonal an x is levie urrent adlee"	School District d Commercial ed. Penalty f (7) 2015 Mill Rate Perma Reduced by 211,34
	Prepa CER reduc	Michigan Departing Michigan Depa	truent of Trees ax Rate EQUEST eed under sulu rere the Losa RAPIOS sit be comp to be co	Original Millage Authorized by Election Charter, etc. REPORT TO Chort Street COMMUNIT Pleted for each the 2015 tax roll et of Date of Street Community Pleted for each the 2015 tax roll et of Date of Date of Date of Date of Date of Date of Street Community Pleted for each the 2015 tax roll et of Date	St (This form mu COUNTY BOARE into 211.3 "Head "H	county(lee) Where the Local ALLEGAN, BARR ALLEGAN, BARR ALLEGAN AREA To be form must be compared for the county of	Government Unit Levies Taxes Y KALAMAZOO KE LEVENTY MARCHANISER DIECHTONAL SER DIECHTONAL	September 1 Taxable Vial Properties in the Taxable Vial Properties Sec. 2" In Ass Equal Millagge	N BURE GENCY for which get get get get get get get ge	N For Per Variable (6) (9) 2015 Cu Year "He Millage Re	or LOCAL ersonal an x is levie urrent adlee"	School District d Commercial ed. Penalty f (7) 2015 Mill Rate Perma Reduced by 211,34
	Prepa CER reduc	Michigan Depar 514 (Rev. 03-15 2015 Ta MILLAGE R This form is iss County(es) WY ALL EGA Last Governm GRAND1 Nis form mu authorized 60	tment of Tree ax Rate EQUEST led under au lere the Loca N, BARE ent Unit Req RAPIDS ist be com I lew on ti	Original Millage Authorized by Election Charter, etc. REPORT TO Chort Street COMMUNIT Pleted for each the 2015 tax roll et of Date of Street Community Pleted for each the 2015 tax roll et of Date of Date of Date of Date of Date of Date of Street Community Pleted for each the 2015 tax roll et of Date	St (This form mucount) St (This form mucount) COUNTY BOARE COUNTY BOARE Levies Taves The Way YOULEGE unit of government (4) Original Milage Authorized by Re Election Rete Property Retered Authorized by Re Election	County(les)Where the Local ALLEGAN, BARR LALLEGAN, BARR ALLEGAN, BARR ALLEGAN, BARR ALLEGAN, AREA Las form must be compared untare to the last of the	Government Unit Levies Taxes Y KALAMAZOO KE LEVENTY MARCHANISER DIECHTONAL SER DIECHTONAL	September 1 Taxable Vial Properties in the Taxable Vial Properties Sec. 2" In Ass Equal Millagge	OPERAGENCY OF Which a generate of the provide of t	N For Per Variable (6) (9) 2015 Cu Year "He Millage Re	or LOCAL ersonal an x is levie urrent adlee"	school District School District d Commercial ed. Penalty 1 (7) 2015 Mills Rate Perms Reduced b 211.34 "Headle
	Prepa CER reduc neces	Michigan Departing Michigan Depa	truent of Trees ax Rate EQUEST eed under sulu rere the Losa RAPIOS sit be comp to be co	Original Millage Authorized by Election Charter, etc. REPORT TO Chort Street COMMUNIT Pleted for each the 2015 tax roll et of Date of Street Community Pleted for each the 2015 tax roll et of Date of Date of Date of Date of Date of Date of Street Community Pleted for each the 2015 tax roll et of Date	St (This form mu COUNTY BOARE into 211.3 "Head "H	county(lee) Where the Local ALLEGAN, BARR ALLEGAN, BARR ALLEGAN AREA To be form must be compared for the county of	Government Unit Levies Taxes Y KALAMAZOO KE LEVENTY MARCHANISER DIECHTONAL SER DIECHTONAL	September 1 Taxable Vial Properties in the Taxable Vial Properties Sec. 2" In Ass Equal Millagge	N BURE GENCY for which get get get get get get get ge	N For Per Variable (6) (9) 2015 Cu Year "He Millage Re	or LOCAL ersonal an x is levie urrent adlee"	School District d Commercial ed. Penalty f (7) 2015 Mill Rate Perma Reduced by 211,34
	Prepa CER reduc	Michigan Departing Michigan Depa	truent of Trees ax Rate EQUEST eed under sulu rere the Losa RAPIOS sit be comp to be co	Original Millage Authorized by Election Charter, etc. REPORT TO Chort Street COMMUNIT Pleted for each the 2015 tax roll et of Date of Street Community Pleted for each the 2015 tax roll et of Date of Date of Date of Date of Date of Date of Street Community Pleted for each the 2015 tax roll et of Date	St (This form mu COUNTY BOARE into 211.3 "Head "H	county(lee) Where the Local ALLEGAN, BARR ALLEGAN, BARR ALLEGAN AREA To be form must be compared for the county of	Government Unit Levies Taxes Y KALAMAZOO KE LEVENTY MARCHANISER DIECHTONAL SER DIECHTONAL	September 1 Taxable Vial Properties in the Taxable Vial Properties Sec. 2" In Ass Equal Millagge	SENCY for which is generated with the control of th	N For Per Variable (6) (9) 2015 Cu Year "He Millage Re	on LOCAL to race the second and the second	School District School District Commercial cd. Penalty 1 (7) 2015 Mills Rate Perms Reduced by 211.34 "Headle

AT .T								County Clerk(s) alization Departme h township or city o		L-4029
ST (This form must PORT TO COUNTY pority of MCL Sections 2	BOARD OF	COMMISS	IONERS			, 2015)	Car	efully read the	instructions on	page 2.
it Levies Taxes	11.246, 211.3	94 and 211.34			Value of ALL Prop	parties in the Holl	ac of 5 28 15			
				2015 183808	value of ALL Prop	perdes in the Ont	as of 3-20-15		48,62	28,149
ing Millage Levy				For LOCAL Scho	ol Districte: 2015 Yava	hie Value excluding	Principal Residence	Coalitied Anticultural C	paittied Forest, Industr	ital
				Personal and Com	marcial Personal Proper	rtjæs,				i
or each unit of governments tax roll.			.'		-filing is provide			following tax rate	es have been	
(2)	(3)	(4)	(5)**	(6)	(7)	(8)	(9)	(10)	(11)	(12)
				!		Sec. 211.34				
			2014	2015	2015	Truth in				
		Original	Millage Rate	Current Year	Millage Rate	Assessing or		Millage	Millage	
		Milago	Permanently	"Headlee"	Permanently	Equalization	Maximum	Requested	Requested	Expiration
		Authorized	Reduced by	Millage	Reduced by	Millage	Allowable	to be	to be	Date of
Purpose of	Date of	by Election,	MCL 211.34d	Reduction	MCL 211.34d	Rollback	Millage	Levied	Levied	Millage
Millage	Election	Charter, etc.	"Headlee"	Fraction	"Headlee"	Fraction	Levy*	July 1	Dec. 1	Authorized
Operating	N/A	1.0000	0.7296	1 0000	0.7296	1.0000	0.7296	N/A	0.7296	N/A

Michigan Department of Treasury
612 (REV. 03-14)

2015 Millage Reduction Fraction Computation

This form is issued under authority of Sections 211.34d and 211.150, M.C.L. Filing of this form is mandatory. Failure to file is punishable under Section 211.119, M.C.L.

INSTRUCTIONS: This form is to be completed by the county equalization director for all taxing jurisdictions which levy a property tax in his/her county. This form is to be filed with each unit of local government and with the State Tax Commission. Also provide a copy of this form to the equalization director of each county which shares an intercounty taxing jurisdiction. On this initial computation form, the 2015 millage reduction fraction (MRF) can be calculated only for taxing jurisdictions located exclusively within a single county. This will include the county units as well as all townships and nearly every city and village. The MRF for a school district which is not fractional with any other county can also be calculated and listed on this form. For any taxing jurisdiction which extends into one or more other counts, leave MRF column blank and enter the notation "IC" for intercounty.

County Hillsdale

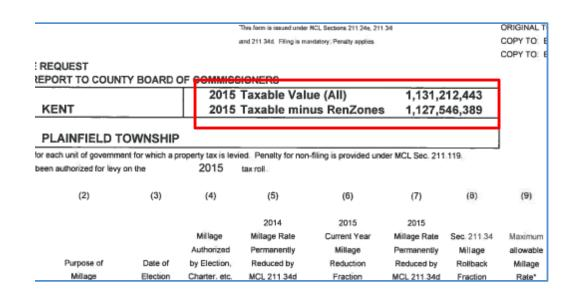
CODE NUMBER	TAXING JURISDICTION	2014 Taxable Value as of 5/27/2014	2015 Taxable Value as of 5/26/15	Taxable Value of Losses	Taxable Value of Additions	2015 Millage Reduction Fraction (1)
	Hillsdale County	1,264,752,145	1,292,177,928	16,024,946	36,139,401	1.0000
	Adams Township	63,057,914	66,991,954	2,536,124	5,877,823	1.0000
	Allen Township	52,074,064	52,944,308	465,219	1,392,330	1.0000
	Amboy Township	59,851,033	60,665,043	286,927	478,744	1.0000
	Cambria Township	76,506,102	77 641.354	423,532	675,166	1.0000
	Camden Township	48,989,874	48,628,149	128,048	458,970	1.0000
	Fayette Township	91,186,022	41,942,156	51,321,260	1,370,140	0.9983
	Hillsdale Township	52,956,705	53,838,467	383,234	408,430	0.9997
	Jefferson Township	74,958,166	76,605,041	714,250	630,700	0.9929
	Litchfield Township	33,122,519	34,048,577	98,323	681,174	1.0000
	Moscow Township	40,109,122	40,990,356	319,327	640,700	1.0000
	Pittsford Township	40,958,926	42,217,291	153,218	692,153	0.9984
	Ransom Township	26,178,351	26,482,428	101,394	252,400	1.0000
	Reading Township	69,718,736	70,586,133	289,790	554,321	1.0000
	Scipio Township	40,708,507	41,459,924	62,753	453,803	1.0000
	Somerset Township	187,609,385	191,473,204	298,994	1,459,272	1.0000
	Wheatland Township	36,300,194	36,917,492	77,940	302,020	1.0000
	Woodbridge Township	30,505,020	32,222,678	52,068	1,204,780	0.9975
	Wright Township	44,633,481	46,616,784	168,594	1,653,770	1.0000

(1) If this calculation results in a number greater than 1.0000, enter 1.0000.

of ALL Properties in the Unit enter the amount of the total Taxable Value in the governmental unit's jurisdiction.

Possible sources for **Taxable Value** information:

- Form 612 / L-4028
 Millage Reduction Fraction Calculation
- Form 613 / L-4028IC
 Complete Millage Reduction Fraction
 Calculation
- Form 2166 / L-4034
 Millage Reduction Fraction Calculations
 Worksheet



Since the **Taxable Value** amount could be used to calculate estimated revenue, it may be necessary to list more than one total.

If you have **Renaissance Zone** (RZ) property in your jurisdiction, you may want to list one total that <u>includes</u> RZ values and one total that <u>excludes</u> RZ values. Parcels with this exemption are exempt from taxation with the exception of:

- 1) debt millage
- 2) school district sinking fund/bldg. & site
- 3) ISD enhancement
- 4) some special assessments.

IMISSIONERS Carefully read the instructions on page 2. . Filing is mandatory; Penalty applies. 793,350,410 GE/SE 2015 Taxable Value for ALL Properties in the Unit as of 5-26-15. 736,899,753 VE For LOCAL School Districts: 2015 Taxable Value excluding Principal Residence, Qualified Agricultural, Qualified Faces, Industrial Personal and Commercial Personal Properties. property tax is levied. Penalty for non-filing is provided under MCL Sec 211.119. The following tax rates have been 2015 Millage Sec. 211.34 Truth Expiration Rate Permanently in Assessing or (9) (10)2015 Current Millage Millage Date of Equalization Year "Headlee" Reduced by MCL Maximum Requested to Requested to be Millage Millage Rollback Millage Reduction 211.34d Allowable Levied Dec. 1 Fraction "Headlee" Fraction Millage Levy be Levied July 1 Authorized 1.0000 0.1894 1.0000 0.1894 0.1894 4.5062 N/A 1.0000 4,5062 1.0000 4.5062 1.2925 1.2925 N/A 1.2925 1.0000 1.0000 ie summer and those that levy only in the winter. The following units do not levy in the elta Twp (Holt School District); City of Lansing-Eaton Co (Holt School District); and Windsor levied on property in the Lansing School District. 08/06/15 Ingham ISD Accounting Specialist Local School District Use Only. Complete if requesting it named above, we certify that these requested tax levy rates have been millinge to be levied. See STC Bulletin 2 of 2015 for on 31), and that the requested levy rates have also been reduced, if natructions on completing this section. school districts which levy a Supplemental (Hold Harmless) Millage, Total School District Operating Rate *** Rates to be Levied (HH/Supp and NH Oper ONLY 8,18.15 John Wolenberg For Principal Residence, Qualified

d and submitted on or before September 30, 2015)

ORIGINAL TO: County Clerk(s)

COPY TO: Equalization Department(s) COPY TO: Each township and city clerk

L-4029

There may be other instances where multiple Taxable Value totals would be beneficial as with this ISD. Their Voc Ed mills are not levied throughout their entire district.

List the Taxable Value totals that apply to the circumstances for the governmental unit.

a se property of the season of the	x Rate R	ONI IO	POUNT I DO	must be comple ARD OF COMMIS 3,34 and 211,344, Film	SHUNNERS	5		eptember 30, 201	COP COP	SINAL TO: County Y TO: Equalizatio Y TO: Each towns Carefully read	n Department(s)	L-402
Kent	ere the Local Gove	ernment Unit	Levies Taxes			015 Taxab		ties in the Unit as of 5-2	6-15			
East Gran	nd Rapids P	ublic Sc	hools		P	or LOCAL ersonal ar	School Districts, 2015 of Commercial Persona	Famble Value excluding Il Properties,	Principal Residen	s73.778.8	Surel, Qualified Fores	t, Industrial
his form mu authorized fo	st be complete r levy on the 20	d for each 15 tax roll	unit of govern	ment for which a p	property ta	IX IS IEVI	ea, Penany for non-	filing is provided ur	nder MCL Sec 2	11.119, The folio	wing tax rates ha	ve been
(1) Source	(2) Purpose of Millage	(3) Date of Election	(4) Original Milage Authorized by Election Charter, etc.	(5) *** 2014 Millage Rate Permanently Reduced by MCL 211.34d "Headlee"	(6) 2015 C Year "He Millage Re Frac	urrent eadlée* eduction	(7) 2015 Millage Rate Permanently Reduced by MCL 211,34d "Headles"	(8) Sec. 211.34 Truth In Assessing or Equalization Millage Rollback Fraction	(9) Maximum Allowable Millage Levy *	(10) Milage Requested to be Levied July 1	(11) Millage Requested to be Levied Dec. 1	(12) Expiration Date of Millage Authorized
Voted	Non-Hom	5/4/2010	18.0000	17.8884	0.9589	3	17.1531	1.0000	17.1531	17.1531	0.0000	6/30/15
Voted	Rec	6/1/2004	1.4000	1.3316	0.9853	3	1.3120	1.0000	1.3120	1.3120	0.0000	6/30/24
MCL.380	Bldg/Site	11/1995	0.5000	0.4364	0.9853	3	0.4299	1.0000	0.4299	0.4299	0.0000	6/30/16
MCL.380	Bldg/Site	6/13/96	0.0520	0.0510	0.9853	3	0.0502	1.0000	0.0502	0.0502	0.0000	6/30/16
Voted	Debt	6/13/06	0.8800	N/A			N/A		0.8800	0.8800	0.0000	Unlimit
Voted	Debt	12/26/07	0.5500	N/A	-		N/A		0.5500	0.5500	0.0000	Unlimit
Voted	Debt	2/26/08	0.2500	N/A		2	N/A		0.2500	0.2500	0.0000	Unlimit
Voted	Debt	3/2/11	1.1500	N/A		-	N/A		1.1500	1.1500	0.0000	Unlimit

For Local School Districts Only: In the box titled For LOCAL School Districts: Taxable Value excluding Principal Residence, Qualified Ag., etc, enter the total Taxable Value of NonHomestead (NH) property.

The NH Taxable Value could be used to calculate estimated revenue for the NH Operating millage.

Column (1)

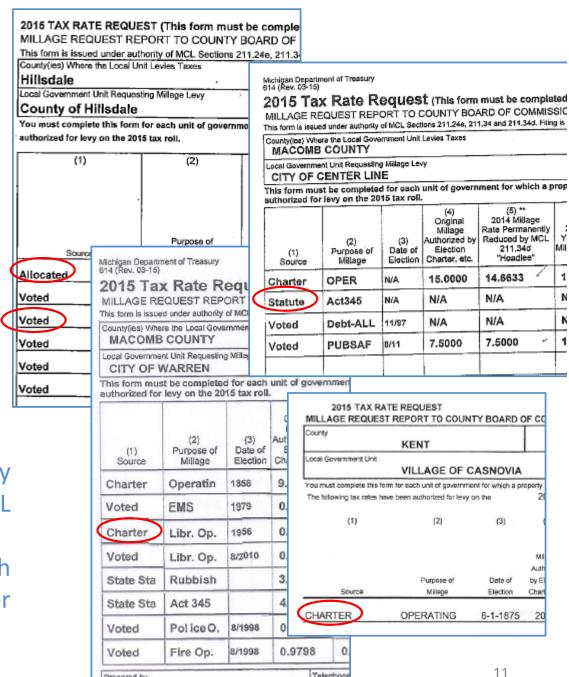
Enter the source of authority used to levy the millage.

Common sources of authority used to levy are:

- Allocated
- Charter
- Statute
- Extra Voted

For millage authorized by statute, list the PA & year or MCL if possible.

Example: PA 345 of 1937, which authorizes the levy of millage for fire/police pension.



Column (2)

Enter the purpose for which the millage being levied.

Clearly identify any debt millage.

Wayne

Source

Voted

Voted

Voted

Voted

Purpose of

Millage

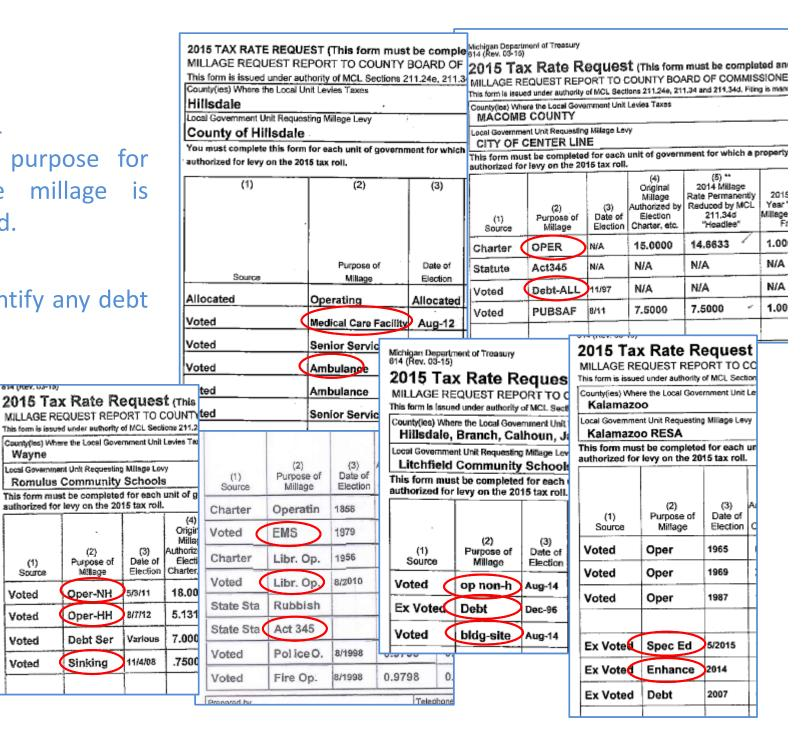
Oper-NH

Oper-HH

Debt Ser

Sinking

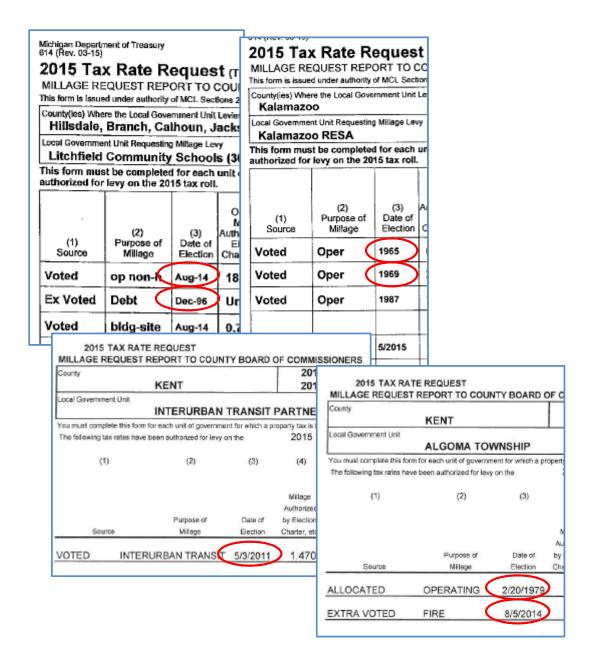
5/3/11



Column (3)

If the millage Source was 'Voted', enter the date of election.

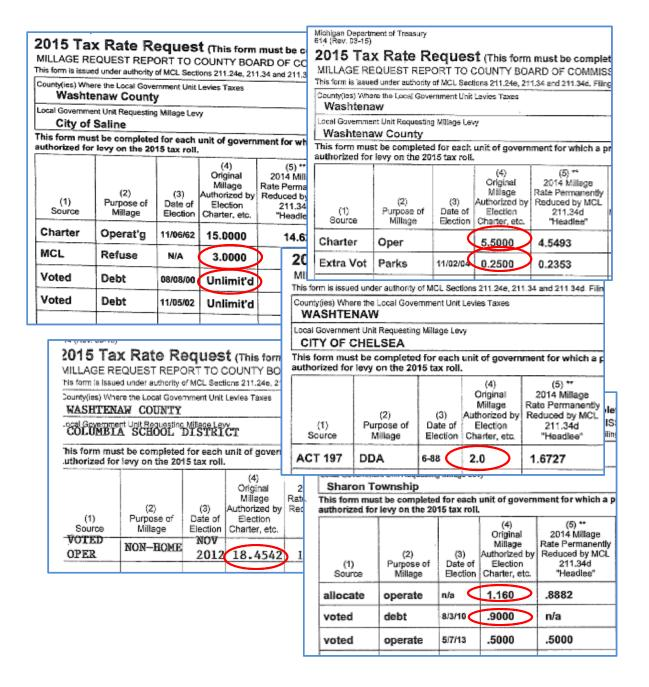
It's best to enter the entire date if possible, including month and day, as it will assist in looking up the ballot language if the need should arise.



Column (4)

Enter the original millage authorized by the Source in Column (1).

Note: In the example to the right, the NH oper listed is more than 18 mills. This is what the electors approved. The SD will not levy more than 18 mills, however the MRF will be applied to the <u>full</u> amount of millage authorized by the Source. This is true for all governmental units.

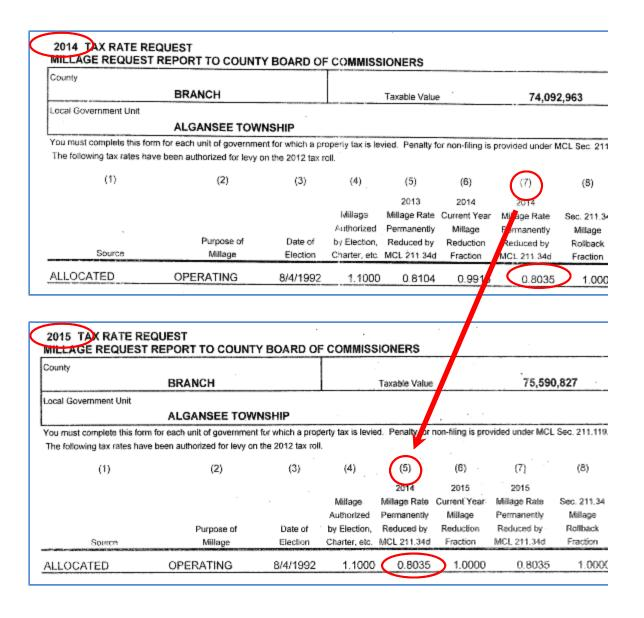


Column (5)

Enter the rate from column (7) on the previous year L-4029.

For new millage enter the rate authorized by the Source.

For debt millage enter 'NA'. Debt millage is not required to be permanently reduced under MCL 211.34d



Column (6)

Enter the Millage Reduction Fraction (MRF) calculated for you by the county equalization dept.

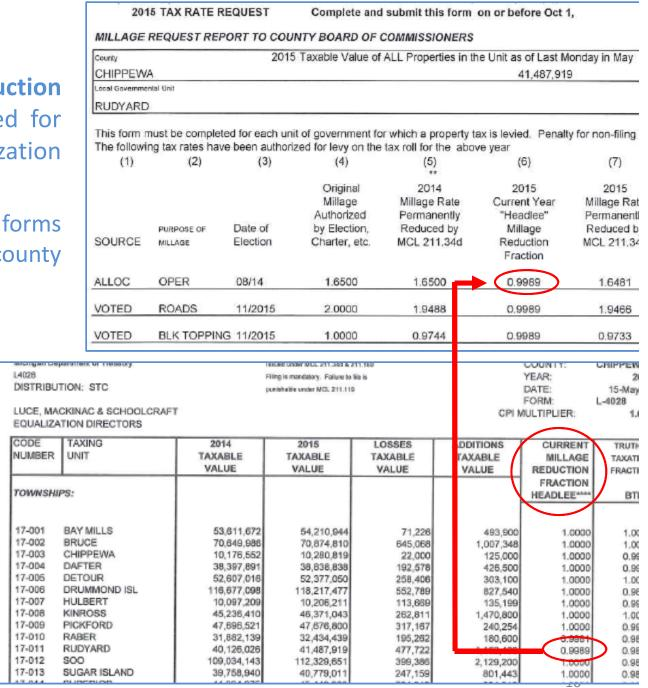
The MRF can be found on forms provided to you by the county equalization dept:

- 612/L-4028
- 613/L-4028IC
- 2166/L-4034 [item 1]

For debt mills enter 'NA'.

For new millage voted after April 30th of the current year, enter 1.0

Note: An MRF can never be greater than 1.0000



A **school district or ISD** may have multiple MRFs depending on the type of millage being levied. This is because the total taxable value of all parcels where the millage is levied varies.

Sometimes this is due to the Renaissance Zone Exemption (RZ). RZ parcels are exempt from all operating millage with the exception of:

- School District Sinking Fund/Bldg & Site millage
- ISD Enhancement millage

So separate MRFs will be calculated for:

- School District Hold Harmless / Supplemental millage or School District Recreation millage (All TV <u>Excluding</u> RZ TV)
- School District NH operating millage (NH TV <u>Excluding</u> RZ TV)
- School District Sinking Fund/Bldg & Site millage (All TV Including RZ TV)
- ISD Enhancement millage (All TV Including RZ TV)
- ISD Voc Ed millage where Voc Ed is not levied in the entire district (TV where levied <u>Excluding</u> RZ TV)
- ISD All Other operating millage (All TV Excluding RZ TV)

Make sure and use the correct MRF for the indicated millage type.

Column (7)

Multiply column (5) by column (6) and enter the result in column (7).

For debt mills enter 'NA'.

County		2015	5 Taxable Value of	ALL Properties in th	ne Unit as of Last M	onday in May	
CHIPPEW	'A				41,487,919	9	
Local Governme	ental Unit						
RUDYARD)						
				r which a property to		y for non-filing is	pro
				tax roll for the abov		(7)	
(1)	(2)	(3)	(4)	(5)	(6)	(7)	5
			Original	2014	2015	2015	-
			Millage	Millage Rate	Current Year	Millage Rate	A
		2200000000	Authorized	Permanently	"Headlee"	Permanently	E
	PURPOSE OF	Date of Election	by Election,	Reduced by MCL 211.34d	Millage	Reduced by	
COLIDOR	MILLAGE	Election	Charter, etc.	MGL 211,340	Reduction Fraction	MCL 211.34d	
SOURCE							
SOURCE							
	OPER	08/14	1.6500	1:6500	0.9989	1.6481	
SOURCE ALLOC VOTED		08/14 11/2015	1.6500	1.6500	O.9989	1.6481	

The resulting rate entered in column (7) must be **rounded <u>down</u>** (truncated) per MCL 211.39(2) to 4 decimal places.

In the example above $1.6500 \times 0.9989 = 1.64818$

The resulting rate is <u>not</u> traditionally rounded to 1.6482, instead any digits after the 4th decimal place are simply discarded and the correct resulting rate would be 1.6481.

r before SEPTEMBER 30, 2015)

COPY TO: Each Township or City Clerk

ies.

Carefully read the instructions on page 2

Value of ALL properties in the Unit as of 05-26-15

\$ 44,799,174

chool Districts: 2015 Taxable Value excluding Principal Residence, Qualified Agricultural,
 st, Industrial Personal and Commercial Personal Properties.

\$ 12,281,097

enalty for non-filing is provided under MCL Sec 211.119. The following tax rates have been

1	(7)	(8)	(9)	(10)	(11)	(12)
	2015 Millage	Sec. 211.34 Truth		Millage	Millage	
r	Rate Permanently	in Assessing	Maximum	Requested	Requested	Expiration
	Reduced by	OR Equalization	Allowable	to be	to be	Date of
	MCL 211.34d	Millage Rollback	Millage	Levied	Levied	Millage
	"HEADLEE"	Fraction	Levy *	July 1	Dec. 1	Authorized
					4	
	0.7262	1.0000	0.7262		7262	N/A

COUNTY:	CLARE	T/	AXING JURIS	BDICTIC	ON:	SHERIDAN TOWNSHIP
CONTROL 1	£A.	28				
2014 Total Taxe	able Value Ba	eed on SEV				43,585,148
Losses (SEV)	able value ba	and on on				192,222
Additions (SEV)						1.213.560
2015 Total Tax		sed on SEV				44,799,174
2015 Total Tax			sed Value (AV	v)		44,799,174
2015 Total Tax			300 Value (***	• /		44,799,174
NOTE: The less	t two items al	rove are only r	needed when	it is ned	cessary to calc	late a Truth in Assessing
or Total	h in County E	qualization Rol	Ilback Fraction	n.	,	
Of ITal	I III County L	uditation i ioi	il but i i i i i i i i i i i i i i i i i i i			
1. Section 211	.34D, MCL, "H	HEADLEE" (Fo	or each unit of	local g	overnment)	
	43.585.14	R	192,222	х	1.0160	= 1.0000
2014 Total Tax			- Losses		Inflation Rate	2015 Millage Reduction
2014 Folial Tax	44,799,17		1,213,560			Fraction (Headlee)
2015 Total Tax			- Additions			
0 01-4: To 0	annelssies Du	latine ble 2 of 1	1005 and 10 of	9002 ***	varring the cal	ulation of losses and additions.
See state Tax C	ommission ou upplements to	STC Bulletin	No. 3 of 1995	contai	ned in STC Bu	etin No. 3 of 1997.
2A. Section 211	.34, MCL, "Tru	th in Assessing	f (for cities and	d townsh	nips if S.E.V. ex	eeds A.V. for 2015 only)
2015 Total Tax	able Value Ba	sed on AV for	r all Classes_		44,799,174	1.0000
2015 Total Tax	able Value Ba	sed on SEV f	or all Classe		44,799,174	2015 Rollback Fraction
						(Truth in Assessing)
See State Tax	Commission I	Bulletins No. 3	of 2015 for m	nore inf	ormation regar	ding this calculation.
2B. Section 21	11.34, MCL, "7	ruth in County	y Equalization	n" (for vi	illages, countie	s and authorities if S.E.V.
exceeds C.E.V			-			

44,799,174 =

2015 Total Taxable Value Based on CEV for all Classes

Column (8)

For twps. & cities: Enter the **Truth in Assessing Millage Reduction Fraction**.

This fraction can be found on some L-4028 forms or on the L-4034 form [item 2a].

For counties, villages & authorities:

Enter the **Truth in Equalization Millage Reduction Fraction**.

This fraction can be found on some L-4028 forms or on the L-4034 form [item 2b].

For debt mills enter 'NA'.

Note: The reduction fraction can never be greater than 1.0000

nd submitted on or before SEPTEMBER 30, 2015)

COPY TO: Each Township or City Clerk

SIONERS

datory; Penalty applies.

Carefully read the instructions on page 2

2015 Taxable Value of ALL properties in the Unit as of 05-26-15

\$ 44,799,174

For LOCAL School Districts: 2015 Taxable Value excluding Principal Residence, Qualified Agricultural, Qualified Forest, Industrial Personal and Commercial Personal Properties. \$ 12,281,097

ty tax is levied. Penalty for non-filing is provided under MCL Sec 211.119. The following tax rates have been

П	(6)	(7)	(8)	(9)	(10)	(11)	(12)
	2015 Current	2015 Millage	Sec. 211.34 Truth		Millage	Millage	
f	Year "Headlee"	Rate Permanently	in Assessing	Maximum	Requested	Requested	Expiration
	Millage	Reduced by	OR Equalization	Allowable	to be	to be	Date of
	Reduction	MCL 211.34d	Millage Rollback	Millage	Levied	Levied	Millage
	Fraction	"HEADLEE"	Fraction	Levy *	July 1	Dec. 1	Authorized
						HALA	
	1.0000	0.7262 X	1.0000 =	0.7262		.7262	N/A
	l .				l .		

Note: The millage rate listed in column (9) is the Maximum Allowable Millage you can levy. This rate cannot be increased by board resolution.

Column (9)

Multiply column (7) by column (8) and enter the result in column (9).

The resulting rate entered in column (9) must be rounded down (truncated) per MCL 211.39(2) to 4 decimal places in the same manner as the rate in column (7).

For debt mills enter the total rate intended to be levied for the calendar year (winter + summer).

The total combined operating millage levied in the prior year (columns 10 & 11 of the prior year L-4029) will then need to be multiplied by the **Truth in Taxation** fraction, aka the **Base** Tax **Fraction (BTRF)**. The resulting rate is not entered on the L-4029. The resulting rate is the most that can be levied unless the governmental unit complies with Truth Taxation.

The BTRF can be found on forms L-4028 or L-4034 [item 3].

Michigan Department of Treasury 612 (Rev. 4-08) 2015 Millage Reduction Fraction Computation This form issued under authority of Sections 211.150, M.C.L. filing of this from is mendatory. Failure to file is punishable under Section 211.110, M.C.L. INSTRUCTIONS: This form is to be completed by the county equalization director for all taxing jurisdictions which levy a property tax in his her county. This form is to be filed with each unit of government and with the State Tax Commission. Also provide a copy of this form to the equalization director of each county which shares an intercounty taxing jurisdiction. On this initial computation form, the 2015 millage reduction fraction (NRF) can be calculated only for taylors last discloses incoded exclusively within a stock county. This will include the county unit as well as all transitions and nearly every city and village. The MRF for a school district which is not feed only with any other county can also be calculated and listed on the form. For any taxing jurisdiction which extends into one or more other counties, leave the MRF column blank and enter the notation "IC" for intercounty County Code 2015 Taxable Additions Taxing Jurisdiction 2014 Taxable L08868 015 GRANT TOWNSHIP 96,172,116 96,955,438 265,405 1,159,175 SHERIDAN TOWNSHIP 0.9956 43,585,148 44,799,174 192,222 1,213,560 0000

72,476,124

Michigan Department of Treasury L-2166 (Rev. 04-08) 2015 MILLAGE R

71.957.734

051 CITY OF CLARE-CLARE CO

L-4034

1.0000

1.0257

2015 MILLAGE REDUCTION FRACTION CALCULATIONS WORKSHEET

INCLUDING MILLAGE REDUCTION FRACTION CALCULATIONS NOT SPECIFICALLY ASSIGNED TO THE COUNTY EQUALIZATION DIRECTOR BY LAW

County WASHTENAW	ing Jurisdiction SYLVAN TOWNSHIP
2014 Total Taxable Value	183,442,396
LOSSES	390,822
ADDITIONS	6,397,814
2015 Total Taxable Value Based on SEV	190,236,884
2015 Total Taxable Value Based on Assessed Value	190,236,884
2015 Total Taxable Value Based on CEV	190,236,884

3. 9ection 211.24e, MCL, "Truth in Taxation" (for each taxing jurisdiction that levied more than 1 mill for operating Purposes in 2014 only)

(183,442,396 - 390,822) (2014 Total Taxable Value - Losses) (2015 Total Taxable Value Based on SEV - Additions) (190,236,884 - 6,397,814) 0.9957 Oruth in Taxation)
Round to 4 decimal places in the conventional manner.

2.992.900

1.0000

Use the same amounts for additions and losses as were used for the 211.34d("Headlee") rollback.

NOTE: The truth in taxation BTRF is independent from the cumulative millage reductions provided by sections 211.34d and 211.34. The Base Tax Rate equals the BTRF x 2014 operating Rate levied.

Unlike the reduction fractions in columns (6) & (8), the BTRF can exceed 1.0000.

Note: It is possible for a BTRF to be multiplied by last years operating millage that results in a Base Tax Rate greater than the millage listed in column (9) on this year's form.

This <u>does</u> <u>not</u> mean you can levy a rate higher than what is entered in column (9) of the L-4029.

This simply indicates that the maximum allowable rate in column (9) is not being reduced under Truth in Taxation.

 Section 21124E, MCL, "Truth in Taxation" (for each taxing jurisdiction that levied more than 1 mill for operating purposes in 2014 only)

2014 Total Taxable Value Based on SEV 17,229,164 - Losses 454,364 = 1.0163
2015 Total Taxable Value Based on SEV 19,670,654 - Additions 3,165,367 2015 Base Tax Rate Fraction (Truth in Taxation)

Use the same amounts for additions and losses as were used for the 211,34D ("Headlee") rollback.

NOTE: The truth in taxation BTRF is independent from the cumulative millage reductions provided by sections 211.34d and 211.34. The Base Tax Rate equals the BTRF X 2014 Operating Rate Levied.

For more information on complying with Truth in Taxation, see the annual State Tax Commission Bulletin on Millage Requests and Millage Rollbacks released in April.

STC Bulletins can be found at: www.michigan.gov/statetaxcommission

Requestir	ng Millage Le	vy		For LOCAL Personal a	L School Districts: 2015 and Commercial Person	Taxable Value excluding	g Principal Reside	nce, Qualified Agricu	flural, Qualified Fores	t, Industrial
complete on the 20	d for each 115 tax roll	unit of govern	ment for which a	property tax is levi	ed. Penalty for non-	filing is provided u	nder MCL Sec 2	211.119. The folio	wing tax rates ha	ve been
(2) pose of fillage	(3) Date of Election	(4) Original Millage Authorized by Election Charter, etc.	(5) ** 2014 Millage Rate Permanently Reduced by MCL 211.34d "Headlee"	(6) 2015 Current Year "Headlee" Millage Reduction Fraction	(7) 2015 Millage Rate Permanently Reduced by MCL 211.34d "Headlee"	(8) Sec. 211.34 Truth in Assessing or Equalization Millage Rollback Fraction	(9) Maximum Allowable Millage Levy *	(10) Millage Requested to be Levied July 1	(11) Millage Requested to be Levied Dec. 1	(12) Expiration Date of Millage Authorized
ERATI	1/45	18.00	17.87	1.0000	17.87	1.0000	17.87	12.69	N/A	N/A
RARY	N/A	1.00	1.00	1.0000	1.00	1.0000	1.00	1.00	N/A	N/A
							-			

				324,	563,574					
IBLIC SCHOOL DISTRICT				For LOCAL Personal a	School Districts: 2015 nd Commercial Persons	Taxable Value excluding Properties.	g Principal Resider	79,988,10		t, Industrial
complete on the 20	d for each 115 tax roll	unit of govern	ment for which a p	property tax is levi	ed. Penalty for non-	filing is provided u	nder MCL Sec 2	211.119. The follo	wing tax rates ha	ve been
(2) rpose of Millage	(3) Date of Election	(4) Original Millage Authorized by Election Charter, etc.	(5) ** 2014 Millage Rate Permanently Reduced by MCL 211.34d "Headlee"	(6) 2015 Current Year "Headlee" Millage Reduction Fraction	(7) 2015 Millage Rate Permanently Reduced by MCL 211.34d "Headlee"	(8) Sec. 211.34 Truth in Assessing or Equalization Millage Rollback Fraction	(9) Maximum Allowable Millage Levy*	(10) Millage Requested to be Levied July 1	(11) Millage Requested to be Levied Dec. 1	(12) Expiration Date of Millage Authorized
er	11/04/14	18.0	18.6266	1.0	18.6266	1.0	18.6266	0.00	18.0	2024
bt Ret	07/11/05	n/a	n/a	1.0	n/a	1.0	n/a	n/a	1.90	2020

For LOCAL School Districts: 2015 Taxable Value excluding Principal Residence Qualified Agricultural, Qualified Forest, Industrial Properties and Commercial Personal Properties if a miliage is Levied Against Them.									\$212,096,190	
his form for each unit of government for which a property tax is levied. Penalty for non-filing is provided under MCL, Sec 211.119.									_	
es have been autho	rized for levy o	n the 2015 tax	roll.							
(2)	(3)	(4)	(5)**	(6)	(7)	(8)	(9)	(10)	(11)	(12)
						Sec. 211.34				
			2014	2015	2015	Truth in				
		Original	Millage Rate	Current Year	Millage Rate	Assessing or		Millage	Millage	
		Millage	Permanently	"Headlee"	Permanently	Equalization	Maximum	Requested	Requested	Expiration
		Authorized	Reduced by	Millage	Reduced by	Millage	Allowable	to be	to be	Date of
Purpose of	Date of	by Election,	MCL 211.34d	Reduction	MCL 211.34d	Rollback	Millage	Levied	Levied	Millage
Millage	Election	Charter, etc.	"Headlee"	Fraction	"Headlee"	Fraction	Levy*	July, 1	Dec. 1	Authorized
Oper Debt	May-14 May-04	18.2517 unlimited	18.2517 N/A	1.0000 N/A	18.2517	1.0000 1.0000	18,0000 4,9000	9.0000 2.4500	9.0000 2.4500	Jun-24 Jun-35

Columns (10) & (11)

Enter the amount of millage you are requesting to be levied on the summer and/or winter tax bills.

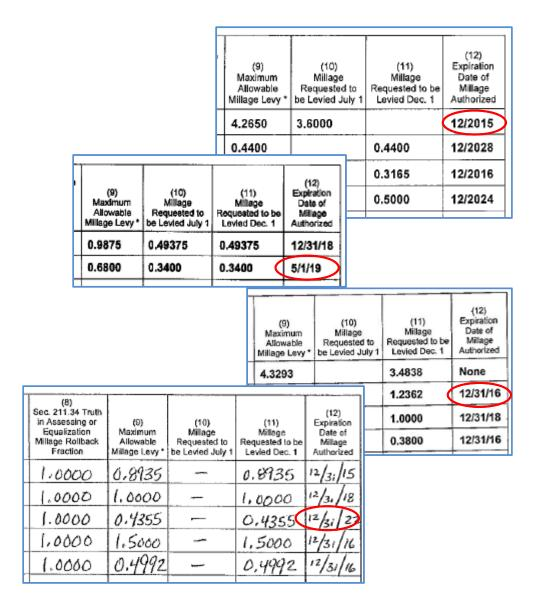
The millage you request can be less than column (9), but never more than column (9).

Note: List all millage on the L-4029 you are currently authorized to levy, even if you are not levying it in the current year.

Column (12)

Enter the expiration date of any voter authorized millage. Enter the minimum of month and year. If available, enter the day.

Do not list expired millage



For School Districts Only

Complete the *Total School District Operating Rates to be Levied (HH/Supp and NH Oper ONLY)* box

Commercial Personal (CP) property gets a 12 mill exemption from NH mills. The exemption is reduced by the amount of HH/Supp mills levied. Example #3 shows HH of 2.3 mills. This reduces the exemption from 12 mills to 9.7 mills (18 - 9.7 = 8.3)levied). Example #4 shows HH of 14.5 mills. This reduces the exemption from 12 mills to 0 mills so CP pays the full amount of NH oper mills.

Example 1: HH/Supp = 0, NH = 18

Local School District Use Only. Comple millage to be levied. See STC Bulletin 3 instructions on completing this section	of 2015 for
Total School District Operating Rates to be Levied (HH/Supp and NH Oper ONLY)	Rate
For Principal Residence, Qualified Ag, Qualified Forest and Industrial Personal	0.0000
For Commercial Personal	6.0000
For all Other	18.0000

Example 2: HH/Supp = 0, NH = 17.9528

Local School District Use Only, Complete if requesting millage to be levied. See STC Bulletin 3 of 2015 for instructions on completing this section.					
Total School District Operating Rates to be Levied (HH/Supp and NH Oper ONLY)	Rate				
For Principal Residence, Qualified Ag, Qualified Forest and Industrial Personal	0.0000				
For Commercial Personal	5.9528				
For all Other	17.9528				

Example 3: HH/Supp = 2.3000, NH = 18

Local School District Use Only, Complete if requesting millage to be levied. See STC Bulletin 3 of 2015 for instructions on completing this section.						
Total School District Operating Rates to be Levied (HH/Supp and NH Oper ONLY)	Rate					
For Principal Residence, Qualified Ag, Qualified Forest and Industrial Personal	2.3000					
For Commercial Personal	8.3000					
For all Other	18.0000					

Example 4: HH/Supp = 14.5, NH = 17.8500

Local School District Use Only. Complete if requesting millage to be levied. See STC Bulletin 3 of 2015 for instructions on completing this section.					
Total School District Operating Rates to be Levied (HH/Supp and NH Oper ONLY)	Rate				
For Principal Residence, Qualified Ag, Qualified Forest and Industrial Personal	14.5000				
For Commercial Personal	17.8500				
For all Other	17.8500				

Special assessment millage is not required to be listed on the L-4029, however local units are encouraged to list it on the L-4029. A special assessment millage levied **unit-wide** can be claimed by the residents for property tax credit on their MI income tax. Listing the special assessment millage on the L-4029 helps to ensure this information is passed on to the State.

		ar rygr							_
4		2006	1,9000	1.9000	1,0000	1,0000	1.0000	1.90	000
Special Asses	rnship minus the Village	2006	1.5000	1.5000	1.0000	1.0000			
Prepared by		Telephone N	umber			Title of Preparer	1		
SPITAL	OPERATING	Nov-78	0.4000	0.3458	1.0000	0.3458	1.0000	0.3458	٠
TRA VOTED	PUBLIC SAFETY	Aug-14	1.2500	1.2500	1.0000	1.2500	1.0000	1.2500	_
									_
									Ţ
ECIAL	FIRE*	Sep-99	OPEN	N/A	N/A	N/A	N/A	OPEN	
ECIAL.	AMRULANCE*	Sen 99	OPEN	N/A	N/A	N/A	N/A	OPEN	

Clearly identify a millage as being a special assessment to be levied on real property only.

Note: Special assessment millage is levied on "Land and premises" only (real property). Special assessment millage is never levied on personal property. Special assessment millage is not subject to the reduction fractions discussed in this presentation.

The person preparing the L-4029 should print their name and telephone number in the *Prepared by* section. If any questions should arise regarding the information contained on the L-4029 it may be necessary to contact the preparer for verification or additional information, so it is important the contact information is clear and legible.

Prepared by LaVonne Marshall	Telephone Number 616-937-6809	Title of Preparer Director	Date 8/19/2015
CERTIFICATION: As the research time for	the legal government unit named sho	we certify that these requested tax levy rate	es have been Local School District Use Only. Complete if requesting

Once the L-4029 is completed, it must be signed and dated by 2 of the officials for the governmental unit requesting the millage. The signatures certify that the millage has been reduced as required by law.

CERTIFICATION: As the representatives for the local government un reduced, if necessary to comply with thestate constitution (Article 9, Secti- necessary, to comply with MCL Sections 211.24e, 211.34 and, for LOCAL 380.1211(3).	on 31), and that the requested levy rates have also been	en reduced, if					
Clerk Secretary Secretary Secretary	Print Name Regina Wruble	Date 09-09-15					
Chairperson Signature President Naculcy Sawkley	Print Name Marilyn S. Townley	Date 09-09-15					
* Under Truth in Taxation, MCL Section 211.24e, the governing body may decide to levy a rate which will not exceed the maximum authorized rate allowed in column 9. The requirements of MCL 211.24e must be met prior to levying an operating levy which is larger than the base tax rate but not larger than the rate in column 9.							

MCL 211.34d states "... the county board of commissioners shall not authorize the levy of a tax unless the governing body of the taxing jurisdiction has certified that the requested millage has been reduced, if necessary, in compliance with section 31 of article IX of the state constitution of 1963."

How to submit form 614 / L-4029

The L-4029 must be submitted to the county clerk(s) where the millage is being levied prior to the levy and **no later than September 30**th.

Michigan Department of Treasury 614 (Rev. 03-15)

2015 Tax Rate Request (This form must be completed and submitted on or before September 30, 2015)

MILLAGE REQUEST REPORT TO COUNTY BOARD OF COMMISSIONERS

This form is issued under authority of MCL Sections 211 24e, 211.34 and 211.34d. Filing is mandatory, Penalty applies.

<u>Clear and readable</u> copies of the L-4029 must be submitted to the county equalization department(s) and each township or city clerk where the millage is being levied prior to the levy and no later than September 30th.

ORIGINAL TO: County Clerk(s)
COPY TO: Equalization Department(s)
COPY TO: Each township or city clerk

L-4029

Note: If requesting millage to be levied on the summer tax bill, please submit your L-4029 early, allowing enough time for the local townships and cities to process the L-4029 information, print the tax bills and prepare for mailing.

Revisions to the L-4029 are sometimes necessary as when new millage is authorized at the November election to be levied in the current year.

Clearly identify the amended L-4029.

As soon as possible send copies of the amended L-4029 to the county clerk(s), county equalization dept(s), and each township or city clerk where the millage is being levied.

Michigan Department of Treasury 614 (Rev. 03-15)				AM	ENDED 10	-27-15		ORIGINAL TO: C
2015 TAX RATE REQUI				ed and submit	ted on or befo	re September 30),2015)	COPYTO: Each
MILLAGE REQUEST REPORT TO COL								
This form is issued under MCL Sections 211 County	.246, 211.34	and 211.34d.	Hiling is mandato	ry; Penalty appl	185,	2015 Taxable Value		
Gladwin							•	
Local Government Unit (County, Township, City, 1 DDA, etc.)	Village, K-12 S	chool District, IS	D, CC, or ANY Auth	nority such as Disi	rict Library,	For LOCAL School Industrial Personal :		
Gladwin County		iah a assaututu	Indicated Brook	for any file to a		\$		
You must complete this form for each unit of gove The following tax rates have been authorized for i			k is levied. Penany	for non-lieng is pr	owaea under ML	L Sec. 211,119,		
(1)	(2)	(3)	(4)	(5)	(6)	(7)	(8)	(9)
Source	Purpose of Milage	Date of Election	Milage Authorized by Election, Charter, etc.	2014 Millage Rate Permanently Reduced by MCL 211.34d	2015 HEADLES Milage Reduction Fraction	2015 Milage Rate Permanently Reduced by MCL 211.34d	Sec. 211.34 Milage Rollback Fraction	Maximum Allowable Milage Rate*
Allocated	General Operating	8/72	5.7500	4.4052	1.0000	4.4052	1.0000	4.4052
Voted	911	8/11	0.7500	0.7500	1.0000	0.7500	1.0000	0.7500
Voled	DAR	8/12	0.5000	0.5000	1.0000	0.5000	1.0000	0.5000
Voted	R&B	8/12	2.0000	2.0000	1.0000	2.0000	1.0000	2.0000
Voted	EMS	8/12	1.0000	1.0000	1.0000	1.0000	1.0000	1.0000
Voted	Seniors	8/12	0.5000	0.5000	1.0000	0.5000	1.0000	0.5000
Voted	MSUE	11/14	0.1100	0.1100	1.0000	0.1100	1.0000	0.1100
								9.2652
Prepared by William O. Mason		Telephone N	umber 426-9327		Title	Equalization (Director	Di
Certification: As the representatives for the local with the state constitution (Article 9, Section 31), and for LOCAL, school districts which lavy a Supply Clerk	nd that the req	uested levy rates	s have also been re	duced, if necessa	evy rates have b ry, to comply wit	h MCL Sections 211.	ssary, to comply 24e, 211 34,	Local School Distri levied, See STC Bi section.
Secretary	Laura	es.Bland	con Weixa		Brandon		10.27-15	Total School Distric Levied (Supp/HH a
Chairperson	Signatura	-, CW	the	Type Name			Date	
President *Under Truth in Taxation, MCL Section 211,24e, the column 9. A public hearing and determination is column 9. ***IMPORTANT: See Instructions on the	ne governing b required for a	dy may decide i n operating lavy	to levy a rate which which is lerger then	the base tax rate	but not larger th	an the rate in	10:27:15	For Principal Res Qualified Forest : For Commercia For All Other

Remember good communication is key to avoiding levy errors

Additional Assistance

For additional information on completing form 614 / L-4029 Tax Rate Request see the annual State Tax Commission Bulletin on **Millage Requests and Millage Rollbacks** released in April.

STC Bulletins can be found at:

www.michigan.gov/statetaxcommission

Questions regarding completion of the L-4029 can be directed to the Michigan Dept. of Treasury, Property Services at <u>Rates@michigan.gov</u> or at 517-335-1218.